WEST SUSSEX COUNTY COUNCIL

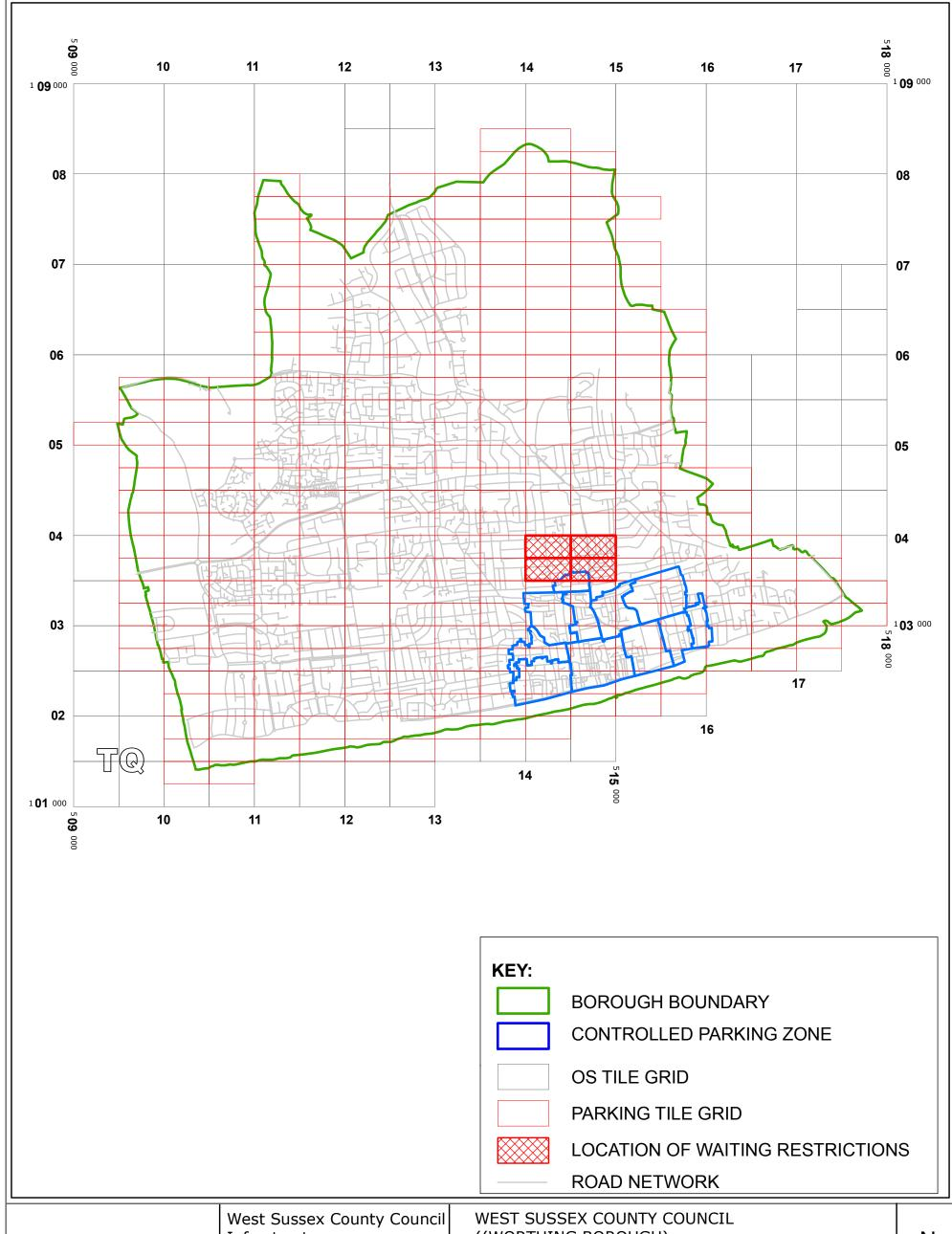
((WORTHING BOROUGH) (PARKING PLACES AND TRAFFIC REGULATION)

(CONSOLIDATION) ORDER 2007))

(NORTHCOURT ROAD AND VARIOUS ROADS AMENDMENT) ORDER 2011



WORTHING: LOCATION OF WAITING RESTRICTIONS





West Sussex County Council
Infrastructure
The Grange
Tower Street
Chichester
West Sussex

WEST SUSSEX COUNTY COUNCIL
((WORTHING BOROUGH)
(PARKING PLACES AND TRAFFIC REGULATION)
(CONSOLIDATION ORDER 2007))
(NORTHCOURT ROAD AND VARIOUS ROADS
AMENDMENT) ORDER 2011
LOCATION OF WAITING RESTRICTIONS

N

PO19 1RH LOCATION OF WAITI

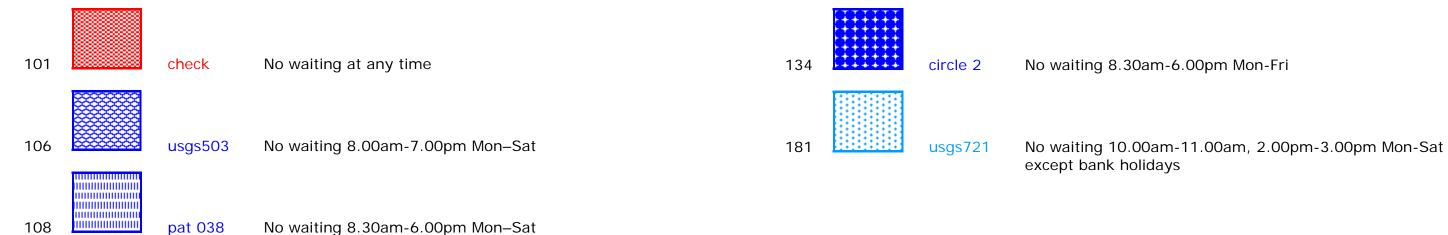
Reproduced from or based upon 2010 Ordnance Survey mapping
with permission of the Controller of HMSO (c) Crown Copyright reserved.
Unauthorised reproduction infringes Crown copyright and may lead
to prosecution or civil proceedings West Sussex County Council Licence No. 100023447

SCALE: 1:40,000 DATE: 07/11/2011

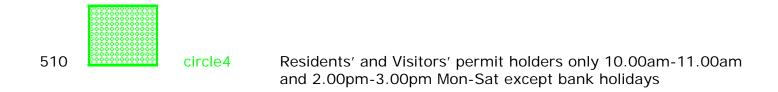
Key for Waiting Restrictions

All areas over which the provision of the orders apply are defined by the shaded areas as shown on the following plans plus a contiguous area not indicated on the plans of verge and/or footway between the carriageway edge and the highway boundary. The plans in this schedule are based upon grid references of the Ordnance Survey National Grid defined by the OSGB 36 triangulation.

Prohibition of waiting



Residents Parking



Free Limited Waiting



Individual zone boundaries of Controlled Parking Zone

WEST SUSSEX COUNTY COUNCIL ((WORTHING) (PARKING PLACES AND TRAFFIC REGULATION) (CONSOLIDATION) ORDER 2007) (NORTHCOURT ROAD AND VARIOUS ROADS AMENDMENT) ORDER 2011

West Sussex County Council in exercise of their powers under Sections 1 (1) 2 (1) and (2), 4 (2), 45, 46, 49 and 53 and Part IV of Schedule 9 of the Road Traffic Regulation Act 1984 "the Act" as amended and of all other enabling powers and after consultation with the chief officer of police in accordance with Part III of Schedule 9 to the Act hereby make the following Order:-

- This Order shall come into operation on the 7th day of November 2011 and may 1. be cited as "West Sussex County Council ((Worthing) (Parking Places and Traffic Regulation) (Consolidation) Order 2007) (Northcourt Road and Various Roads Amendment) Order 2011."
- The "West Sussex County Council (Worthing) (Parking Places and Traffic 2. Regulation) (Consolidation) Order 2007" is hereby amended by the deletion from it of the plans specified in the First Schedule to this Order and the substitution of the plans attached in the Second Schedule to this Order.

FIRST SCHEDULE Plan numbers to be revoked

TQ1403NEN (Issue No. 1) TQ1403NES (Issue No. 1) TO1403NWN (Issue No. 1) TO1403NWS (Issue No. 1)

SECOND SCHEDULE Plans to be substituted (as attached)

TQ1403NEN (Issue No. 2) TQ1403NES (Issue No. 2) TQ1403NWN (Issue No. 2) TQ1403NWS (Issue No. 2)

The COMMON SEAL of WEST SUSSEX COUNTY COUNCIL was hereto affixed

the FIRST

day of MYEMBER 2011

in the presence of

Authorised Signatory

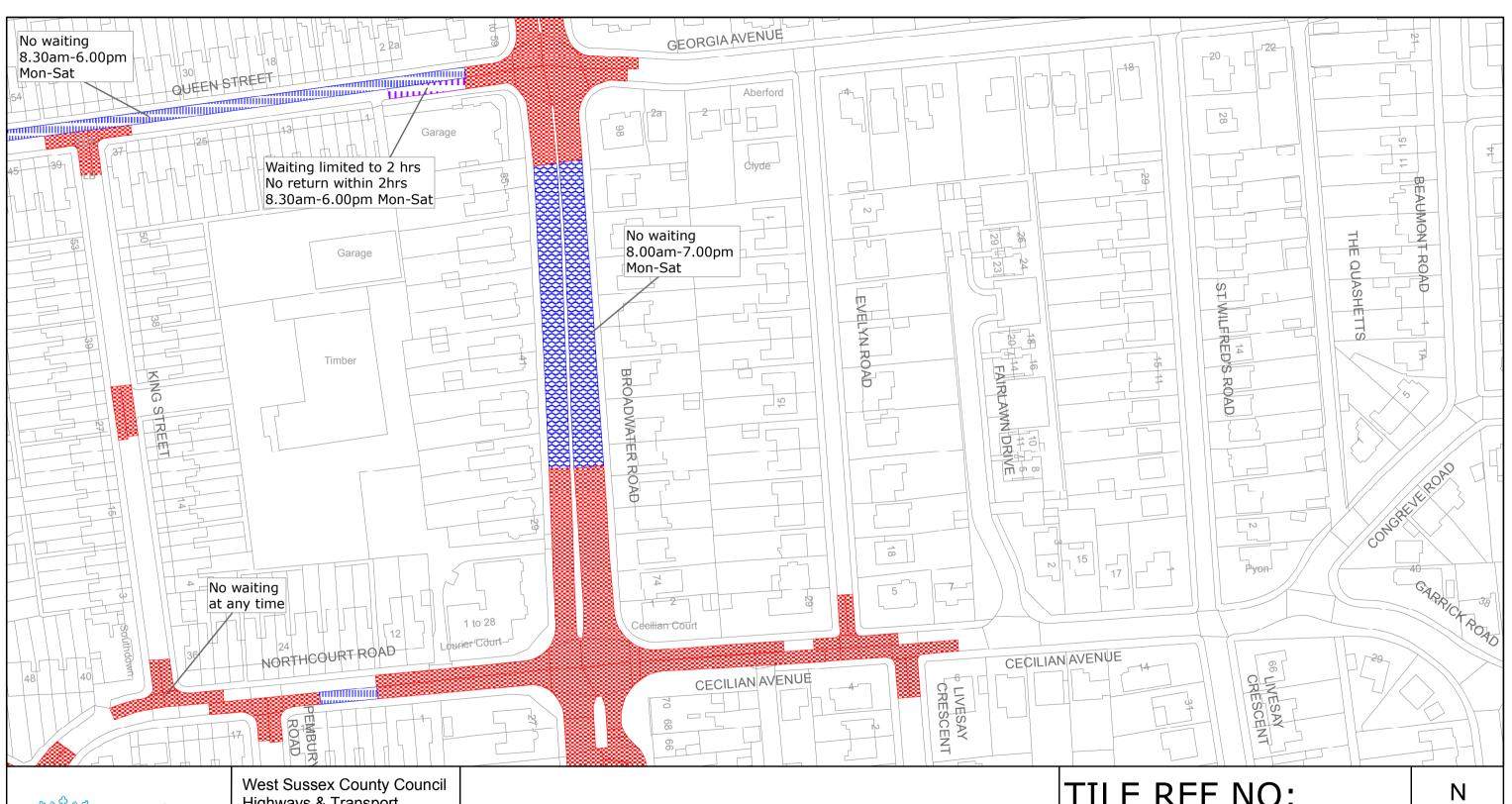
CY/OS DELEGATED AUTHORIT

I HEREBY CERTIFY THIS TO BE A TRUE COPY OF THE ORIGINAL DOCUMENT

Authorised Officer

TRO/WWEST SUSSEX COUNTY COUNCIL

)





West Sussex County Council Highways & Transport The Grange Tower Street Chichester West Sussex PO19 1RH

WORTHING BOROUGH: GAISFORD WARD

WAITING RESTRICTIONS

Reproduced from or based upon 2010 Ordnance Survey mapping with permission of the Controller of HMSO (c) Crown Copyright reserved.

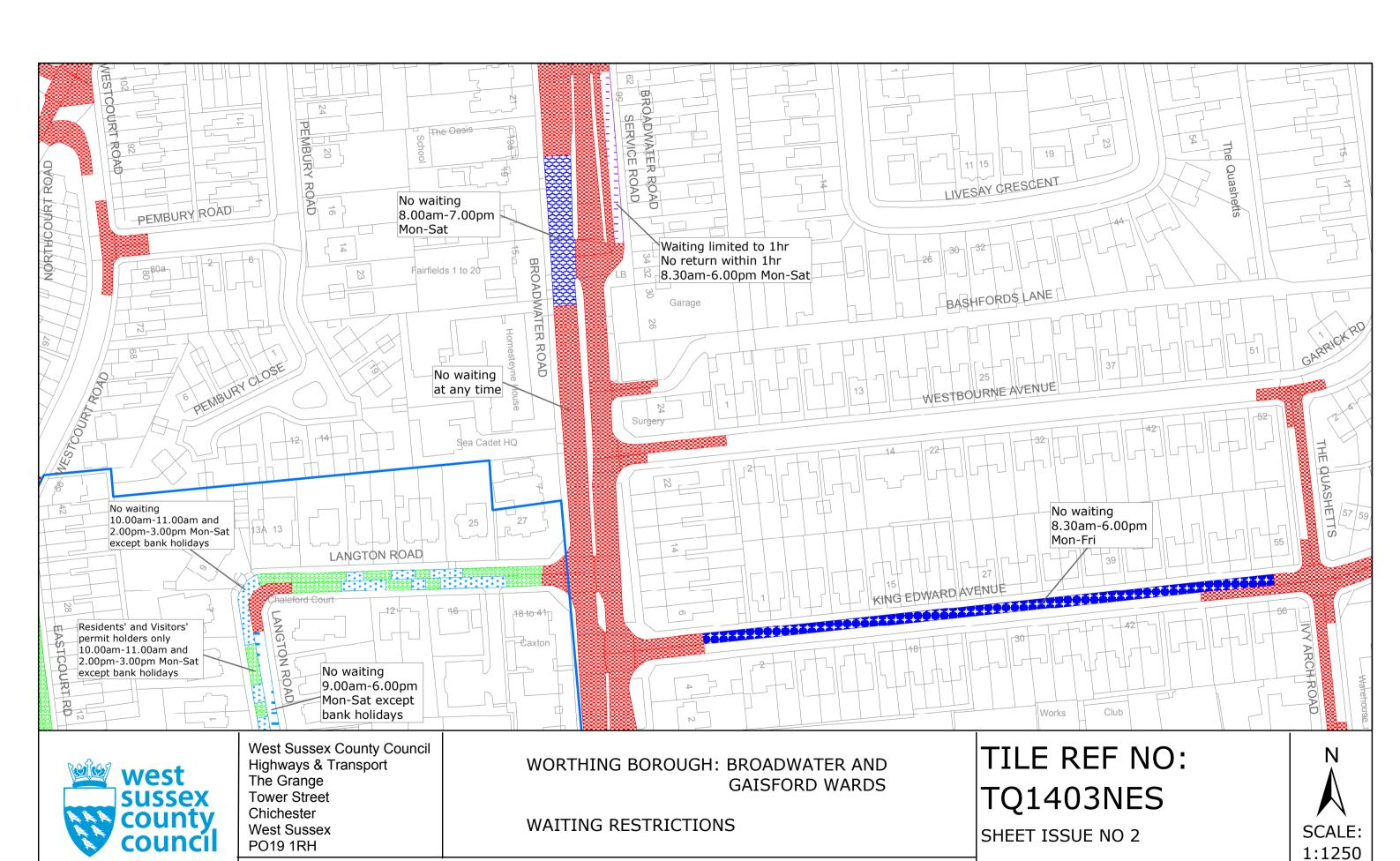
Unauthorised reproduction infringes Crown copyright and may lead to prosecution or civil proceedings West Sussex County Council Licence No. 100018485

TILE REF NO: TQ1403NEN

SHEET ISSUE NO 2

SHEET ACTIVE FROM - 07/11/2011



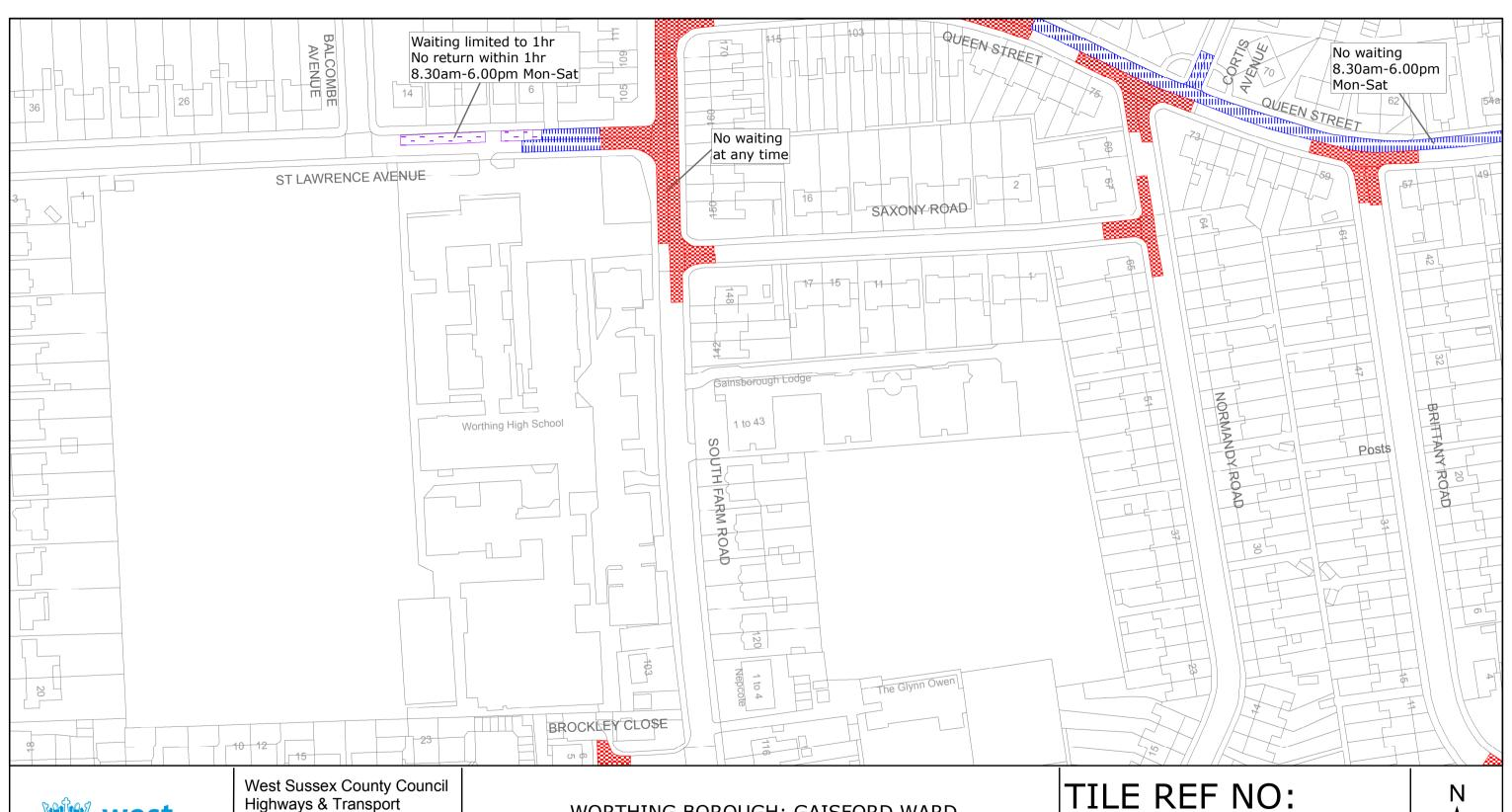


Reproduced from or based upon 2010 Ordnance Survey mapping with permission of the Controller of HMSO (c) Crown Copyright reserved

Unauthorised reproduction infringes Crown copyright and may lead to prosecution or civil proceedings West Sussex County Council Licence No. 100018485

SHEET ACTIVE FROM - 07/11/2011

at A3 size





Highways & Transport The Grange **Tower Street** Chichester West Sussex PO19 1RH

WORTHING BOROUGH: GAISFORD WARD

WAITING RESTRICTIONS

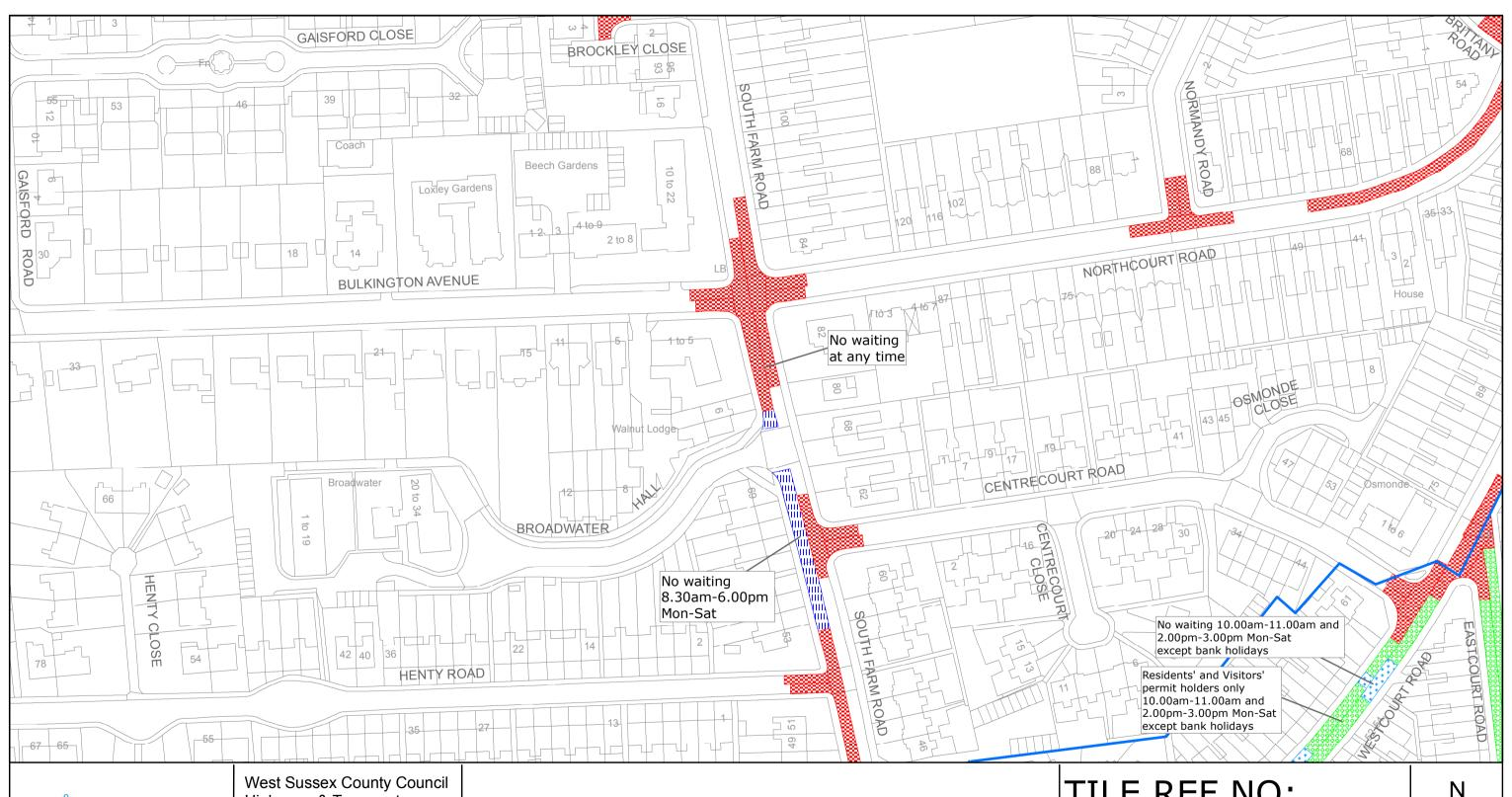
TQ1403NWN

SHEET ISSUE NO 2

SHEET ACTIVE FROM - 07/11/2011

SCALE: 1:1250 at A3 size

Reproduced from or based upon 2010 Ordnance Survey mapping with permission of the Controller of HMSO (c) Crown Copyright reserved. Unauthorised reproduction infringes Crown copyright and may lead to prosecution or civil proceedings West Sussex County Council Licence No. 100018485





West Sussex County Council Highways & Transport The Grange Tower Street Chichester West Sussex PO19 1RH

WORTHING BOROUGH: GAISFORD WARD

WAITING RESTRICTIONS

TILE REF NO: TQ1403NWS

SHEET ISSUE NO 2

SHEET ACTIVE FROM - 07/11/2011

SCALE: 1:1250 at A3 size

Reproduced from or based upon 2010 Ordnance Survey mapping with permission of the Controller of HMSO (c) Crown Copyright reserved.

Unauthorised reproduction infringes Crown copyright and may lead to prosecution or civil proceedings West Sussex County Council Licence No. 100018485