WEST SUSSEX COUNTY COUNCIL

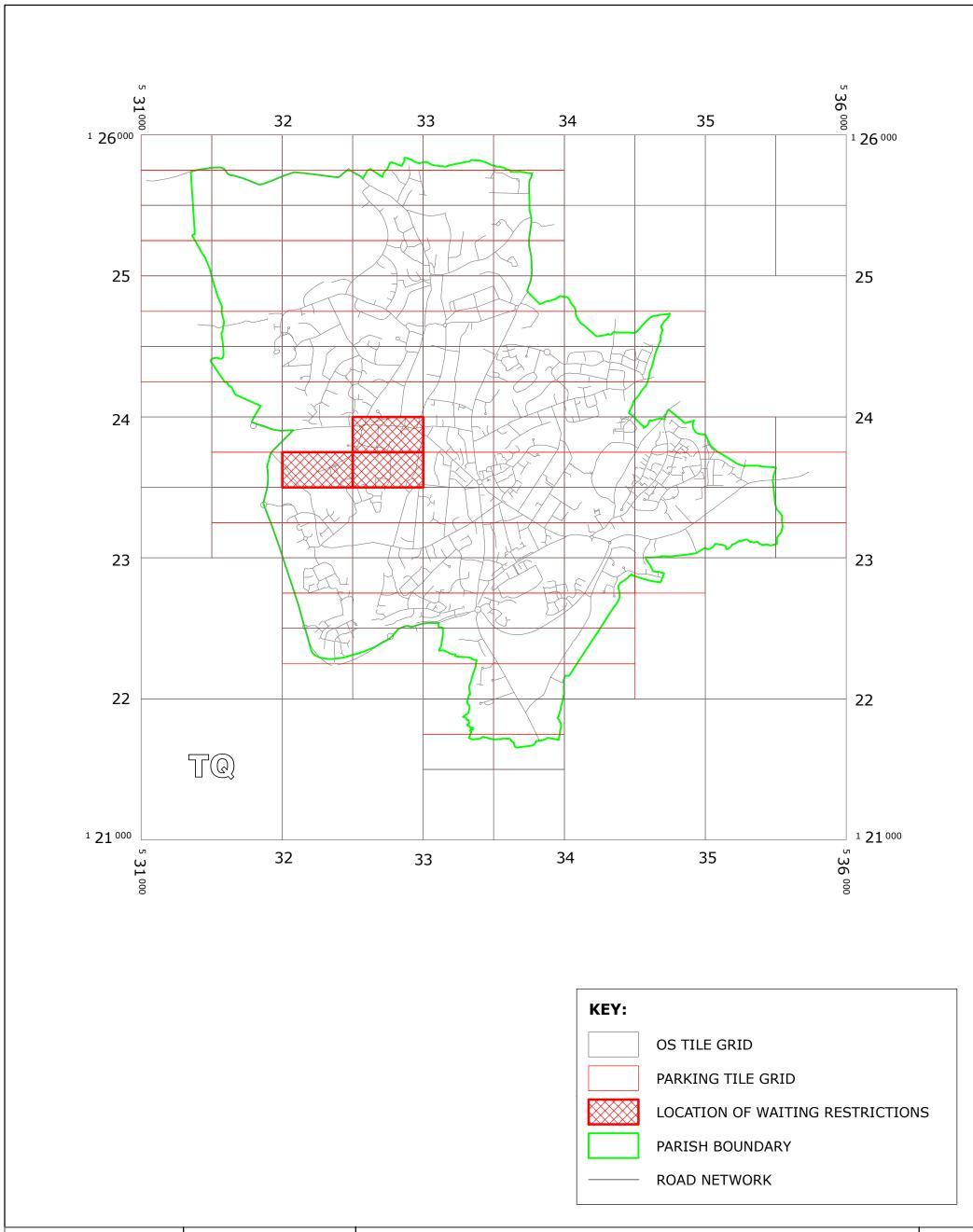
((MID SUSSEX DISTRICT) (PARKING PLACES AND TRAFFIC REGULATION)

(CONSOLIDATION No.2) ORDER 2006)

(HAYWARDS HEATH: BOLNORE ROAD AMENDMENT) ORDER 2015



HAYWARDS HEATH: LOCATION OF WAITING RESTRICTIONS





West Sussex County Council Communities & Infrastructure The Grange Tower Street Chichester West Sussex

PO19 1RH

WEST SUSSEX COUNTY COUNCIL ((MID SUSSEX DISTRICT) (PARKING PLACES AND TRAFFIC REGULATION) (CONSOLIDATION No.2) ORDER 2006)

(HAYWARDS HEATH: BOLNORE ROAD AMENDMENT) ORDER 2015

LOCATION OF WAITING RESTRICTIONS

SCALE: 1:25,000 DATE: 23/01/2015

Key for Waiting Restrictions

All areas over which the provision of the orders apply are defined by the shaded areas as shown on the following plans plus a contiguous area not indicated on the plans of verge and/or footway between the carriageway edge and the highway boundary. The plans in this schedule are based upon grid references of the Ordnance Survey National Grid defined by the OSGB 36 triangulation.

Prohibition of waiting at any time



Free Limited Waiting



WEST SUSSEX COUNTY COUNCIL ((MID SUSSEX DISTRICT) (PARKING PLACES & TRAFFIC REGULATION) (CONSOLIDATION NO.2) ORDER 2006)

(HAYWARDS HEATH: BOLNORE ROAD AMENDMENT) ORDER 2015

West Sussex County Council in exercise of their powers under Sections 1 (1) 2 (1) and (2), 4 (2), 45, 46, 49 and 53 and Part IV of Schedule 9 of the Road Traffic Regulation Act 1984 ("the Act") as amended and of all other enabling powers and after consultation with the Chief Officer of Police in accordance with Part III of Schedule 9 to the Act hereby make the following Order:-

- This Order shall come into operation on the Twenty Third day of January 2015 and may be cited as "West Sussex County Council ((Mid Sussex District) (Parking Places & Traffic Regulation) (Consolidation No.2) Order 2006) (Haywards Heath: Bolnore Road Amendment) Order 2015 ".
- 2. The "West Sussex County Council (Mid Sussex District) (Parking Places & Traffic Regulation) (Consolidation No.2) Order 2006" is hereby amended by the replacement of the plans specified in the First Schedule to this Order, with the plans specified in the Second Schedule, attached hereto.

FIRST SCHEDULE Plans to be Replaced

TQ3223NEN (Issue Number 8) TQ3223NES (Issue Number 7) TQ3223NWS (Issue Number 2)

SECOND SCHEDULE Replacement Plans

TQ3223NEN (Issue Number 9) TQ3223NES (Issue Number 8) TQ3223NWS (Issue Number 3)

THE Common Seal of THE WEST SUSSEX COUNTY COUNCIL

TANNARY

was hereto affixed the

day of

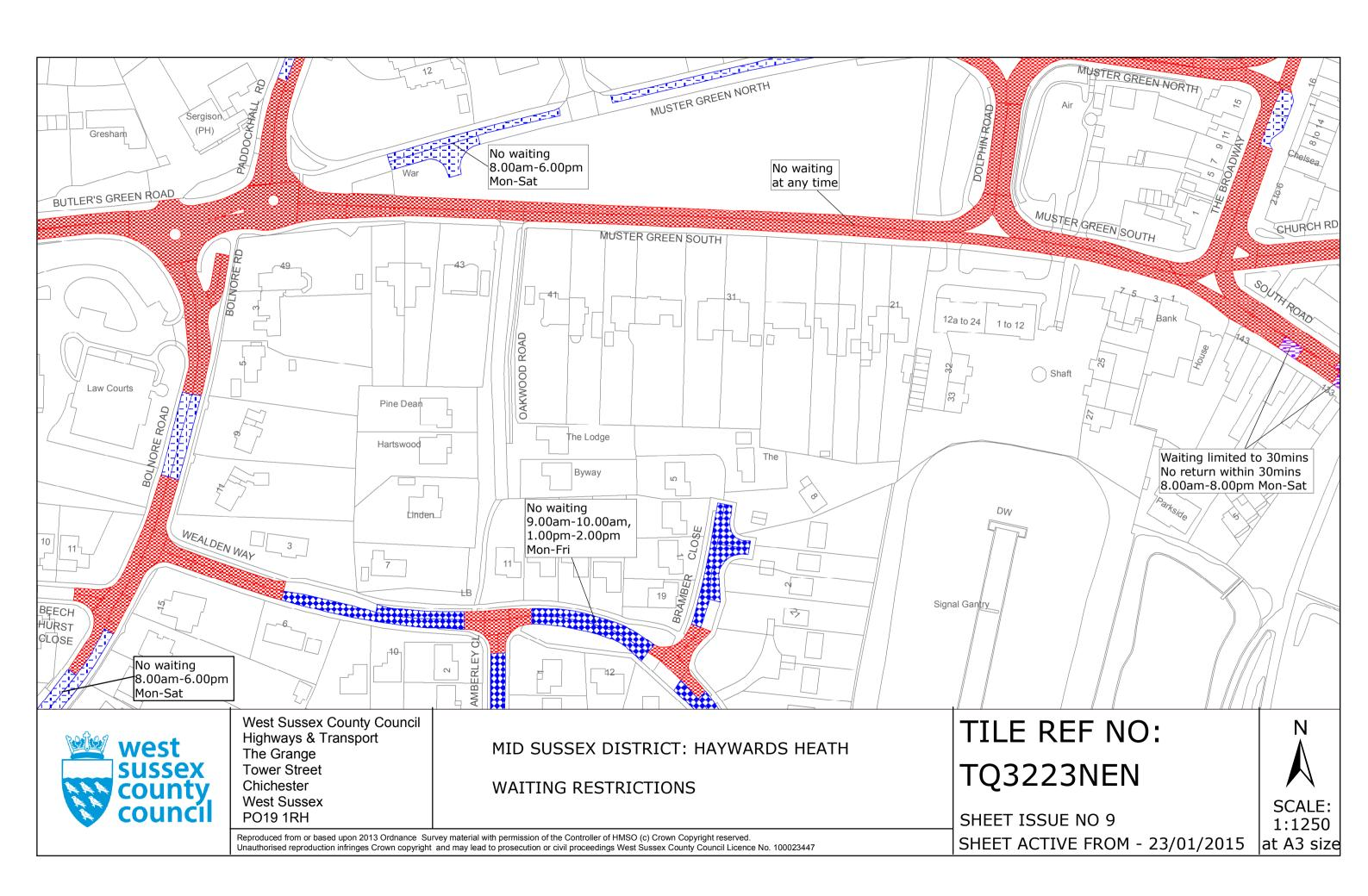
2015

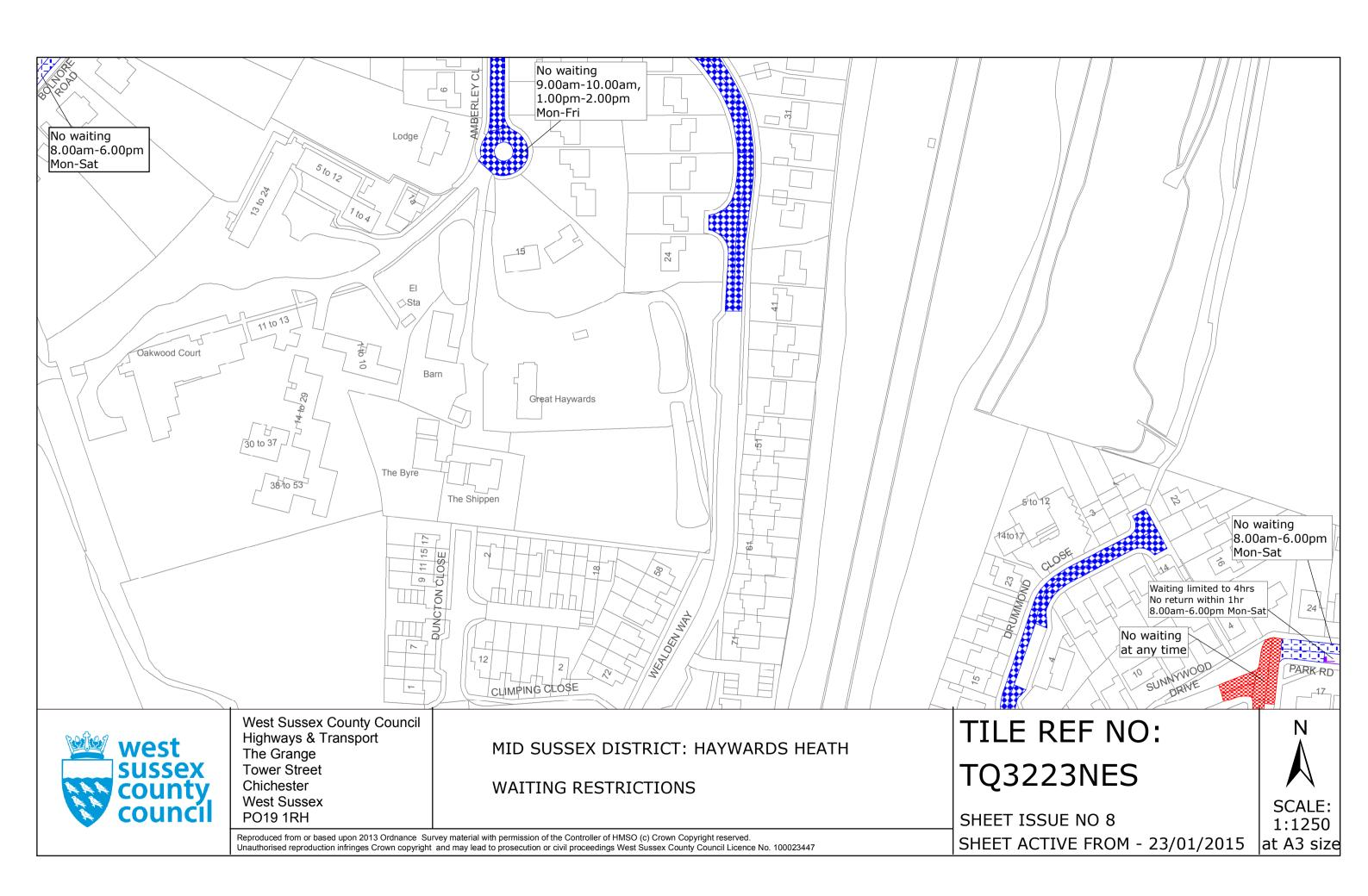
Authorised Signatory

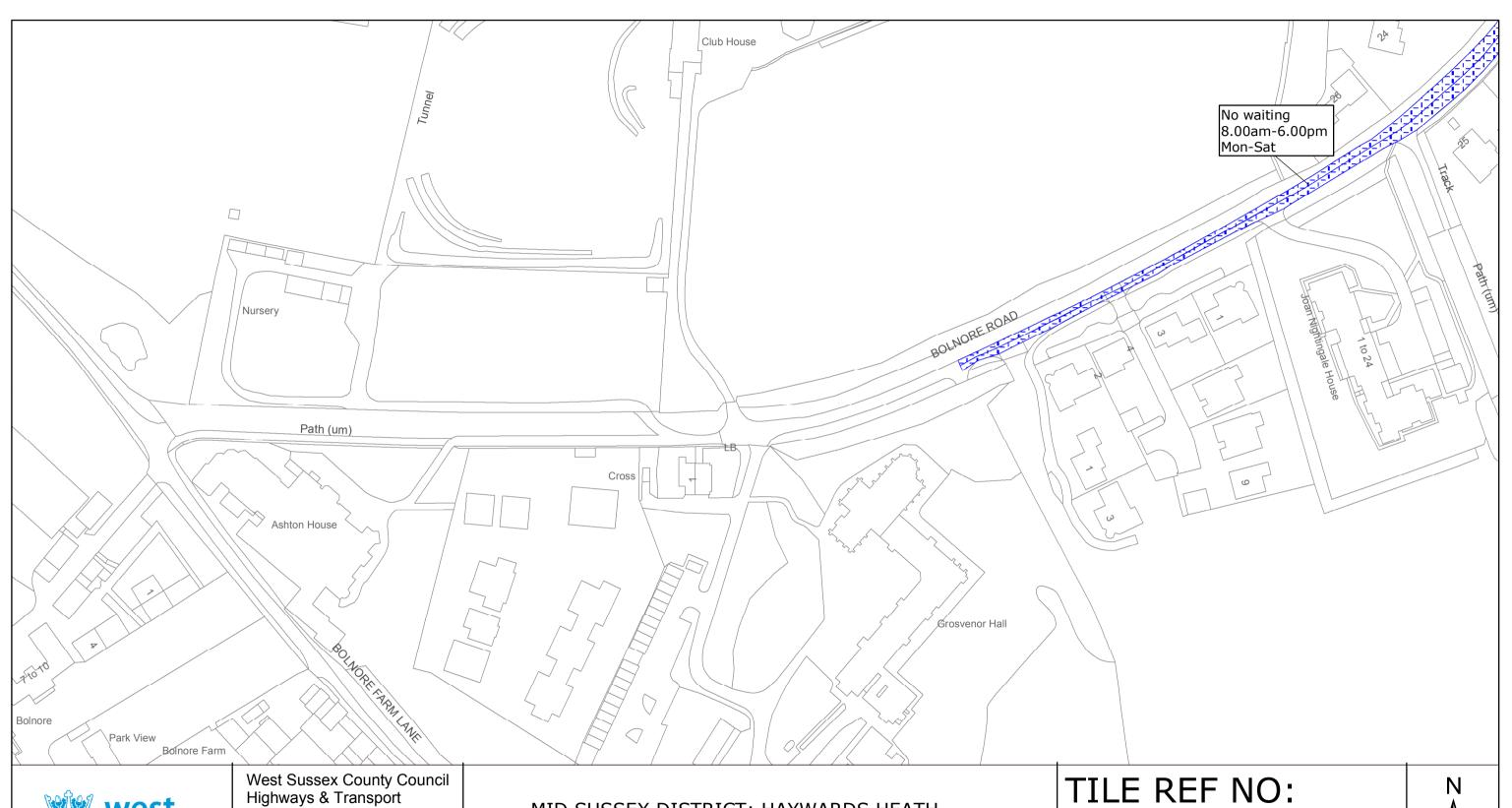
CMC9009-MM

STANK STANK

04/08 DELEGATED AUTHORITY









West Sussex County Council Highways & Transport The Grange Tower Street Chichester West Sussex PO19 1RH

MID SUSSEX DISTRICT: HAYWARDS HEATH WAITING RESTRICTIONS

SHEET ISSUE NO 3 SHEET ACTIVE FROM - 23/01/2015

TQ3223NWS

SCALE: 1:1250 at A3 size

Reproduced from or based upon 2013 Ordnance Survey material with permission of the Controller of HMSO (c) Crown Copyright reserved.

Unauthorised reproduction infringes Crown copyright and may lead to prosecution or civil proceedings West Sussex County Council Licence No. 100023447