WEST SUSSEX COUNTY COUNCIL

((ARUN DISTRICT) (PARKING PLACES & TRAFFIC REGULATION)

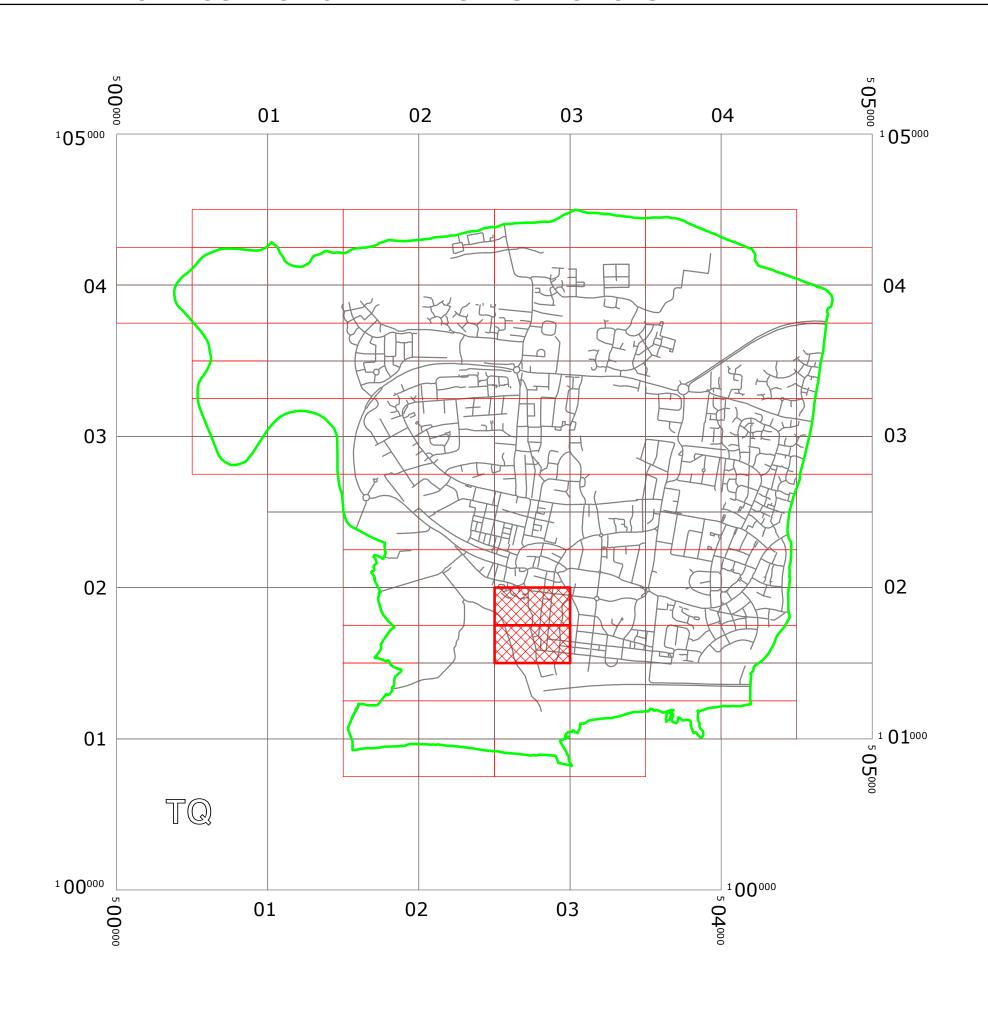
(CONSOLIDATION) ORDER 2010)

(LITTLEHAMPTON: PIER ROAD AMENDMENT)

ORDER 2018



### LITTLEHAMPTON: LOCATION OF WAITING RESTRICTIONS



KEY:	
	OS.TILE GRID
	PARKING TILE GRID
	LOCATION OF WAITING RESTRICTIONS
	PARISH BOUNDARY
	ROAD NETWORK



West Sussex County Council
Highways & Transport
The Grange
Tower Street
Chichester

West Sussex

PO19 1RH

WEST SUSSEX COUNTY COUNCIL

((ARUN DISTRICT) (PARKING PLACES & TRAFFIC REGULATION) (CONSOLIDATION) ORDER 2010)

(LITTLEHAMPTON: PIER ROAD AMENDMENT) ORDER 2018

LOCATION OF WAITING RESTRICTIONS



Reproduced from or based upon 2017 Ordnance Survey mapping with permission of the Controller of HMSO (c) Crown Copyright reserved. Unauthorised reproduction infringes Crown copyright and may lead to prosecution or civil proceedings West Sussex County Council Licence No. 100023447

SCALE: 1:25000 DATE: 09/07/2018

### **Key for Waiting Restrictions**

All areas over which the provision of the orders apply are defined by the shaded areas as shown on the following plans plus a contiguous area not indicated on the plans of verge and/or footway between the carriageway edge and the highway boundary. The plans in this schedule are based upon grid references of the Ordnance Survey National Grid defined by the OSGB 36 triangulation.

### Prohibition of waiting at any time



#### **Free Limited Waiting**



### **Specified Vehicles**



6665

# WEST SUSSEX COUNTY COUNCIL ((ARUN DISTRICT) (PARKING PLACES & TRAFFIC REGULATION) (CONSOLIDATION) ORDER 2010)

## (LITTLEHAMPTON: PIER ROAD AMENDMENT) ORDER 2018

West Sussex County Council in exercise of their powers under Sections 1 (1) 2 (1) and (2), 4 (2), 45, 46, 49 and 53 and Part IV of Schedule 9 of the Road Traffic Regulation Act 1984 ("the Act") as amended and of all other enabling powers and after consultation with the Chief Officer of Police in accordance with Part III of Schedule 9 to the Act hereby make the following Order:-

- 1. This Order shall come into operation on the Ninth day of July 2018 and may be cited as "West Sussex County Council ((Arun District) (Parking Places & Traffic Regulation) (Consolidation) Order 2010) (Littlehampton: Pier Road Amendment) Order 2018".
- 2. The "West Sussex County Council (Arun District) (Parking Places & Traffic Regulation) (Consolidation) Order 2010" is hereby amended by the replacement of the plans specified in the First Schedule to this Order, with the plans specified in the Second Schedule, attached hereto.

# FIRST SCHEDULE Plans to be Replaced

TQ0201NEN (Issue Number 4) TQ0201NES (Issue Number 4)

## SECOND SCHEDULE Replacement Plans

TQ0201NEN (Issue Number 5) TQ0201NES (Issue Number 5)

THE Common Seal of THE WEST SUSSEX COUNTY COUNCIL was hereto affixed the

JULY

FIFTH

day of

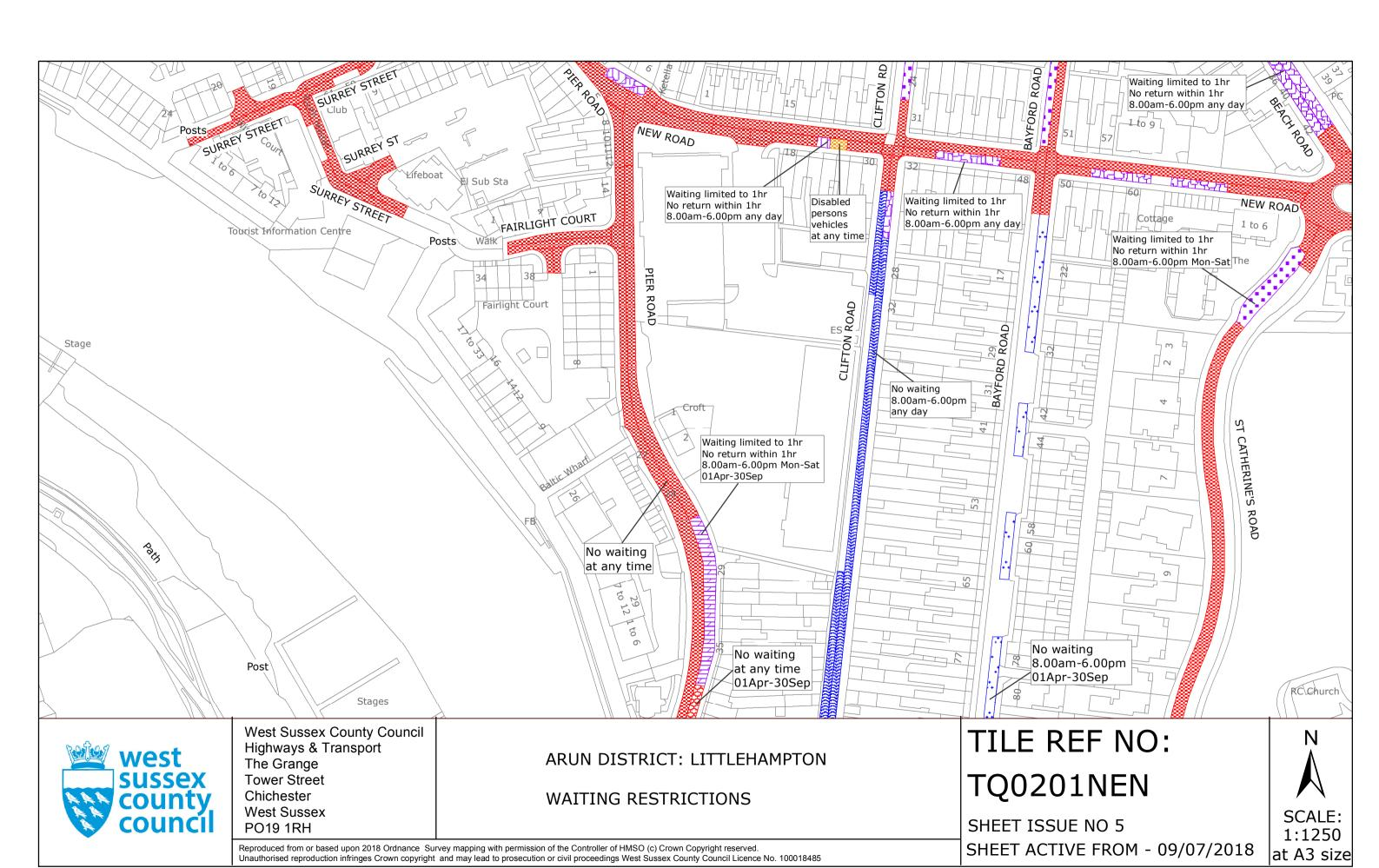
2018

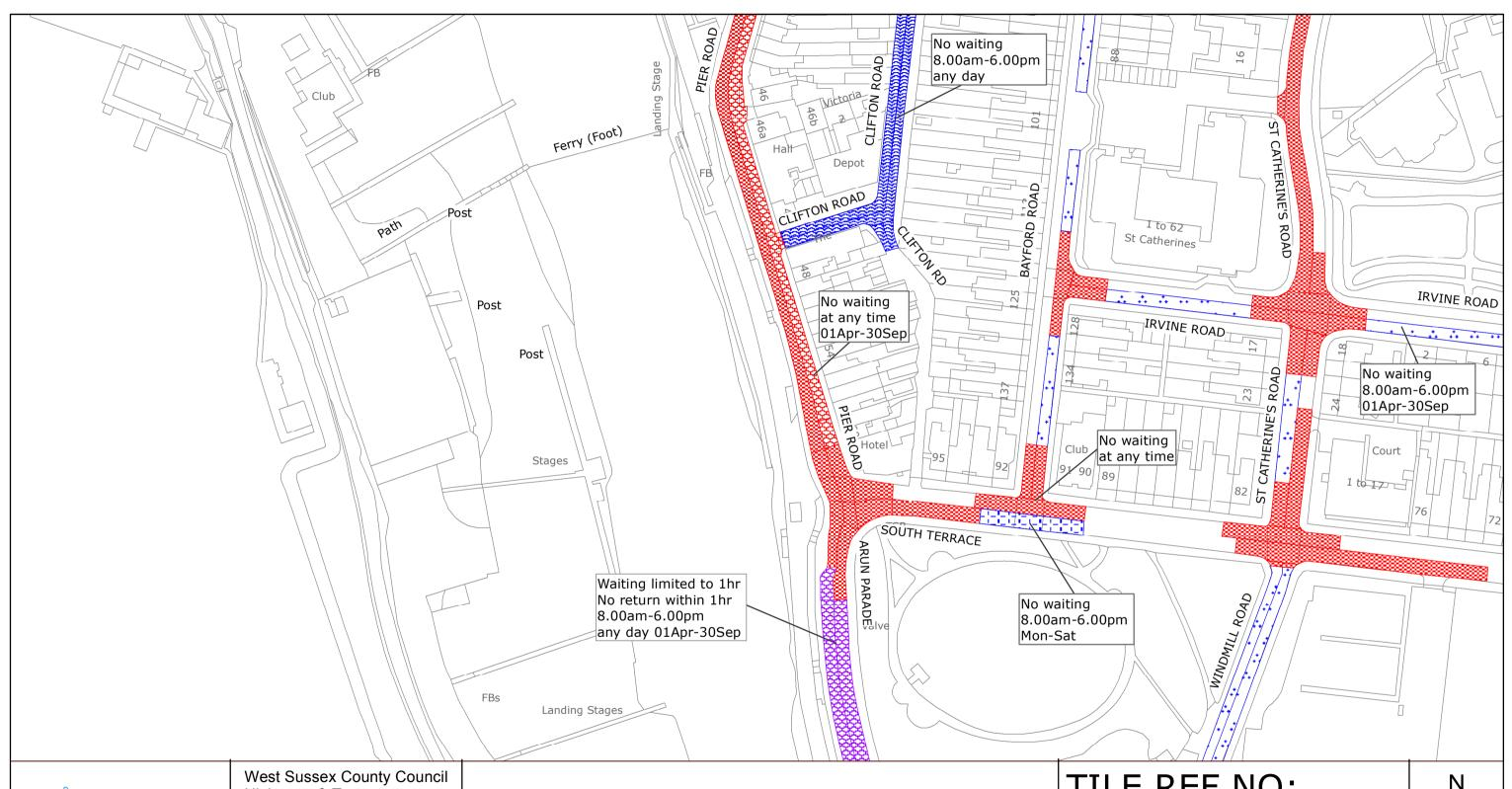
Authorised Signatory

JEA1702-MM

229467718

06/08 DELEGATED AUTHORITY







West Sussex County Council Highways & Transport The Grange Tower Street Chichester West Sussex PO19 1RH

ARUN DISTRICT: LITTLEHAMPTON

WAITING RESTRICTIONS

Reproduced from or based upon 2018 Ordnance Survey mapping with permission of the Controller of HMSO (c) Crown Copyright reserved.

Unauthorised reproduction infringes Crown copyright and may lead to prosecution or civil proceedings West Sussex County Council Licence No. 100018485

# TILE REF NO: TQ0201NES

SHEET ISSUE NO 5 SHEET ACTIVE FROM - 09/07/2018 SCALE: 1:1250 at A3 size