

THE CITY OF SOUTHAMPTON (STATIC RESTRICTIONS) (WEST) ORDER 2019

Southampton City Council in exercise of its powers under Sections 1, 2, 4, 35, 45, 46, 49 and Part IV of Schedule 9 of the Road Traffic Regulation Act 1984 (the 1984 Act) and of all other enabling powers, after consultation with the Chief Office of Police in accordance with Part III of Schedule 9 of the 1984 Act hereby makes the following Order:

PART ONE - INTRODUCTION

COMMENCEMENT AND CITATION

1.1 This Order may be cited as The City of Southampton (Static Restrictions) (West) Order 2019 and shall come into operation on the 1st June 2021 with the exception of those restrictions detailed in the plans provided in Schedule 5 which shall come into operation on the 1st July 2021.

INTERPRETATION

- **1.2** In this Order, except where otherwise stated, any reference to an article, schedule or part shall be construed as a reference to that article, schedule or part in this Order.
- **1.3** In this Order any reference to an Act, Statutory instrument or Order shall be construed as a reference to that Act, Statutory Instrument or Order as amended.
- **1.4** The restrictions specified in this Order and the attached plans apply to the full extent of the highway (or non-highway road) except for on-street parking places and off-street parking places which apply as specified in articles 4.1, 4.2 and 5.1.
- **1.5** Where any provision of this Order conflicts with the effect of the prohibition specified in Schedule 7, Part 6 Paragraph 1 of the TSRGD (bus stop clearway), the effect of prohibition specified in Schedule 7, Part 6 Paragraph 1 of the TSRGD shall take precedence.
- **1.6** Where any other provision of this Order conflicts with the effects of article 4.19, the effect of article 4.19 shall take precedence.
- **1.7** In this Order the following expressions shall have the respective meanings assigned to them:

"Car Club Vehicle" means any liveried vehicle, provided by a community car club (or similar organisation) approved in writing by the Council, which is available for the use by persons who have paid any relevant membership or other car club fee and who, by means of a real-time or advance booking system, may have use of the vehicle for a specified period.

"Council" means Southampton City Council.

"Disabled Persons Vehicle" means a vehicle displaying a valid disabled persons badge in accordance with The Disabled Persons (Badges for Motor Vehicles) (England) Regulations 2000.

"Entrance Marking" means a road marking to Schedule 7, Part 4, Item 10 of the Traffic Signs Regulations and General Directions 2016.

"Goods Vehicle" means a vehicle not towing a trailer and not exceeding 3.5 tonnes maximum gross weight which is constructed or adapted for the carrying of goods or other cargo.

"Motor Vehicle" means a mechanically propelled vehicle intended or adapted for use on roads.

"Parking Meter" means apparatus designed to indicate the time and issue a ticket indicating the payment of a charge and the period in respect of which it has been paid and/or the time at which the period paid for will expire.

"Parking Permit" means a parking permit issued by the Council under part 6 of this Order.

"Parking Ticket" means a ticket issued by a Parking Meter which indicates the payment of a charge and the period in respect of which it has been paid and/or the time at which the period paid for will expire.

"Permit Entitlement Register" means the database managed by the Council which specifies the type and number of Permits a property is eligible for, in accordance with the Councils Residents Parking Policy.

"Taxi" means a hackney carriage licensed under section 37 of the Town Police Clauses Act 1847.

"TSRGD" means the Traffic Signs Regulations and General Directions 2016.

PART TWO – PROHIBITION OF STOPPING

NO STOPPING ON ENTRANCE MARKING

- 2.1 No person shall cause or permit any vehicle to stop in the lengths of road identified on the plans in schedule 1 as "No stopping on entrance marking", during the hours specified on the plans in schedule 1.
- 2.2 Nothing in article 2.1 shall apply to a vehicle waiting in the following circumstances:
 - (a) the vehicle is being used in connection with any building, industrial or demolition operations, the removal of any obstruction of traffic, the maintenance improvement or reconstruction of the road, the laying, erection, alteration or repair of any sewer, or of any main, pipe or apparatus, for the supply of gas, water or electricity or of any telecommunications apparatus where the vehicle cannot be conveniently used for this purpose in any other place.
 - (b) the vehicle is being used by or on behalf of the Council in pursuance of a statutory power or duty where the vehicle cannot be conveniently used for this purpose in any other place.
 - (c) the vehicle is being used by or on behalf of a Statutory Undertaker in pursuance of a statutory power or duty where the vehicle cannot be conveniently used for this purpose in any other place.

NO STOPPING EXCEPT TAXIS

- 2.3 No person shall cause or permit any vehicle other than a Taxi plying for hire to stop in the lengths of road identified on the plans in schedule 1 as "No stopping except taxis", during the hours specified on the plans in schedule 1.
- 2.4 Nothing in article 2.3 shall apply to a vehicle waiting in the following circumstances:
 - (a) the vehicle is being used in connection with any building, industrial or demolition operations, the removal of any obstruction of traffic, the maintenance improvement or reconstruction of the road, the laying, erection, alteration or repair of any sewer, or of any main, pipe or apparatus, for the supply of gas, water or electricity or of any telecommunications apparatus where the vehicle cannot be conveniently used for this purpose in any other place.
 - (b) the vehicle is being used by or on behalf of the Council in pursuance of a statutory power or duty where the vehicle cannot be conveniently used for this purpose in any other place.
 - (c) the vehicle is being used by or on behalf of a Statutory Undertaker in pursuance of a statutory power or duty where the vehicle cannot be conveniently used for this purpose in any other place.

PART THREE - PROHIBITION OF WAITING AND LOADING

NO WAITING AT ANY TIME

3.1 No person shall cause or permit any vehicle to wait in the lengths of road identified on the plans in schedule 1 as "No waiting at any time".

- 3.2 Nothing in article 3.1 shall apply to a vehicle waiting in the following circumstances:
 - (a) to allow the picking up or setting down of passengers.
 - (b) to allow the opening or closing of a gate or barrier at an entrance which the vehicle requires access to or has just exited.
 - (c) the vehicle is being used in connection with any building, industrial or demolition operations, the removal of any obstruction of traffic, the maintenance improvement or reconstruction of the road, the laying, erection, alteration or repair of any sewer, or of any main, pipe or apparatus, for the supply of gas, water or electricity or of any telecommunications apparatus where the vehicle cannot be conveniently used for this purpose in any other place.
 - (d) the vehicle is being used by or on behalf of the Council in pursuance of a statutory power or duty where the vehicle cannot be conveniently used for this purpose in any other place.
 - (e) the vehicle is being used by or on behalf of a Statutory Undertaker in pursuance of a statutory power or duty where the vehicle cannot be conveniently used for this purpose in any other place.
 - (f) the vehicle is being used in connection with a wedding or funeral where the vehicle cannot be conveniently used for this purpose in any other place.
 - (g) the vehicle is waiting for the purposes of loading or unloading, provided the loading/unloading is continuous, being undertaken in a timely manner and the vehicle does not wait for a period of more than 30 minutes.
 - (h) the vehicle is a Disabled Persons Vehicle, provided the Disabled Persons Vehicle does not wait for longer than three hours and at least one hour has elapsed following a previous period of waiting by the Disabled Persons Vehicle in the same length of a road.

NO WAITING DURING RESTRICTED HOURS

- 3.3 No person shall cause or permit any vehicle to wait in the lengths of road identified on the plans in schedule 1 as "No waiting during restricted hours", during the hours specified on the plans in schedule 1.
- 3.4 Nothing in article 3.3 shall apply to a vehicle waiting in the following circumstances:
 - (a) to allow the picking up or setting down of passengers.
 - (b) to allow the opening or closing of a gate or barrier at an entrance which the vehicle requires access to or has just exited.
 - (c) the vehicle is being used in connection with any building, industrial or demolition operations, the removal of any obstruction of traffic, the maintenance improvement or reconstruction of the road, the laying, erection, alteration or repair of any sewer, or of any main, pipe or apparatus, for the supply of gas, water or electricity or of any telecommunications apparatus where the vehicle cannot be conveniently used for this purpose in any other place.
 - (d) the vehicle is being used by or on behalf of the Council in pursuance of a statutory power or duty where the vehicle cannot be conveniently used for this purpose in any other place.
 - (e) the vehicle is being used by or on behalf of a Statutory Undertaker in pursuance of a statutory power or duty where the vehicle cannot be conveniently used for this purpose in any other place.
 - (f) the vehicle is being used in connection with a wedding or funeral where the vehicle cannot be conveniently used for this purpose in any other place.
 - (g) the vehicle is waiting for the purposes of loading or unloading, provided the loading/unloading is continuous, being undertaken in a timely manner and the vehicle does not wait for a period of more than 30 minutes.
 - (h) the vehicle is a Disabled Persons Vehicle, provided the Disabled Persons Vehicle does not wait for longer than three hours and at least one hour has elapsed following a previous period of waiting by the Disabled Persons Vehicle in the same road or length of a road.

NO WAITING & NO LOADING AT ANY TIME

- 3.5 No person shall cause or permit any vehicle to wait in the lengths of road identified on the plans in schedule 1 as "No waiting & No loading at any time".
- 3.6 Nothing in article 3.5 shall apply to a vehicle waiting in the following circumstances:
 - (a) to allow the picking up or setting down of passengers.
 - (b) to allow the opening or closing of a gate or barrier at an entrance which the vehicle requires access to or has just exited.
 - (c) the vehicle is being used in connection with any building, industrial or demolition operations, the removal of any obstruction of traffic, the maintenance improvement or reconstruction of the road, the laying, erection, alteration or repair of any sewer, or of any main, pipe or apparatus, for the supply of gas, water or electricity or of any telecommunications apparatus where the vehicle cannot be conveniently used for this purpose in any other place.
 - (d) the vehicle is being used by or on behalf of the Council in pursuance of a statutory power or duty where the vehicle cannot be conveniently used for this purpose in any other place.
 - (e) the vehicle is being used by or on behalf of a Statutory Undertaker in pursuance of a statutory power or duty where the vehicle cannot be conveniently used for this purpose in any other place.

NO WAITING & NO LOADING DURING RESTRICTED HOURS

- 3.7 No person shall cause or permit any vehicle to wait in the lengths of road identified on the plans in schedule 1 as "No waiting & No loading during restricted hours", during the hours specified on the plans in schedule 1.
- 3.8 Nothing in article 3.7 shall apply to a vehicle waiting in the following circumstances:
 - (a) to allow the picking up or setting down of passengers.
 - (b) to allow the opening or closing of a gate or barrier at an entrance which the vehicle requires access to or has just exited.
 - (c) the vehicle is being used in connection with any building, industrial or demolition operations, the removal of any obstruction of traffic, the maintenance improvement or reconstruction of the road, the laying, erection, alteration or repair of any sewer, or of any main, pipe or apparatus, for the supply of gas, water or electricity or of any telecommunications apparatus where the vehicle cannot be conveniently used for this purpose in any other place.
 - (d) the vehicle is being used by or on behalf of the Council in pursuance of a statutory power or duty where the vehicle cannot be conveniently used for this purpose in any other place.
 - (e) the vehicle is being used by or on behalf of a Statutory Undertaker in pursuance of a statutory power or duty where the vehicle cannot be conveniently used for this purpose in any other place.

PART FOUR -- ON-STREET PARKING PLACES

DESIGNATION OF PARKING PLACES

- 4.1 The lengths of road identified on the plans in schedule 1 as "Limited waiting", "Permit parking", "Permit parking or limited waiting", "Car club parking", "Pay and display parking", "Loading bay", "Goods vehicle loading bay", having a width as indicated by the road markings, or in the case of signed only areas a width that extends from the centre of the carriageway to the back of the highway, are designated as parking places (hereinafter referred to as "on-street parking places").
- **4.2** The lengths of road indicated by the road marking to Schedule 7, Part 4, Item 6 of the TSRGD, and/or a sign to Schedule 1, Part 4, Item 6 of the TSRGD as being reserved for use by disabled badge holders are designated as parking places (hereinafter referred to as "on-street parking places").

USE OF PARKING PLACES

- **4.3** A vehicle left in an on-street parking place must be parked wholly within the boundaries of the on-street parking place.
- 4.4 No vehicle left in an on-street parking place shall be in a position which prevents access to any premises or which obstructs other road users.
- **4.5** The driver of a Motor Vehicle using an on-street parking place must stop the engine as soon as the vehicle is in position and must not start the engine except to change the position of the vehicle or depart from the on-street parking place.
- **4.6** Unless the prior written consent of the Council is obtained no vehicle left in an on-street parking place shall be used in connection with the sale of any goods or services except where goods (including postal parcels) are being delivered to any premises in the immediate area.

SUSPENSION OF PARKING PLACES

- **4.7** The Council or any person so authorised by the Council may suspend use of any on-street parking place or part of an on-street parking place.
- **4.8** No person shall cause or permit any vehicle to wait in an on-street parking place which has been suspended.

REMOVAL OF VEHICLES

- **4.9** Where a vehicle is in contravention of article 4.4 or article 4.8 the Council or any person so authorised by the Council or a Police Officer in uniform or a Civil Enforcement Officer may remove the vehicle or arrange for the vehicle to be removed from the on-street parking place in any manner as they consider necessary.
- **4.10** Any person removing or arranging for a vehicle to be removed under article 4.9 must make such arrangement as reasonably necessary for the reasonable safe custody of that vehicle.

LIMITED WAITING

- **4.11** No person shall cause or permit any vehicle to wait or be left in the on-street parking places identified on the plans in schedule 1 as "Limited waiting", during the hours specified on the plans in schedule 1 for longer than the period of time specified on the plans in schedule 1.
- **4.12** No person shall cause or permit any vehicle waiting or left in the on-street parking places identified on the plans in schedule 1 as "Limited waiting" during the hours specified on the plans in schedule 1 to return to that parking place within the period of time specified on the plans in schedule 1.
- 4.13 Nothing in articles 4.11 or 4.12 shall apply to a vehicle waiting or left in the following circumstances:
 - (a) to allow the picking up or setting down of passengers.
 - (b) to allow the opening or closing of a gate or barrier at an entrance which the vehicle requires access to or has just exited.
 - (c) the vehicle is being used in connection with any building, industrial or demolition operations, the removal of any obstruction of traffic, the maintenance improvement or reconstruction of the road, the laying, erection, alteration or repair of any sewer, or of any main, pipe or apparatus, for the supply of gas, water or electricity or of any telecommunications apparatus where the vehicle cannot be conveniently used for this purpose in any other place.
 - (d) the vehicle is being used by or on behalf of the Council in pursuance of a statutory power or duty where the vehicle cannot be conveniently used for this purpose in any other place.
 - (e) the vehicle is being used by or on behalf of a Statutory Undertaker in pursuance of a statutory power or duty where the vehicle cannot be conveniently used for this purpose in any other place.
 - (f) the vehicle is a Disabled Persons Vehicle.

PERMIT PARKING

- **4.14** No person shall cause or permit any vehicle to wait or be left in the on-street parking places identified on the plans in schedule 1 as "Permit parking", during the hours specified on the plans in schedule 1, unless that vehicle is displaying a valid Parking Permit for the zone specified on the plans in schedule 1.
- 4.15 Nothing in article 4.14 shall apply to a vehicle waiting or left in the following circumstances:
 - (a) to allow the picking up or setting down of passengers.
 - (b) to allow the opening or closing of a gate or barrier at an entrance which the vehicle requires access to or has just exited.
 - (c) the vehicle is being used in connection with any building, industrial or demolition operations, the removal of any obstruction of traffic, the maintenance improvement or reconstruction of the road, the laying, erection, alteration or repair of any sewer, or of any main, pipe or apparatus, for the supply of gas, water or electricity or of any telecommunications apparatus where the vehicle cannot be conveniently used for this purpose in any other place.
 - (d) the vehicle is being used by or on behalf of the Council in pursuance of a statutory power or duty where the vehicle cannot be conveniently used for this purpose in any other place.
 - (e) the vehicle is being used by or on behalf of a Statutory Undertaker in pursuance of a statutory power or duty where the vehicle cannot be conveniently used for this purpose in any other place.
 - (f) the vehicle is a Disabled Persons Vehicle.

PERMIT PARKING OR LIMITED WAITING

- **4.16** No person shall cause or permit any vehicle to wait or be left in the on-street parking places identified on the plans in schedule 1 as "Permit parking or limited waiting" during the hours specified on the plans in schedule 1 for longer than the period of time specified on the plans in schedule 1, unless that vehicle is displaying a valid Parking Permit for the zone specified on the plans in schedule 1.
- 4.17 No person shall cause or permit any vehicle waiting or left in the on-street parking places identified on the plans in schedule 1 as "Permit parking or limited waiting" during the hours specified on the plans in schedule 1 to return to that on-street parking place within the period of time specified on the plans in schedule 1 unless that vehicle is displaying a valid Parking Permit for the zone specified on the plans in schedule 1.
- 4.18 Nothing in articles 4.16 or 4.17 shall apply to a vehicle waiting or left in the following circumstances:
 - (a) to allow the picking up or setting down of passengers.
 - (b) to allow the opening or closing of a gate or barrier at an entrance which the vehicle requires access to or has just exited.
 - (c) the vehicle is being used in connection with any building, industrial or demolition operations, the removal of any obstruction of traffic, the maintenance improvement or reconstruction of the road, the laying, erection, alteration or repair of any sewer, or of any main, pipe or apparatus, for the supply of gas, water or electricity or of any telecommunications apparatus where the vehicle cannot be conveniently used for this purpose in any other place.
 - (d) the vehicle is being used by or on behalf of the Council in pursuance of a statutory power or duty where the vehicle cannot be conveniently used for this purpose in any other place.
 - (e) the vehicle is being used by or on behalf of a Statutory Undertaker in pursuance of a statutory power or duty where the vehicle cannot be conveniently used for this purpose in any other place.
 - (f) the vehicle is a Disabled Persons Vehicle.

DISABLED BADGE HOLDER PARKING

- **4.19** No person shall cause or permit any vehicle other than a Disabled Persons Vehicle to wait or be left in the on-street parking places indicated by the road marking to Schedule 7, Part 4, Item 6 of the TSRGD, and/or a sign to Schedule 1, Part 4, Item 6 of the TSRGD as being reserved for use by disabled badge holders.
- 4.20 Nothing in article 4.19 shall apply to a vehicle waiting or left in the following circumstances:
 - (a) to allow the picking up or setting down of passengers.
 - (b) to allow the opening or closing of a gate or barrier at an entrance which the vehicle requires access to or has just exited.
 - (c) the vehicle is being used in connection with any building, industrial or demolition operations, the removal of any obstruction of traffic, the maintenance improvement or reconstruction of the road, the laying, erection, alteration or repair of any sewer, or of any main, pipe or apparatus, for the supply of gas, water or electricity or of any telecommunications apparatus where the vehicle cannot be conveniently used for this purpose in any other place.
 - (d) the vehicle is being used by or on behalf of the Council in pursuance of a statutory power or duty where the vehicle cannot be conveniently used for this purpose in any other place.
 - (e) the vehicle is being used by or on behalf of a Statutory Undertaker in pursuance of a statutory power or duty where the vehicle cannot be conveniently used for this purpose in any other place.

CAR CLUB PARKING

- **4.21** No person shall cause or permit any vehicle other than a Car Club Vehicle to wait or be left in the onstreet parking places identified on the plans in schedule 1 as "Car club parking".
- 4.22 Nothing in article 4.21 shall apply to a vehicle waiting or left in the following circumstances:
 - (a) to allow the picking up or setting down of passengers.
 - (b) to allow the opening or closing of a gate or barrier at an entrance which the vehicle requires access to or has just exited.
 - (c) the vehicle is being used in connection with any building, industrial or demolition operations, the removal of any obstruction of traffic, the maintenance improvement or reconstruction of the road, the laying, erection, alteration or repair of any sewer, or of any main, pipe or apparatus, for the supply of gas, water or electricity or of any telecommunications apparatus where the vehicle cannot be conveniently used for this purpose in any other place.
 - (d) the vehicle is being used by or on behalf of the Council in pursuance of a statutory power or duty where the vehicle cannot be conveniently used for this purpose in any other place.
 - (e) the vehicle is being used by or on behalf of a Statutory Undertaker in pursuance of a statutory power or duty where the vehicle cannot be conveniently used for this purpose in any other place.

PAY AND DISPLAY PARKING

- 4.23 No person shall cause or permit any vehicle to wait or be left in the on-street parking places identified on the plans in schedule 1 as "Pay and display parking" during the hours specified on the plans in schedule 1 unless the appropriate charge for the length of stay, as specified in schedule 2, has been paid.
- **4.24** The charge described in article 4.23 shall be payable by:
 - (a) the insertion into a Parking Meter which relates to the on-street parking place of coins or notes (where such a facility is available); or
 - (b) credit or debit card at a Parking Meter which relates to the on-street parking place (where such a facility is available); or
 - (c) use of a pay by phone, pay by text or pay by app system (where such a facility is available).

- **4.25** Where a Parking Ticket has been issued from a Parking Meter it must be displayed, in the case of a vehicle fitted with a transparent windscreen so that it is facing upwards and can be entirely and easily seen from outside the vehicle, or in the case of a vehicle which is not fitted with a transparent windscreen, in a conspicuous position on the vehicle. Multiple Parking Tickets shall not be displayed.
- 4.26 The time at which the length of stay paid for will expire shall be as specified:
 - (a) on the Parking Ticket issued by the Parking Meter; or
 - (b) on a hand-held device which indicates when a charge has been paid by phone, text or app
- 4.27 A Parking Ticket shall cease to be valid at the time specified on it.
- **4.28** No person shall cause or permit any vehicle to wait in the on-street parking places identified on the plans in schedule 1 as "Pay and display parking" during the hours specified on the plans in schedule 1 after the length of stay paid for has expired as specified pursuant to article 4.26.
- **4.29** The length of stay paid for shall not be extended beyond the initial period (i.e. no meter feeding). For the avoidance of doubt this article applies even if such an extension would not cause the vehicle to wait for a period of time longer than the maximum stay period.
- **4.30** No person shall cause or permit any vehicle to wait or be left in the on-street parking places identified on the plans in schedule 1 as "Pay and display parking", during the hours specified on the plans in schedule 1 for longer than the period of time specified on the plans in schedule 1.
- **4.31** No person shall cause or permit any vehicle waiting or left in the on-street parking places identified on the plans in schedule 1 as "Pay and display parking", during the hours specified on the plans in schedule 1 to return to that on-street parking place within the period of time specified on the plans in schedule 1.
- **4.32** Nothing in articles 4.23, 4.28, 4.29, 4.30 or 4.31 shall apply to a vehicle waiting or left in the following circumstances:
 - (a) to allow the picking up or setting down of passengers.
 - (b) to allow the opening or closing of a gate or barrier at an entrance which the vehicle requires access to or has just exited.
 - (c) the vehicle is being used in connection with any building, industrial or demolition operations, the removal of any obstruction of traffic, the maintenance improvement or reconstruction of the road, the laying, erection, alteration or repair of any sewer, or of any main, pipe or apparatus, for the supply of gas, water or electricity or of any telecommunications apparatus where the vehicle cannot be conveniently used for this purpose in any other place.
 - (d) the vehicle is being used by or on behalf of the Council in pursuance of a statutory power or duty where the vehicle cannot be conveniently used for this purpose in any other place.
 - (e) the vehicle is being used by or on behalf of a Statutory Undertaker in pursuance of a statutory power or duty where the vehicle cannot be conveniently used for this purpose in any other place.
 - (f) the vehicle is a Disabled Persons Vehicle.

LOADING BAY

- **4.33** No person shall cause or permit any vehicle to wait or be left in the on-street parking places identified on the plans in schedule 1 as "Loading bay" during the hours specified on the plans in schedule 1, unless that vehicle is waiting for the purpose of loading or unloading goods.
- **4.34** No person shall cause or permit any vehicle waiting or left for the purpose of loading or unloading goods in the on-street parking places identified on the plans in schedule 1 as "Loading bay" during the hours specified on the plans in schedule 1 to wait for longer than the period of time specified on the plans in schedule 1.
- **4.35** No person shall cause or permit any vehicle waiting or left for the purpose of loading or unloading goods in the on-street parking places identified on the plans in schedule 1 as "Loading bay", during the hours specified on the plans in schedule 1, to return to that on-street parking place within the period of time specified on the plans in schedule 1.

- **4.36** Nothing in articles 4.33, 4.34 or 4.35 shall apply to a vehicle waiting or left in the following circumstances:
 - (a) to allow the picking up or setting down of passengers.
 - (b) to allow the opening or closing of a gate or barrier at an entrance which the vehicle requires access to or has just exited.
 - (c) the vehicle is being used in connection with any building, industrial or demolition operations, the removal of any obstruction of traffic, the maintenance improvement or reconstruction of the road, the laying, erection, alteration or repair of any sewer, or of any main, pipe or apparatus, for the supply of gas, water or electricity or of any telecommunications apparatus where the vehicle cannot be conveniently used for this purpose in any other place.
 - (d) the vehicle is being used by or on behalf of the Council in pursuance of a statutory power or duty where the vehicle cannot be conveniently used for this purpose in any other place.
 - (e) the vehicle is being used by or on behalf of a Statutory Undertaker in pursuance of a statutory power or duty where the vehicle cannot be conveniently used for this purpose in any other place.

LOADING BAY FOR GOODS VEHICLES

- 4.37 No person shall cause or permit any vehicle to wait or be left in the on-street parking places identified on the plans in schedule 1 "Goods vehicle loading bay" during the hours specified on the plans in schedule 1, unless that vehicle is a Goods Vehicle waiting for the purpose of loading or unloading goods.
- **4.38** No person shall cause or permit any Goods Vehicle waiting or left for the purpose of loading or unloading goods in the on-street parking places identified on the plans in schedule 1 as "Goods vehicle loading bay", during the hours specified on the plans in schedule 1 to wait for longer than the period of time specified on the plans in schedule 1.
- **4.39** No person shall cause or permit any Goods Vehicle waiting or left for the purpose of loading or unloading goods in the on-street parking places identified on the plans in schedule 1 as "Goods vehicle loading bay", during the hours specified on the plans in schedule 1 to return to that on-street parking place within the period of time specified on the plans in schedule 1.
- 4.40 Nothing in articles 4.37, 4.38 or 4.39 shall apply to a vehicle waiting or left in the following circumstances:
 - (a) to allow the picking up or setting down of passengers.
 - (b) to allow the opening or closing of a gate or barrier at an entrance which the vehicle requires access to or has just exited.
 - (c) the vehicle is being used in connection with any building, industrial or demolition operations, the removal of any obstruction of traffic, the maintenance improvement or reconstruction of the road, the laying, erection, alteration or repair of any sewer, or of any main, pipe or apparatus, for the supply of gas, water or electricity or of any telecommunications apparatus where the vehicle cannot be conveniently used for this purpose in any other place.
 - (d) the vehicle is being used by or on behalf of the Council in pursuance of a statutory power or duty where the vehicle cannot be conveniently used for this purpose in any other place.
 - (e) the vehicle is being used by or on behalf of a Statutory Undertaker in pursuance of a statutory power or duty where the vehicle cannot be conveniently used for this purpose in any other place.

PART FIVE – OFF-STREET PARKING PLACES

DESIGNATION OF OFF-STREET PARKING PLACES

5.1 The areas identified on the plans in schedule 1 as "Permit parking (off-street)" are designated as parking places (hereinafter referred to as "off-street parking places").

USE OF OFF-STREET PARKING PLACES

- 5.2 A vehicle left in an off-street parking place must be parked wholly within a marked parking bay (if provided).
- 5.3 No vehicle left in an off-street parking place shall be in a position which prevents access to any premises or which obstructs other road users.
- 5.4 The driver of a Motor Vehicle using an off-street parking place must stop the engine as soon as the Motor Vehicle is in position and must not start the engine except to change the position of the Motor Vehicle or depart from the an off-street parking place.
- 5.5 Unless the prior written consent of the Council is obtained no vehicle left in an off-street parking place shall be used in connection with the sale of any goods or services except where goods (including postal parcels) are being delivered to any premises in the immediate area.

SUSPENSION OF OFF-STREET PARKING PLACES

- **5.6** The Council or any person so authorised by the Council may suspend use of any off-street parking place or part of an off-street parking place.
- 5.7 No person shall cause or permit any vehicle to wait in an off-street parking place which has been suspended.

REMOVAL OF VEHICLES

- **5.8** Where a vehicle is in contravention of article 5.3 or article 5.7 the Council or any person so authorised by the Council or a Police Officer in uniform or a Civil Enforcement Officer may remove the vehicle or arrange for the vehicle to be removed from the off-street parking in any manner as they consider necessary.
- 5.9 Any person removing or arranging for a vehicle to be removed under article 5.8 must make such arrangement as reasonably necessary for the reasonable safe custody of that vehicle.

PERMIT PARKING (OFF-STREET)

- 5.10 No person shall cause or permit any vehicle to wait or be left in the off-street parking places identified on the plans in schedule 1 as "Permit parking (off-street)", during the hours specified on the plans in schedule 1, unless that vehicle is displaying a valid Parking Permit for the zone specified on the plans in schedule 1.
- 5.11 Nothing in article 5.10 shall apply to a vehicle waiting or left in the following circumstances:
 - (a) to allow the picking up or setting down of passengers.
 - (b) to allow the opening or closing of a gate or barrier at an entrance which the vehicle requires access to or has just exited.
 - (c) the vehicle is being used in connection with any building, industrial or demolition operations, the removal of any obstruction of traffic, the maintenance improvement or reconstruction of the road, the laying, erection, alteration or repair of any sewer, or of any main, pipe or apparatus, for the supply of gas, water or electricity or of any telecommunications apparatus where the vehicle cannot be conveniently used for this purpose in any other place.
 - (d) the vehicle is being used by or on behalf of the Council in pursuance of a statutory power or duty where the vehicle cannot be conveniently used for this purpose in any other place.
 - (e) the vehicle is being used by or on behalf of a Statutory Undertaker in pursuance of a statutory power or duty where the vehicle cannot be conveniently used for this purpose in any other place.
 - (f) the vehicle is a Disabled Persons Vehicle.

PART SIX - PARKING PERMITS

ELIGIBILITY FOR PARKING PERMITS

6.1 Any person, partnership or body corporate who meets the criteria specified in column 4 of schedule 3 shall be eligible for a Parking Permit of the type specified in column 1 of schedule 3 of the corresponding row.

APPLICATION FOR PARKING PERMITS

- 6.2 An application for a Parking Permit must be made in the manner specified by the Council.
- **6.3** The Council may require an applicant to produce such evidence as considered necessary to verify the information provided as part of the application for a Parking Permit.

ISSUE OF PARKING PERMITS

- 6.4 On receipt of an application made under the provisions of this Order, the Council upon being satisfied that the applicant is eligible and meets all relevant requirements may issue a Parking Permit.
- 6.5 The charge for the issue of each Parking Permit shall be as specified in column 2 of schedule 3, valid for the length of time specified in column 3 of schedule 3.
- 6.6 A duplicate Parking Permit may be issued by the Council if the original Parking Permit has been lost, stolen, or becomes mutilated, defaced, faded discoloured or otherwise illegible.
- 6.7 There will be a charge of £13.00 of the issue of each duplicate Parking Permit.
- 6.8 The Council reserves the right to vary the policy, charges and terms for the issue of a Parking Permit as it considers appropriate and may provide written notice of any such variation as it considers appropriate.
- 6.9 Notwithstanding the preceding articles, the issuing of Parking Permits is at the complete discretion of the Council and exceptionally Parking Permits may be issued as the Council considers appropriate.

VALIDITY OF PARKING PERMITS

- 6.10 A Parking Permit shall only be valid for use within the zone(s) in respect of which it was issued and when used in accordance with the conditions of use specified in column 5 of schedule 3.
- 6.11 A Parking Permit shall cease to be valid in the following circumstances:
 - (a) After the expiry date specified on it,
 - (b) The Parking Permit holder ceases to be eligible for the Parking Permit,
 - (c) The withdrawal of the Parking Permit by the Council,
 - (d) A duplicate Parking Permit is issued by the Council.

WITHDRAWAL AND SURRENDER OF PARKING PERMITS

- 6.12 A Parking Permit holder may surrender a Parking Permit to the Council at any time.
- 6.13 A Parking Permit holder must surrender a Parking Permit to the Council in the circumstances specified in article 6.11.
- 6.14 The Council may serve notice of the withdrawal of a Parking Permit in writing to the Parking Permit holder at the address given on the application or at any other address believed to be the parking permit holders residence or place of business; on receipt of this notice the Parking Permit holder shall surrender the Permit to the Council within 14 days.

FORM OF PARKING PERMITS

- 6.15 A Parking Permit shall be in writing and shall include the following particulars:
 - (a) An indication of the location or locations where the Parking Permit is valid for use
 - (b) The expiry date of the Parking Permit
 - (c) An indication that the Parking Permit was issued by the Council

DISPLAY OF PARKING PERMITS

6.16 A Parking Permit must be displayed in the case of a vehicle fitted with a transparent windscreen on the inside surface of the windscreen so that it is facing upwards and can be entirely and easily seen from outside the vehicle or in the case of a vehicle not fitted with a transparent windscreen, in a conspicuous position on the vehicle.

PART SEVEN – EXEMPTIONS

GENERAL EXEMPTIONS

- 7.1 Nothing in this Order shall prohibit any vehicle from waiting or stopping for as long as necessary in the following circumstances:
 - (a) The vehicle is directed to wait or stop by or with the permission of a Police Officer in uniform or a Civil Enforcement Officer, or where written permission has been provided by the Council.
 - (b) The vehicle is being used for fire and rescue (within the meaning of the Fire and Rescue Services Act 2004), ambulance (including providing a response to an emergency at the request of an NHS ambulance service), bomb or explosive disposal, special forces, police or National Crime Agency purposes and the observance of a provision of this order would be likely to hinder the use of that vehicle for the purpose for which it is being used
 - (c) Where the vehicle is prevented from proceeding by circumstances beyond the drivers control or in order to prevent an accident
 - (d) The vehicle cannot be moved due to an unavoidable breakdown.

PART EIGHT -- CONTRAVENTION & REVOCATIONS & EFFECT

CONTRAVENTION

8.1 Any person or vehicle failing to comply with the provisions of this Order shall be in contravention of it and a penalty charge shall be payable.

REVOCATIONS & EFFECTS

- 8.2 This Order revokes The City of Southampton (Hollybrook Cemetery) Order 2016.
- 8.3 The provisions in The City of Southampton (Residents Parking) (Zones 1-12 & 16) Order 2014 (as varied) and The City of Southampton (Various Roads) (Prohibition and Restriction of Waiting) Traffic Regulation Order 2011 (as varied), insofar as they apply to the order area shown in schedule 4 shall cease to have effect.

THE COMMON SEAL of SOUTHAMPTON CITY COUNCIL was hereunto affixed this 26th day of MAY 2021

in the presence of

m

Authorised Signatory



List of Schedule (for information only)

Schedule	Description
1	Plans
2	Pay and Display Tariffs
3	Parking Permits
4	Plan of Order Area
5	Provisions coming into operation from 1 st July 2021

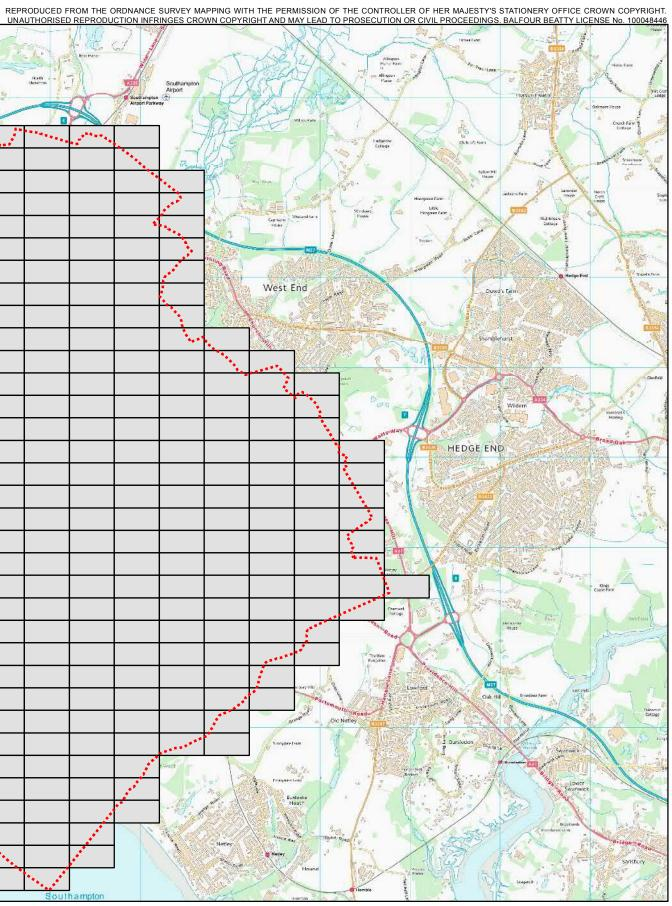


The City of Southampton (Static Restrictions) (West) Order 2019

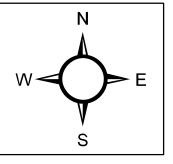
SCHEDULE 1 – RESTRICTIONS PLANS

Hardinger Contraction	Ton Long	E.			1		C) Ice	lenn Sola i	- "Pas						THORISED F		7 91	VGES CROU	<u>NN COPYR</u>		
Construction of the Constr	38		-	A A A	çĩa	Ve	and -	S JS MA	edicticus			A	3-4			Rose Manor			AT.	1982	4
California California	H.	10		Active State	enhams	- (²⁺²		C8	· - C9.				Stone Fork H	1.1	ibiterin 1		South ampton Airport Parkway	Scuthampton Airport	-XU	ST.	TA
		Upton		D4 .		D6	. D7	D8 /	D9	*****		*******								12th	Willow Farm
The second second			1000 Parts	E4	E5	É6	E7	- E8	Ę9				Acres		*******		•	17	The		
1 Designation		Nursli	F3	F 4	F5	F6	F7	F8	F9								••••	Product	ER -		
Histreet			G3	G4	G5	G6	G7	G8	G9											Ha YAA	
Redaysi		E 12	H3	H4 4	H5	H6 16	H7	H8 18	- H9 - 19										A.C.	Capitoni Istas	Westerd for it
		J2	J3	14 J4	J5	J6 1	- 17 J7	J8	J9											501	M27
		K2	K3	K4	K5	K6	K7	K8	K9									and the second	thing By	AND A	XE
The ALES	XX	••• L2	L3	L4	L5/	L6	SeelL7	L8	uL.9mm											West	End
tes.wood	M.1	M2	M3*	M4	M5	M6 .	M7	M8	M9											an analysis	
Calmore Party Category	N1	N2	N3	N4	N5	N.6	N7	N8	N9												
	01	02	03	04	05	O6	07	80	09	010 *											
Hammond's Green	P.1	P2.	" P3	, P4	P5	P6	P7	shirt P8	P9	P10											
	Q1	Q2,	Q3	Q4	Q5	Q6	Q7	Q8	Q9												
TOT.TON	R1	R2	R3	R4	R5	- R6	R7	R 8	R9 4												
Biokenford Mushington	MELS-	S2	S3	S4	S5	S6	S7	S8	S9												<u> </u>
stures	2 A	T2 U2	T3 U3	T4 U4	U5		17 U7	T8 U8	T9 U9-												-
		V2	V3	V4	V5	V6	V7	V8	V9	V10											-
E Konsteiner		Turytertition Citings	W3	W4	W5	W6	W7	W8	Pat W9	W10											-
3 S / C. S.	100	CON S	X3	X4	X5	X6	X7	X8	X9	1999 (- <u> 1</u> 2											-
Toxinits		And share	Sel 4	Y4	¥5	4200	Ý7.	Y8	Y9												
Courter 1938		Hirykeer SCB Farm	Ruty Duty Sheeld	20	The second se			Z8	Z9												
Devices	K S	1 20	0-		in le	S.C.S.	En P		AA9												
NS Materine Far	X		S-S-	A.		and the		hind	AB9	•••											• • •
	n/5#400	an ana		Mare Mare	wood		and a	B - 4	XÃ	****											o tony vila
hunt film and the set of same			in a constant	when friday a		Aller SC.	inter 1				1. 								فمعمقتهن		- A CONTRACTOR
Seenaa tan		1		and the second	2				-												or ^{ene} s
Lander Wood	Yards Hill	t Die Elastowex Som gelewnod Cottage		A.C.	anger	45 arm Vbcl's Farm	X	3		\mathcal{A}		•								Socrate	2016.04
Cattop Inskel Griter	A week	uneral La	B.o Cipu	i Lodge		malar com	· · ·			· /									01 1.	- Pringer	atan ¹
mentagy britante	n Artes	Superson fam E	Staplewood Hill	5	Se Dime 5			A				*****	*****			•		- 19 . I	se and		Litlocks Heath
New harr	Constant Press	Garona Tolga Cor	fam T G	veat e Farm		The second	X	S			X							SU.		A Luine	
samedagan Participation	3	waa Law (nd Farm		× S	-	No.	N.V.	No. 1	100°			NAN NAN	pi l	····		•••	1 State	1 1	Netley States at	Netley	No.
traigée	kerry 9	,		a furctured farm	(B)	3		New Poler		Form Con	Han Lag	Z /		•	••••			A.		X	Hound
A MARINE	V I		ere fam Poar	4		1 De	3	Ginage //	ALIAN.	N	AL ST	Mar Se	a.		Southa	mpton		16	Ser .	(M	in our man

The City	of Southampton (Static Restrictions) (West) Order 2019	Scale @ A3:	1:42,000
Key:	Locator Plan	Scale @ AS.	1.42,000
- City Boundry		Date:	03/06/2019
- Order Area			03/00/2019







THE CITY OF SOUTHAMPTON (STATIC RESTRICTIONS) (WEST) ORDER 2019 STREET GAZETTER

STREET NAME	MAP	REFERE	ENCE									
ABBOTSFIELD CLOSE	G8				Γ							
ABERCROMBIE GARDENS	G6	H6										
ALBANY ROAD	S7	S8										
ALDER ROAD	15	J5	К5									
ALDERMOOR AVENUE	H6	16	J6									
ALDERMOOR CLOSE	H8											
ALDERMOOR ROAD	H6	H7	H8	15	16	17	18					
ALDERNEY CLOSE	14											
ALEXANDRA ROAD	U9											
ALL SAINTS CLOSE	N3											
ALMOND ROAD	U7	U8			\vdash							
AMPTHILL ROAD	R7	S6	S7									
ANDERBY ROAD	L3											
ANDOVER ROAD	U8	U9										
ANDROMEDA ROAD	H4	H5	14	1	1	1	1					
ANGLESEA ROAD	N7	07		1	<u> </u>	1	1					
ARCADIA CLOSE	J7			1	1	1	1		1	1		
ARLISS ROAD	M5	M6	N5	N6	1	1	1					
ARMSTRONG COURT	F5			1	1	1	1					
ARNHEIM CLOSE	H8	18										
ARNHEIM ROAD	H8	18										
ARTHUR ROAD	R9	S9	Т9									
ASHMEAD ROAD	J5	К4	К5	<u> </u>	<u> </u>							
ATHERFIELD ROAD	J3	К3	К4	L4								
ATHERLEY ROAD	R9	S9	Т9	<u> </u>	<u> </u>							
AUCKLAND ROAD	R4	S4		<u> </u>	<u> </u>							
AVRO CLOSE	S5		<u> </u>	<u> </u>	<u> </u>							
BALMORAL CLOSE	E7	F7	F8	<u> </u>	<u> </u>							
BANGOR ROAD	S7											
BARONS MEAD	J4				\vdash							
BARTERS CLOSE	N5	05										
BEATRICE ROAD	R8											
BEAULIEU CLOSE	G7											
BEECH ROAD	Т7											
BEECHFIELD COURT	Q6											
BELLEMOOR ROAD	M8	M9	N8	N9								
BENSON ROAD	Q7											
BERWICK CLOSE	F5											
BEULAH ROAD	06			1	<u> </u>	1	1					
BIDEFORD CLOSE	N3			1	1	1	1		1	1		
BINDON CLOSE	L6	M5	M6	1	1	1	1					
BINDON ROAD	L5	L6	M5	M6		1	1					
BINSEY CLOSE	P4	Q4		1	1	1	1		1	1		
BIRCH CLOSE	К6			1	1	1	1		1	1		
BIRCH ROAD	К5	K6		1	1	1	1		1	1		
BLACKBUSHE CLOSE	G5			1	<u> </u>	1	1					
BLADON ROAD	L8			1	1	1	1		1	1		
BLAKENEY ROAD	К3	L3		1	1	1	1		1	1		
		└──	<u> </u>	┥────	+	1	1	 			 	<u> </u>
BLEAKLOW CLOSE	Q5											

STREET NAME	MAP	REFER	ENCE									
BLIGHMONT CRESCENT	S6	T6	T7			1	1	1				
BLYTH CLOSE	L3											
BONIFACE CRESCENT	13	14	13	J4	КЗ							
BORROWDALE ROAD	N4	04										
BOUNDARY CLOSE	S4	-										
BOURNE AVENUE	N8											
BOURNE ROAD	V9											
BRACKEN LANE	M6	N6										
BRADLEY GREEN	H7	17										
BRAISHFIELD CLOSE	M5	N5										
BRAMBLING CLOSE	E7											
BRAMSTON ROAD	08	P8										
BRANKSOME AVENUE	N8	08										
BRANSBURY CLOSE	G7	H7										
BREAN CLOSE	K3											
BRENDON GREEN	P5	Q4	Q5									
BRIARSWOOD	M7	N7		1	1			1				
BRIDGEWATER COURT	U8		1	1	1			1				
BRIDLINGTON AVENUE	08	09	P8									
BRIGHTSIDE ROAD	K5	L5										
BROOK VALLEY	M5											
BROOKSIDE AVENUE	R5	S5										
BROOKWOOD ROAD	03	P3	Q3									
BROUGHTON CLOSE	N5											
BROWNHILL COURT	J3	К3										
BROWNHILL WAY	13	14	J3	КЗ								
BUCHANAN ROAD	E5											
BUCKLEY COURT	M6	N6										
BURGESS ROAD	К9											
BUTTERMERE CLOSE	L3	L4	M3	M4								
CAISTOR CLOSE	G5	H5	H6									
CALDER CLOSE	P3											
CANNON STREET	P7											
CARLISLE ROAD	06											
CASTLESHAW CLOSE	Q4	R4										
CATERAN CLOSE	04	P4										
CAWTE ROAD	S8	Т8										
CECIL AVENUE	06											
CEDAR AVENUE	P8		1	1	1		1	1				
CENTRAL STATION BRIDGE	V9	W9	1	1	1	1	1	1				
CHALFONT COURT	M6	1	1	1	1	1	1	1				
CHALYBEATE CLOSE	17	M7	1	1		1	1	1				
CHARLTON ROAD	Q8	R9		1								
CHELVESTON CRESCENT	H5	15		1					1	1	1	
CHERRY WALK	Q7	Q8		1				1				
CHERWELL CRESCENT	03	P3	1	1		1		1				
CHESTNUT ROAD	L6	M6										
CHEVIOT CRESCENT	P4	1	1	1	1	1	1	1				
CHEVIOT ROAD	04	P4	Q4	1				1				
CHILTERN GREEN	Q4		1	1				1				

STREET NAME	MAP	REFERE	INCE									
CHISHOLM CLOSE	E5	F5										
CHURCH END	Q7	Q8	R8		<u> </u>	<u> </u>	<u> </u>					
CHURCH END SERVICE ROAD	Q7	Q8	110									
CHURCH STREET	Q7 N7	<u>ц</u> а N8	07	P7	<u> </u>		<u> </u>					
CLAREMONT CRESCENT	R6	S6	0/	F 7								
CLAREMONT ROAD	Q6	30 R6										
CLARENDON ROAD	06	P6	<u> </u>		<u> </u>	<u> </u>	<u> </u>					
CLEASBY CLOSE	R4	FU	<u> </u>		<u> </u>	<u> </u>						
CLIFF ROAD	K4 V8					<u> </u>						
			<u> </u>		<u> </u>	<u> </u>						
CLIFTON ROAD COLEBROOK AVENUE	Q6 N8		├──	───	├───	├──	├───	┣───				
COLNE AVENUE	K3	L3	<u> </u>		<u> </u>	<u> </u>	<u> </u>					
		L3 P3	┣───		──	┣───	──	┢────				
	03	P3	<u> </u>			<u> </u>		<u> </u>				
	V9	16		16		┣───		┣───				
CONIFER ROAD	15 N 2		J5	J6	──	┣───	──	├───				
COPPLAND ROAD	N3	03	┣──	──	<u> </u>	┣──	<u> </u>	┣──				
	J3	K3	├──	┨────	├	├──	├	 				
COTSWOLD ROAD	P4	Q4	┝───			┝──	──	<u> </u>				
COWDRAY CLOSE	G7	H7	──	┨────	──	──	──	<u> </u>				
COWLEY CLOSE	K4	L4	<u> </u>	──	──	┣──	—	<u> </u>				
COXFORD CLOSE	K5	L5	L6		<u> </u>	<u> </u>	──	$\left \right $				
COXFORD DROVE	15	J5	K5									
COXFORD ROAD	E8	F8	G8	17	18	J7	К5	K6	K7	L5		
CRABWOOD CLOSE	M4		<u> </u>									
CRABWOOD ROAD	M4	M5	<u> </u>									
CRACKNORE ROAD	V8		<u> </u>									
CRANBOURNE CLOSE	09											
CREIGHTON ROAD	S5	T5		<u> </u>								
CRIGDON CLOSE	04	P4										
CROMARTY ROAD	F4	G3	G4	<u> </u>								
CROMER ROAD	M3											
CROWN STREET	07	P7										
CROYDON CLOSE	G6	H6										
CUCKMERE LANE	03		<u> </u>	<u> </u>	\vdash	<u> </u>	\vdash					
CUMBRIAN WAY	P4	P5	Q4									
CUNARD AVENUE	P8	Q8										
CURLEW CLOSE	F7											
DALE ROAD	17	M7	M8									
DALE VALLEY CLOSE	17	L8										
DALE VALLEY GARDENS	K7	K8	L8									
DALE VALLEY ROAD	17	18	J8	K7	K8							
DARLINGTON GARDENS	08	09										
DARWIN ROAD	R9											
DAWLISH AVENUE	08	P8	Р9									
DERWENT ROAD	N3											
DEVON MEWS	U9	V9										
DIDCOT ROAD	N7											
DOLTON ROAD	J5	İ		1								
DUNBAR CLOSE	F5			1								
DUNKIRK CLOSE	H8	1		1								
DUNKIRK ROAD	H8	18			<u> </u>		<u> </u>					
	-				·			L				
DUNSTER CLOSE	E8	F8										

STREET NAME	MAP	REFERI	ENCE							
DYER ROAD	S8									
DYMOTT CLOSE	U8	V8	1							
EASTBOURNE AVENUE	P8	P9								
EASTCHURCH CLOSE	15									
EDITH HAISMAN CLOSE	V9									
EDWARD ROAD	R7									
ELGIN ROAD	V8									
ELMES DRIVE	R5	S4	S5							
EMSWORTH ROAD	P7	Q7	55							
ENDEAVOUR CLOSE	Q6	Q7	R6							
ENGLISH ROAD	R6	R7								
ENNERDALE ROAD	M4	117								
EVELYN CRESCENT	P9									
EVENLODE ROAD	M3	N3	03							
FAIRISLE ROAD	G4	H4	03							
FALAISE CLOSE	H8	114								
FALAISE CLOSE	по Q6									
FAERLAND ROAD	Q6 G4									
FAWLEY ROAD	04 T6									
	E6	<u> </u>	T 0							
	R8	S8	T8	64						
	R3	R4	S3	S4						
FLAMBOROUGH CLOSE	K3									
FORBES CLOSE	E5		67							
	Q7	R7	S7	Т7	U7					
FRASER CLOSE	E5									
FRESHFIELD ROAD	S7							 		
FRESHFIELD SQUARE	S7									
FROGMORE LANE	J3	КЗ								
FUCHSIA GARDENS	L8							 		
FULMAR CLOSE	F6	F7								
GANNET CLOSE	F6									
GATWICK CLOSE	G6									
GEMINI CLOSE	H4	H5	14	15						
GLENCOYNE GARDENS	M4									
GOLDCREST GARDENS	F6									
GOODWIN CLOSE	L3									
GRAFTON GARDENS	G8									
GRANGE ROAD	N6	06								
GREEN LANE	К4	L3	L4							
GREEN PARK ROAD	Q3	R3	R4	 	 					
GREVILLE ROAD	R9		 	 	 					
GREYWELL AVENUE	17			 	 	 				
GROVE ROAD	R8	S7	S8							
GUERNSEY CLOSE	13	J3		<u> </u>	<u> </u>	<u> </u>				
GURNEY ROAD	P8	Q8		L	<u> </u>					
HAMELDON CLOSE	Q4	R4								
HANLEY ROAD	Р9		 	<u> </u>	 	 				
HARDWICKE CLOSE	L5	M5								
HARDY CLOSE	T7									
HARLAND CRESCENT	N8	N9								
HARLYN ROAD	04	05								
HAROLD ROAD	R8	S8								

STREET NAME	MAP	REFER	RENCE										
HARRIER CLOSE	E6												
HAWESWATER CLOSE	M4												1
HAWFINCH CLOSE	E6	1		1	1	1		1	1	1	1		1
HAYBURN ROAD	L3										1		
HELVELLYN ROAD	P4	Q4											
HENRY ROAD	R7												
HENTY ROAD	P6												
HEWITT'S ROAD	V9												
HEYSHAM ROAD	Q7	R7											
HIGHCLERE ROAD	19												
HILL FARM ROAD	Т9												
HILL LANE	19	L9	M9	N9	09	Р9	R9	S9	Т9	U9	V9		
HOLKHAM CLOSE	К3												
HOLLAND PLACE	M6	N6											
HOLLY OAK ROAD	16												
HOLLYBROOK AVENUE	K8			1							1		1
HOLLYBROOK CLOSE	M7			1	1		1	1					\vdash
HOLLYBROOK ROAD	к8	L8		1	1	1	1	1	1		1		1
HORNCHURCH ROAD	G5	H5		-			+						1
HOWARD ROAD	58	S9	Т8										1
HOWARDS GROVE	08	P7	P8	Q7									1
HUNTON CLOSE	18	K8	1.0	<u> </u>	+	-	+	+	+			-	\vdash
HYDE CLOSE	07			+	+	-	+	+	+			-	\vdash
IMPERIAL AVENUE	Q7	R7	+	+	+		+	+	-				-
INGLETON ROAD	N3	117	-						+	-			
IRVING ROAD	N5		-						+	-			
ISIS CLOSE	P3												
IVANHOE ROAD	N9												
JANSON ROAD	P8	Q8	R8										
JERSEY CLOSE	13		110										
JESSAMINE ROAD	L6	M6	M7										
JEX BLAKE CLOSE	17	1410	1017						+				
JUPITER CLOSE	17	J4	-						+	-			
KELLETT ROAD	09	14							+	+			-
KELSTON CLOSE	R6		+	+	+		+	+	-				-
KENDAL AVENUE	M3	N3	03	Р3	P4	Q4	-	-	-			<u> </u>	
KENNEDY ROAD	15	J4	15	13	F'4	<u>U</u> 4	-						\vdash
KENTISH ROAD	R7	J4 R8	57	S8	+		+						\vdash
KERN CLOSE	К7 К4	110	57	30			-						\vdash
KESTREL CLOSE	F6			+	+		+	+					-
KINETON ROAD	09			+	+		+						\vdash
KING EDWARD AVENUE	09	P6	+	+	+		+	+					-
KING EDWARD AVENUE	P5	P6 Q5	R5	S5	T5		+	+					-
	R6	Q5 R7	C/I	35	15		+	+					
KINGSLEY ROAD	к6 Т8	к7 Т9	+	+	+		+						┝
KINGSTON ROAD		-	+	+			+						├
LAKELANDS DRIVE	T7	U7	17.4									<u> </u>	
LANCASTER ROAD	J4	J5	К4				+						┣─
LANDGUARD ROAD	T9	U9	+				+						┡
	P4	P5										<u> </u>	<u> </u>
LANGLEY ROAD	S6		_			_	-	_					<u> </u>
LANGRISH ROAD	H7			1	1		1	1	1	1	1	L	
LANSDOWNE ROAD	Q6	R6							1				

STREET NAME	MAP	REFERI	ENCE										
LAUNDRY ROAD	17	K6	L6	M7	Γ		1						
LAWNSIDE ROAD	Q6	-		<u> </u>	<u> </u>								
LEICESTER ROAD	M9			<u> </u>	<u> </u>								
LEIGHTON AVENUE	Q7			<u> </u>	<u> </u>								
LEMON ROAD	Q7	R7		<u> </u>	 								
LENNOX CLOSE	F4	F5											
LEWIS SILKIN WAY	H6				<u> </u>								
LINCOLN COURT	M9			 	 								
LINDEN ROAD	16				 								
LINFORD CRESCENT	18	К8											
LINK ROAD	J4	K4											
LISBON ROAD	тя			 	 								
	M5	N5											
LOGAN CLOSE	F4	F5											
LONGLEAT GARDENS	G7	H7											
LONGLEAT GARDENS	G7 G5	н7 Н5	15		┝──								
LORDS HILL CENTRE EAST	G5 G4	G5	H4	H5	15								
LORDS HILL CENTRE WEST	G4 F5	G5 F7	H4 G4	H5 G5	15 G6	G7	H4	Н7	Цо	14			
	18		-		GB	67	H4	H/	H8	14			
		19	18	19	──								
	19				┣──								
	H8	18	18 18	19	──								
	J3	J4	К3	──	—							<u> </u>	
	M9												
	K8	К9	L9	M9	N9								
	L3	L4	┢───		┣──								
LULWORTH GREEN	L3	L4	┣───		┣──								
LUMSDEN AVENUE	Q8	R8	──	<u> </u>	┣──		 						
LUNDY CLOSE	G4	──	──	──	—		 					<u> </u>	
LYBURN CLOSE	H7	17	──	──	—	<u> </u>	 					ļ	
MALIN CLOSE		H4	──	──	_		 						
MALMESBURY PLACE	R8	S8	──				 					<u> </u>	
MALMESBURY ROAD	R8	R9	S8	──									
MALVERN ROAD	K8	L8	<u> </u>										
MALWOOD AVENUE	18	J9	K8	<u> </u>	<u> </u>								
MANDELA WAY	V9	<u> </u>	<u> </u>	<u> </u>	<u> </u>								
MANOR HOUSE AVENUE	S4	T4	<u> </u>	┣──	┣──								
MANSEL COURT	M3	\vdash	\vdash	\vdash	\vdash								
MANSEL ROAD EAST	M3	N3	N4	03	04								
MANSEL ROAD WEST	L3	M3	<u> </u>	<u> </u>	\vdash								
MANSION ROAD	Т8	U8	\vdash		\vdash								
MANSTON COURT	H5												
MAPLIN ROAD	L3												
MARCHWOOD ROAD	T7												
MARDALE ROAD	Р3												
MARIANNE CLOSE	S5	T5											
MARK CLOSE	R6												
MARLBOROUGH ROAD	P7												
MATHESON ROAD	E5	F5											
MAY ROAD	S7												
MAYBUSH ROAD	L4	M4	M5										
MAYFLOWER ROAD	Q7												
	1	1	1							1	1	1	
MEADOWMEAD AVENUE	Q5	R5											

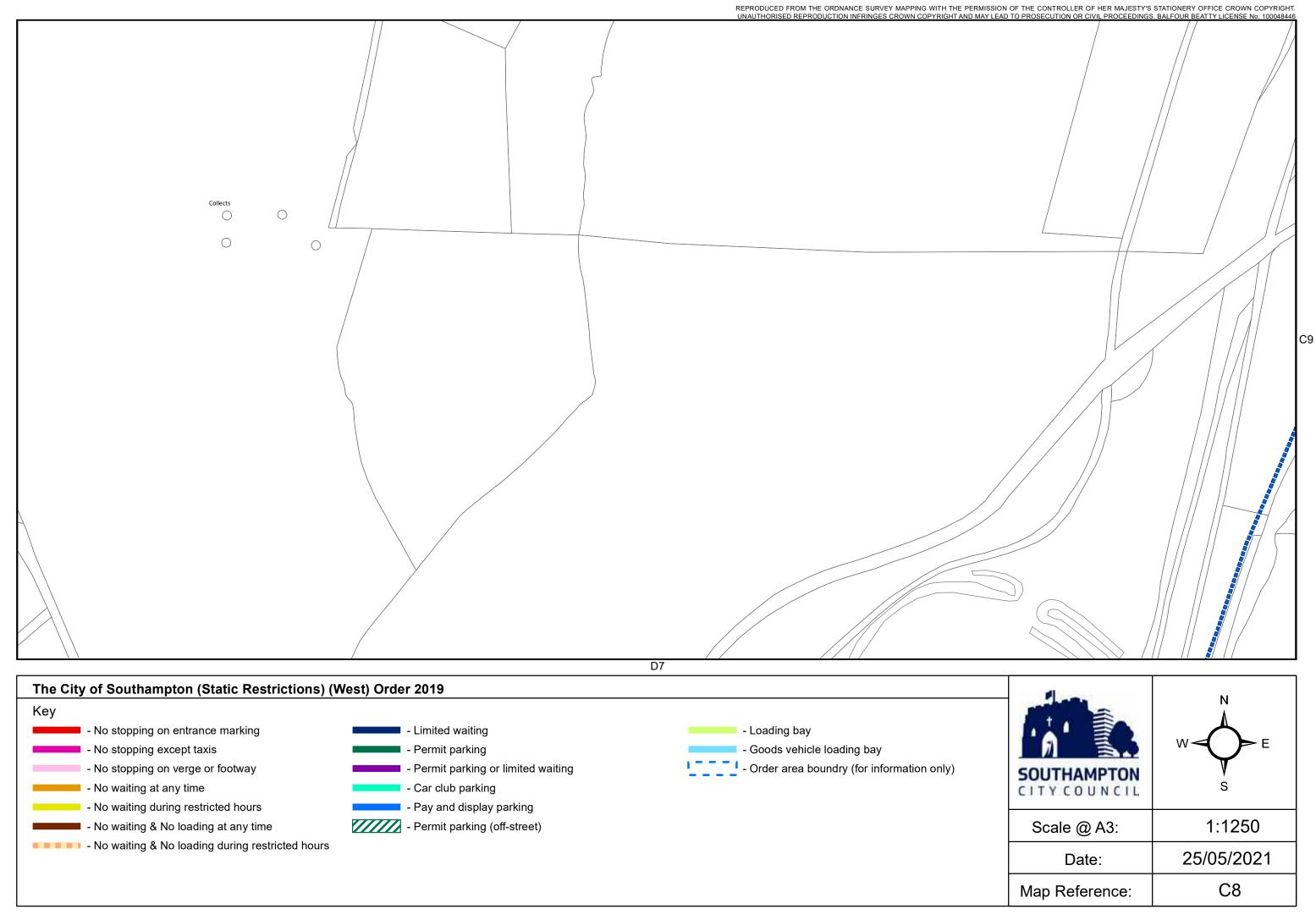
MELVILLE CLOSE E8 F8 I	STREET NAME	MAP	REFER	ENCE										
MENDIP ROAD PS C GA GS C <thc< th=""> C <thc< th=""> <t< th=""><th>MELROSE ROAD</th><th>К9</th><th>L9</th><th>M9</th><th></th><th></th><th></th><th></th><th></th><th></th><th></th><th></th><th></th><th></th></t<></thc<></thc<>	MELROSE ROAD	К9	L9	M9										
MENDIP ROAD PS P	MELVILLE CLOSE	E8	F8		1	1			1					
MENZESCLOSE F4 F5 G4 G5 I <td>MENDIP ROAD</td> <td></td> <td>1</td> <td>1</td> <td>1</td> <td>1</td> <td>1</td> <td>1</td> <td>1</td> <td></td> <td></td> <td> </td> <td></td> <td></td>	MENDIP ROAD		1	1	1	1	1	1	1					
MERCURY CLOSE 14 15 5 56 1 <td>MENZIES CLOSE</td> <td>-</td> <td>F5</td> <td>G4</td> <td>G5</td> <td>1</td> <td></td> <td></td> <td>1</td> <td></td> <td></td> <td></td> <td></td> <td></td>	MENZIES CLOSE	-	F5	G4	G5	1			1					
MILLBROOK FLYOVER R3 R4 S4 I I I I I MILLBROK ROAD FAST U7 W8 V9 I I I I MILLBROK ROAD FAST U7 W8 V9 I I I I MILLBROK ROAD WEST R4 S4 S5 T4 T5 T6 T7 U7 I I MILLBROK ROAD MABN N8 I I I I I I I MOUNDRADTENT CLOSE S5 T5 I I I I I I MULBERRY WALK Q8 I I I I I I I I MUNRO CRESCENT S4 S5 I I I I I I I NWRITE ROAD N7 I I I I I I I NEWEJAND AVENUE Q8 R8 I I I I I I NEWEMADA SAVENUE Q8 R9 I I I I I I NORCROFT COURT M8 I I I I I I I	MERCURY CLOSE	14	15											
MILLBROOK POINT ROAD T5 T6 U5 L L L L L MILLBROK ROAD KST U7 U8 V8 V9 L L L L MILLBROK ROAD WST O7 P7 L L L L L MILLBROK ROAD WST O7 P7 L L L L L MULREROK ROAD WST O7 P7 L L L L L MULRERNY MALR ROAD M8 NS L L L L L MULRERNY WALK Q8 L L L L L L MUNRO RESCENT S4 S5 L L L L L NEWEMAN ROAD N7 L L L L L L NEWEMAN STACE Q8 R8 L L L L L NEWEMAN STREET O7 P7 L L L L L NORFOLK ROAD S8 L L L L L L NORFOLK ROAD Q8 R9 L L L L L NORFOLK ROAD Q8	MILL ROAD	R5	R6	S5	S6									
WILLBROOK ROAD EASTU7U8V8V9III <thi< th="">II<th< td=""><td>MILLBROOK FLYOVER</td><td>R3</td><td>R4</td><td>S4</td><td></td><td></td><td></td><td></td><td></td><td></td><td></td><td></td><td></td><td></td></th<></thi<>	MILLBROOK FLYOVER	R3	R4	S4										
MILLBROOK ROAD WEST R4 S4 S5 T4 T5 T6 T7 U7 U7 U U MILLRE COURT O7 P7 V	MILLBROOK POINT ROAD	T5	Т6	U5										
MILRER COURT 07 P7 I	MILLBROOK ROAD EAST	U7	U8	V8	V9									
MILLRER COURT 07 P7 I	MILLBROOK ROAD WEST	R4	S4	S5	T4	T5	T6	T7	U7					
MOTITSFONT CLOSE S5 T5 W	MILNER COURT	07	P7											
MOUNTBATTEN WAY U7 V8 W8 W9 W1 K	MORLAND ROAD	M8	N8											
MOUNTBATTEN WAY U7 V8 W8 W9 I I I I I MULREARY WALK Q8 S I I I I I I MUNRO CRESCENT S4 S5 I I I I I WINRO CRESCENT S4 S5 I I I I I WRTE ROAD H6 I6 I I I I I NEWBORY ROAD N7 I I I I I I NEWMAND SAVENUE Q8 R8 I I I I I NEWMAND SAVENUE Q8 R8 I I I I I NIGHTINGALE CROVE S8 I I I I I I NIGHTINGALE CROVE S8 I I I I I NORCROFT COURT M8 I I I I I NORHAM CLOSE I8 M7 I I I I NORHAM CLOSE I8 M7 I I I I NORHAM CLOSE H5 I5 I I I <	MOTTISFONT CLOSE	-	-											
MULBERRY WALK Q8 I	MOUNTBATTEN WAY			V8	W8	W9								
MUNRO CRESCENT S4 S5 I <td>MULBERRY WALK</td> <td></td> <td>1</td> <td></td>	MULBERRY WALK		1											
MYRTLE ROAD H6 I6 I <	MUNRO CRESCENT		S5	1	1	1			1					
NELSON ROAD S8 T7 T8 I	MYRTLE ROAD					1								
NEWBURY ROAD N7 N7 N	NELSON ROAD			Т8	1	1		1	1					
NEWLANDS AVENUE Q8 R8 Image: Constraint of the second secon	NEWBURY ROAD		1	-	1	1			1					
NEWMAN STREET 07 P7 I	NEWLANDS AVENUE		R8	1	1	1			1					
NIGHTINGALE GROVE S8 I	NEWMAN STREET	-	-	1	1	1			1					
NIGHTINGALE ROAD S8 I		-												
NORCROFT COURT M8 Image: Mail of the mail														
NORFOLK ROAD Q8 R9 Image: Constraint of the second s														
NORHAM AVENUE 17 K8 L8 M7 M		-	R9											
NORHAM CLOSEL8LL <t< td=""><td></td><td></td><td></td><td>L8</td><td>M7</td><td></td><td></td><td></td><td></td><td></td><td></td><td></td><td></td><td></td></t<>				L8	M7									
NORMAN ROADV8II <th< td=""><td>NORHAM CLOSE</td><td></td><td></td><td></td><td></td><td></td><td></td><td></td><td></td><td></td><td></td><td></td><td></td><td></td></th<>	NORHAM CLOSE													
NORTHOLT GARDENS G5 G6 I														
NUTFIELD COURTJ4K3K4IIIIIIIDAKLEY ROADO4P4P5P6P7II			G6											
DAKLEY ROADO4P4P5P6P7IIIIIIIDAKWOOD DRIVEF7F8G7G8III <tdi< td=""><td></td><td>_</td><td></td><td>К4</td><td></td><td></td><td></td><td></td><td></td><td></td><td></td><td></td><td></td><td></td></tdi<>		_		К4										
DAKWOOD DRIVEF7F8G7G8III <td></td> <td>-</td> <td></td> <td>-</td> <td>P6</td> <td>P7</td> <td></td> <td></td> <td></td> <td></td> <td></td> <td></td> <td></td> <td></td>		-		-	P6	P7								
DDIHAM CLOSEH5I5III<				-	_									
DLD MILL WAYM6N6IIIIIIIIDLDBURY COURTK3L3II <td></td>														
NOLDBURY COURTK3L3L3L4L5L6L6K6L6 <td></td> <td>_</td> <td></td>		_												
DLIVE ROAD151616K6IIIIIORION CLOSE14J4II <tdi< td="">IIII<</tdi<>		-	-			1								
ORION CLOSEI4J4IA<		-	-	J6	К6	1	1		1					
ORKNEY CLOSEG4H4III<				1		1		1	1					
ORWELL CLOSEN3II <t< td=""><td>ORKNEY CLOSE</td><td></td><td>-</td><td></td><td>1</td><td>1</td><td></td><td></td><td>1</td><td></td><td></td><td></td><td></td><td></td></t<>	ORKNEY CLOSE		-		1	1			1					
OSPREY CLOSEF6IIIIIIIIIOUTER CIRCLEH6I6J6II <tdi< td="">IIII</tdi<>	ORWELL CLOSE		1	1	1	1			1					
OUTER CIRCLEH6I6J6IIIIIIIPAIGNTON ROADN5O4O5IIIIIIIIPALM ROADJ5J6II </td <td>OSPREY CLOSE</td> <td>-</td> <td>1</td> <td>1</td> <td>1</td> <td>1</td> <td></td> <td></td> <td>1</td> <td></td> <td></td> <td></td> <td></td> <td></td>	OSPREY CLOSE	-	1	1	1	1			1					
PAIGNTON ROADN5O4O5IIIIIIIPALM ROADJ5J6IIIIIIIIIPARK ROADT8U8V8IIIIIIIIPARK STREETP7IIIIIIIIIIPARKSIDE AVENUEP3Q3R3II	OUTER CIRCLE		16	J6	1	1			1					
PALM ROADJ5J6IIIIIIIIPARK ROADT8U8V8III			-		1	1								
PARK ROADT8U8V8IIIIIIIPARK STREETP7III <td< td=""><td></td><td>-</td><td></td><td></td><td>1</td><td>1</td><td>1</td><td></td><td>1</td><td></td><td></td><td></td><td></td><td></td></td<>		-			1	1	1		1					
PARK STREETP7IIIIIIIIIIPARKSIDE AVENUEP3Q3R3II </td <td></td> <td>-</td> <td></td> <td>V8</td> <td>1</td> <td>1</td> <td>1</td> <td></td> <td>1</td> <td></td> <td></td> <td></td> <td></td> <td></td>		-		V8	1	1	1		1					
PARKSIDE AVENUEP3Q3R3IIIIIIIPAYNES ROADT7T8U7U8IIIIIIIPEACH ROADI5I6III		_	1	1	1	1		1	1					
PAYNES ROAD T7 T8 U7 U8 Image: Constraint of the system of the s			03	R3	1	1			1					
PEACH ROAD I5 I6 I <t< td=""><td></td><td></td><td></td><td>-</td><td>U8</td><td> </td><td></td><td></td><td></td><td></td><td></td><td></td><td></td><td> </td></t<>				-	U8									
PEAK CLOSEP5IIIIIIPEGASUS CLOSEH4II <t< td=""><td></td><td>-</td><td></td><td></td><td></td><td>+</td><td></td><td></td><td>1</td><td></td><td></td><td></td><td></td><td>-</td></t<>		-				+			1					-
PEGASUS CLOSEH4II<		-		1	1	1		-	1					-
PEMBREY CLOSE G5			+	+	+				1					-
PENDLE CLOSE Q5		-		-	-				-				-	-
		-		-										-
	PENDLE CLOSE PENNINE ROAD	P5	Q4	Q5	R4									├──

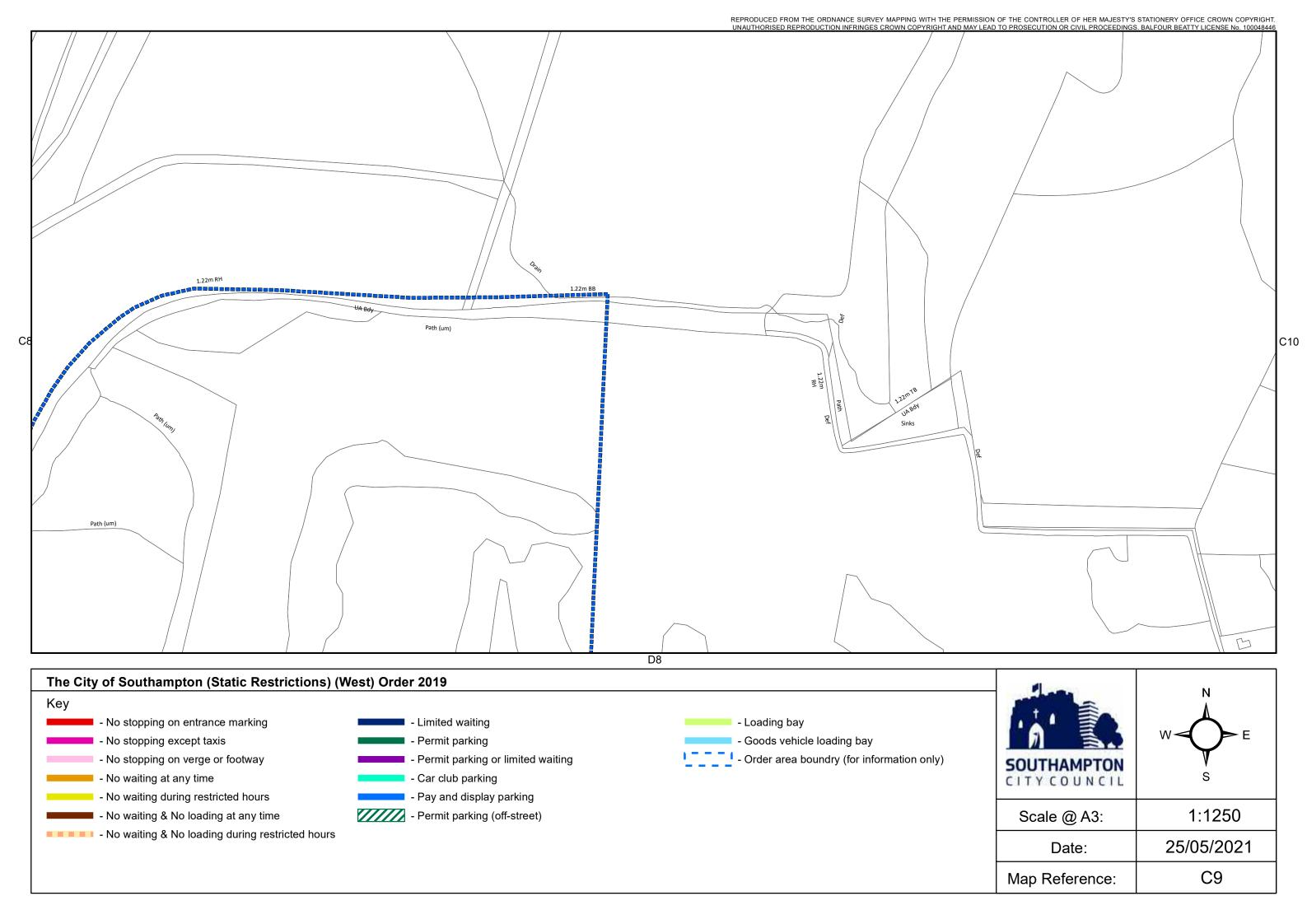
STREET NAME	MAP	REFERI	INCE										
PENTIRE AVENUE	L8	L9	M8	M9	N9								
PENTIRE WAY	L8	L9											
PERCY ROAD	N6	06	P5	P6									
PERRAN ROAD	N3	03											
PETWORTH GARDENS	G7												
PEVENSEY CLOSE	N3												
PEWSEY PLACE	L9												
PIRRIE CLOSE	N8	N9	08	09									
PITT ROAD	Т8												
PLOVER CLOSE	F6												
PORLOCK ROAD	M3												
PRESHAW CLOSE	17												
PRINCE OF WALES AVENUE	P5	P6	Q5	R5									
PRINCES ROAD	Т8	Т9	U9										
PRUNUS CLOSE	G7	G8											
PUFFIN CLOSE	E7	F7											
PURBROOK CLOSE	G7	H7											
QUANTOCK ROAD	Q4	R4										1	
QUEEN'S ROAD	M8												
QUEENSTOWN ROAD	Т8	U8											
RADWAY CRESCENT	P9												
RADWAY ROAD	09	Р9											
RANDOLPH STREET	R7	R8	S8										
RAYMOND ROAD	R9												
REDBRIDGE HILL	N4	N5	N6										
REDBRIDGE ROAD	Q3	R3	R4	S4									
REGENTS GROVE	07			-									
REGENT'S PARK GARDENS	Q6	R6											
REGENT'S PARK ROAD	P6	P7	Q6	R6	S6	Т6							
REYNOLDS ROAD	P8	Q8											
RIBBLE COURT	04	-											
RICHMOND ROAD	T7	Т8											
RICHVILLE ROAD	06	P6											
RIDDING CLOSE	07												
ROBERTS ROAD	U9												
ROBINIA GREEN	F8	G7	G8										
ROCKALL CLOSE	F4	G4											
ROCKLEIGH ROAD	J9												
ROMSEY ROAD	G3	H3	H4	14	J4	К4	К5	L5	M5	N5	N6	06	07
ROSEWALL ROAD	J4	J5										İ –	
ROSS GARDENS	L6												
ROWAN CLOSE	J5	К5											
ROWNHAMS COURT	K5												
ROWNHAMS LANE	D4	E4	E5										
ROWNHAMS ROAD	15	J5	К5	L5									
ROWNHAMS ROAD NORTH	E4	E5	F4	F5	G4								
ROYAL GARDENS	S5												
ROZEL COURT	14	J4											
RYLANDES COURT	K5												
SALCOMBE ROAD	R7	S7											
SALEM STREET	N7	07	08										
SALERNO ROAD	G8												
SANDOWN ROAD	N7	06	07										
	,	100	<u>, , , , , , , , , , , , , , , , , , , </u>	I	I	I	I	I	ļ	<u> </u>		I	— —— І

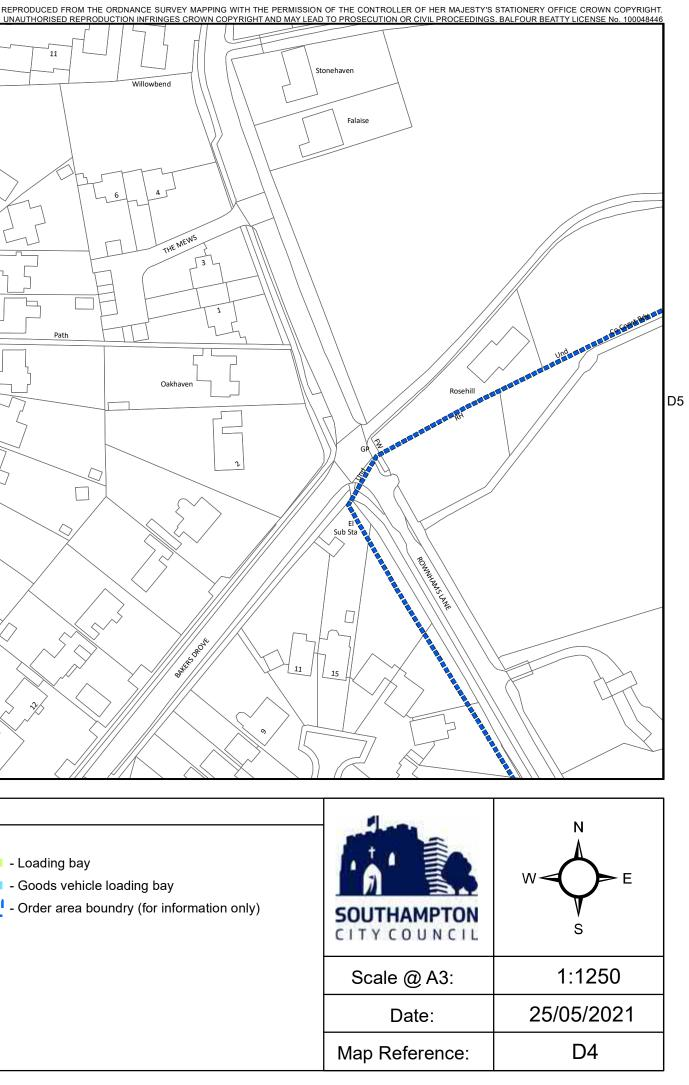
STREET NAME	MAP	REFER	ENCE										
SANDPIPER ROAD	E6	E7	F6	F7									
SARNIA COURT	13												
SATURN CLOSE	H4	14											
SAXON ROAD	V8	V9	W9										
SEACOLE GARDENS	17	M7											
SEAFIELD ROAD	К3	L3											
SEAGARTH CLOSE	18	19											
SEAGARTH LANE	18	19	К8	К9									
SECOND AVENUE	Q3	R3	R4	S4									
SEDBERGH ROAD	N3	03	P3	5-									
SELBY PLACE	Q7	R7											
SELSEY CLOSE	<u>ц</u> , К4												
SETTLE CLOSE	P6	P7											
SEVERN ROAD	04	P3	P4										
SEYMOUR CLOSE	K8		14										-
SEYMOUR ROAD	K8		+	+			+	+		-			-
SHALDEN CLOSE	H7		-	-			+				-		-
SHALDEN CLOSE	M9	N9					-						\vdash
SHANKLIN CRESCENT	L9	M9 M9	N9				-						-
SHAYER ROAD	M8	N8	113				-			-	-		\vdash
SHELDRAKE GARDENS	E7	F7					-			-			\vdash
SHINEWELL GARDENS	P4	F7	-	-	-								
	08	P7	P8	Q7									
		-		Q/	-	-	-						
SHIRLEY HIGH STREET	07	P7	Q7										
SHIRLEY PARK ROAD	06	07	P6	<u> </u>	T 0			1/0					
SHIRLEY ROAD	Q7	Q8	R8	S8	T8	Т9	U9	V9					
SINCLAIR ROAD	E5	F5		-									
SIR GEORGE'S ROAD	U8	U9											
	F6								<u> </u>				<u> </u>
	T7	66											
SOUTH MILL ROAD	S5	S6											
SOUTH VIEW ROAD	P9												<u> </u>
SOUTHBROOK ROAD	V9												<u> </u>
SOUTHERN ROAD	W9												
SPRINGFORD CLOSE	H7						+		<u> </u>		<u> </u>		-
SPRINGFORD CRESCENT	17	J7		_			-	_	<u> </u>				<u> </u>
SPRINGFORD GARDENS	17	J7					-			-			<u> </u>
SPRINGFORD ROAD	H7	17	J7				-		<u> </u>				-
ST EDMUNDS ROAD	06	P6	P7	Q7		-	-		<u> </u>				<u> </u>
ST JAMES CLOSE	M7	M8	N7	N8			-		<u> </u>				<u> </u>
ST JAMES'S PARK ROAD	M7				 	 				<u> </u>			<u> </u>
ST JAMES'S ROAD	M7	N7	N8	08	P8	P9							<u> </u>
ST MARTINS CLOSE	J4								 		 		<u> </u>
ST WINIFREDS ROAD	M7								<u> </u>	<u> </u>			<u> </u>
STAFFORD ROAD	S8	S9	Т9						<u> </u>	L	<u> </u>		<u> </u>
STANTON ROAD	R5	R6								<u> </u>		<u> </u>	<u> </u>
STOKE ROAD	M6	N6	<u> </u>	<u> </u>			<u> </u>		<u> </u>				
STRATTON ROAD	N7	07											
STUDLAND CLOSE	03												
SUFFOLK AVENUE	R9	S9											
SUTHERLAND ROAD	F4	F5											
SYCAMORE ROAD	L6	M6											
SYDNEY ROAD	06	07							1				1

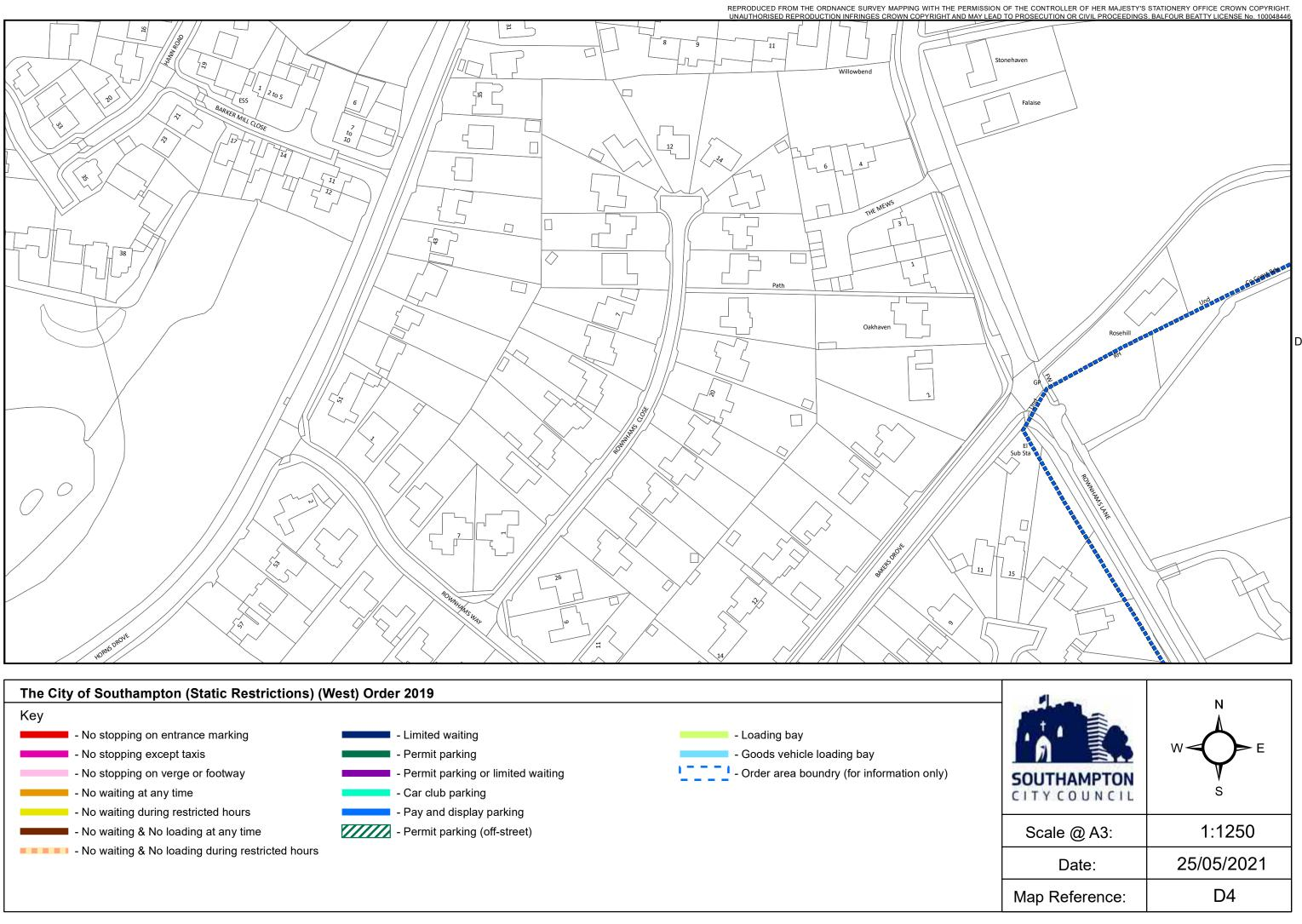
STREET NAME	MAP REFERENCE												
TANGMERE DRIVE	G5	G6	H5	H6									
TANNER'S BROOK WAY	T4				[1							
TANNERS CLOSE	H6												
TARANTO ROAD	G8	H7	H8										
TEBOURBA WAY	N6	05	06	P5	Q5	R4	R5						
TEME CRESCENT	03	04	P3	P4									
TEME ROAD	P4												
TESTWOOD ROAD	T7												
TETNEY CLOSE	К4												
	N6	06											
THIRD AVENUE	S4	T4	T5										
THIRLMERE ROAD	L4	M4											
THORNBURY AVENUE	R9	S9											
THORNDIKE CLOSE	L5	55											
THORNDIKE ROAD	L5												
TILBROOK ROAD	Q5	Q6											
TIMSBURY DRIVE	M5	~~											
TINDALE ROAD	M4												
TINTAGEL CLOSE	E7												
TINTERN GROVE	V9												
TORQUAY AVENUE	P8												
TOSSON CLOSE	P4												
TOTLAND CLOSE	03	P3											
TRAFALGAR ROAD	S7	T7											
TREARNAN CLOSE	05	17											
TREESIDE ROAD	Q8												
TREMONA COURT	M6	M7											
TREMONA ROAD	17	J7	К7	M6	M7								
TURNSTONE GARDENS	F6	G6	K7										
TWYFORD AVENUE	N8	08											
ULLSWATER BOAD	M4	N4											
UPPER BROWNHILL ROAD	14	15	J4										
UPPER SHIRLEY AVENUE	08	15	14										
VARNA ROAD	U8												
VAUDREY CLOSE	07	08											
VICTOR STREET	07	08											
VICTORY CRESCENT	S7												
VICTORY ROAD	57 S7	Т7											
VICTORY SQUARE	S7												
VIKING CLOSE	G3	G4	H4			-							
VILLIERS ROAD	Q7												
VINCENT AVENUE	L8												
VINCENT ROAD	07	P7	Q7										
VINCENT STREET	P7	. ,	<u>,</u>										
VINCENT'S GROVE	P7				<u> </u>		-						
VINE ROAD	J6	К6	К7										
VINERY GARDENS	ло М7					-							
VINERY ROAD	M7					-							\vdash
VULCAN CLOSE	S5												
VULCAN ROAD	\$5 \$5					-	\vdash						
WALNUT CLOSE	35 N5					-	\vdash						
WALNUT GROVE	N5 N5	05	P5										<u> </u>
WALNUT GROVE	N5 H7	05	- 3										
	IU1					I	1						

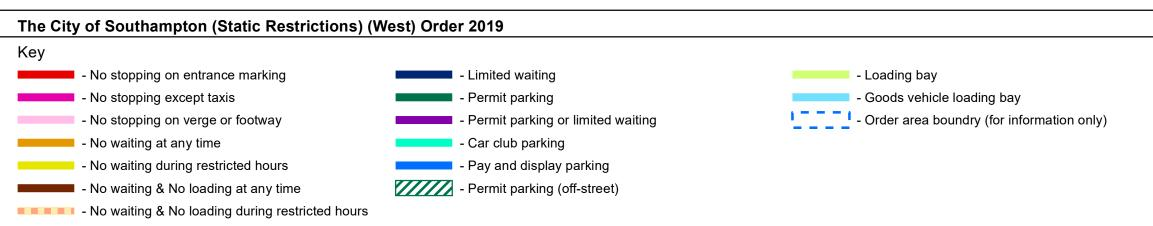
STREET NAME	MAP REFERENCE												
WARBLER CLOSE	E7												
WARREN AVENUE	К6	L6	M6	N6	N7								
WARREN CLOSE	M5	M6											
WARREN CRESCENT	К6	L6	M6										
WARWICK ROAD	L9												
WATERHOUSE LANE	P7	Q7	R6	R7	S6	S7	T6	T7					
WATERHOUSE WAY	R6												
WATERLOO ROAD	U8	U9											
WATTS CLOSE	К4												
WAVENEY GREEN	03												
WAVERLEY ROAD	V8	V9											
WELLAND GREEN	04	P4											
WEST QUAY ROAD	W9	X9											
WESTBURY ROAD	S5												
WESTERN DISTRICT CUT	S8		1	1									
WESTERN ESPLANADE	W9												
WESTFIELD ROAD	Q6	R6											
WHERNSIDE CLOSE	Q5												
WHINCHAT CLOSE	E6												
WHITEHOUSE GARDENS	S5	T5											
WHITELAW ROAD	S7												
WHITESTONE CLOSE	P4												
WIDGEON CLOSE	E7												
WILLIAM MACLEOD WAY	N5	05											
WILLOW COURT	J5	J6											
WILTON CRESCENT	N8	N9	09	P9									
WILTON GARDENS	N9	09											
WILTON ROAD	M8	N8	08	09	Р9								
WIMPSON GARDENS	N4												
WIMPSON LANE	L5	M4	M5	N4	N5	04	P4	Q4	R4				
WINCHESTER ROAD	К8	К9	L8	M7	M8	N6	N7						
WINDBURY ROAD	К3	L3											
WINDERMERE AVENUE	L3	M3	M4	N4									
WINDRUSH ROAD	03	P3											
WINSTON CLOSE	M4	M5											
WITHEWOOD AVENUE	P8									Ì	ĺ		
WITTERING ROAD	G5	H5	1	1									
WOBURN ROAD	E7	F7	G7										
WOLSELEY ROAD	S7	S8		1									
WOLVERLEY COURT	К8	К9								İ			
WONSTON ROAD	H7	17		1									
WORDSWORTH ROAD	N7								1		İ		
WRYNECK CLOSE	E6	1	1	1	1		1	1	1		1		
YARMOUTH GARDENS	N6	06	1	1					1				
YORK ROAD	R7	S7	1	1									

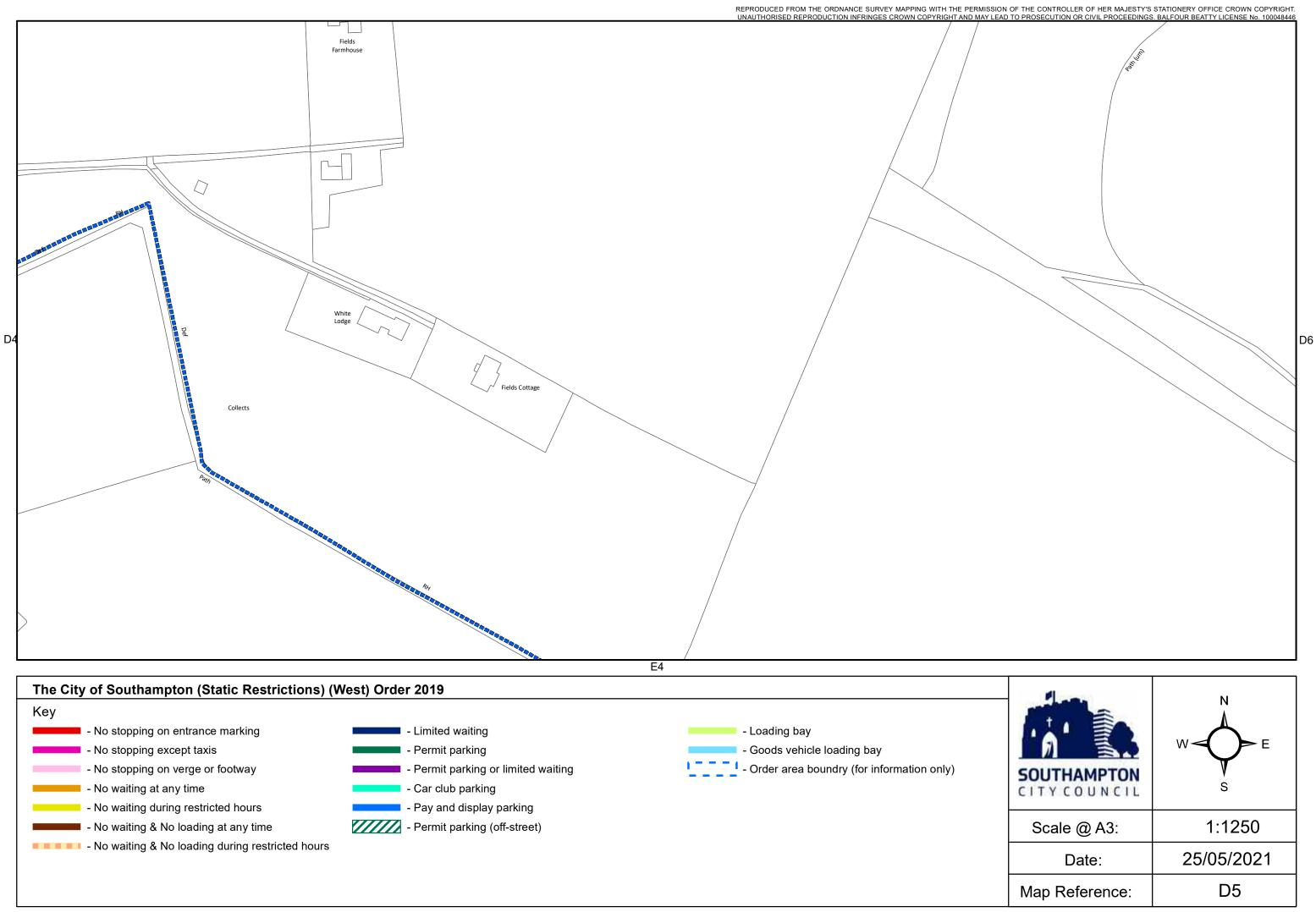


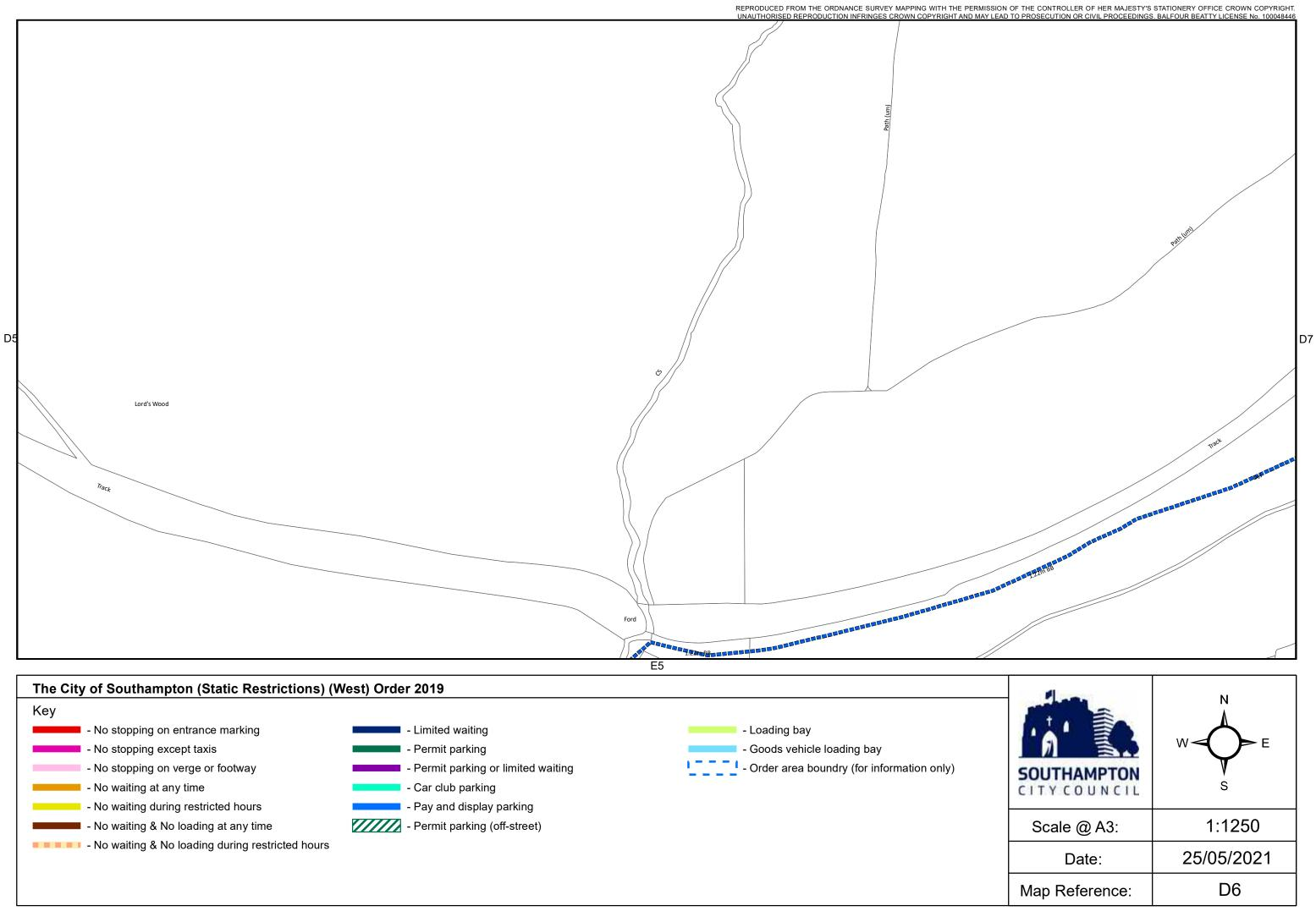


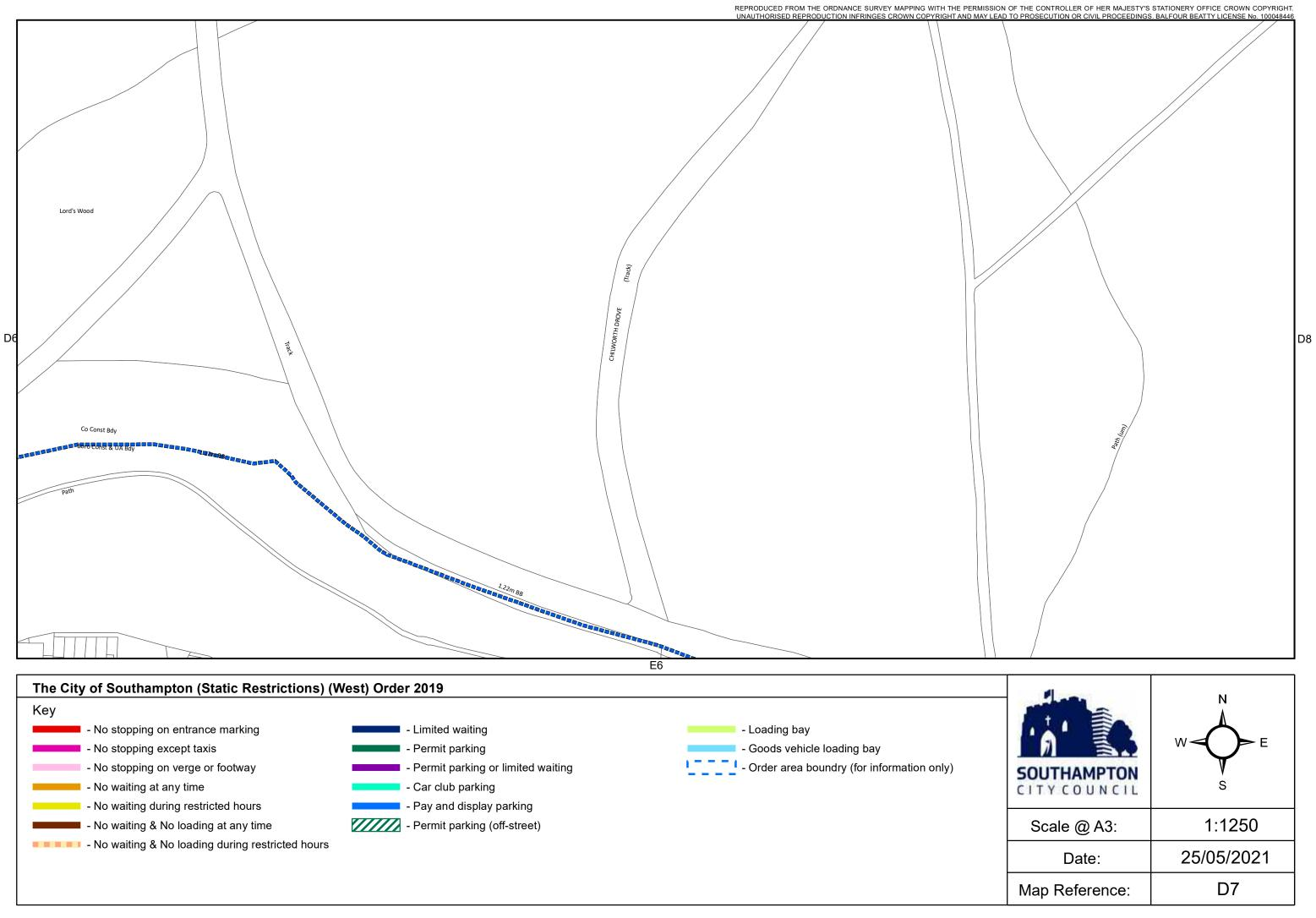


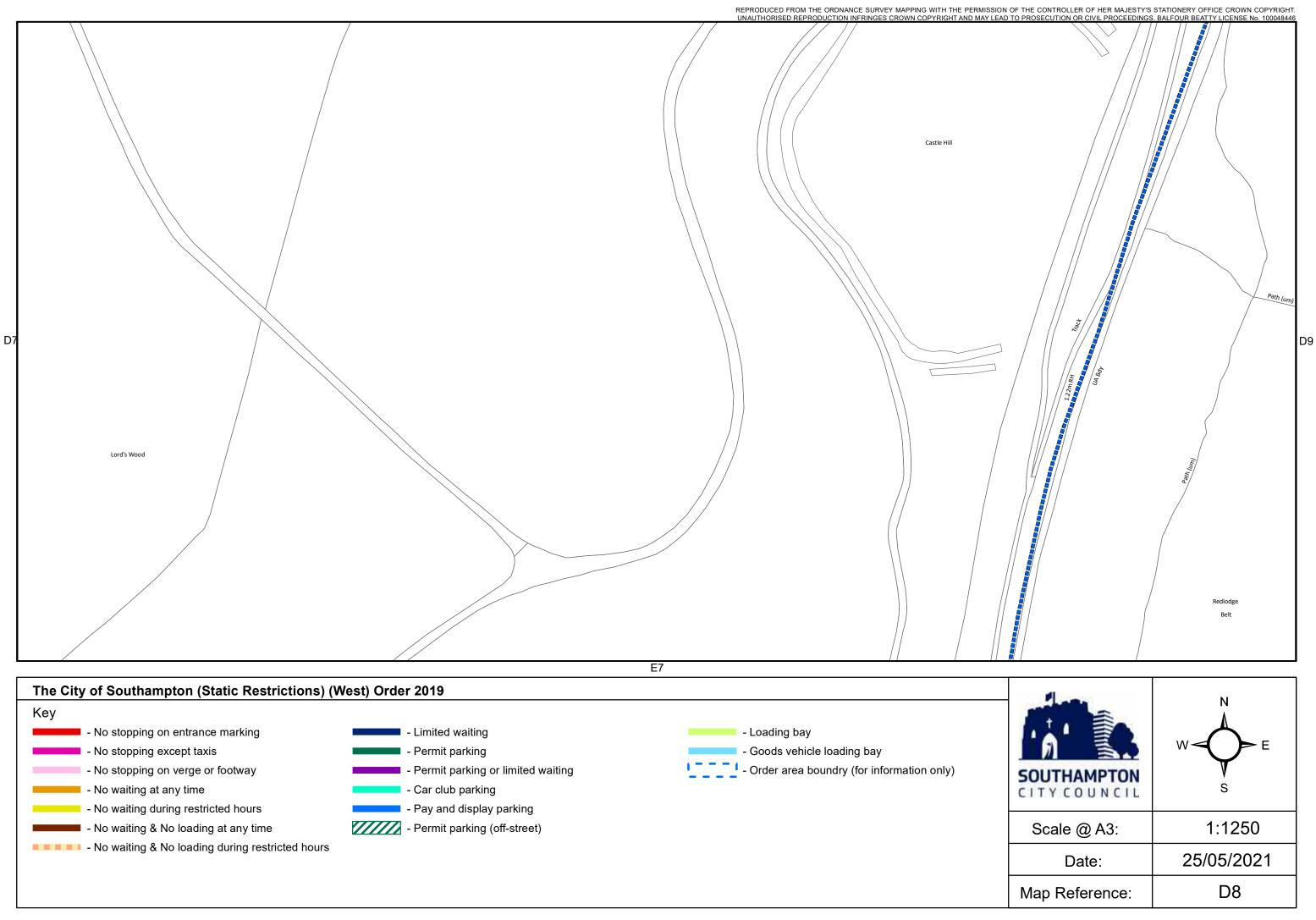


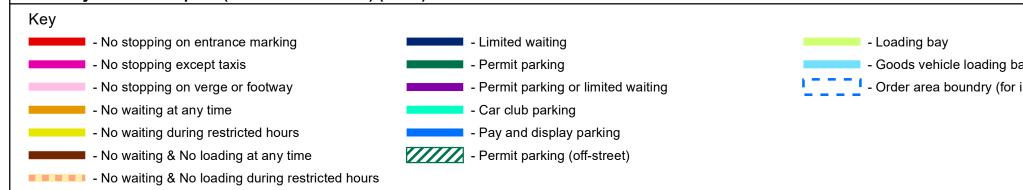


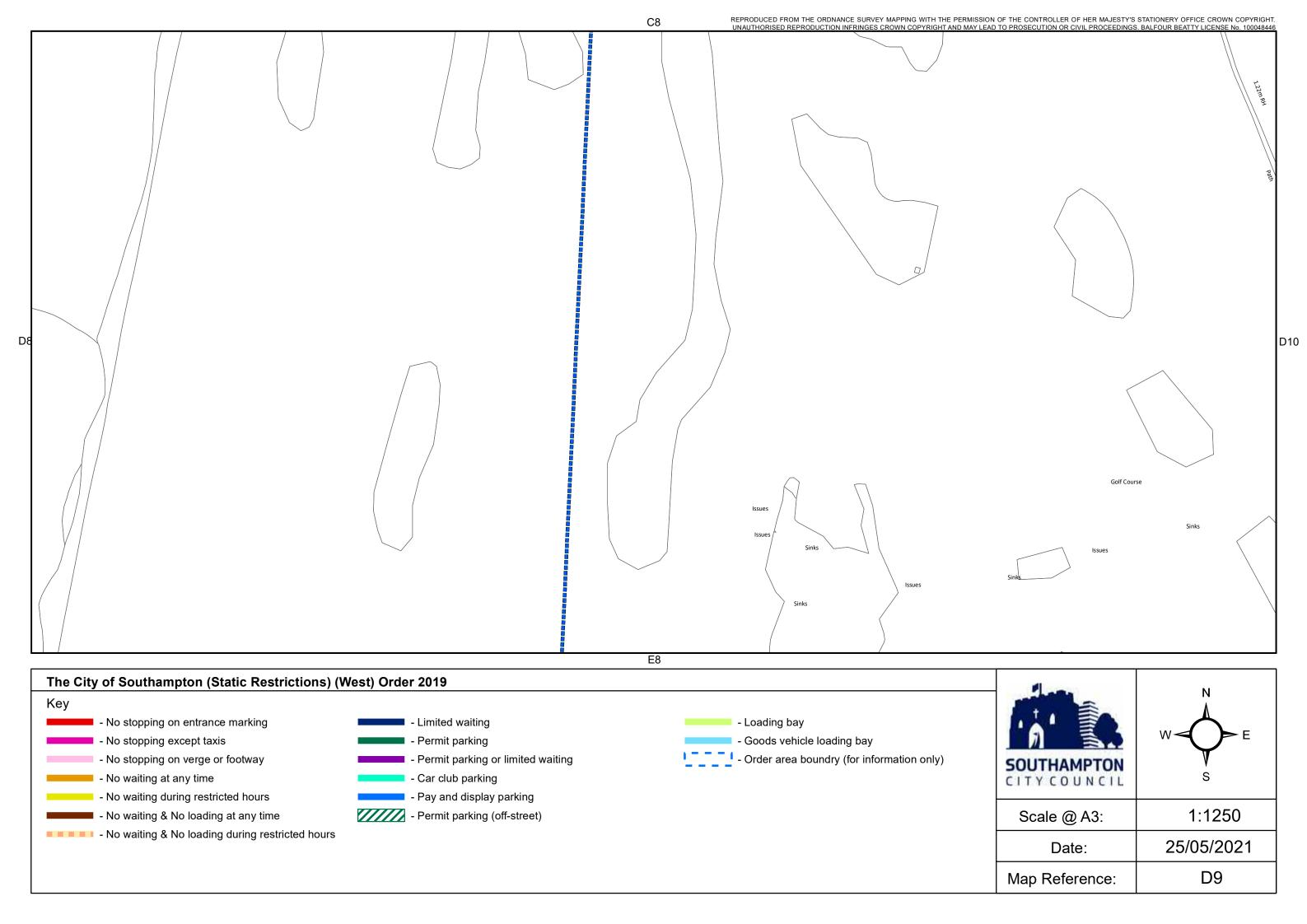


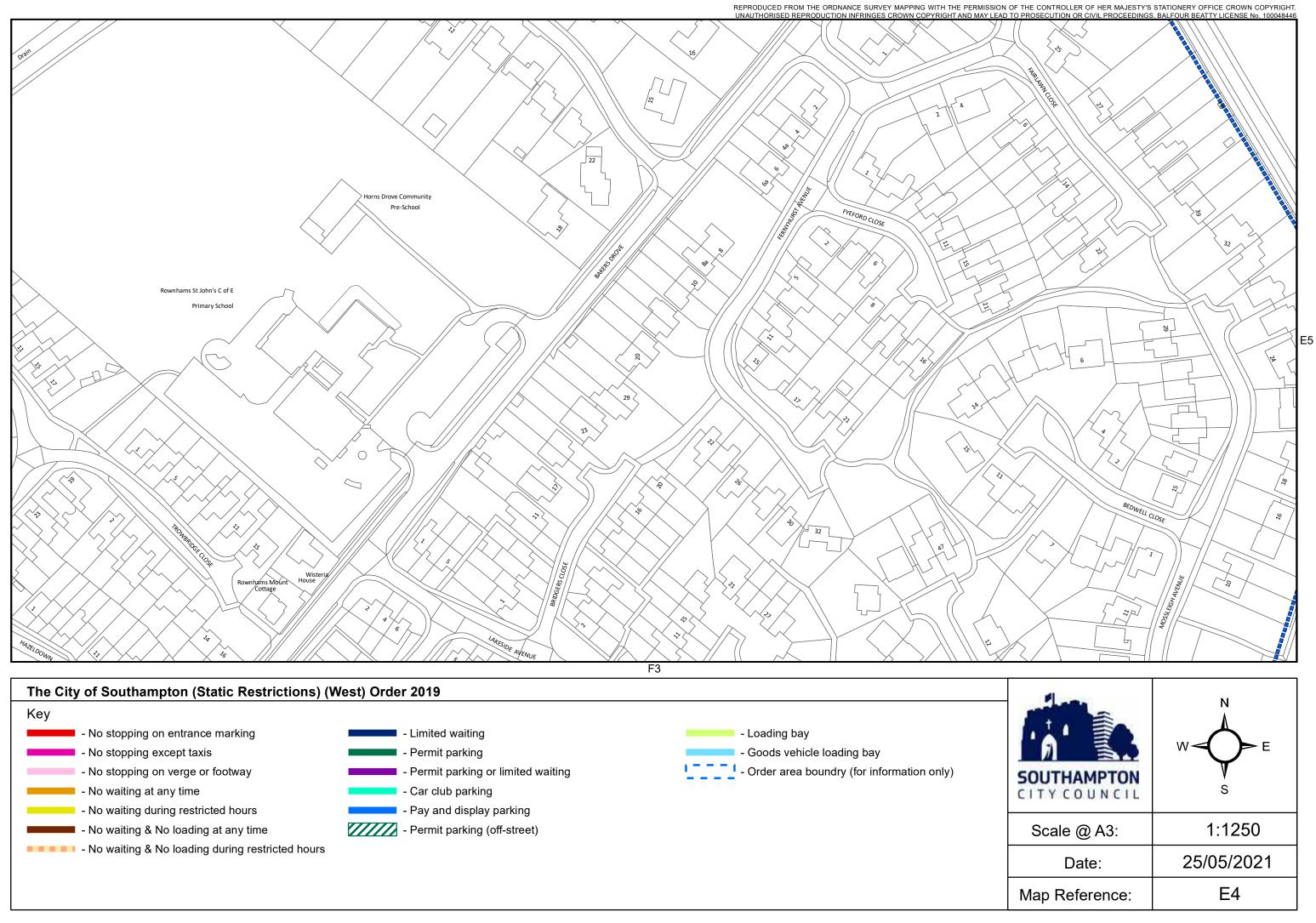


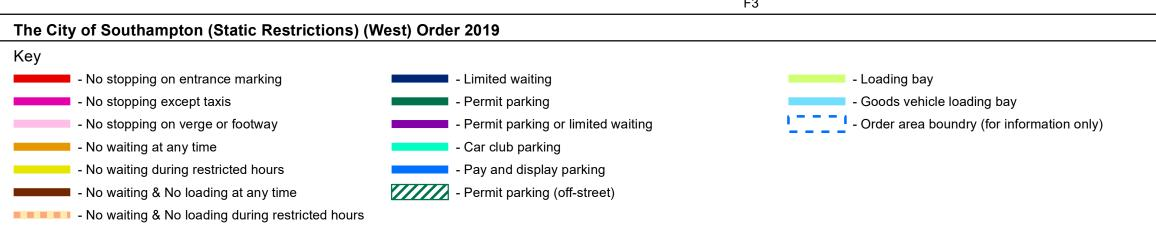


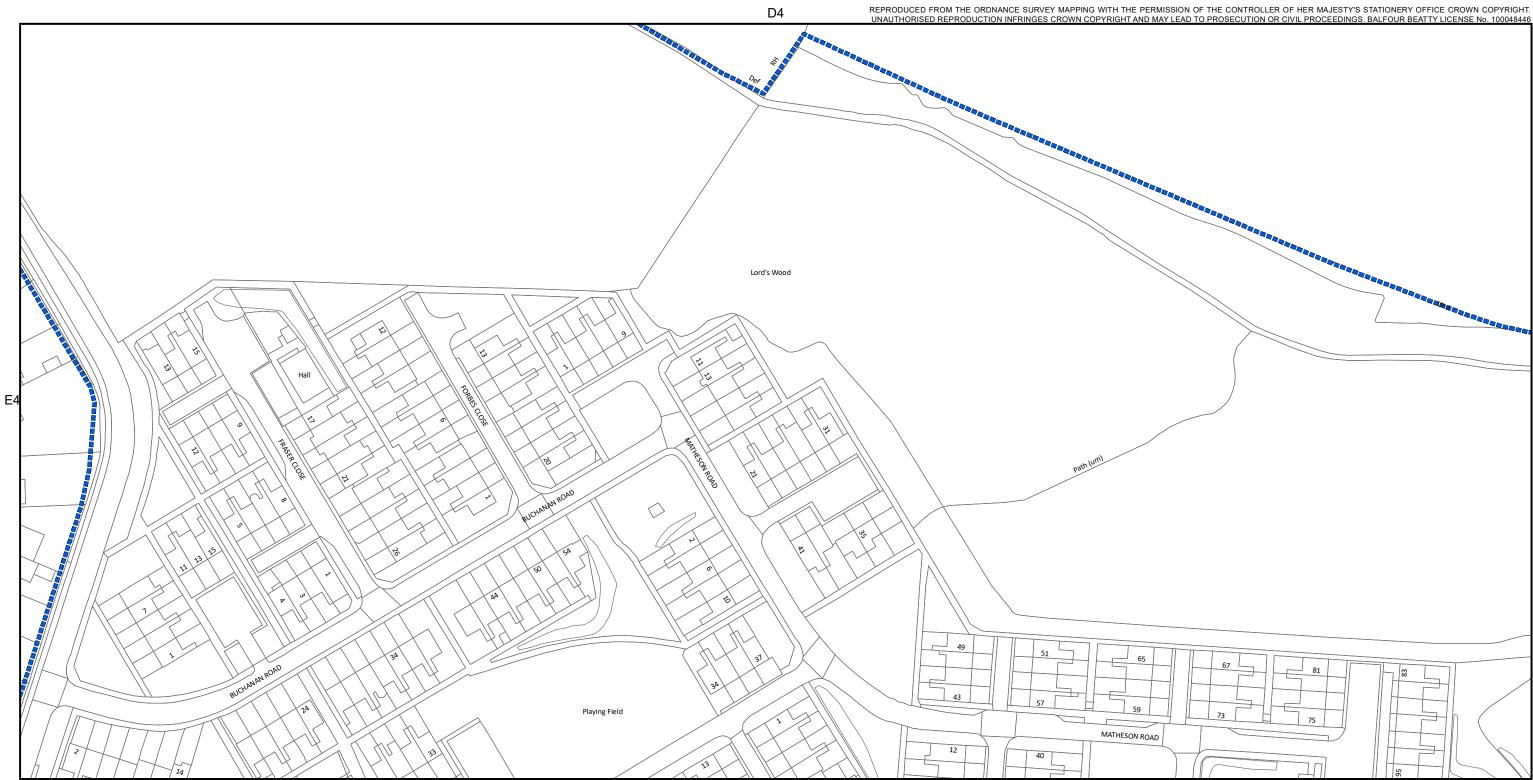




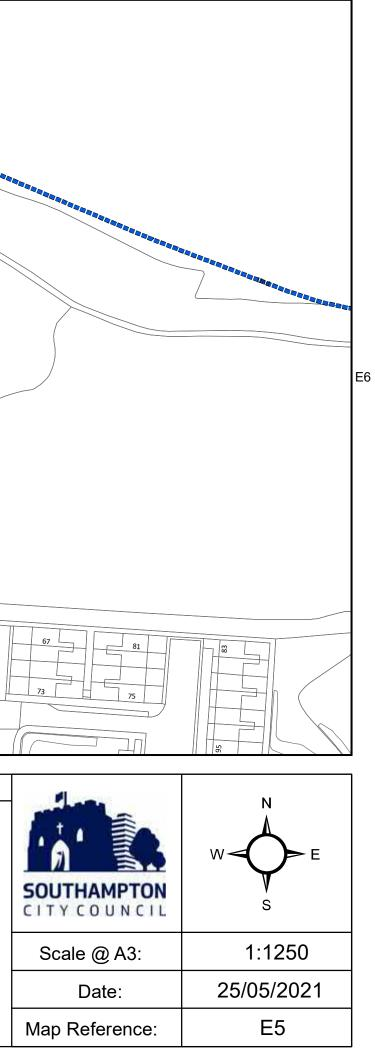


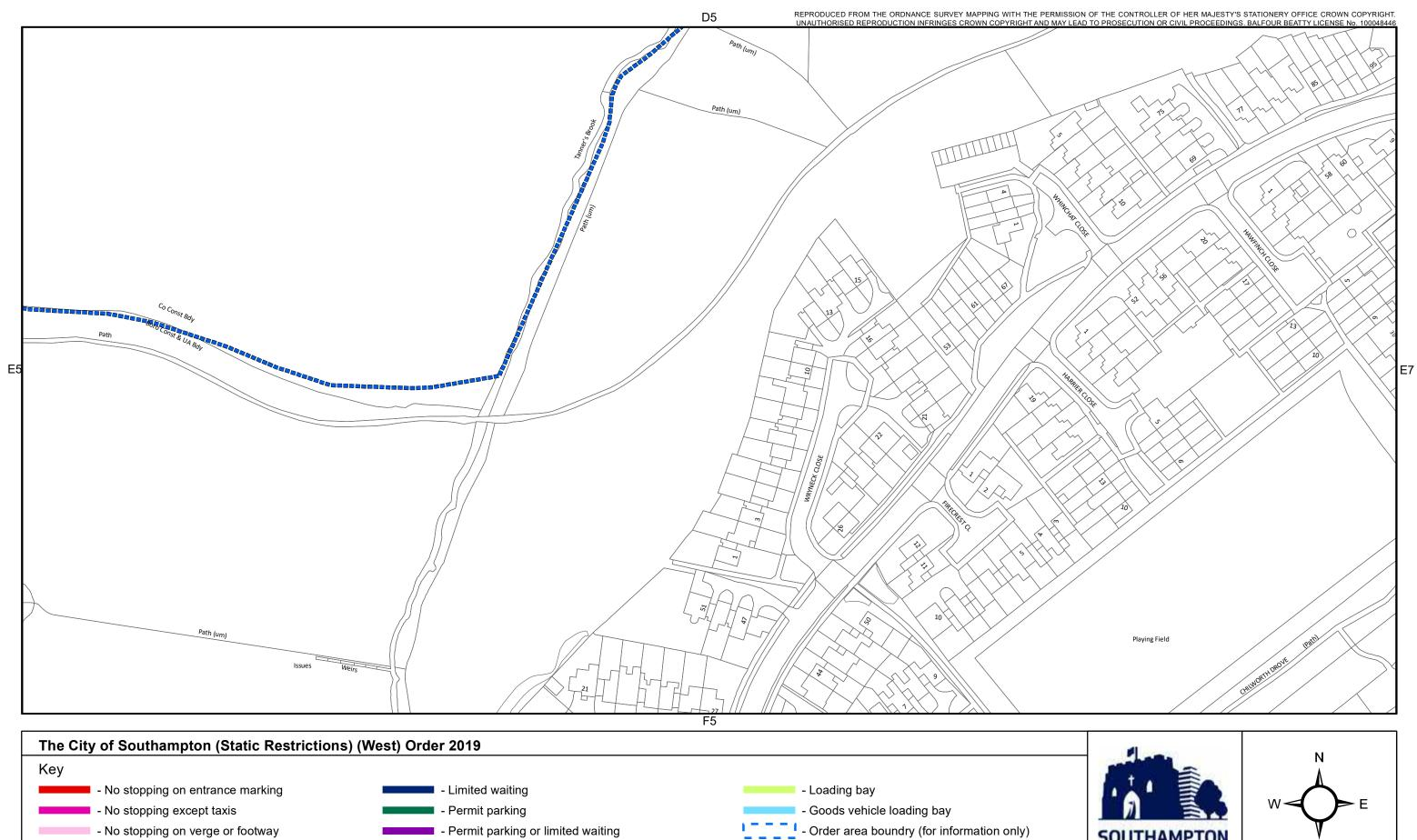


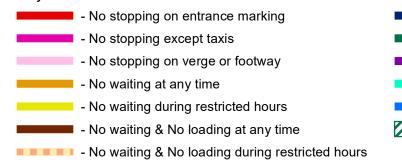


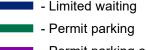




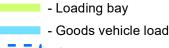




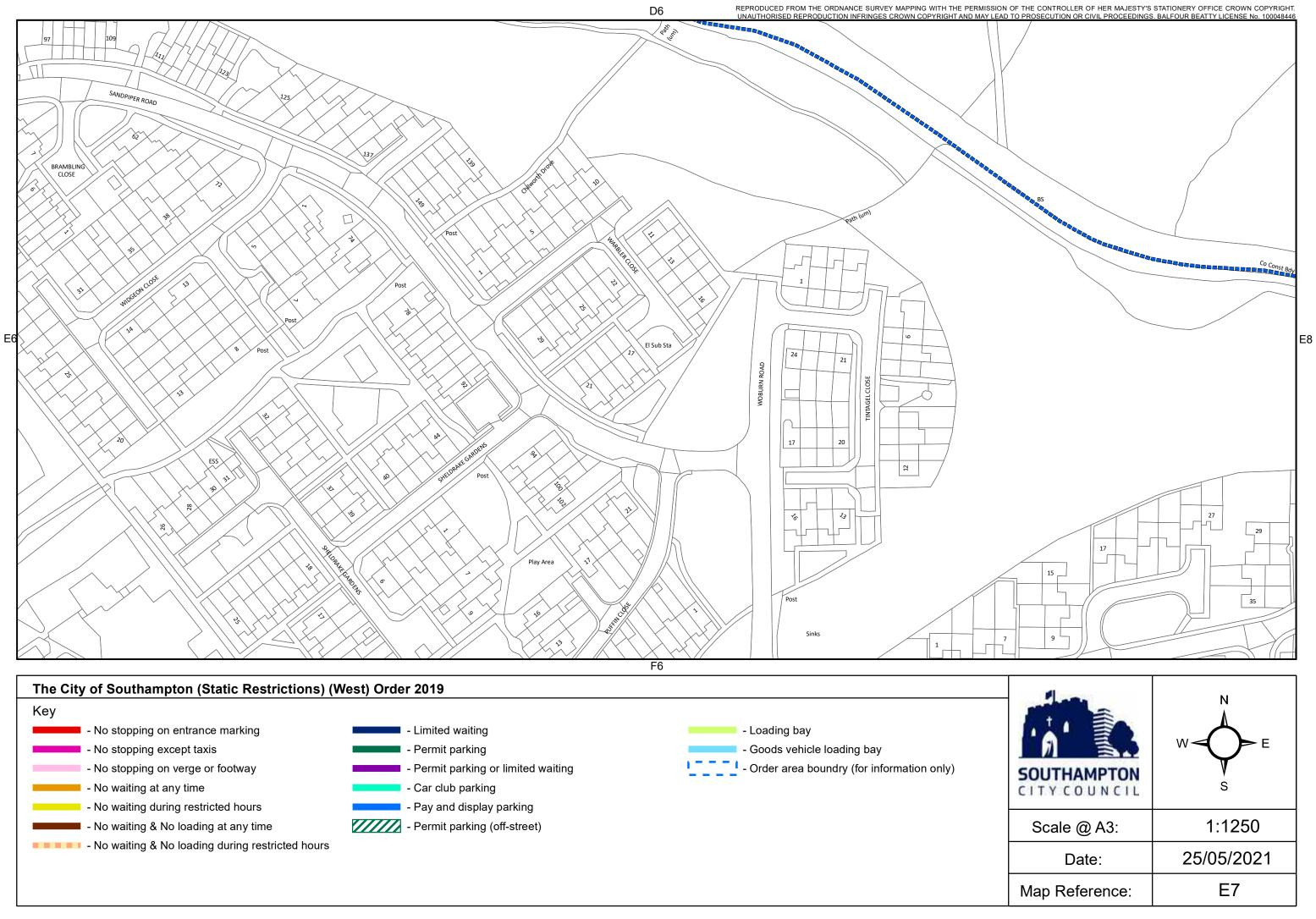


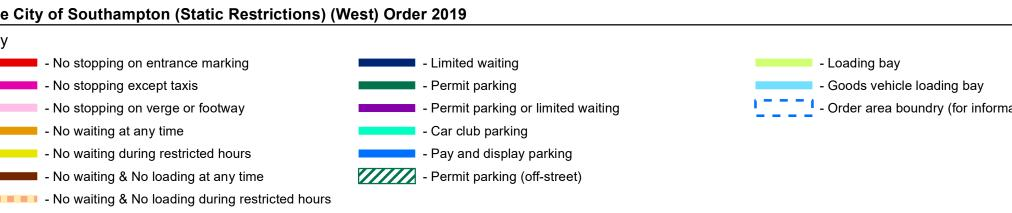


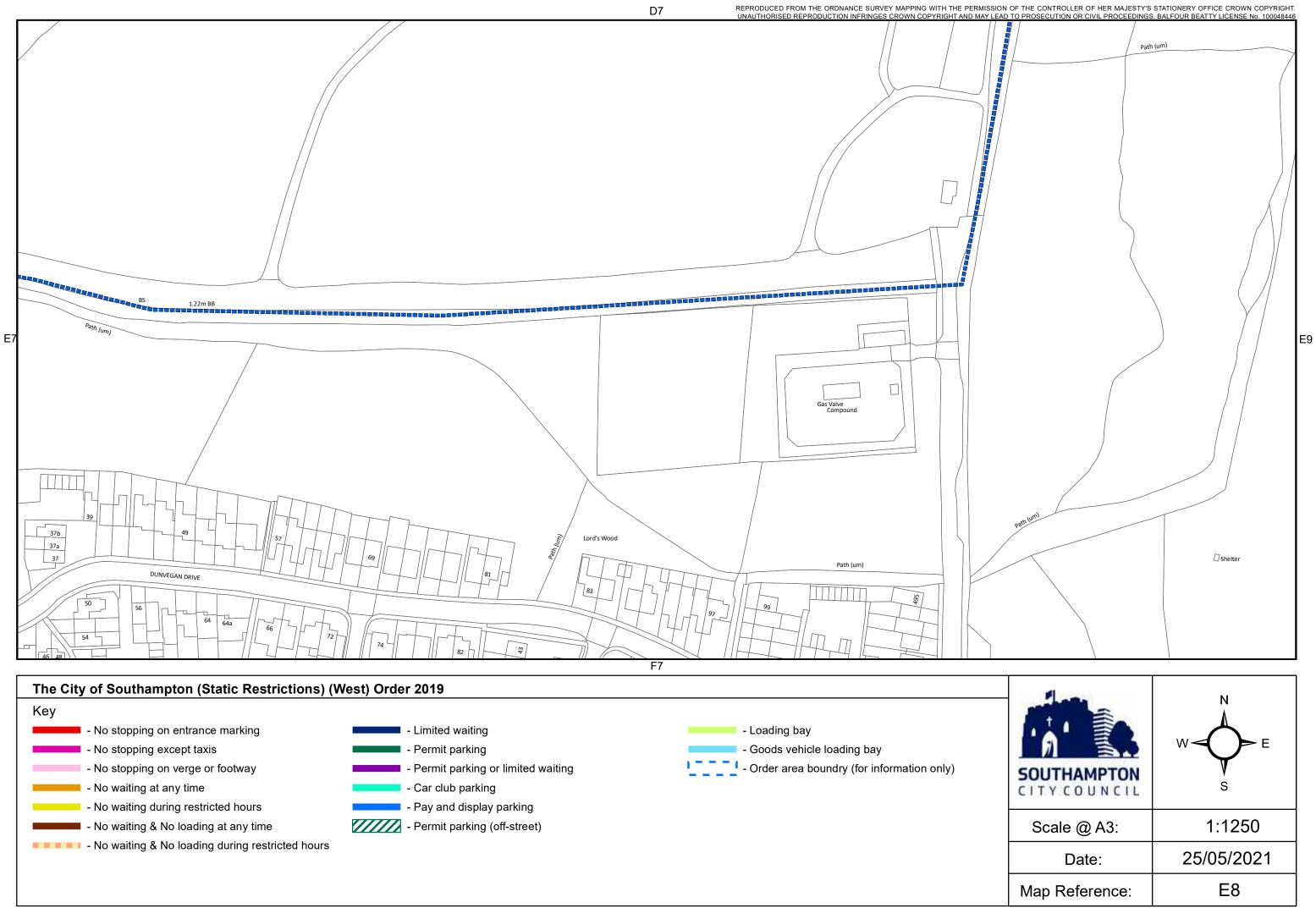
- Car club parking
- Pay and display parking
- Permit parking (off-street)




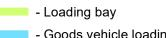










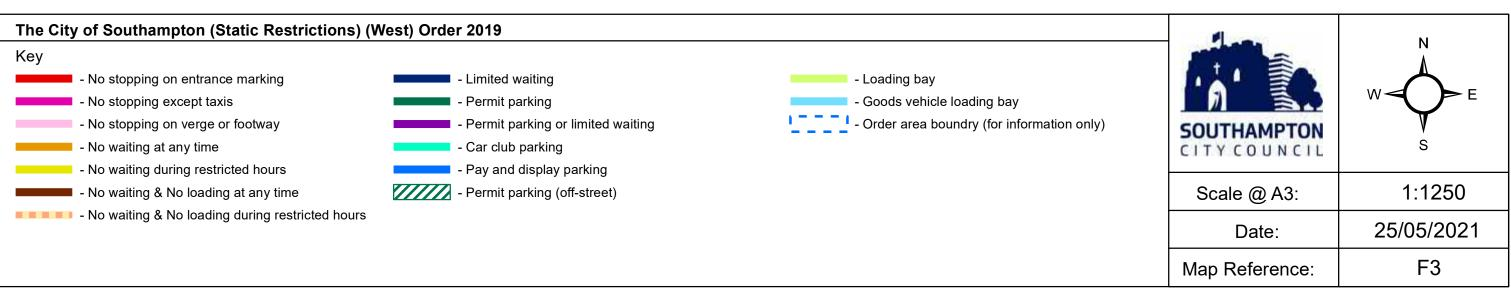


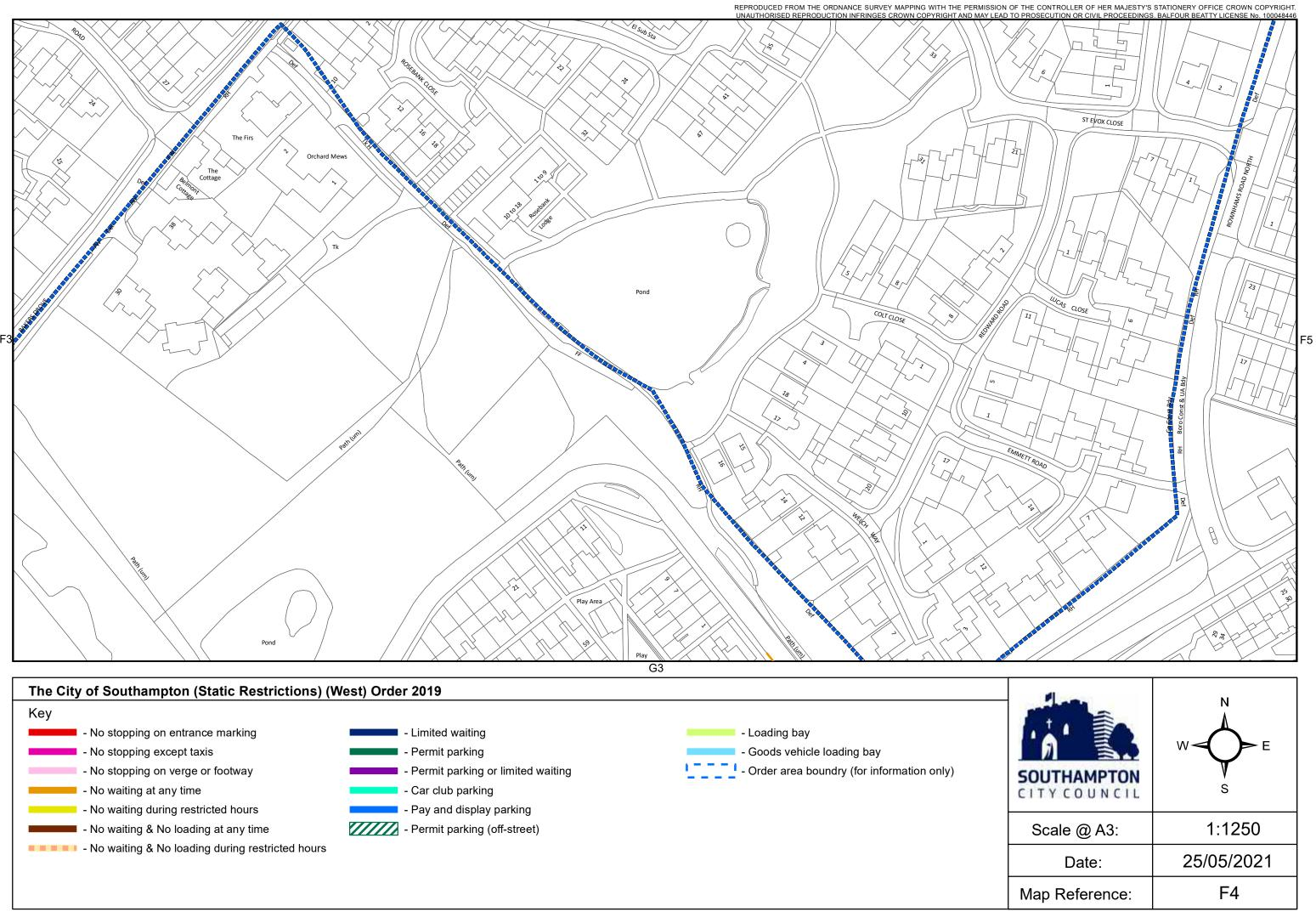


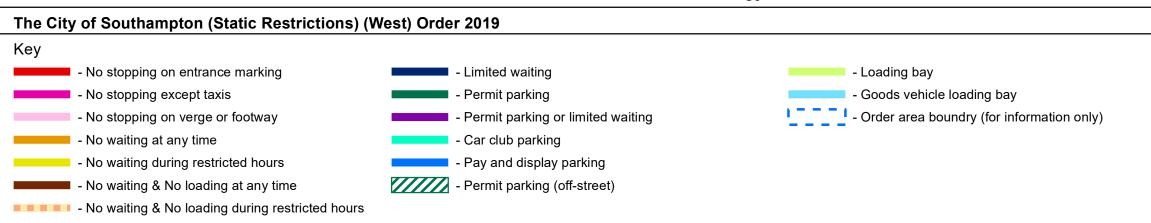


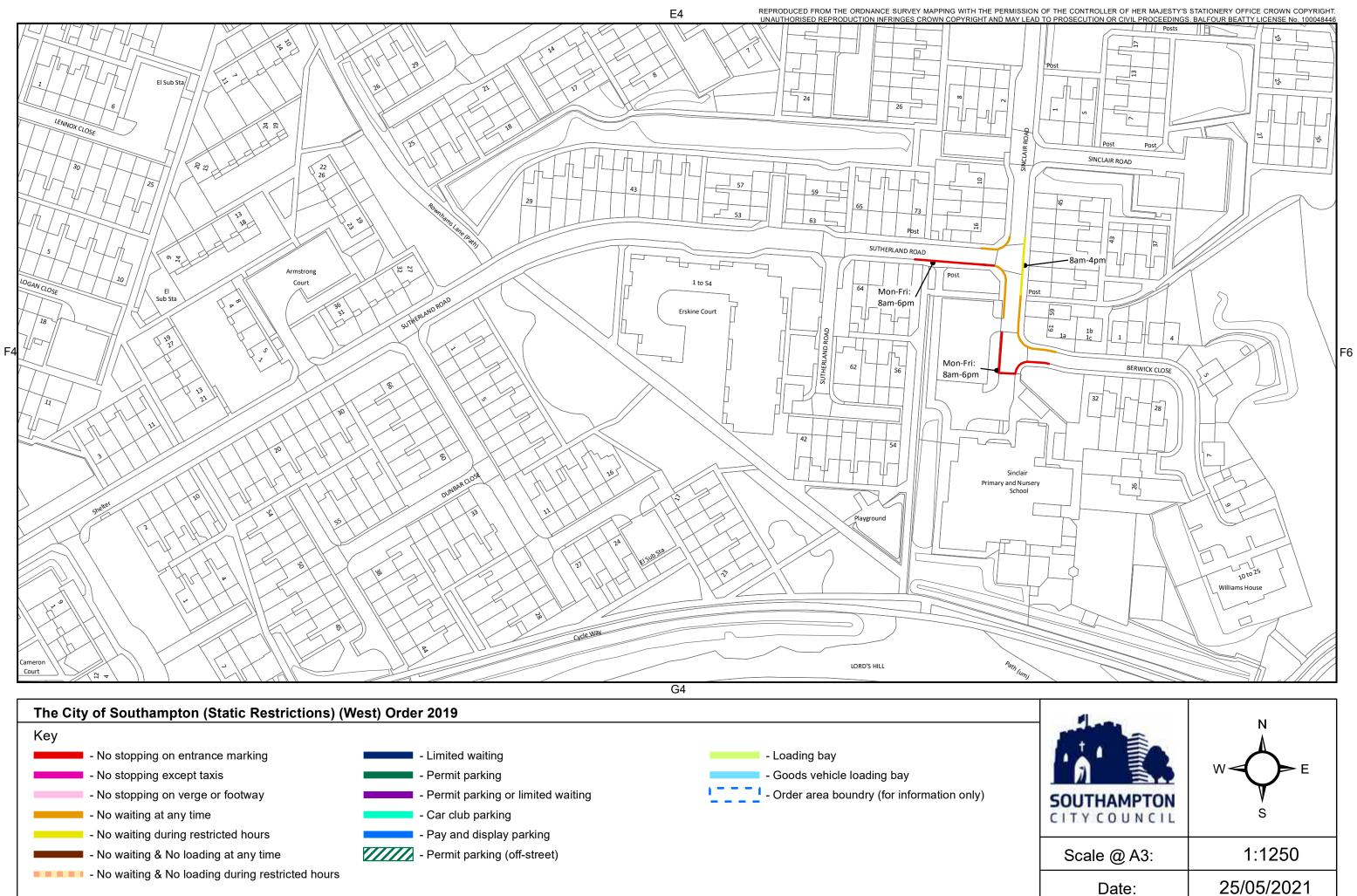
E10

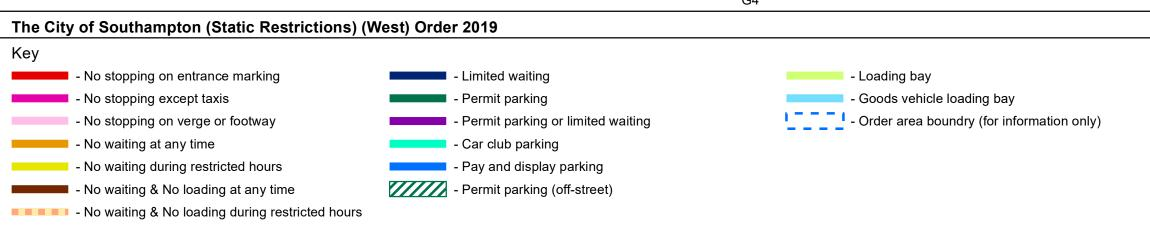






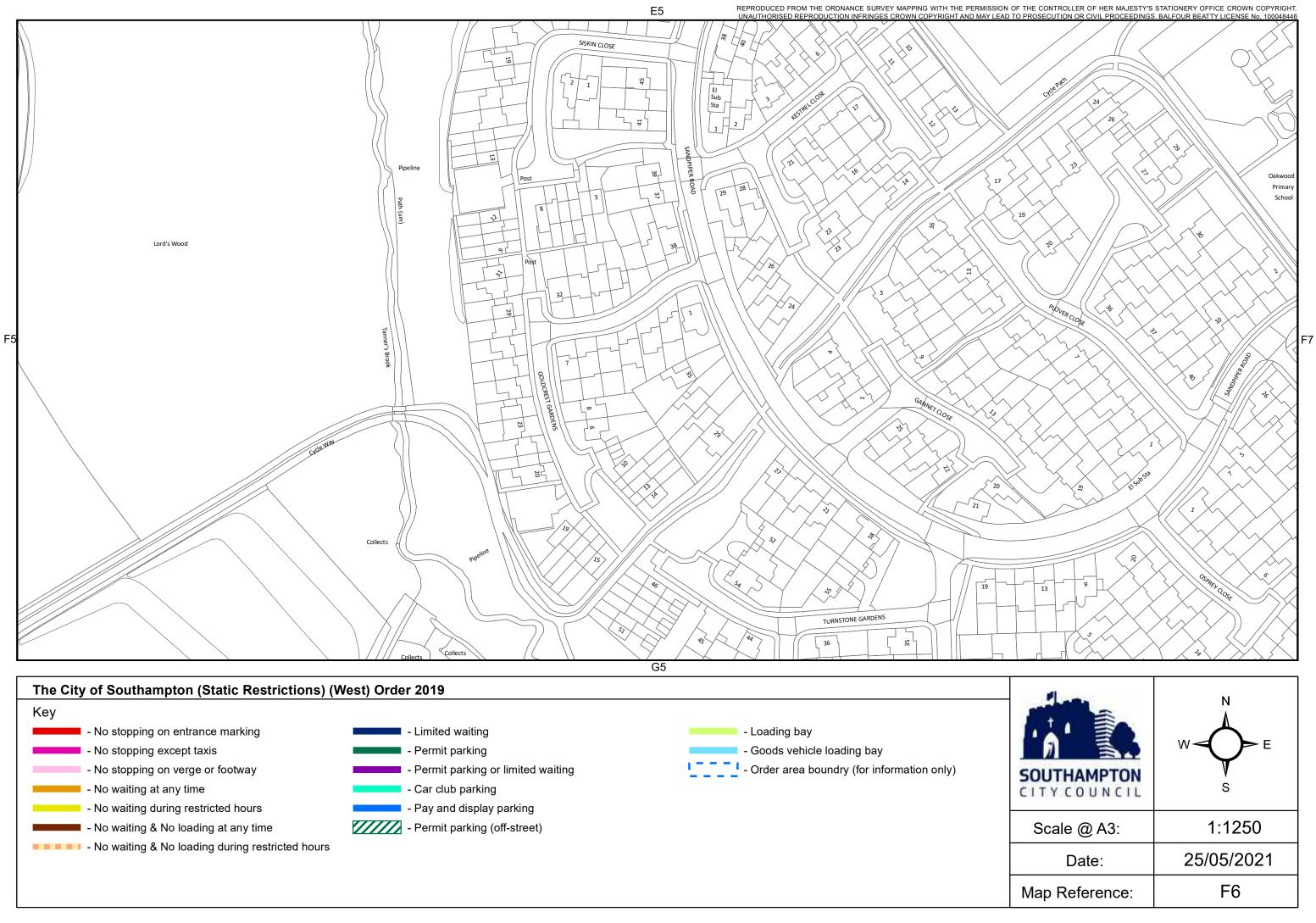




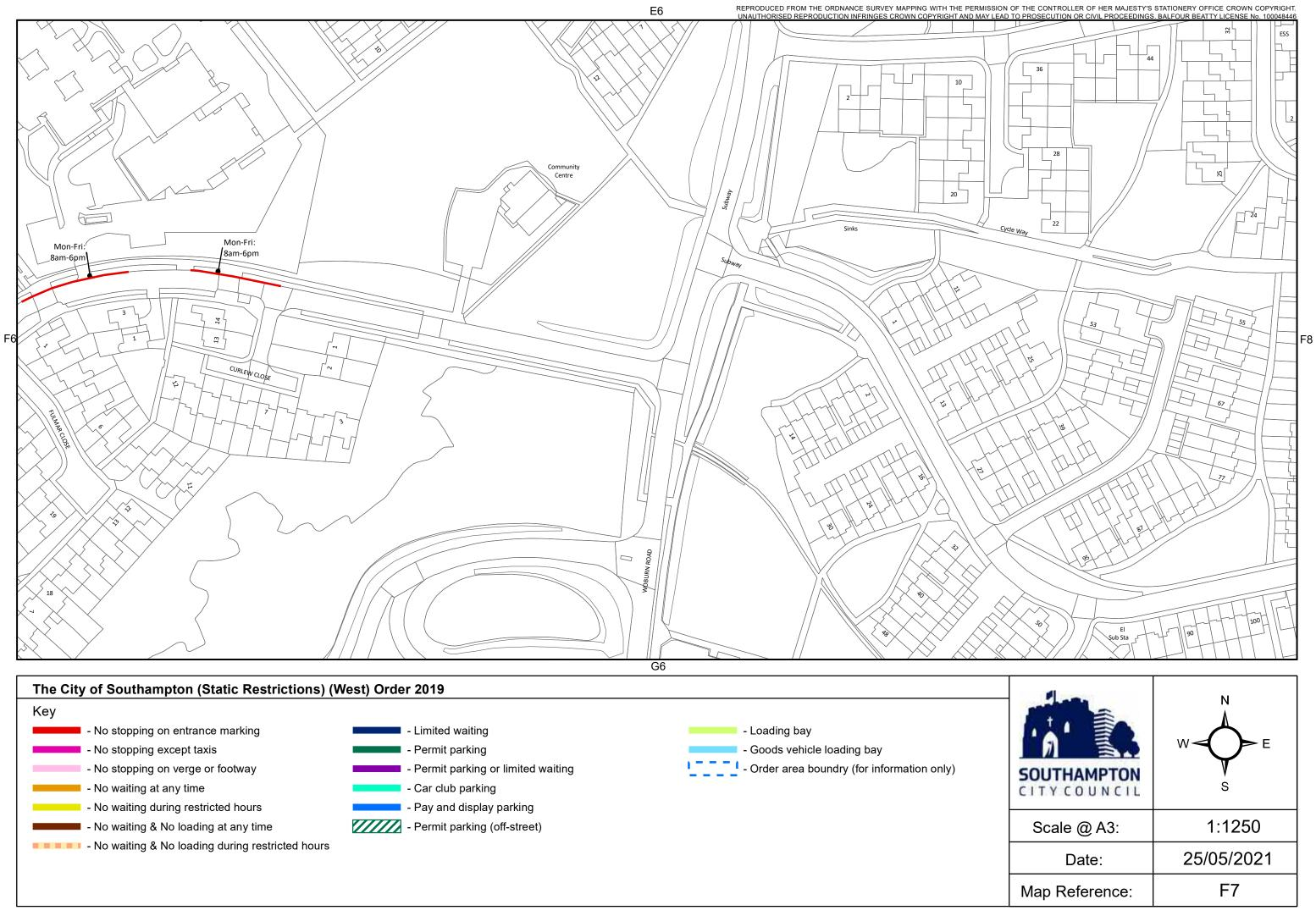


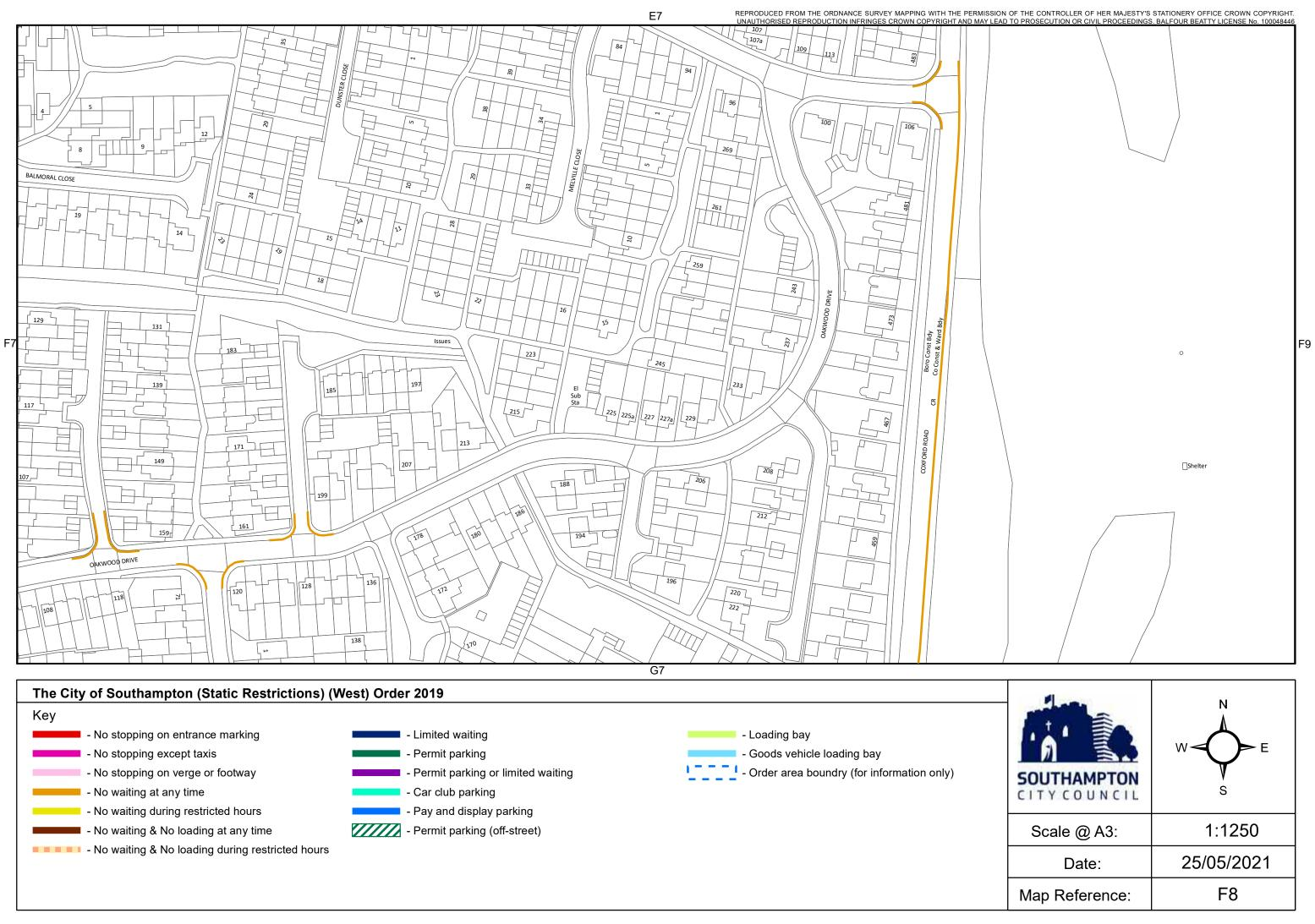
Map Reference:

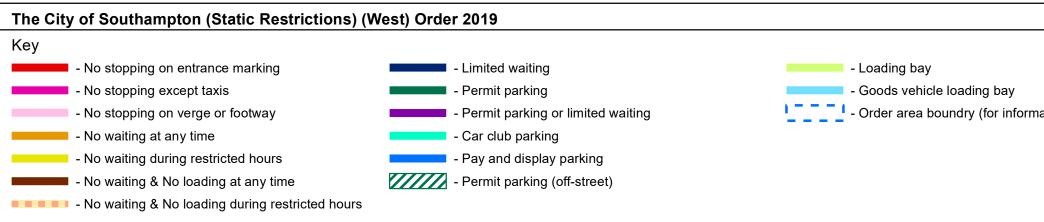
F5

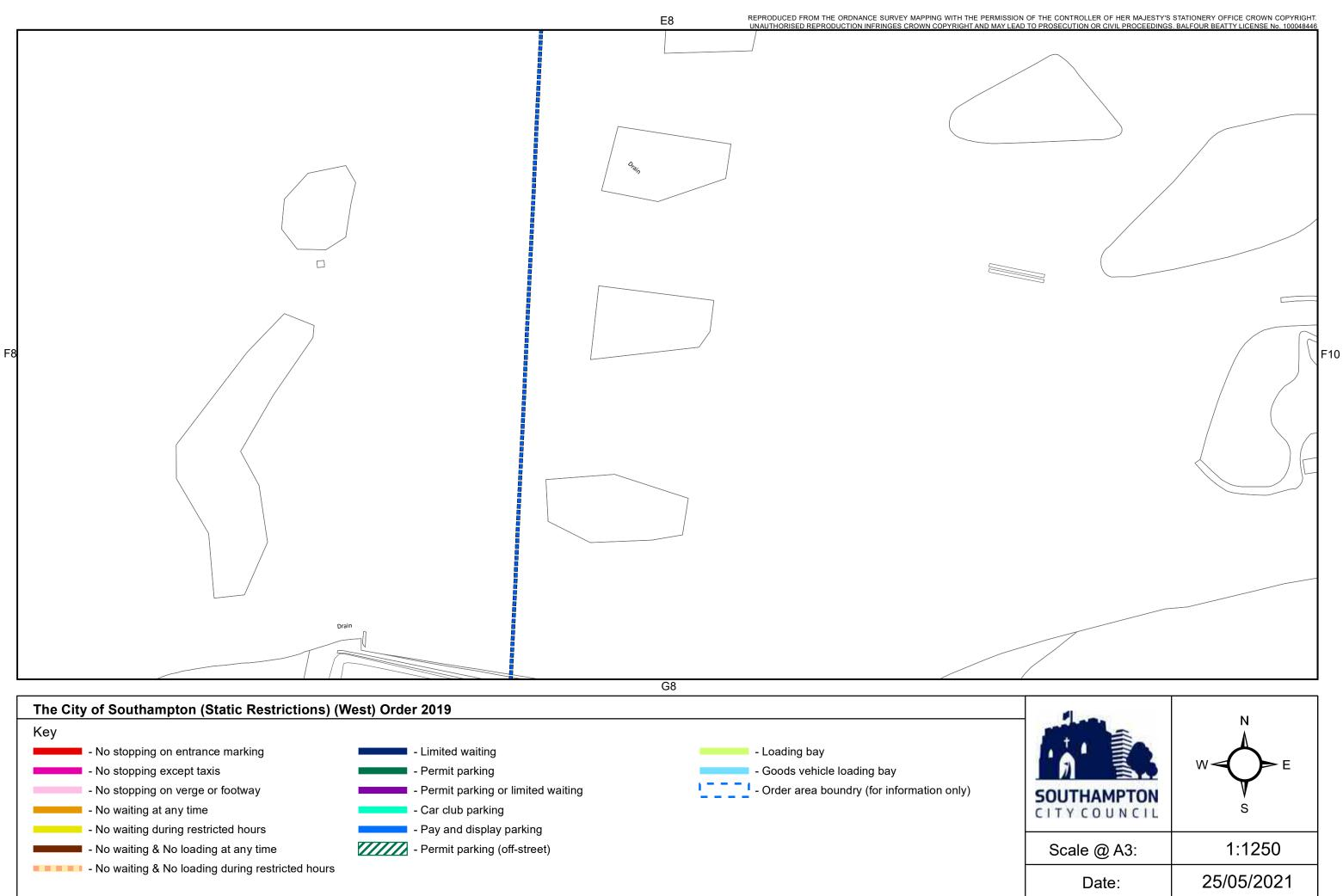




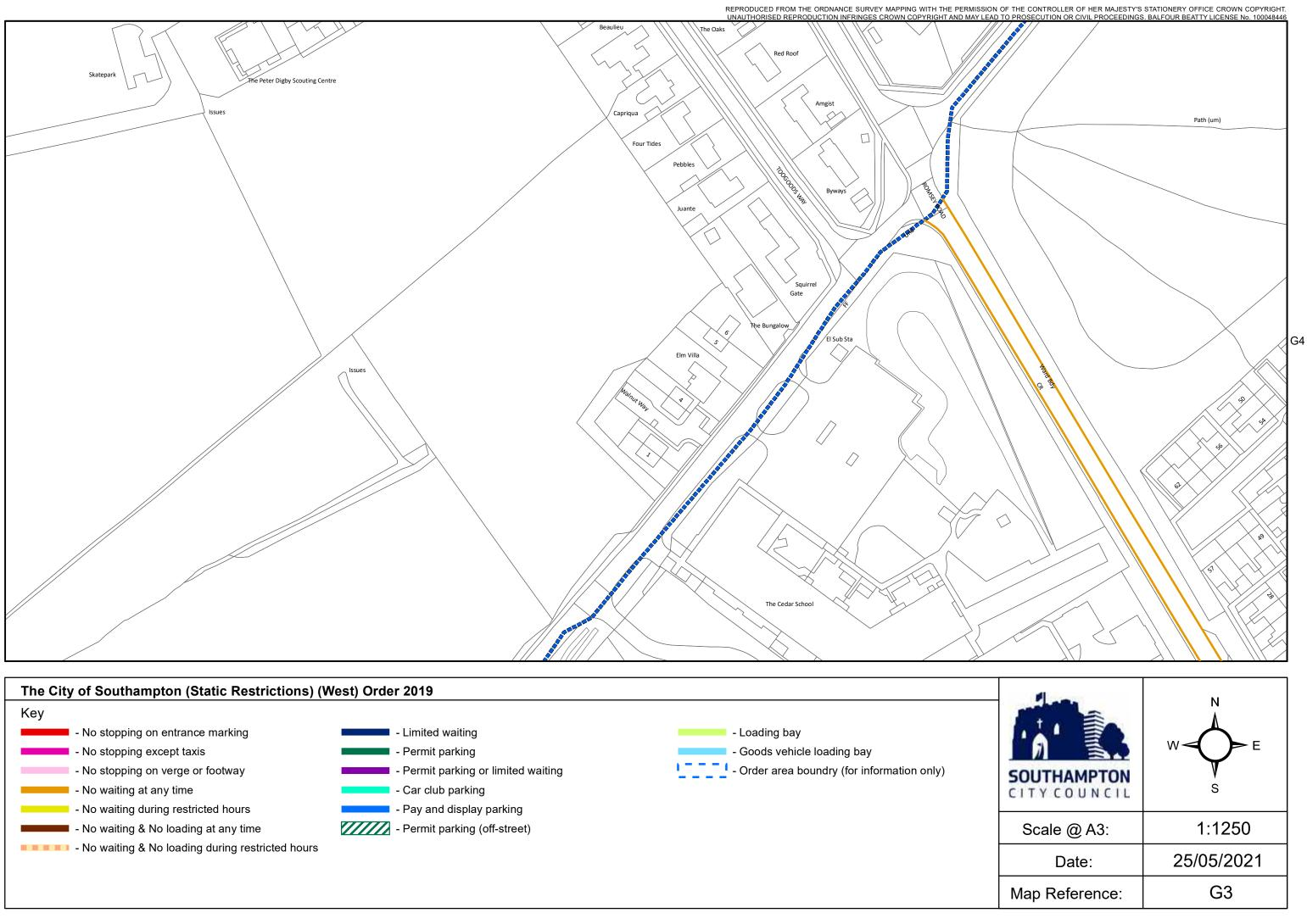


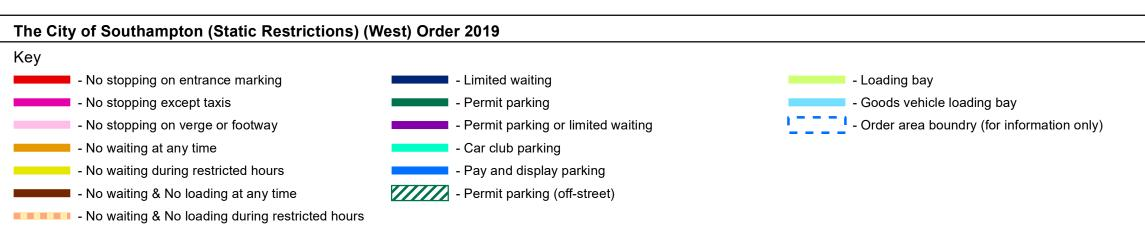


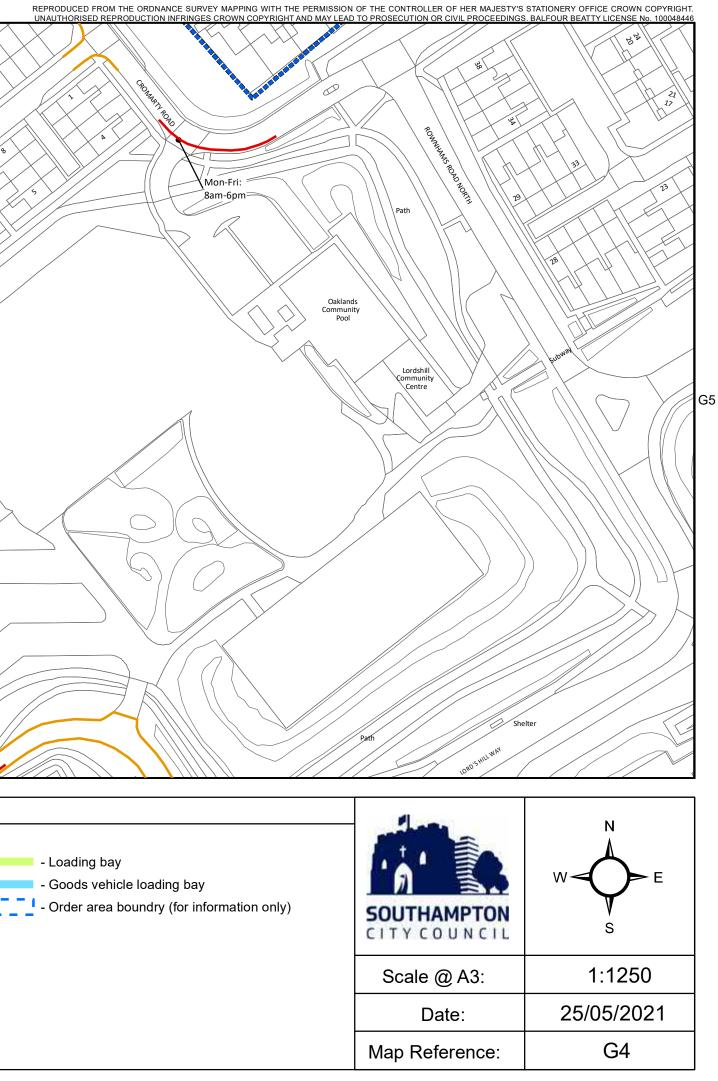


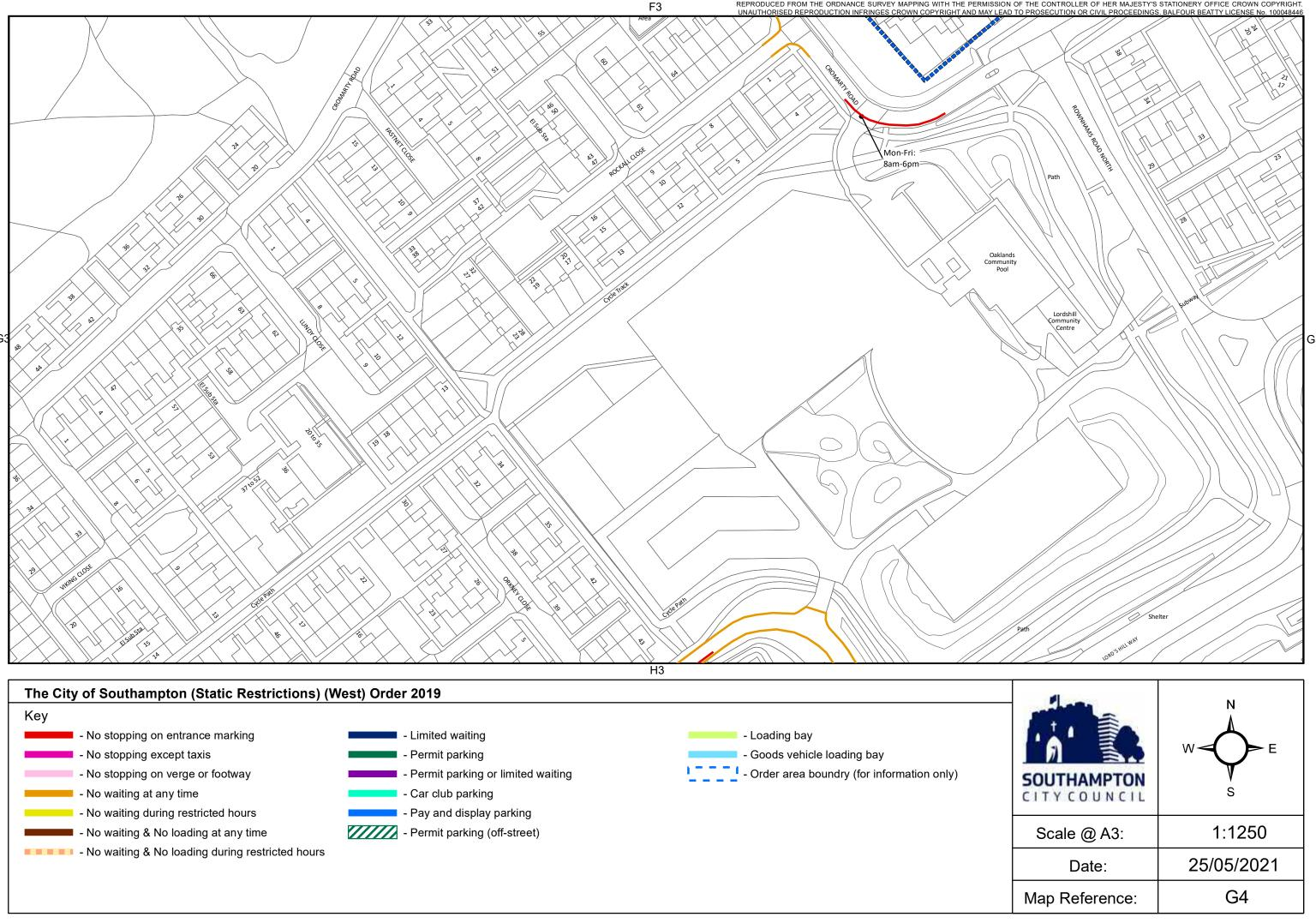


F9 Map Reference:



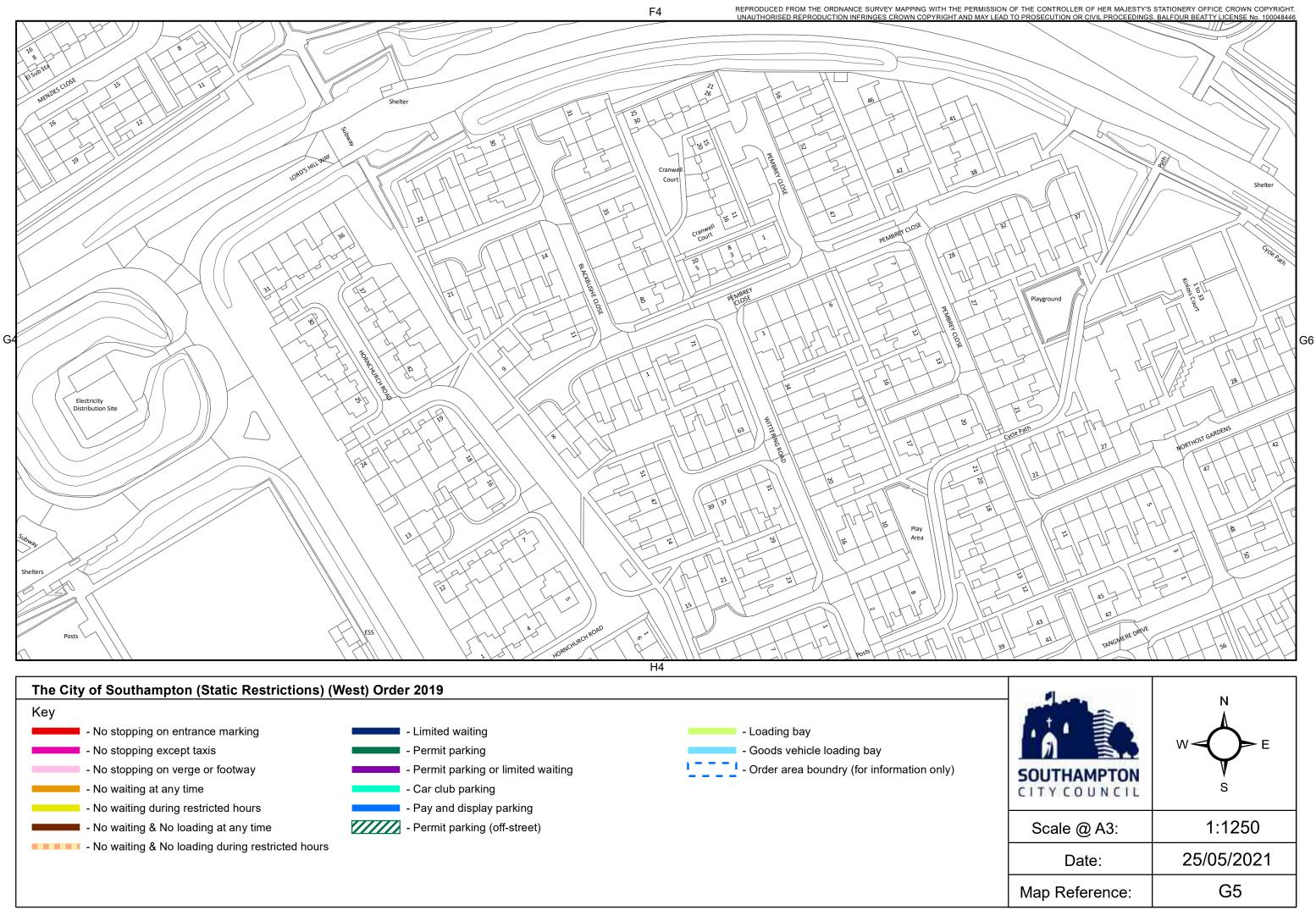


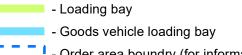


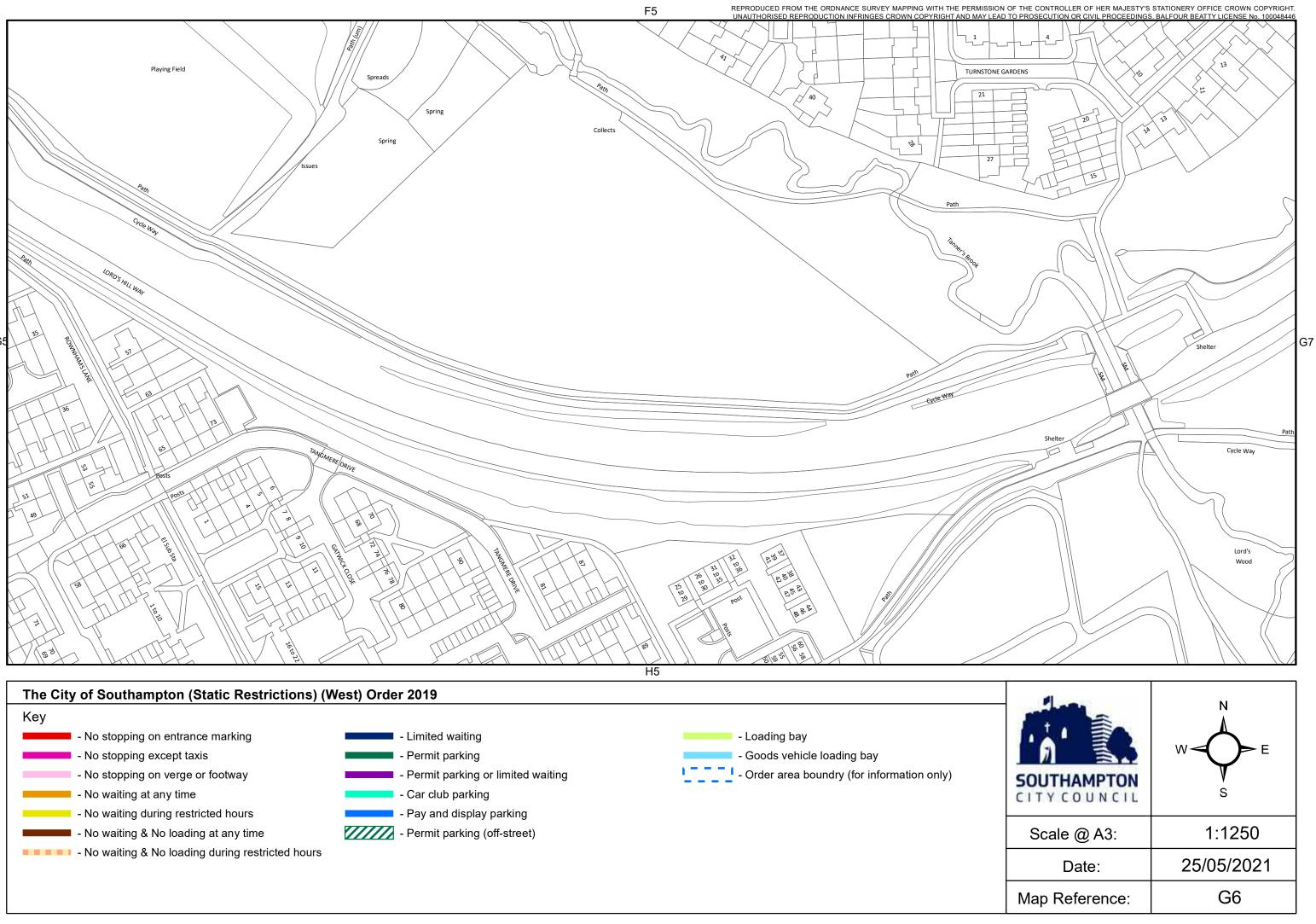


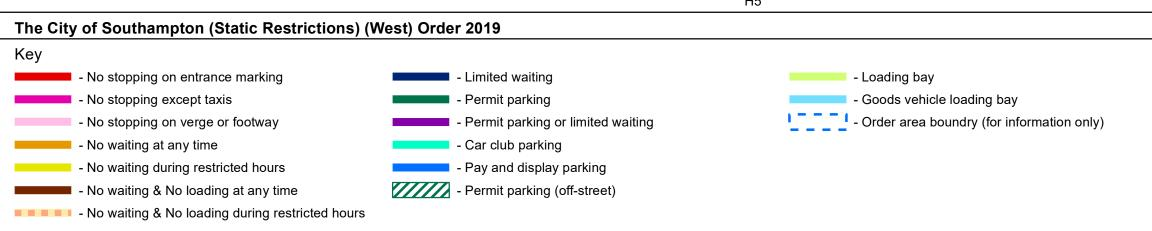


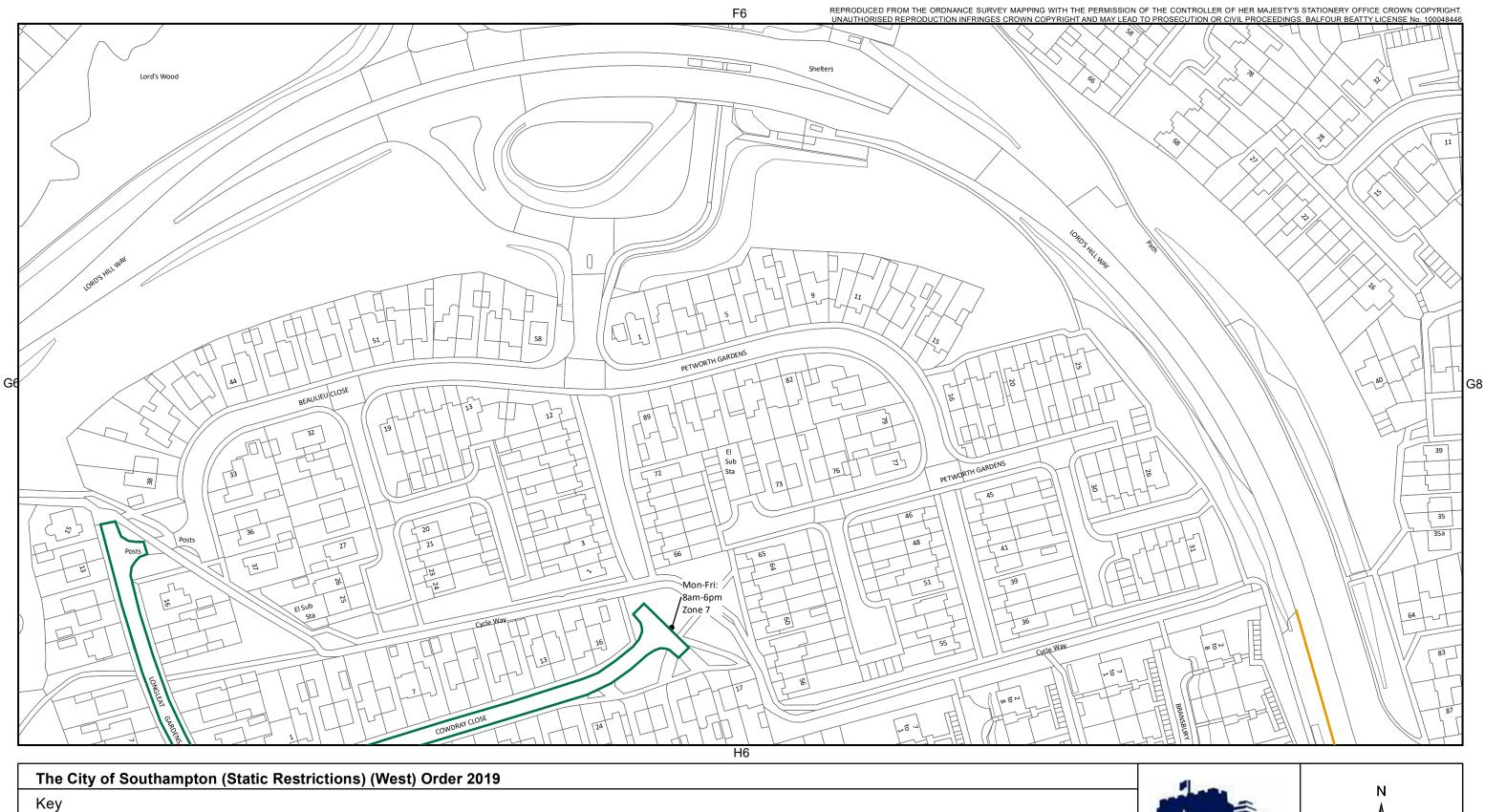


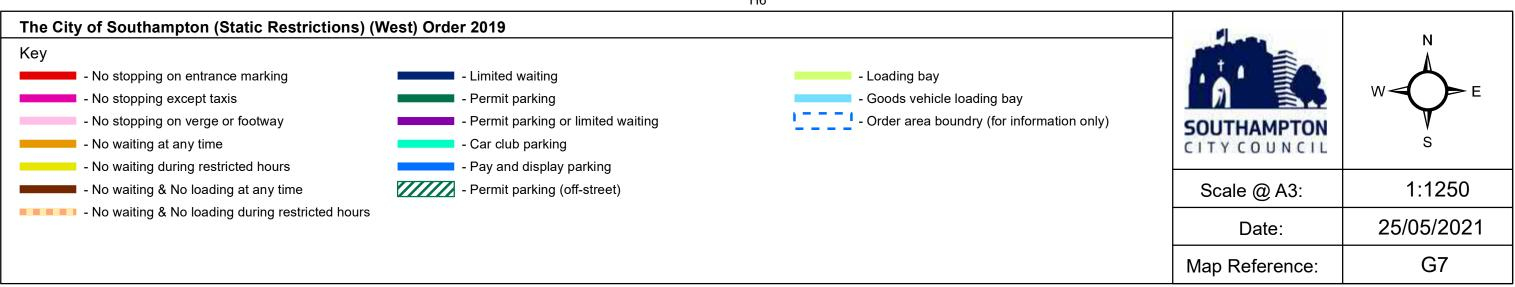


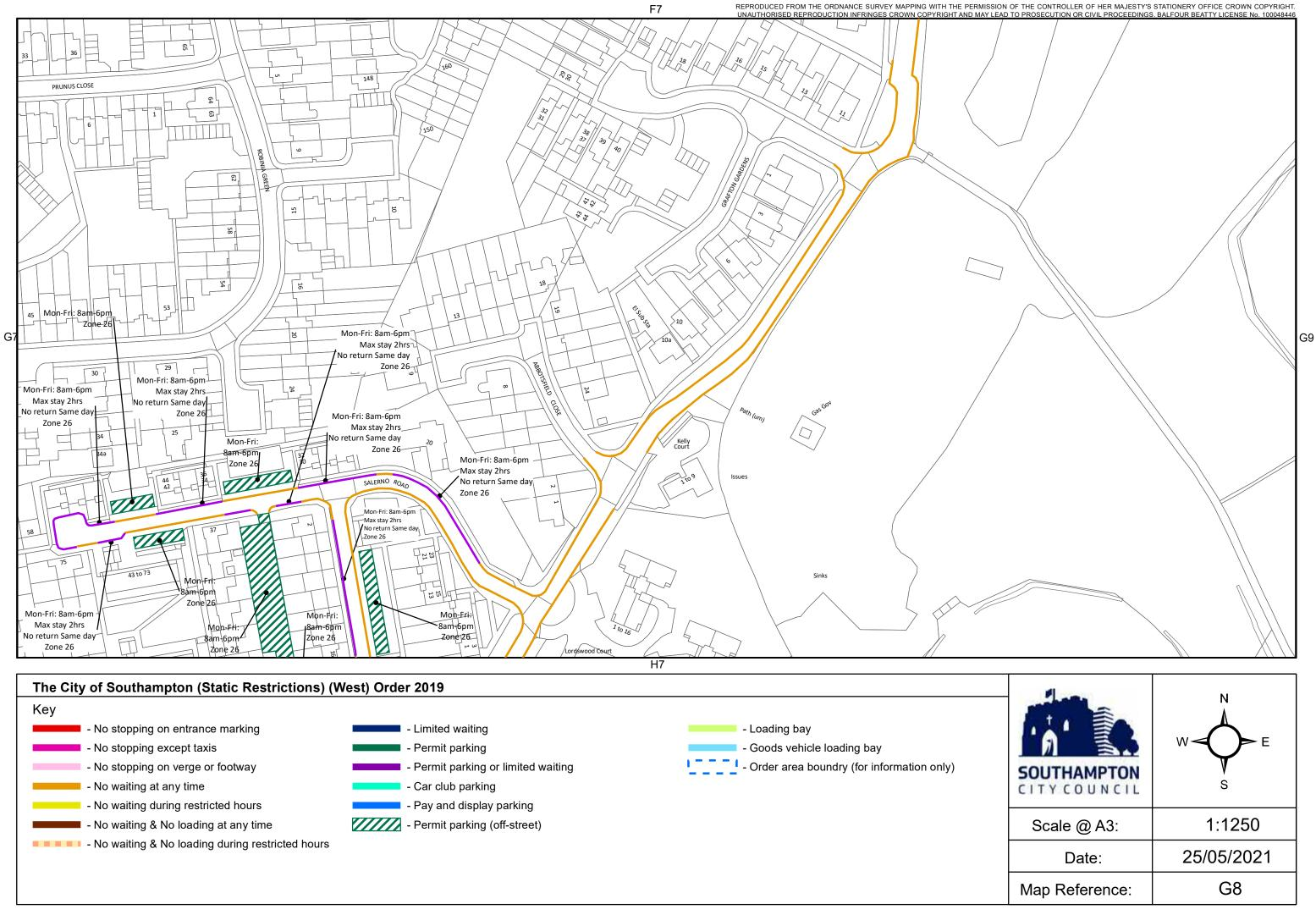


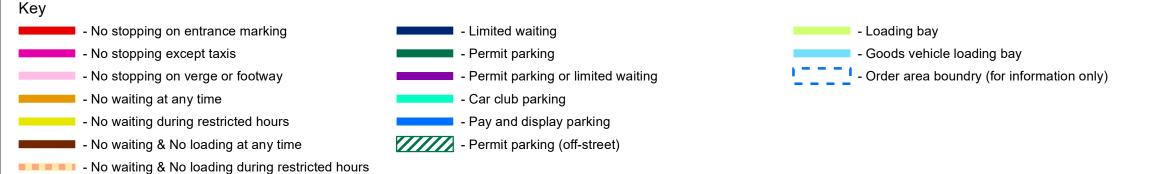




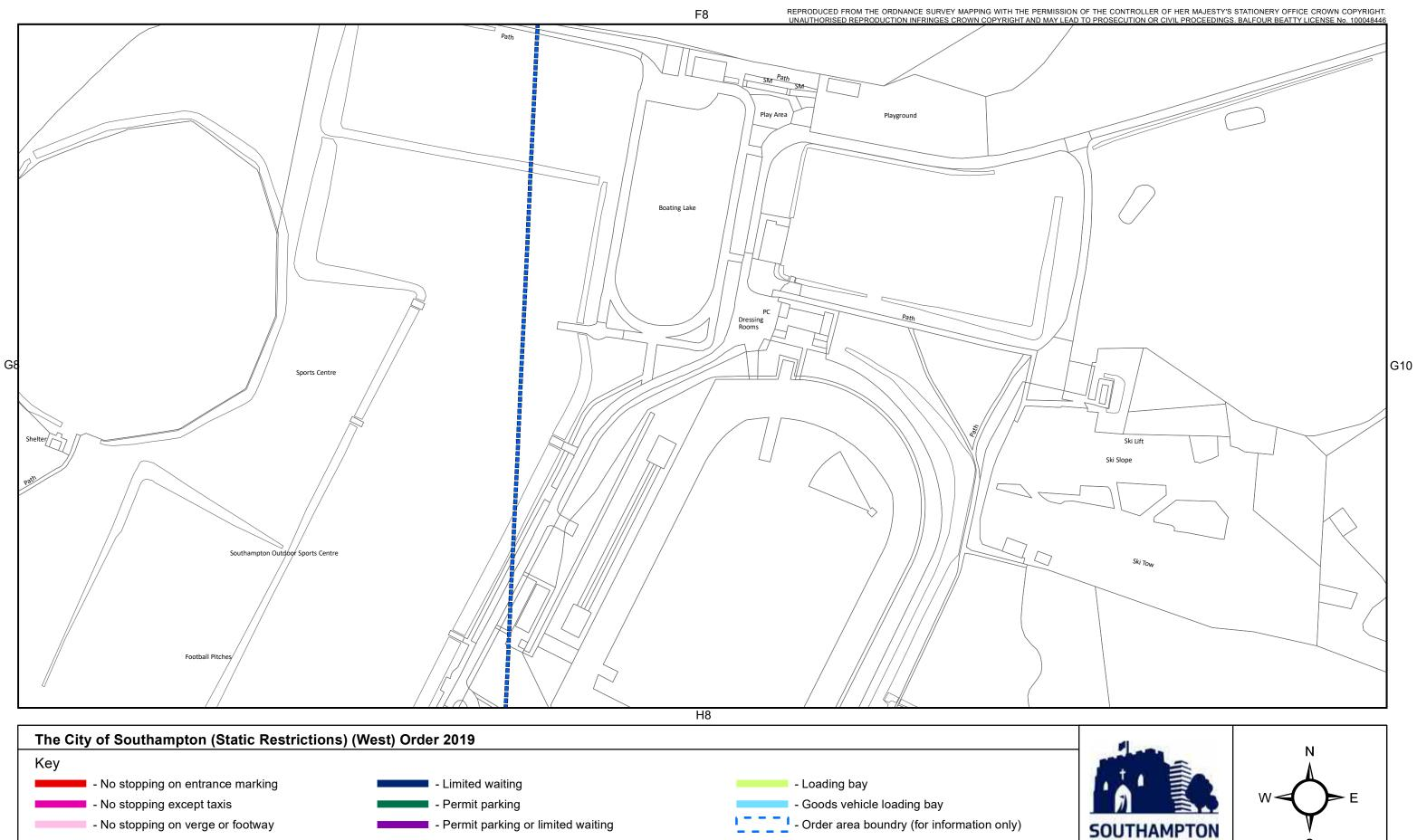






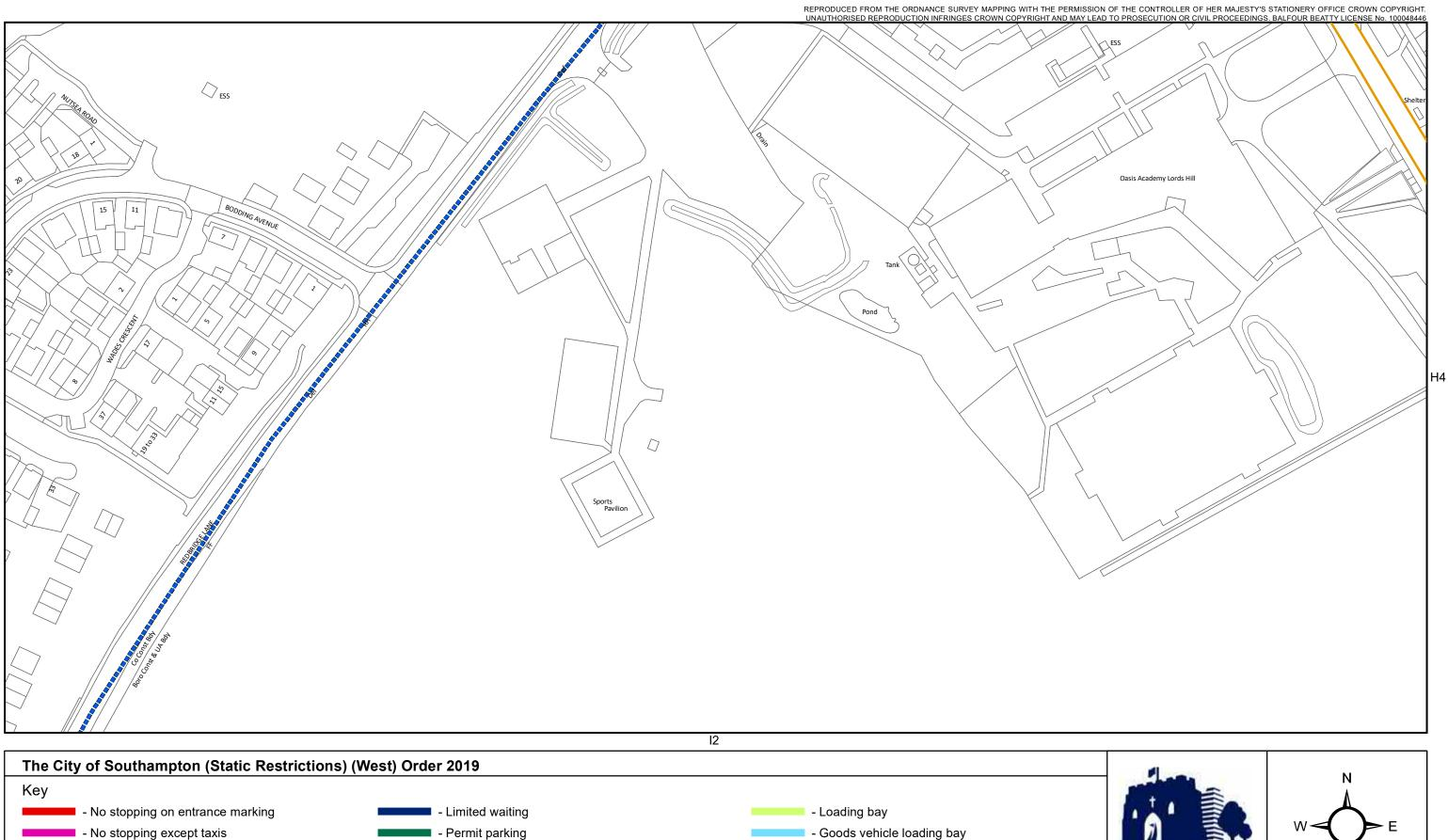








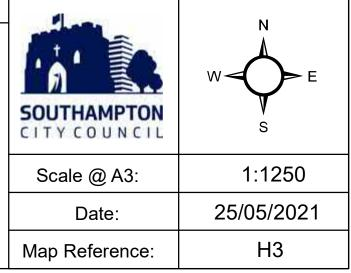


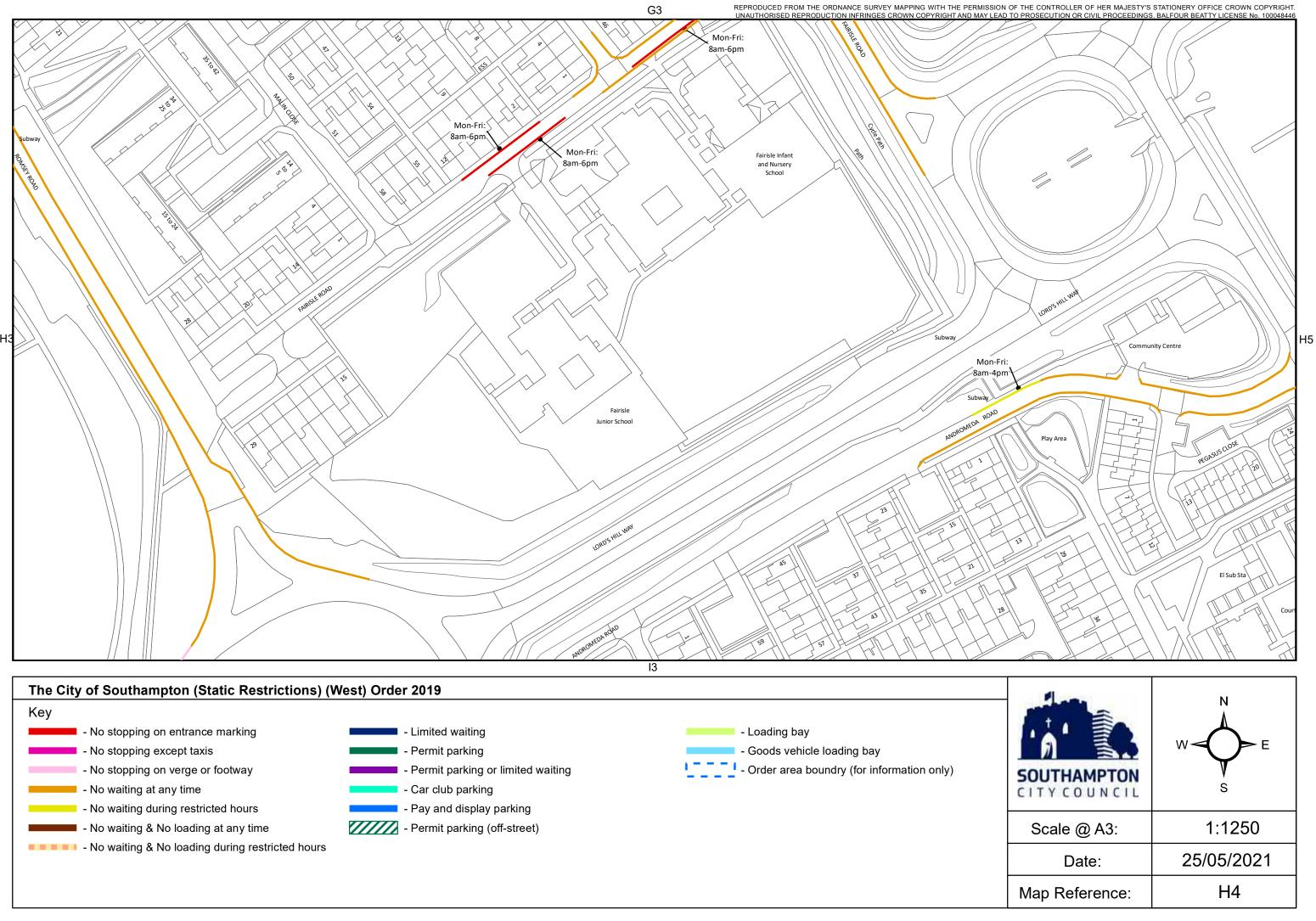


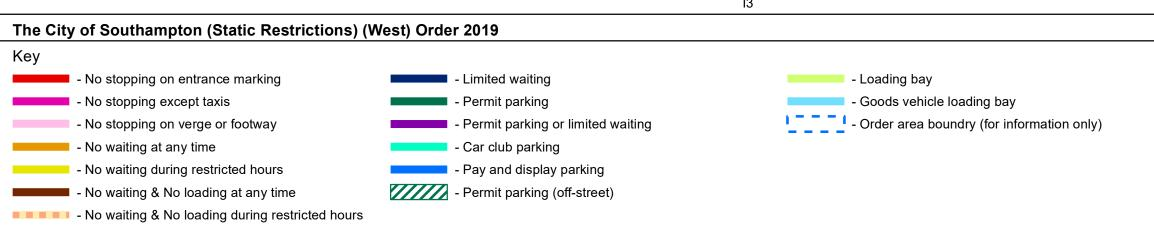
- No stopping on verge or footway - No waiting at any time
- No waiting during restricted hours
- No waiting & No loading at any time
- No waiting & No loading during restricted hours

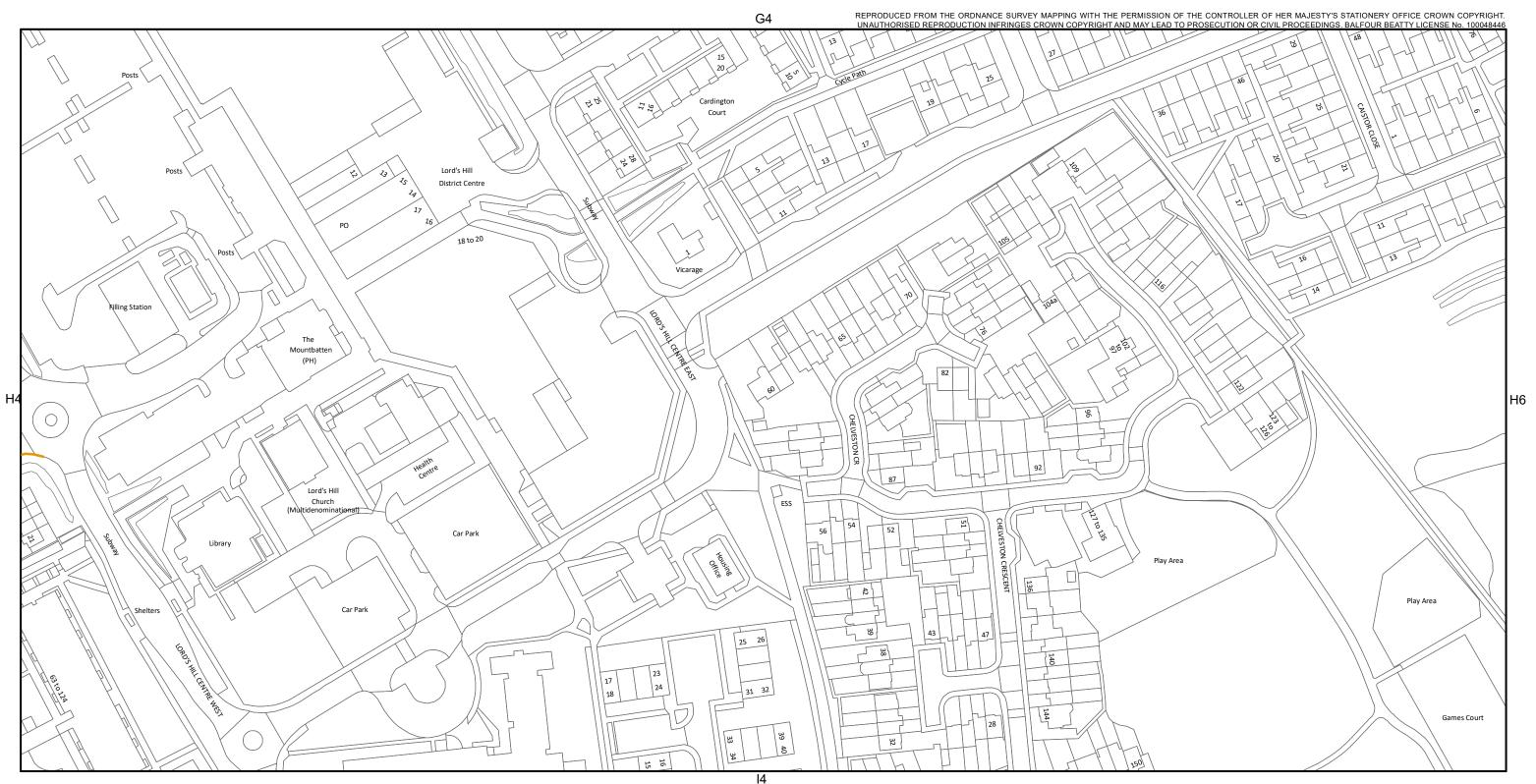


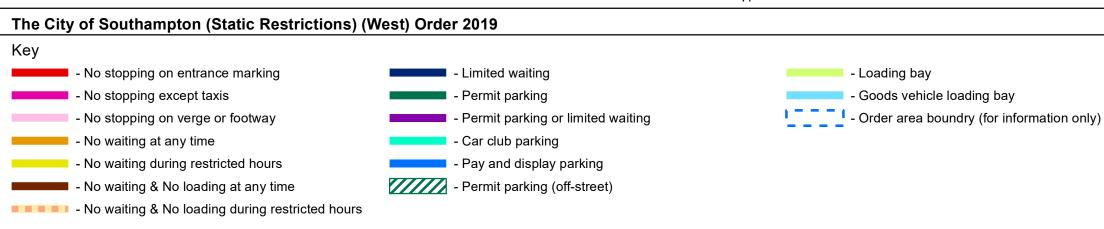
- Goods vehicle loading bay
 - Order area boundry (for information only)

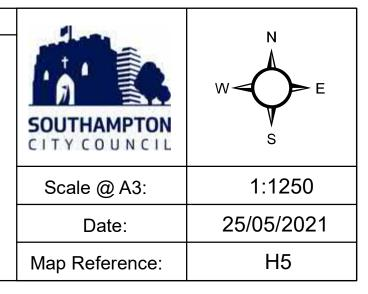


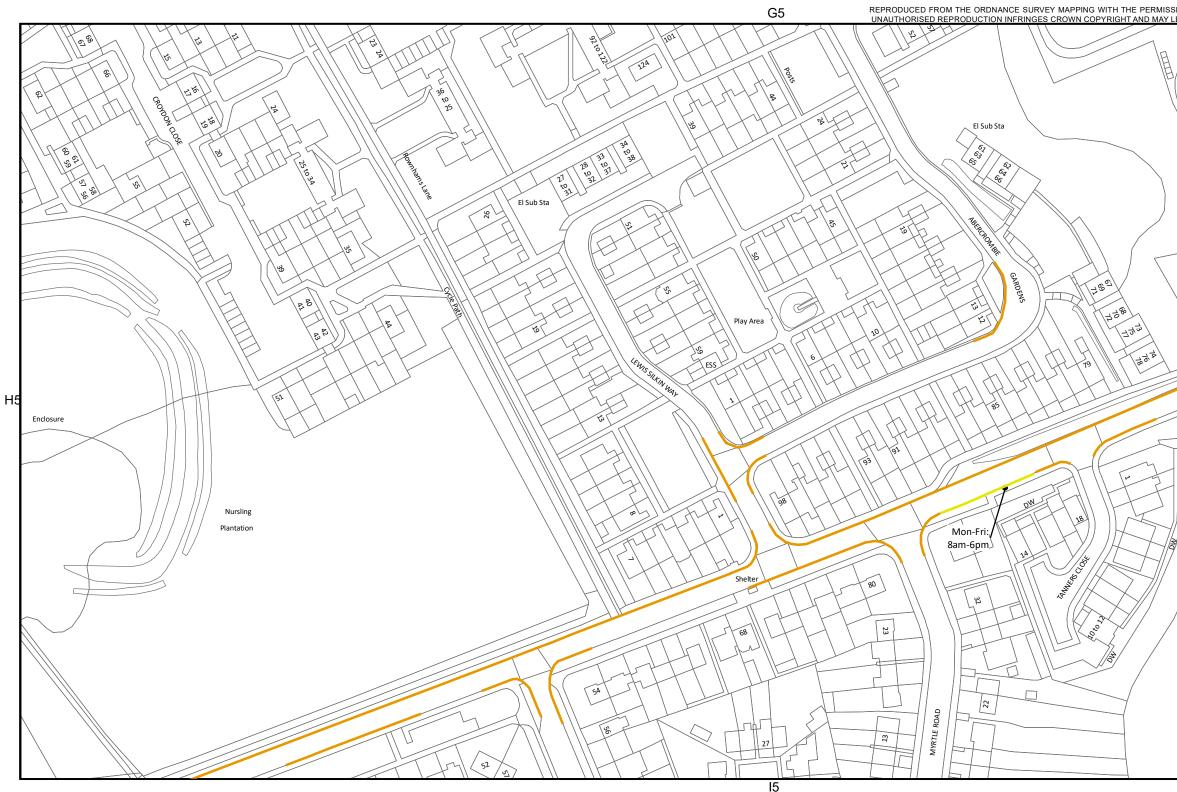


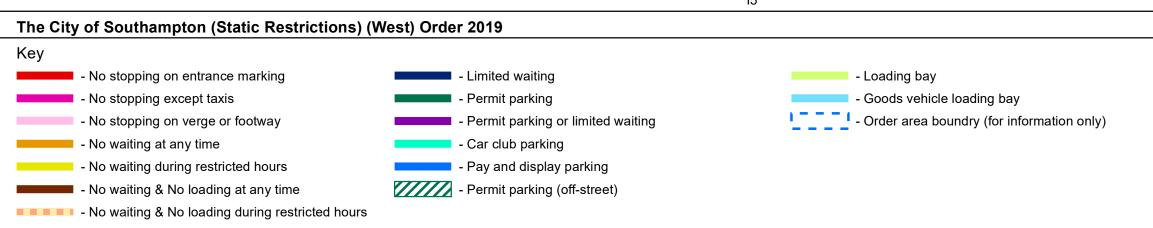


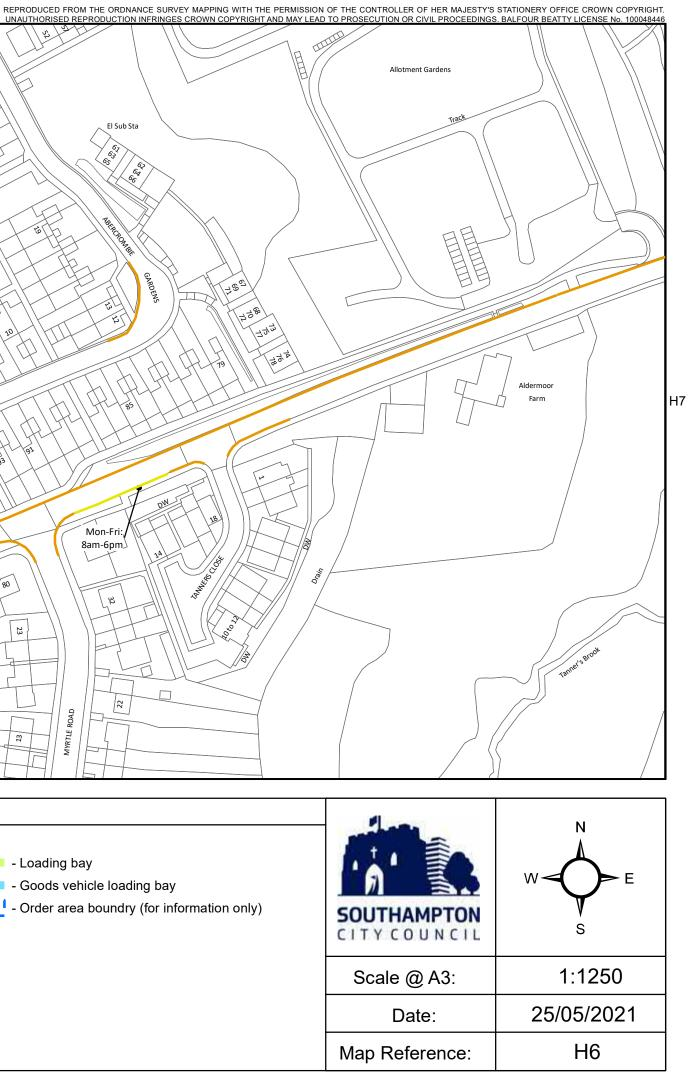


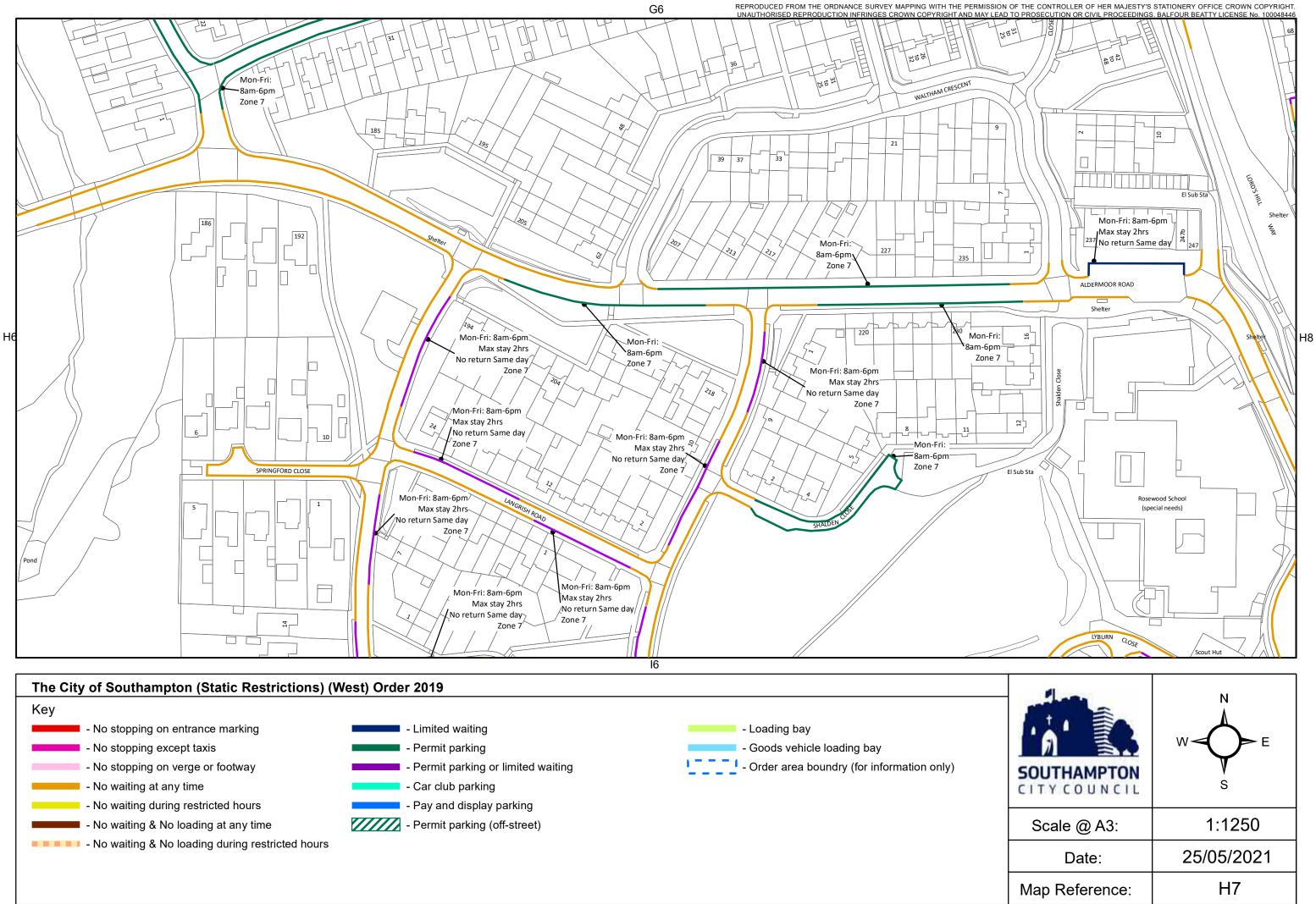




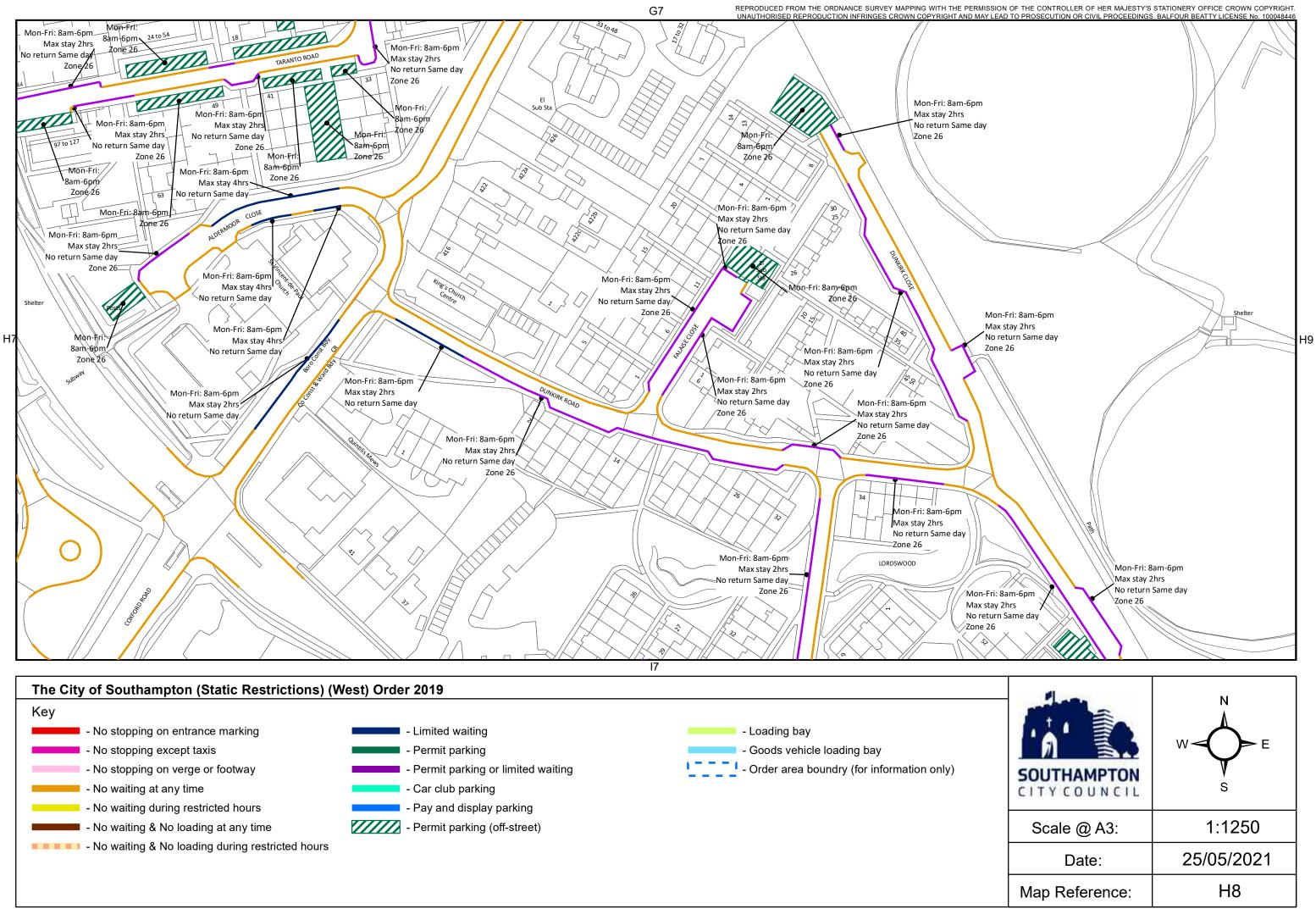


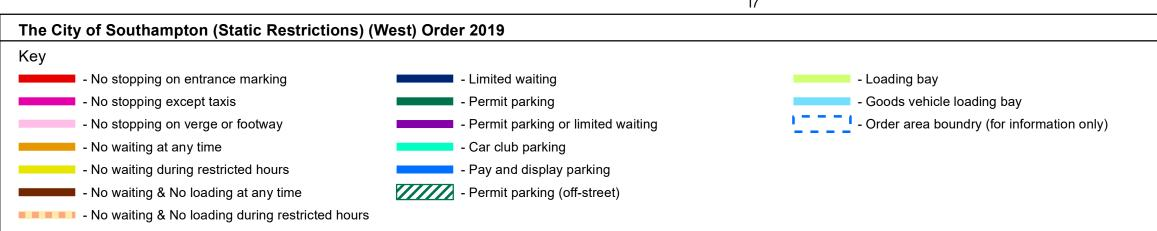


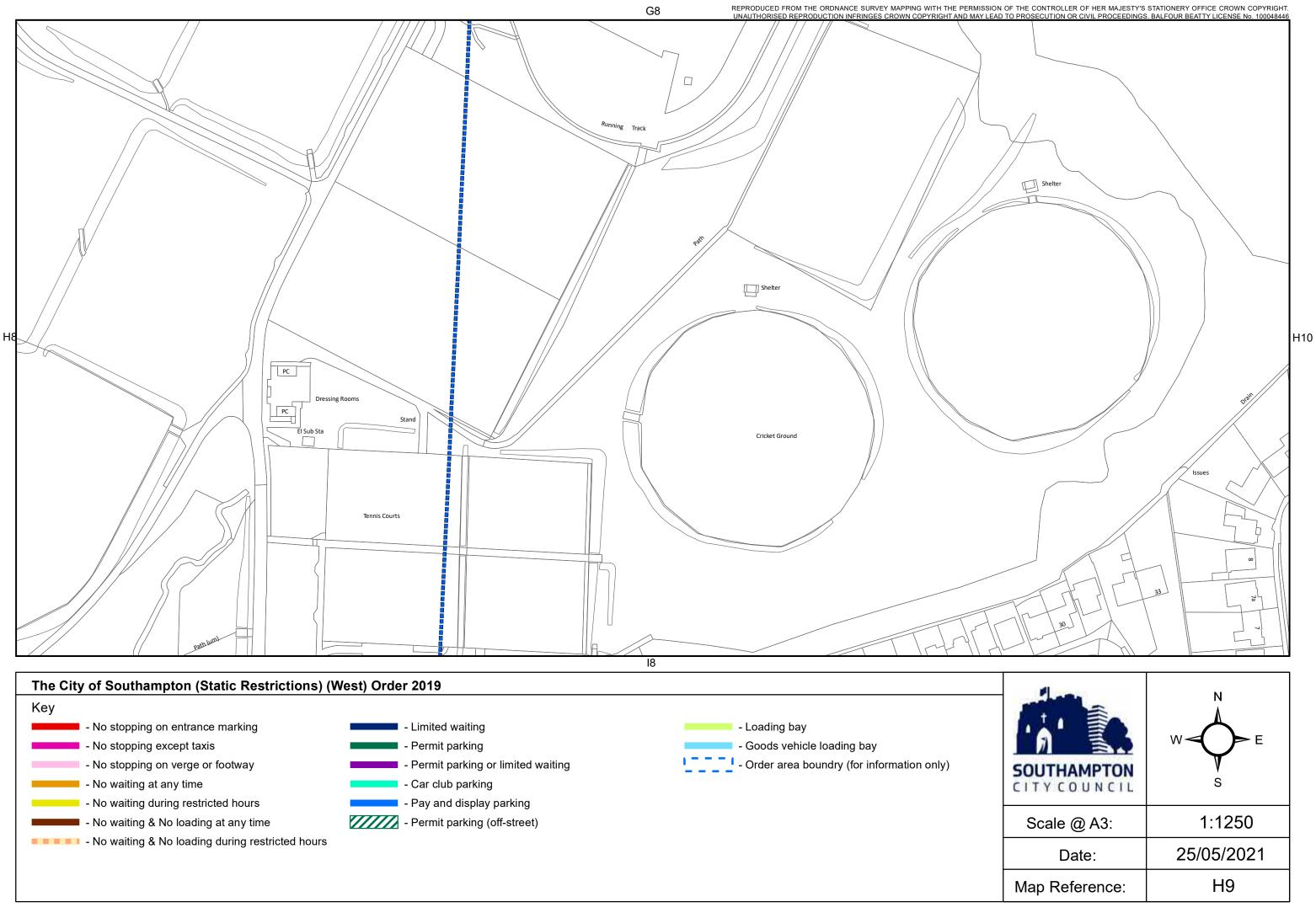







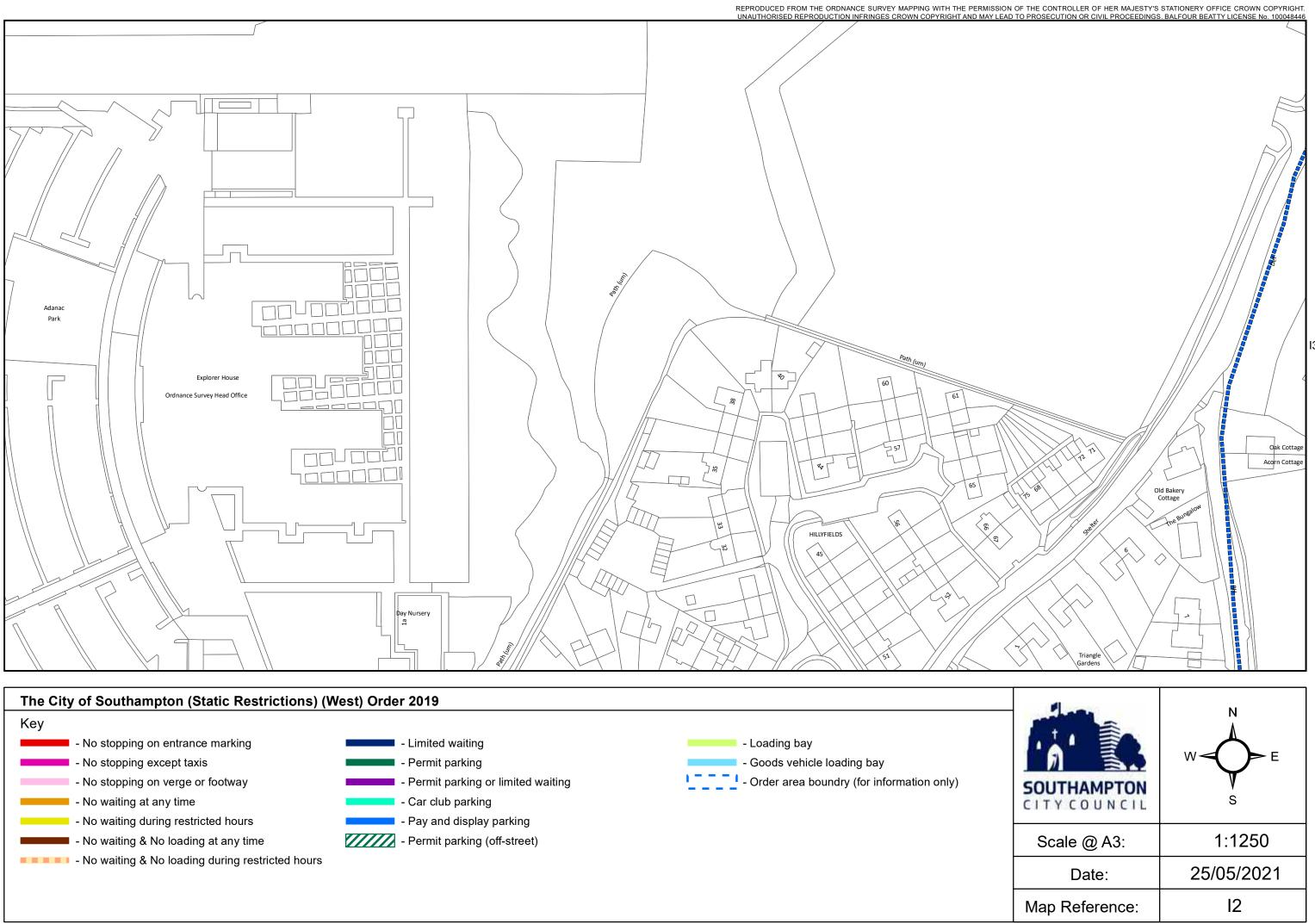






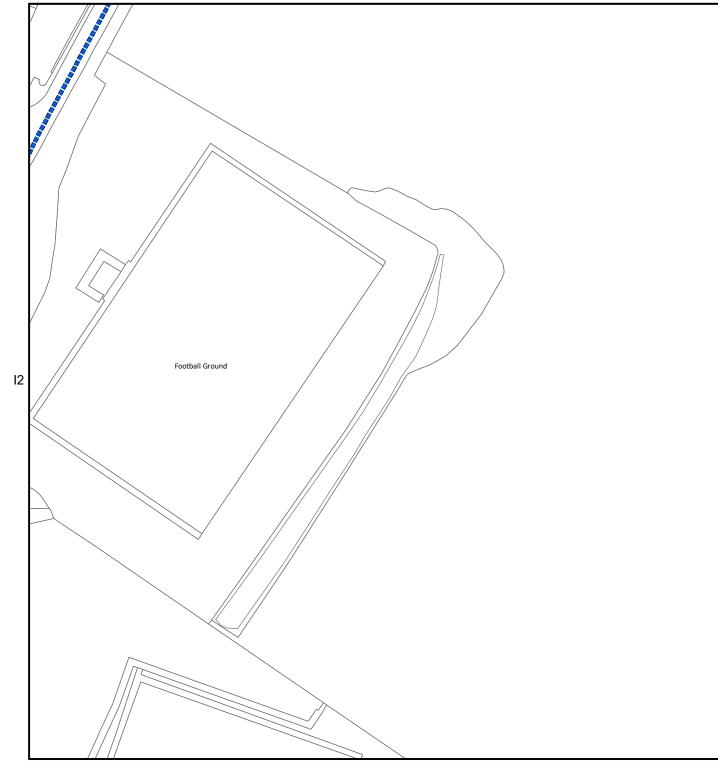




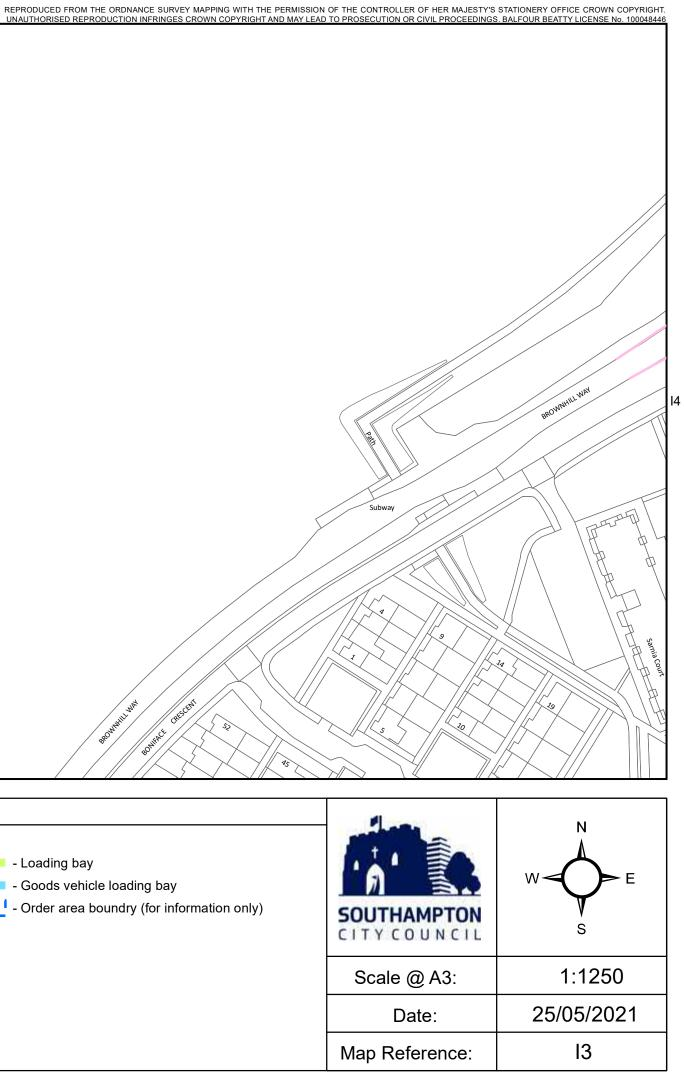


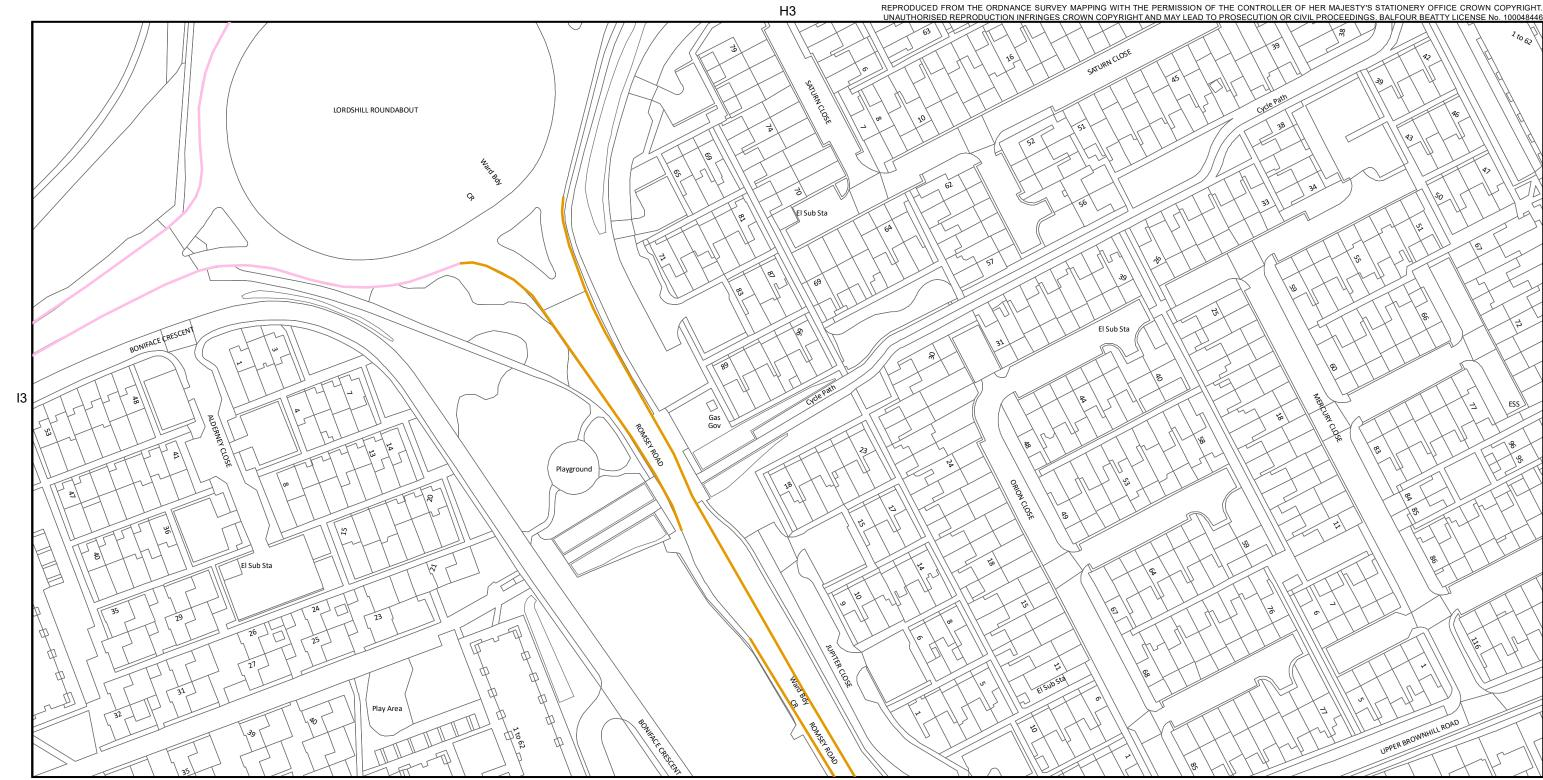


Sports Facility



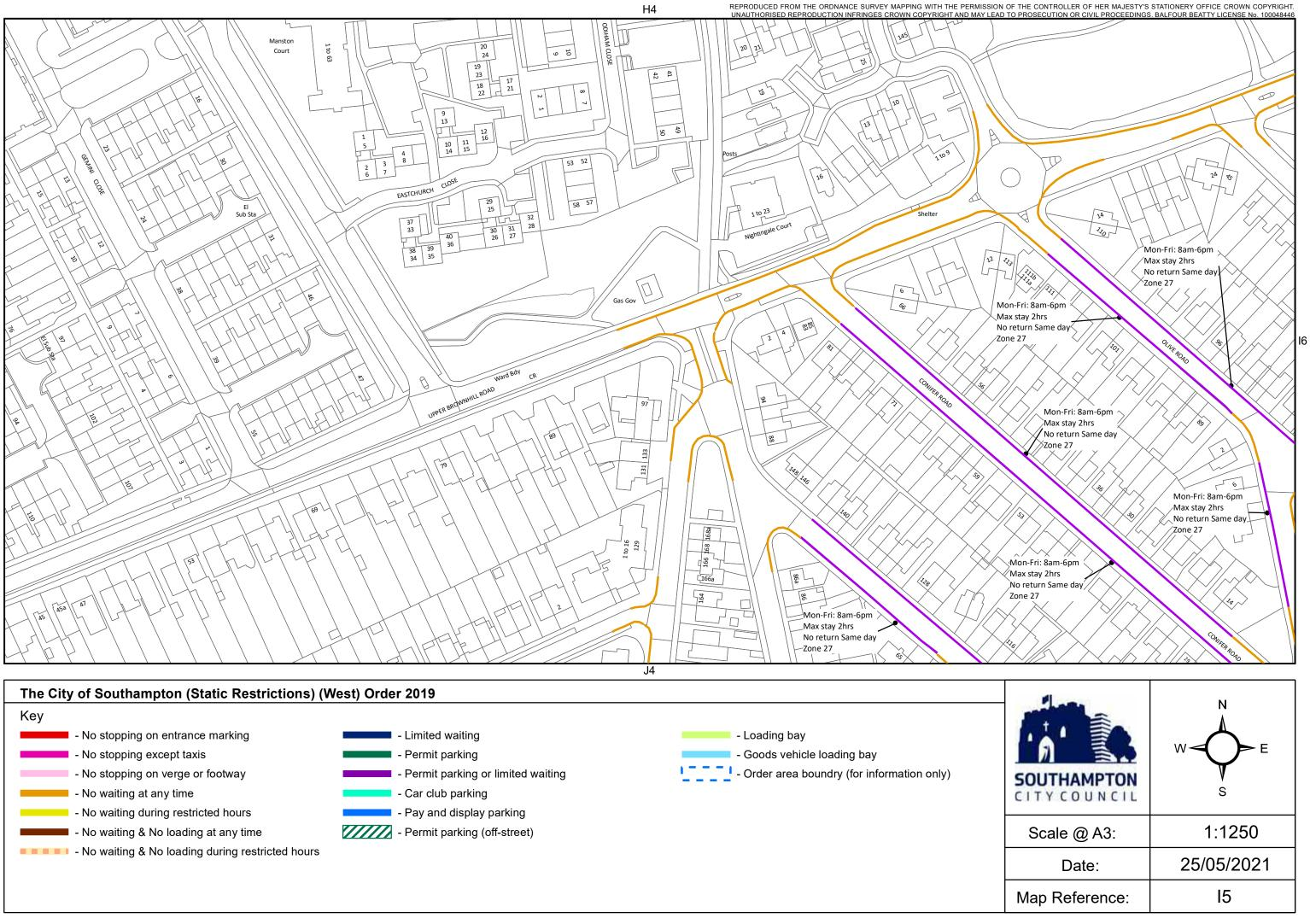
J2 The City of Southampton (Static Restrictions) (West) Order 2019 Key - No stopping on entrance marking - Limited waiting - Loading bay - Goods vehicle loading bay - No stopping except taxis - Permit parking - Order area boundry (for information only) - Permit parking or limited waiting - No stopping on verge or footway - No waiting at any time - Car club parking - No waiting during restricted hours - Pay and display parking - Permit parking (off-street) - No waiting & No loading at any time - No waiting & No loading during restricted hours

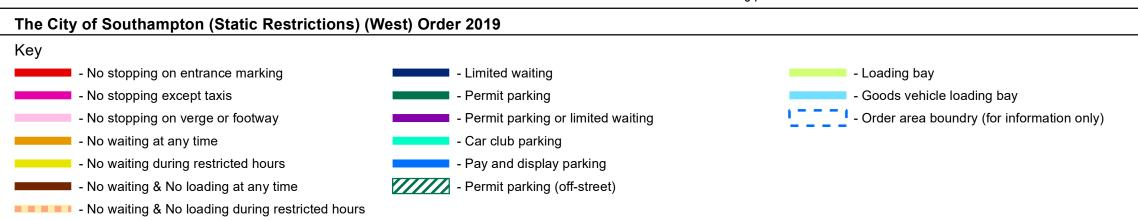


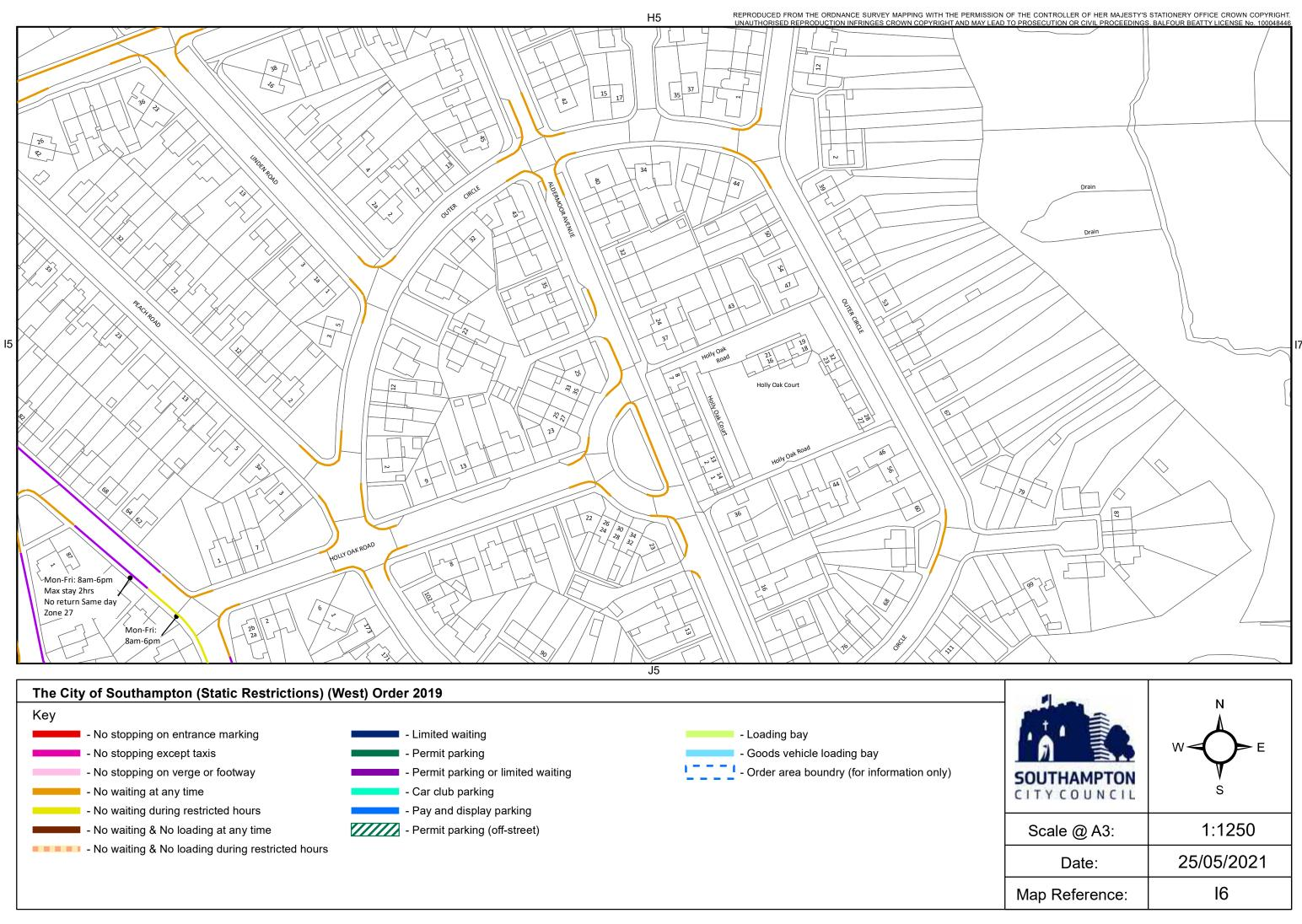




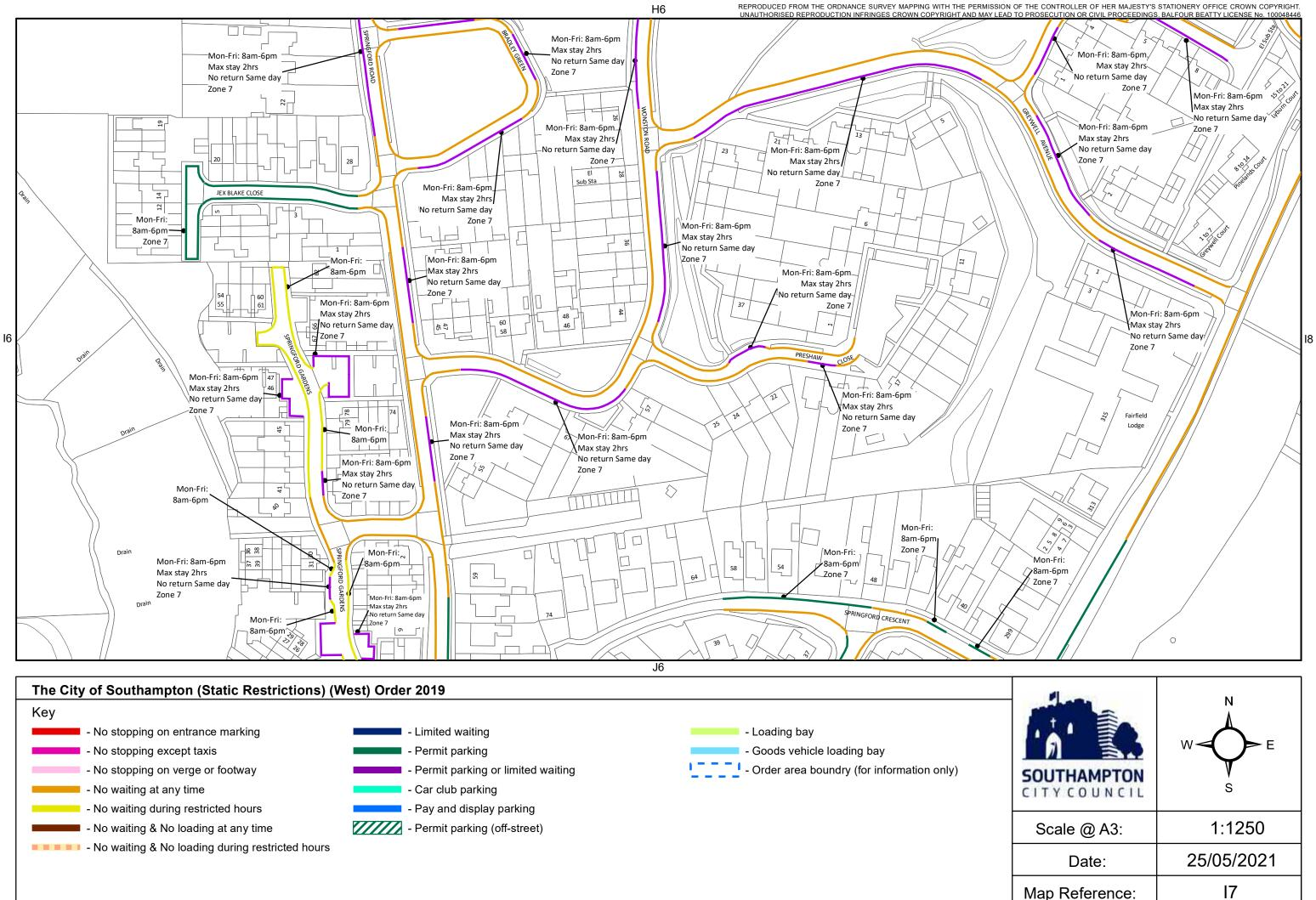


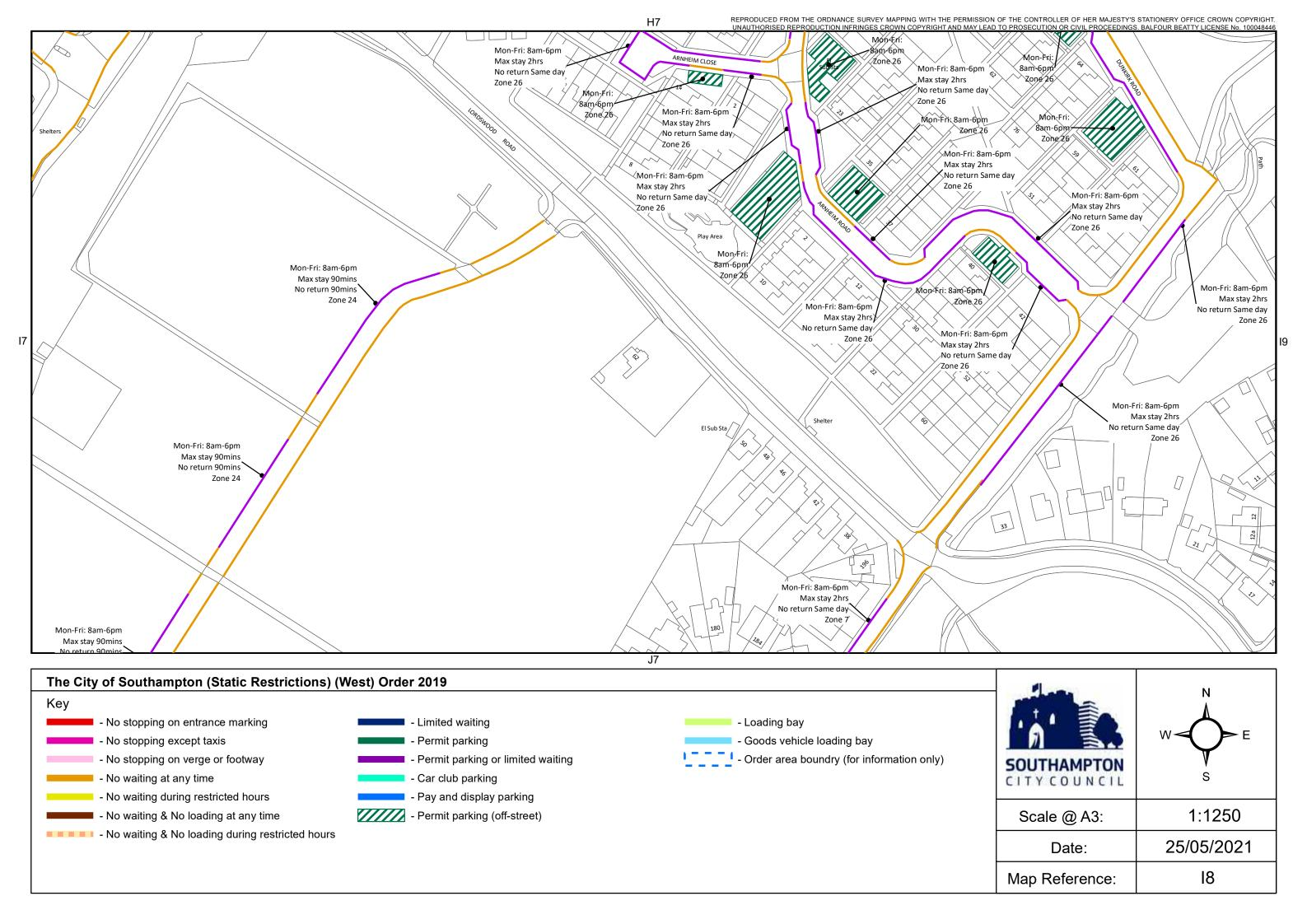


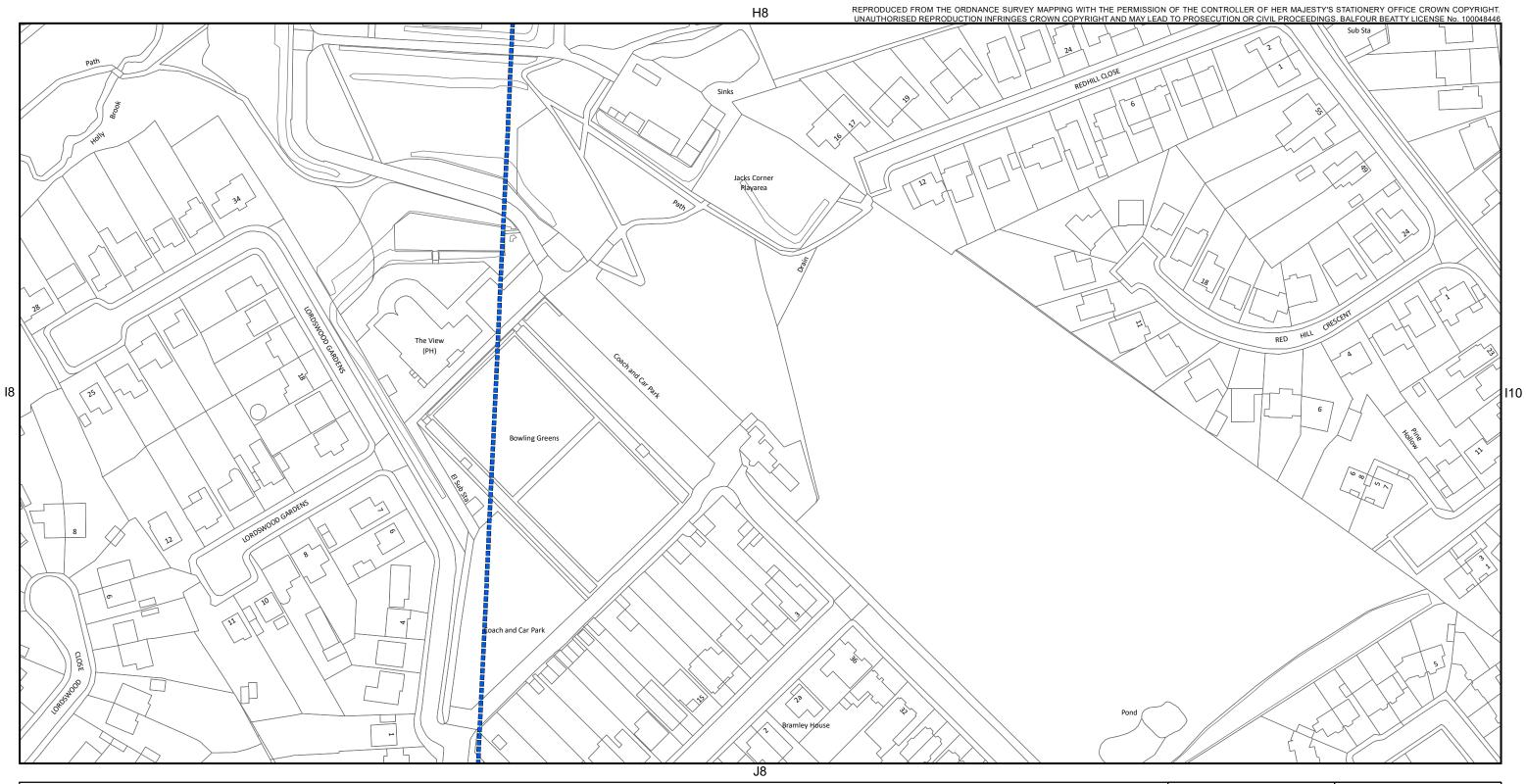




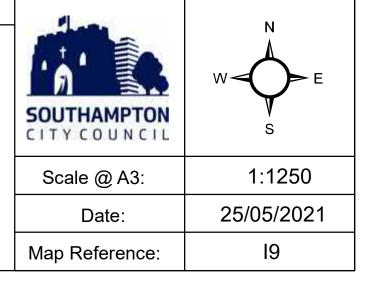


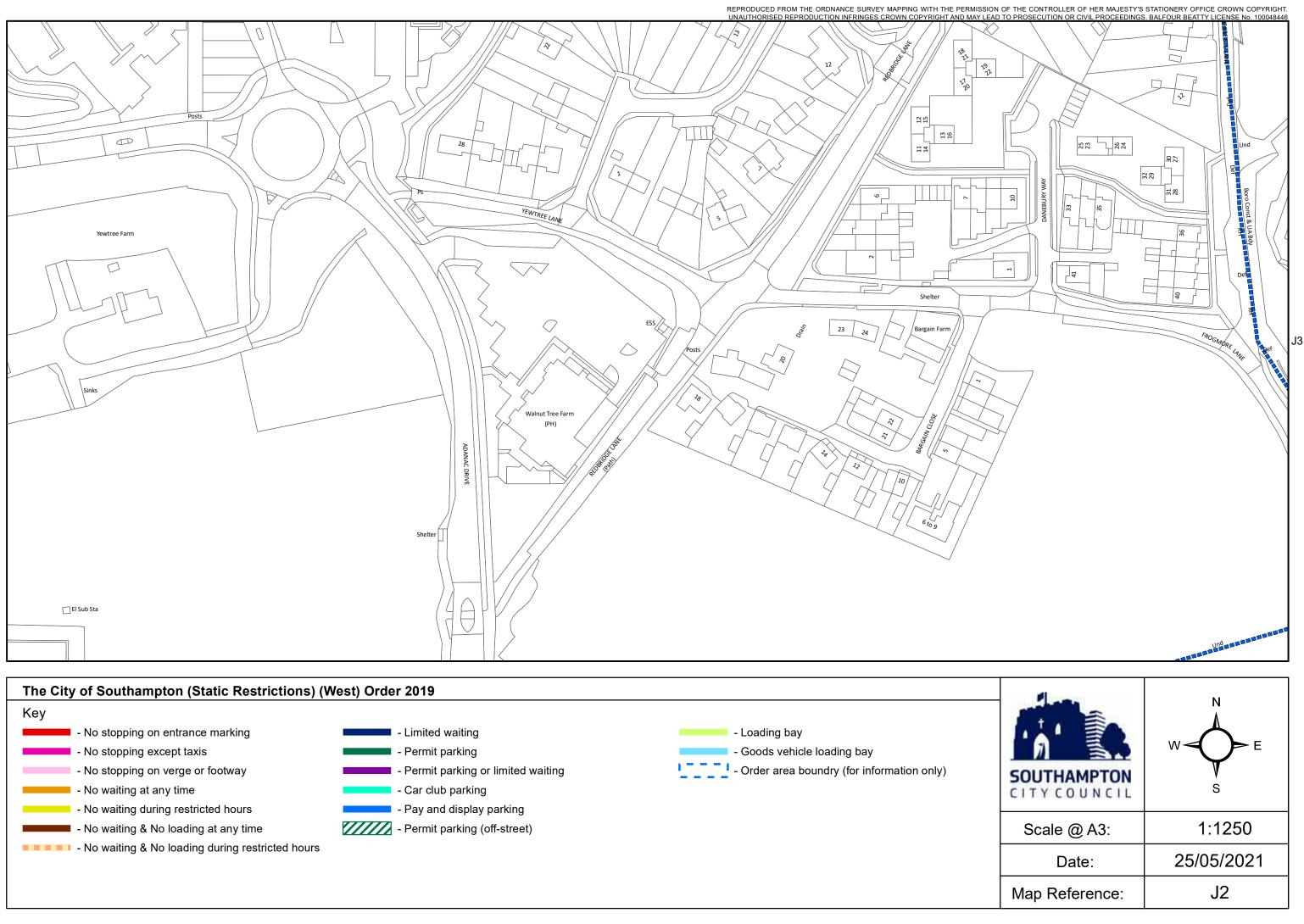


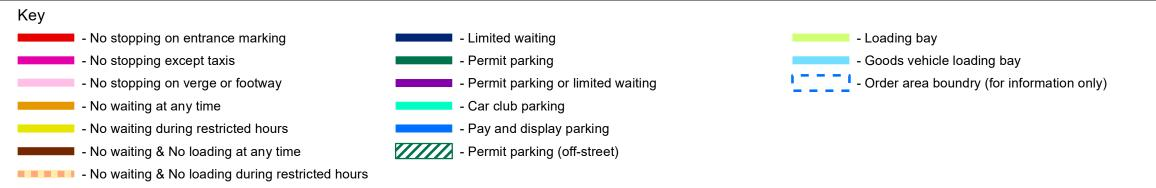


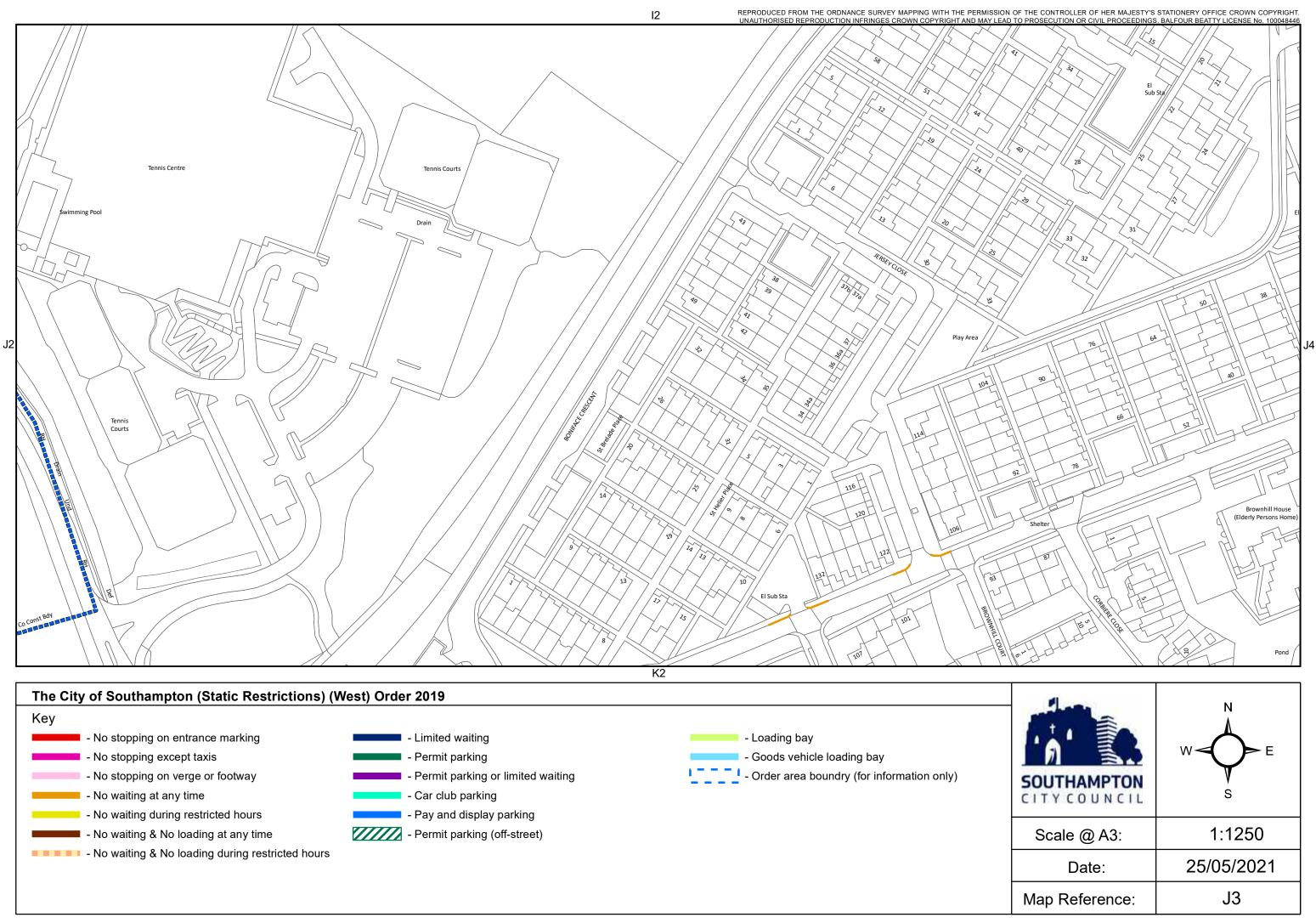




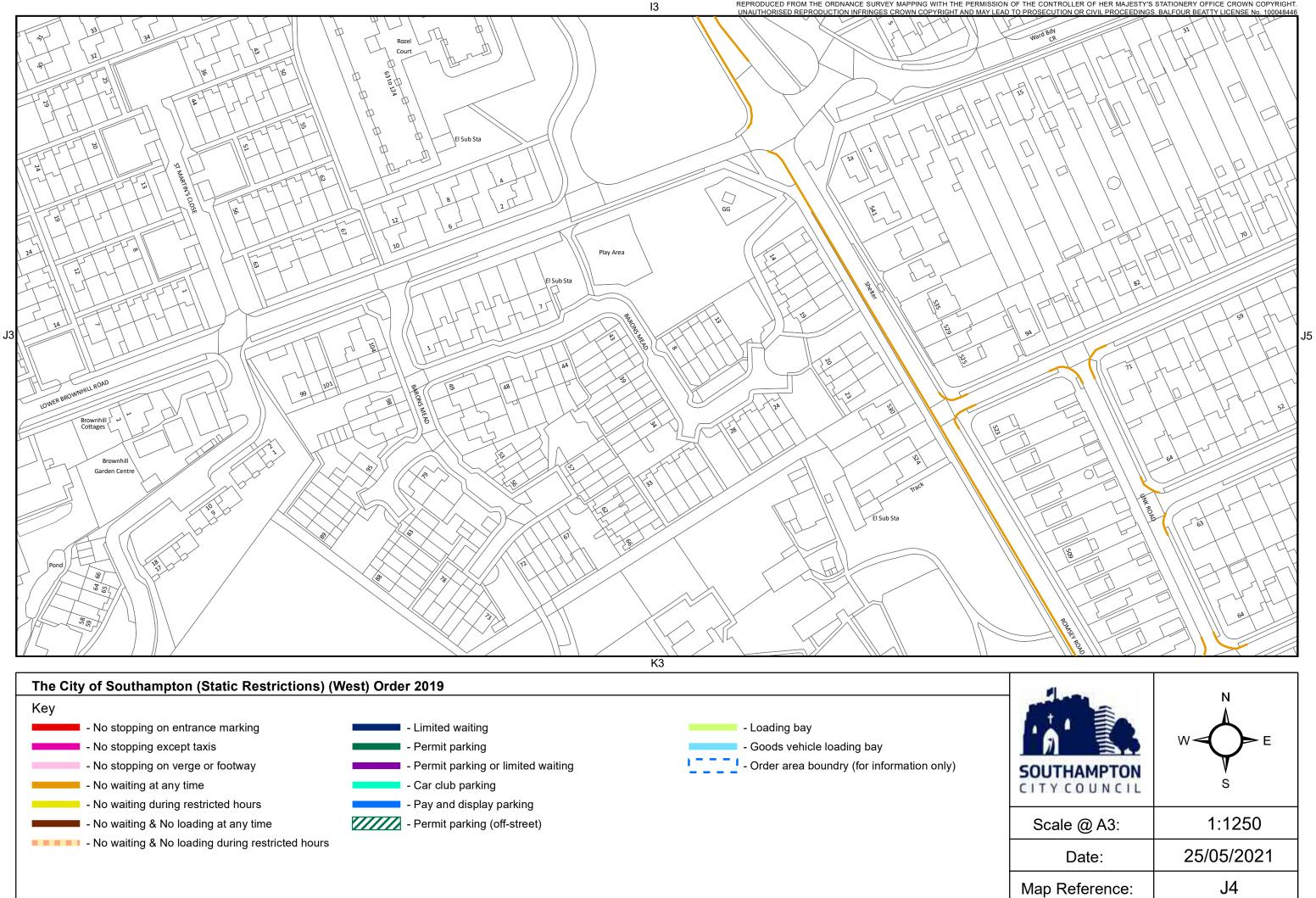


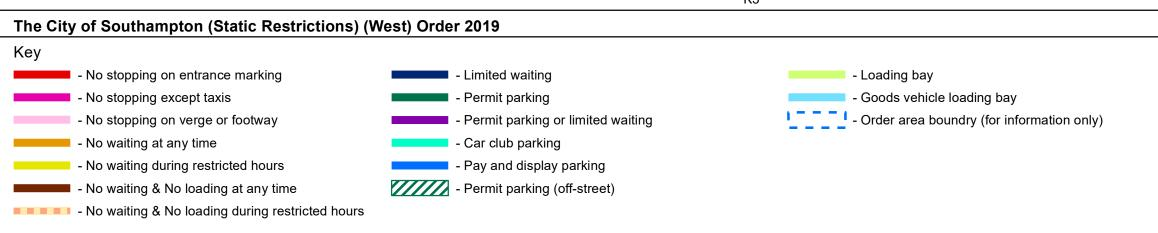




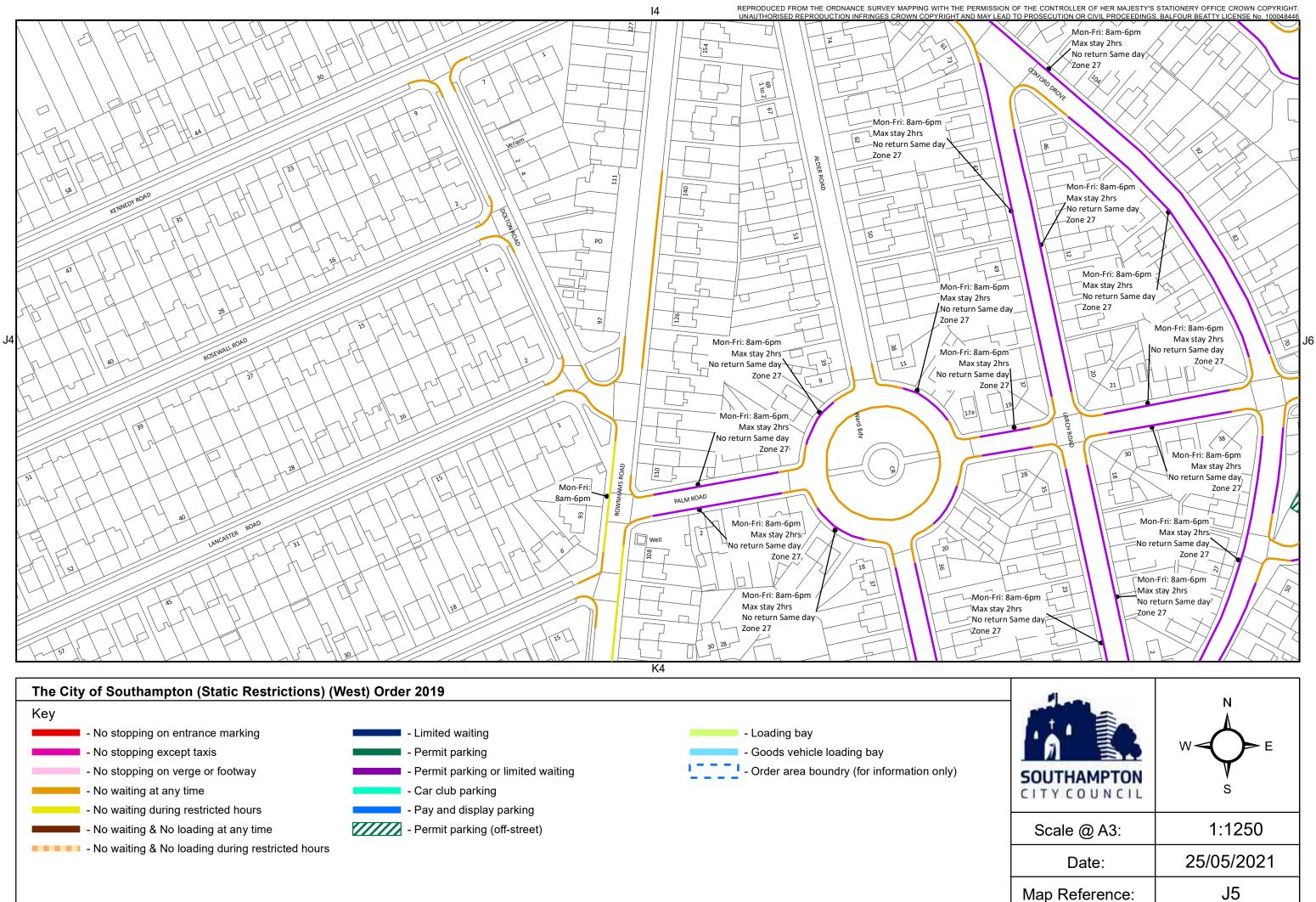


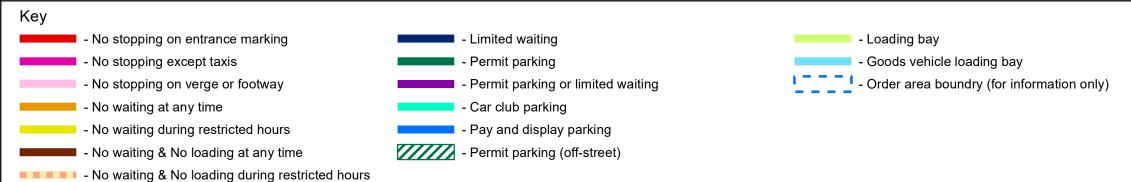


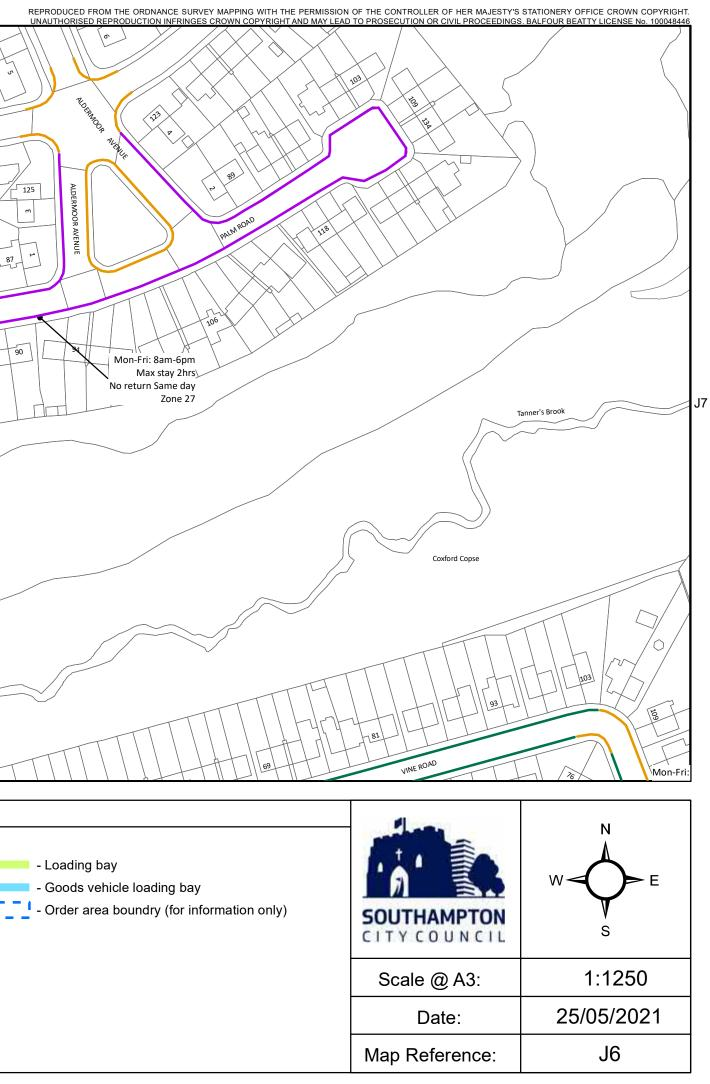


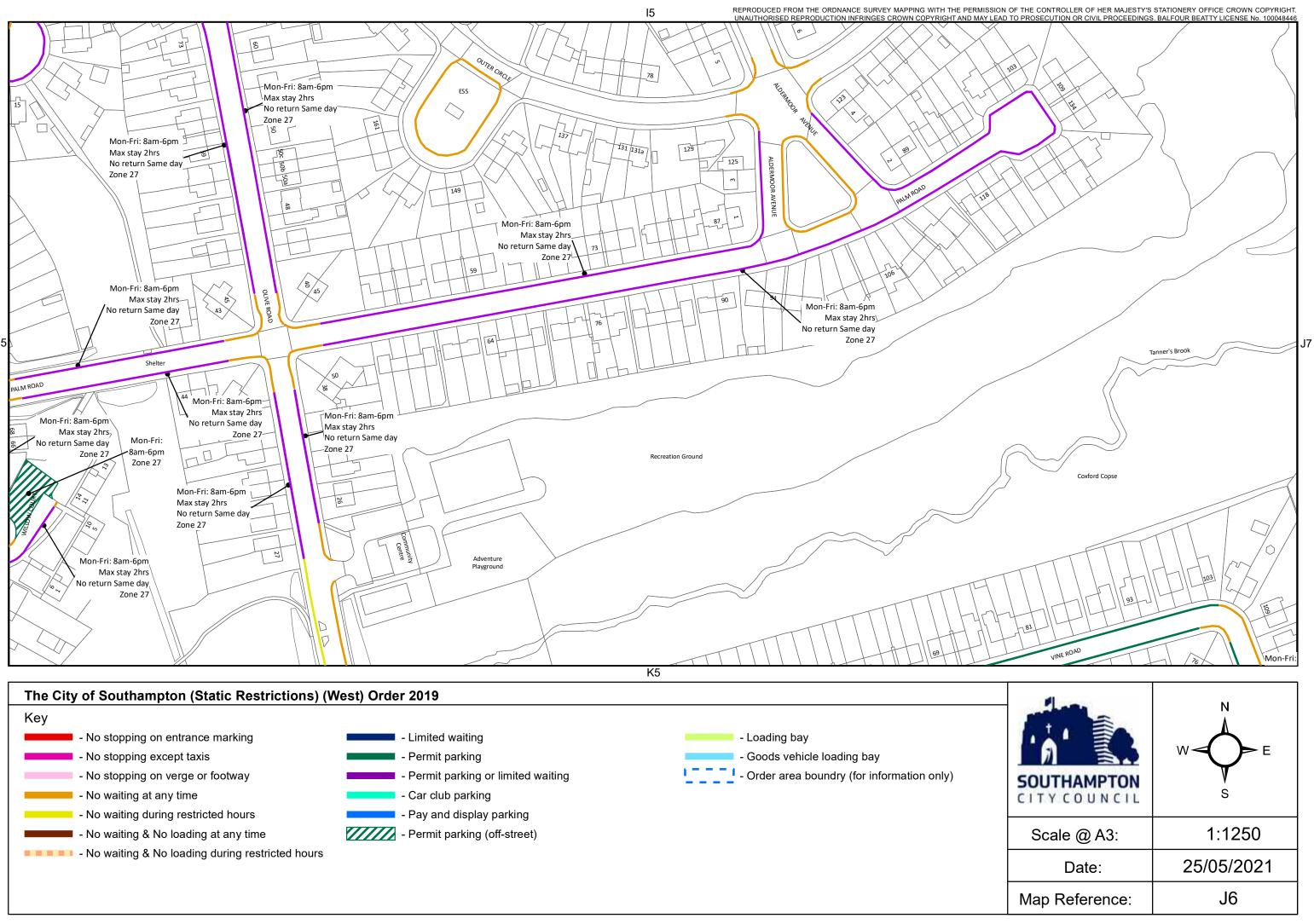


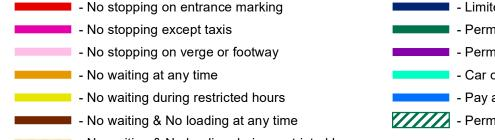
REPRODUCED FROM THE ORDNANCE SURVEY MAPPING WITH THE PERMISSION OF THE CONTROLLER OF HER MAJESTY'S STATIONERY OFFICE CROWN COPYRIGHT.

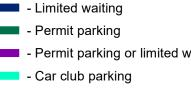


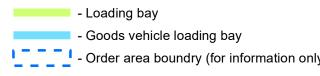


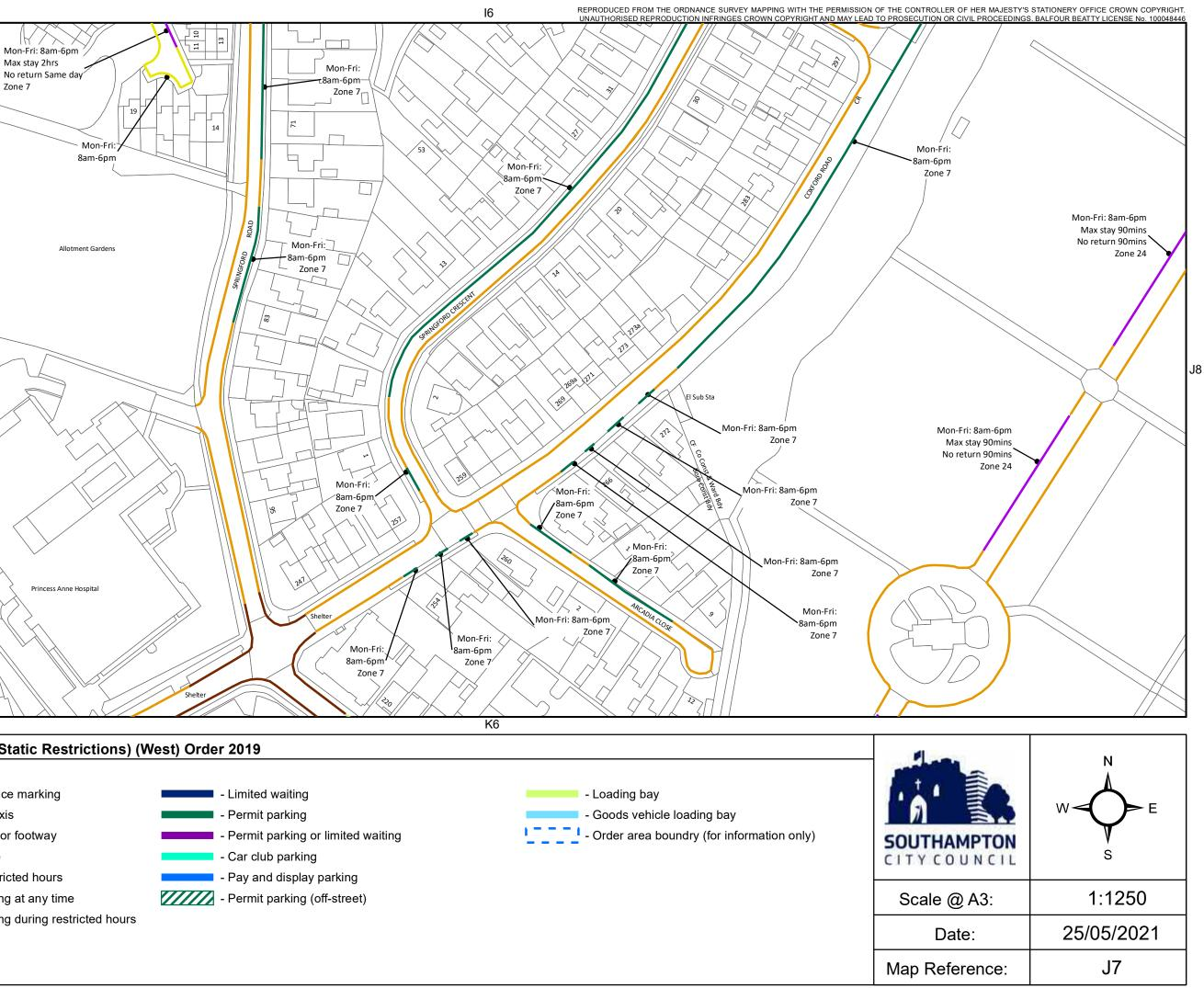






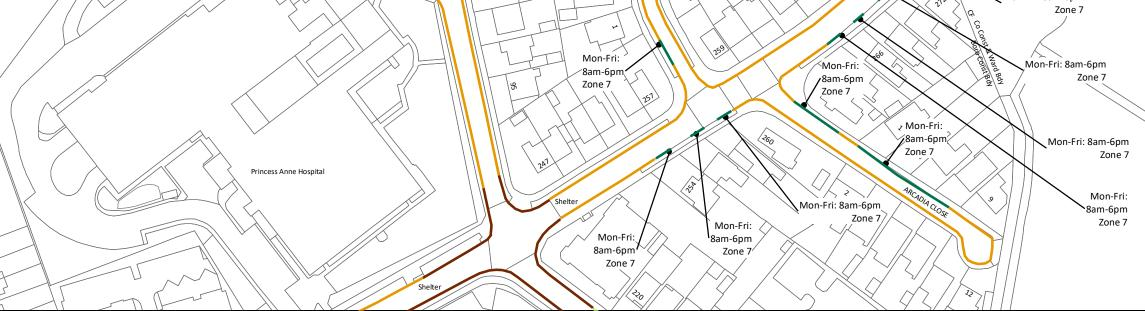


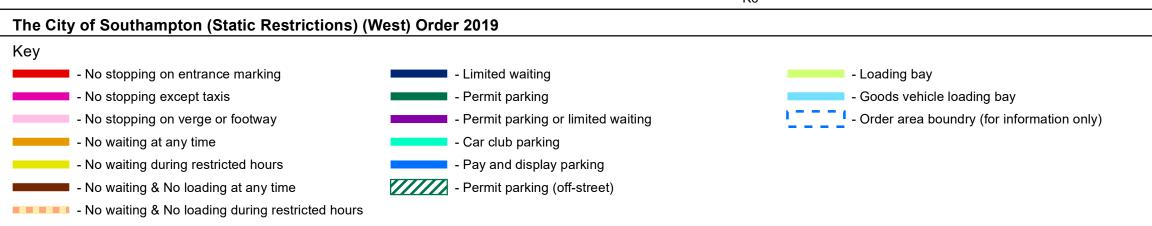


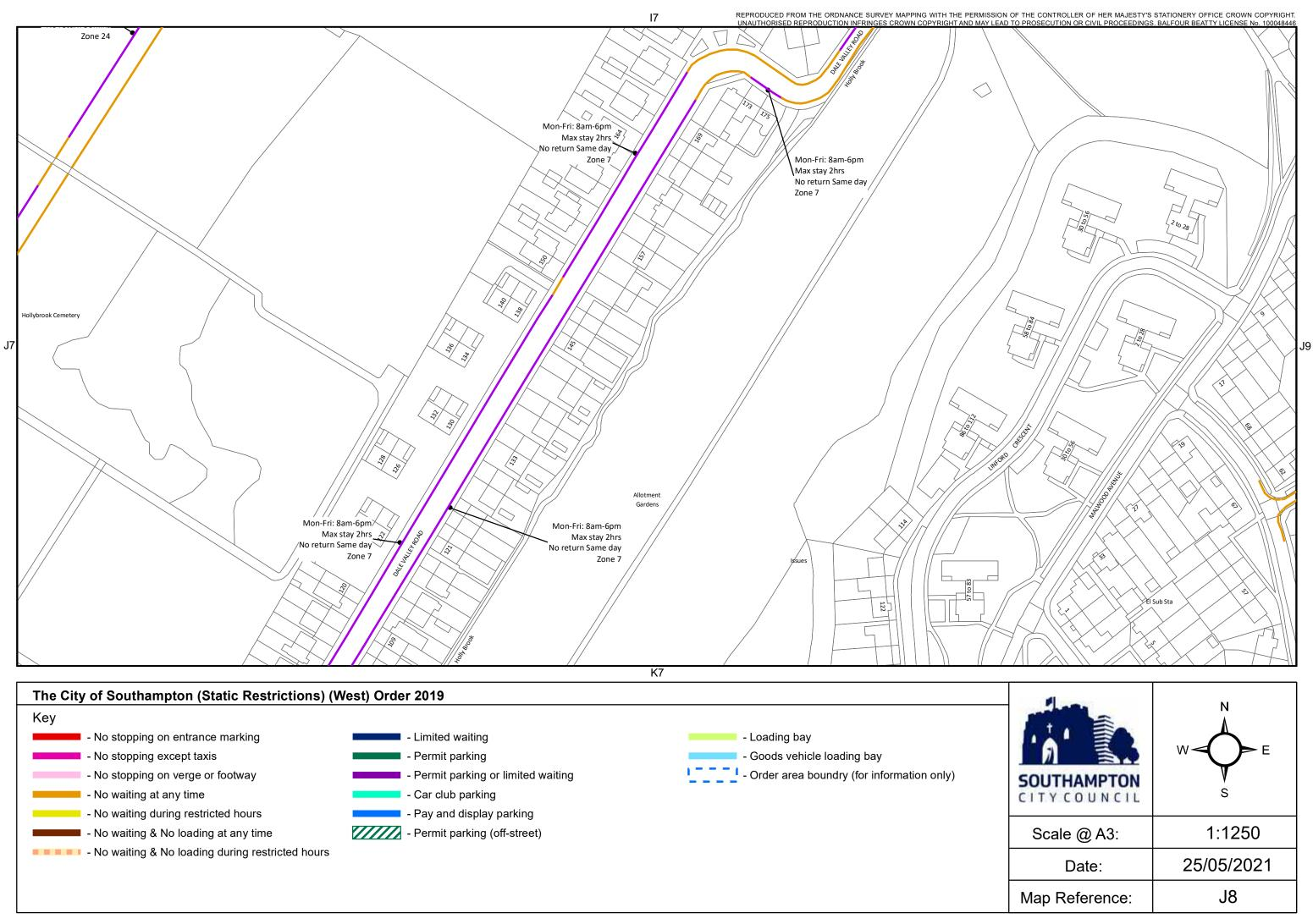


Zone 7

.16

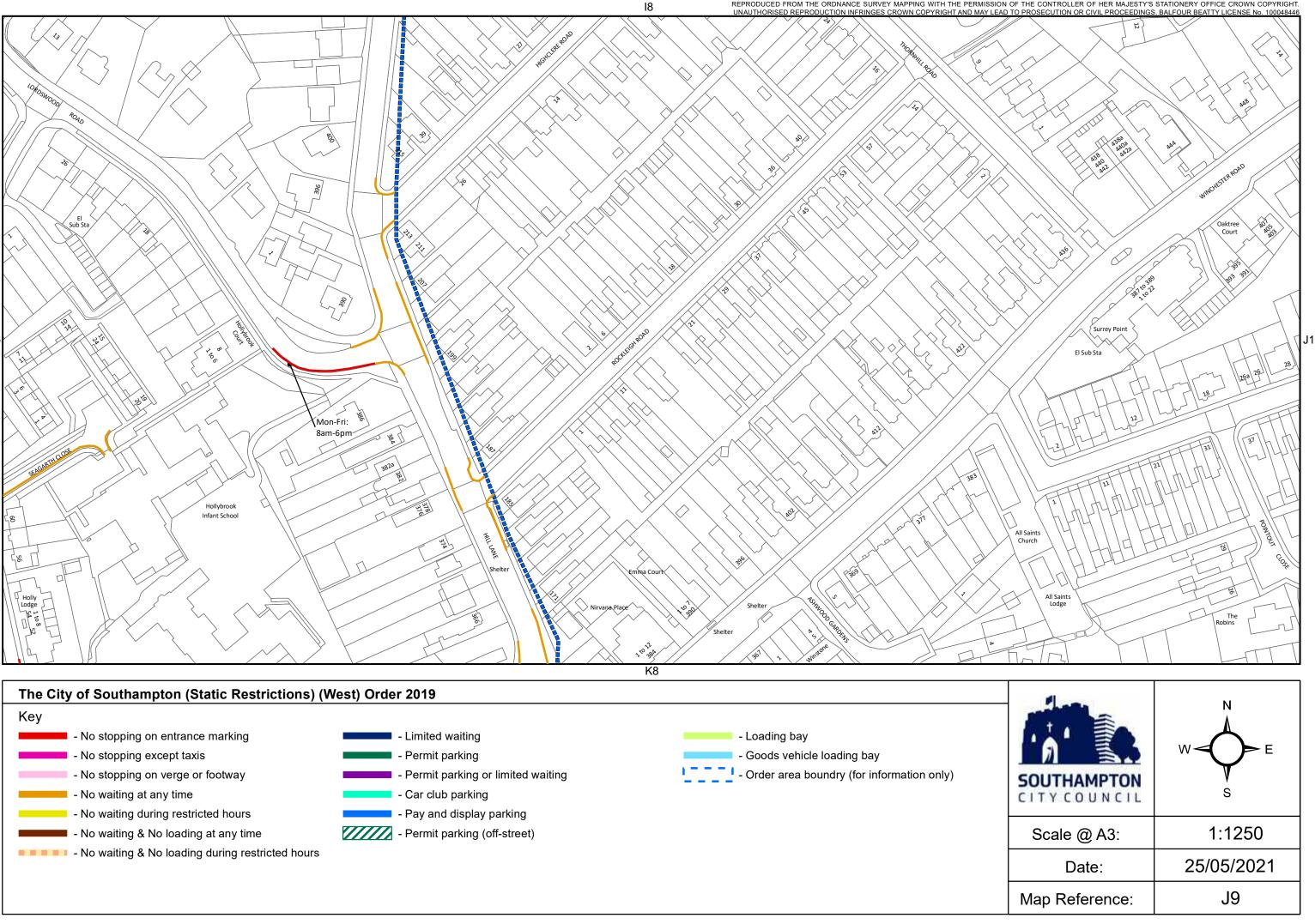


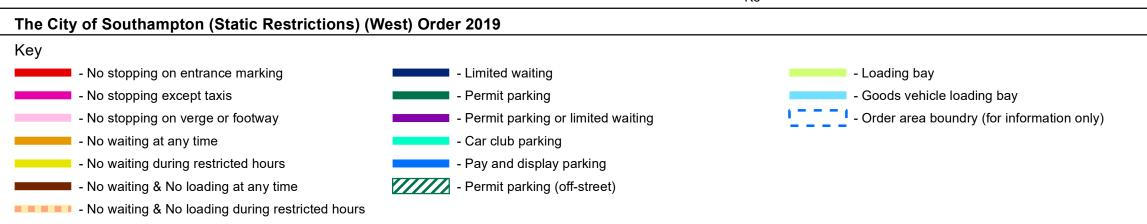


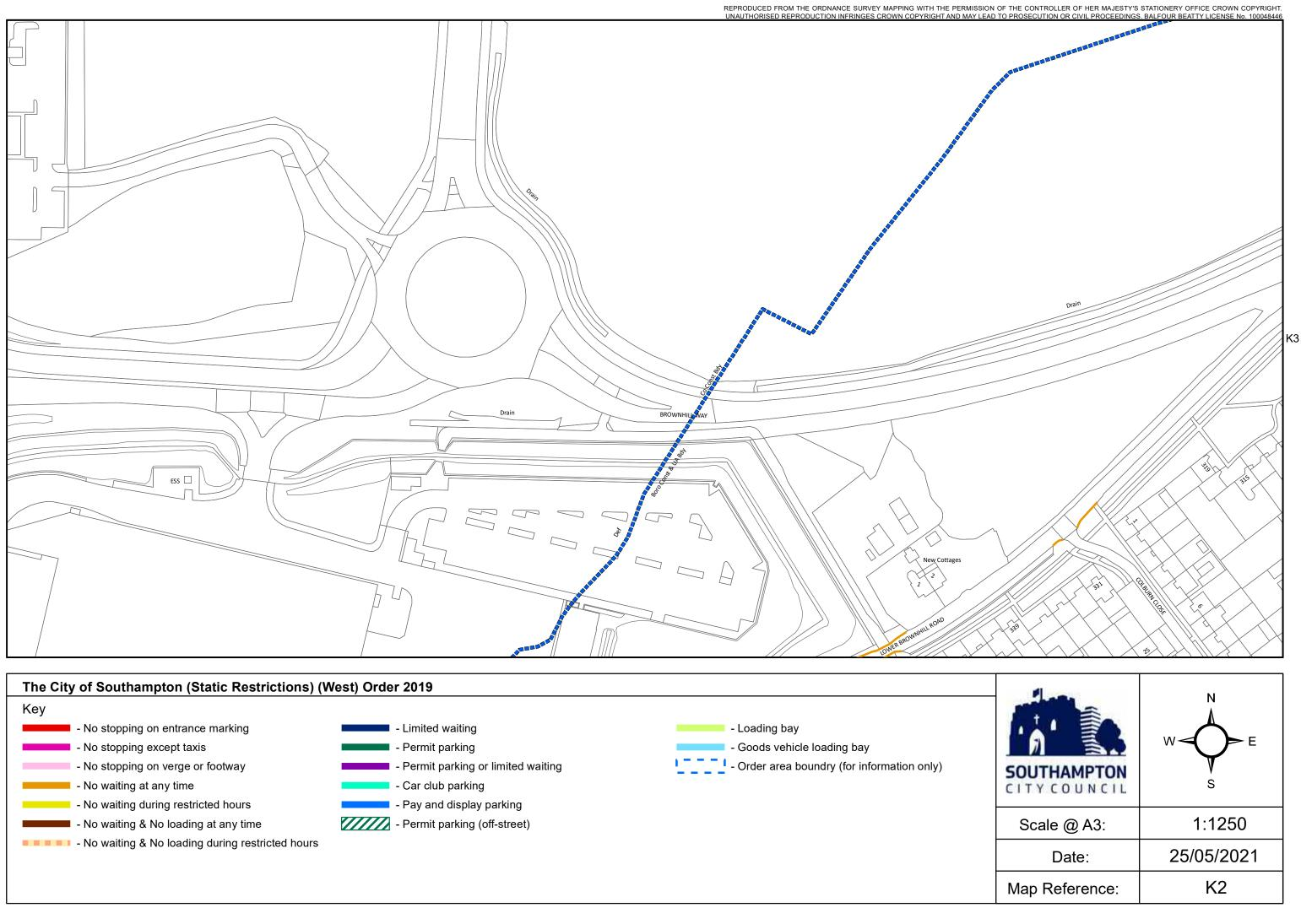




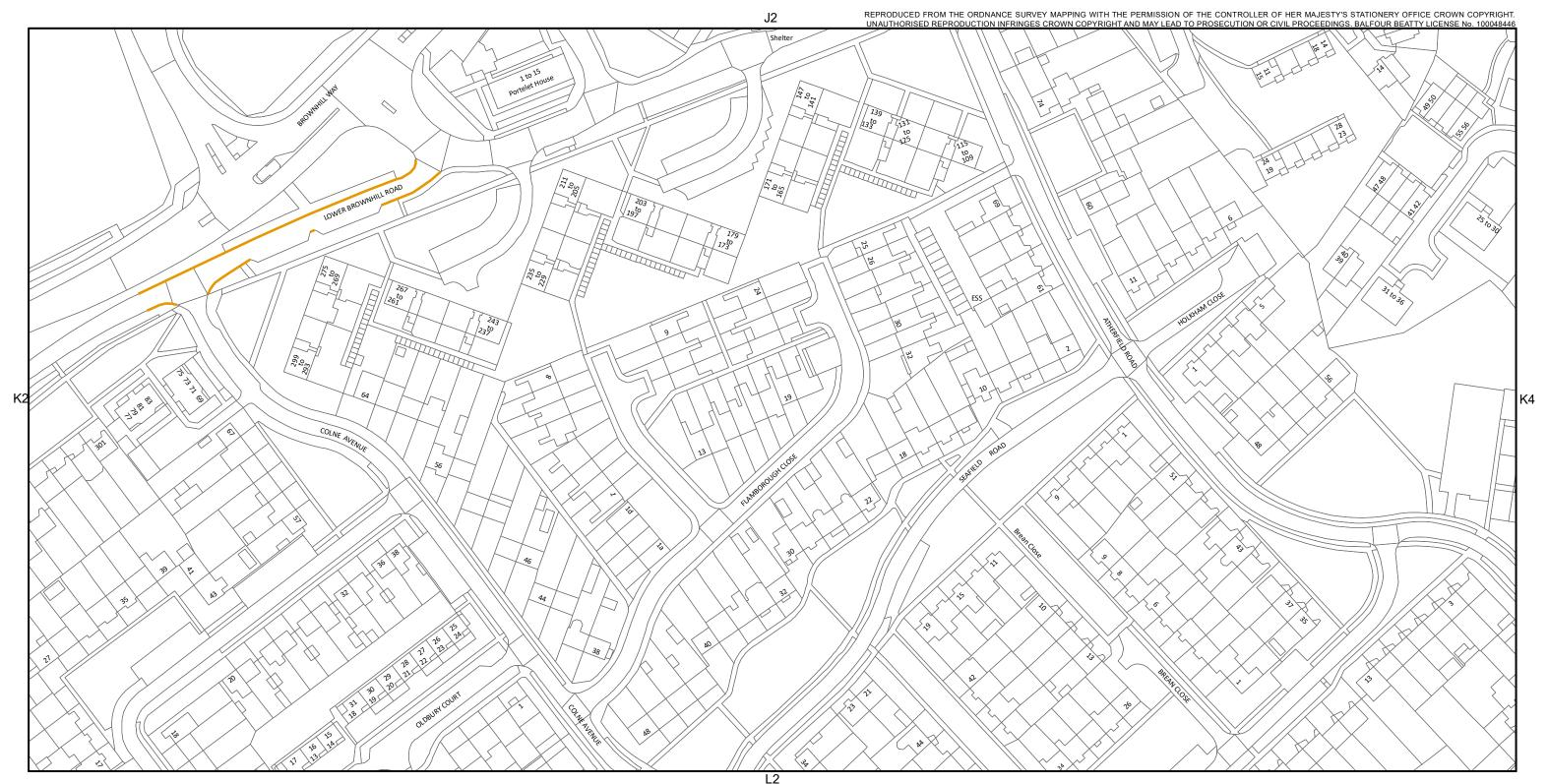


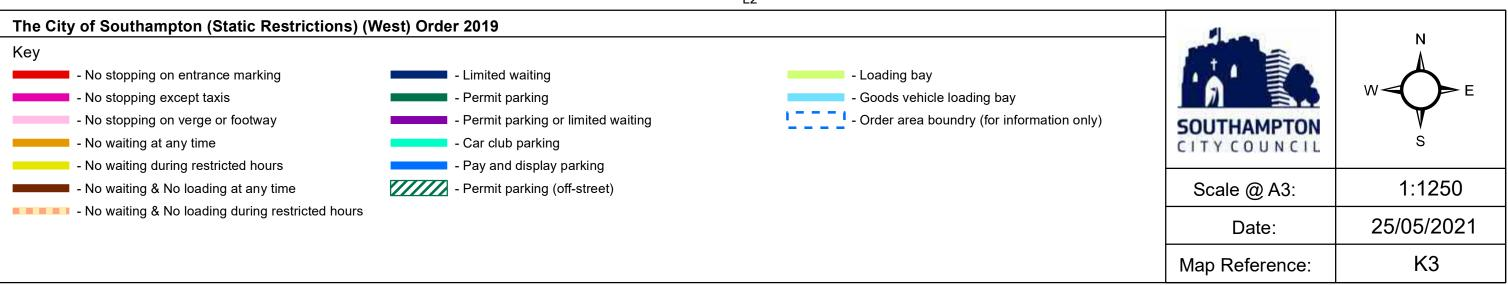


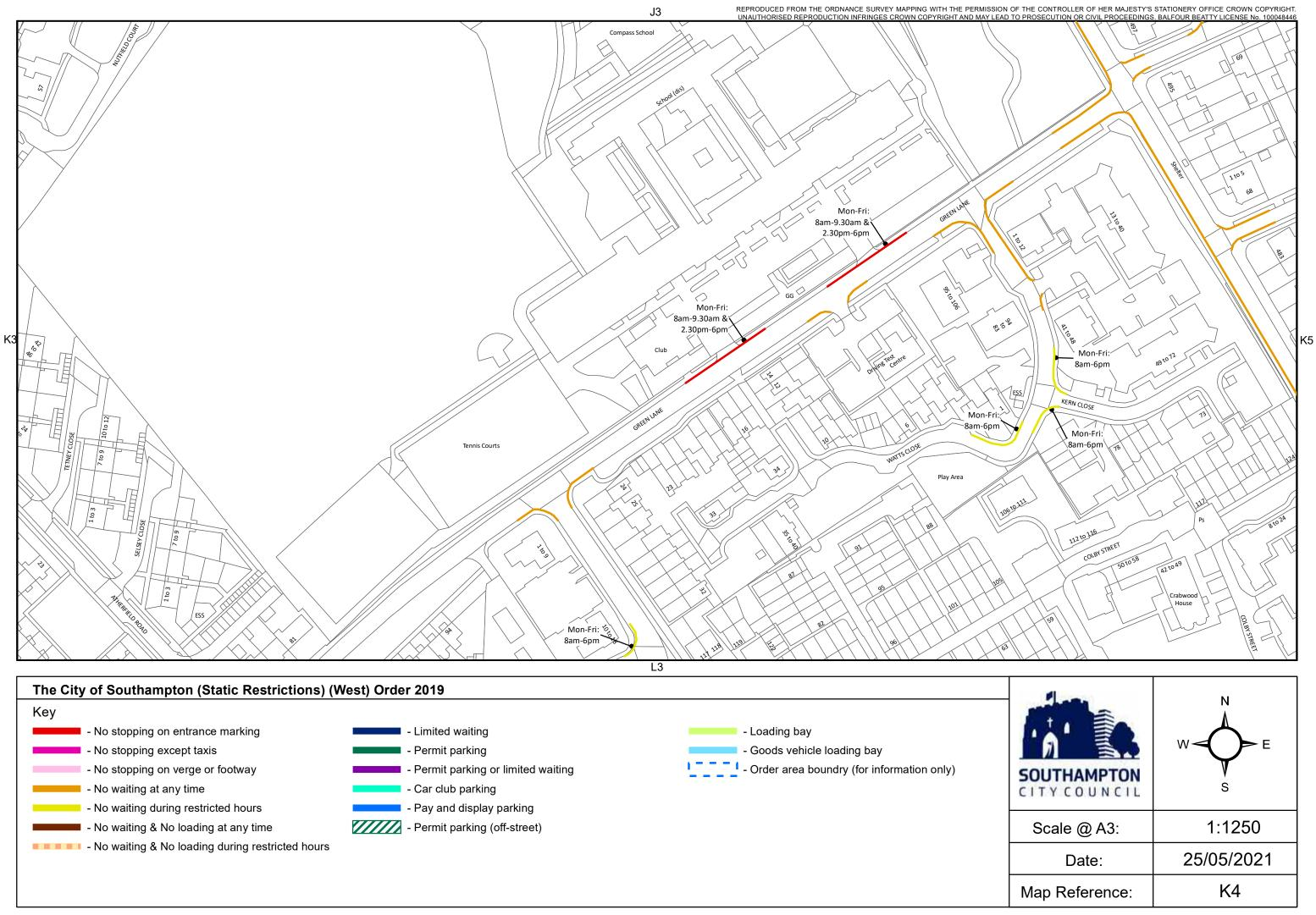


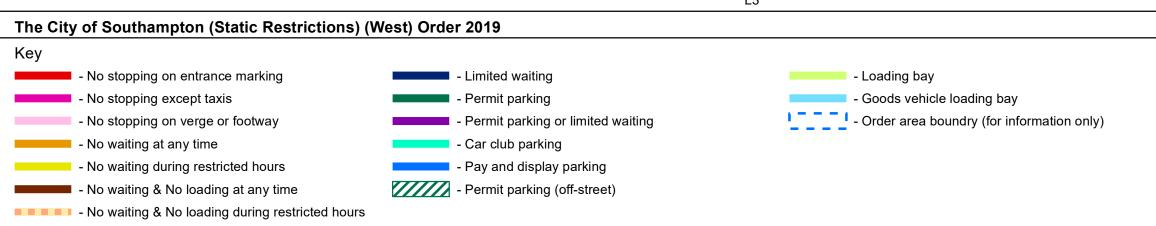


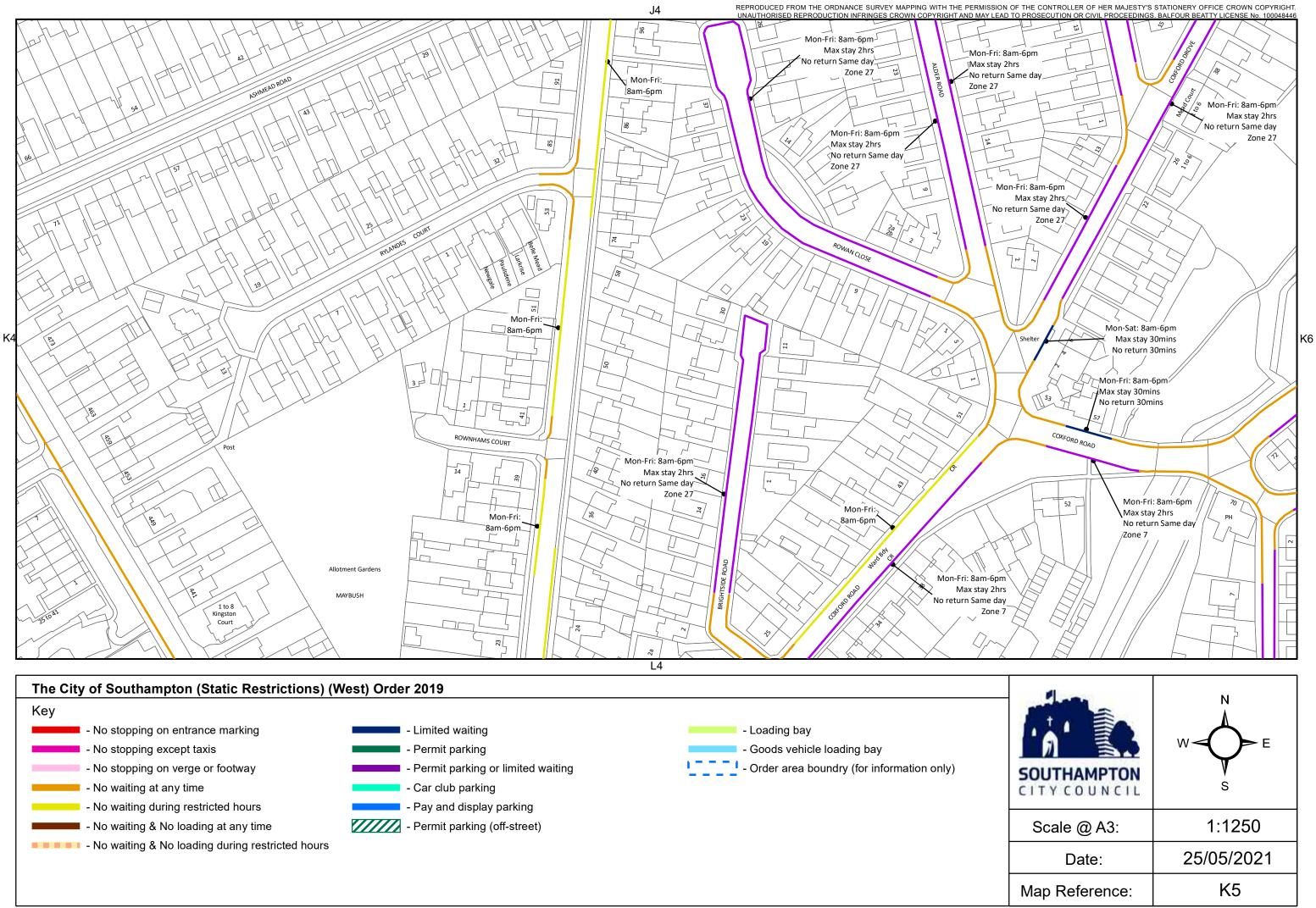


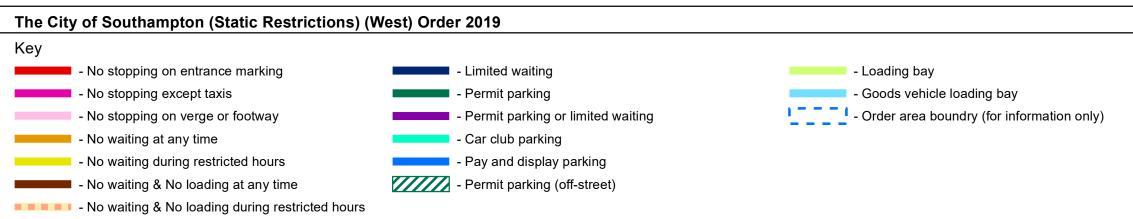


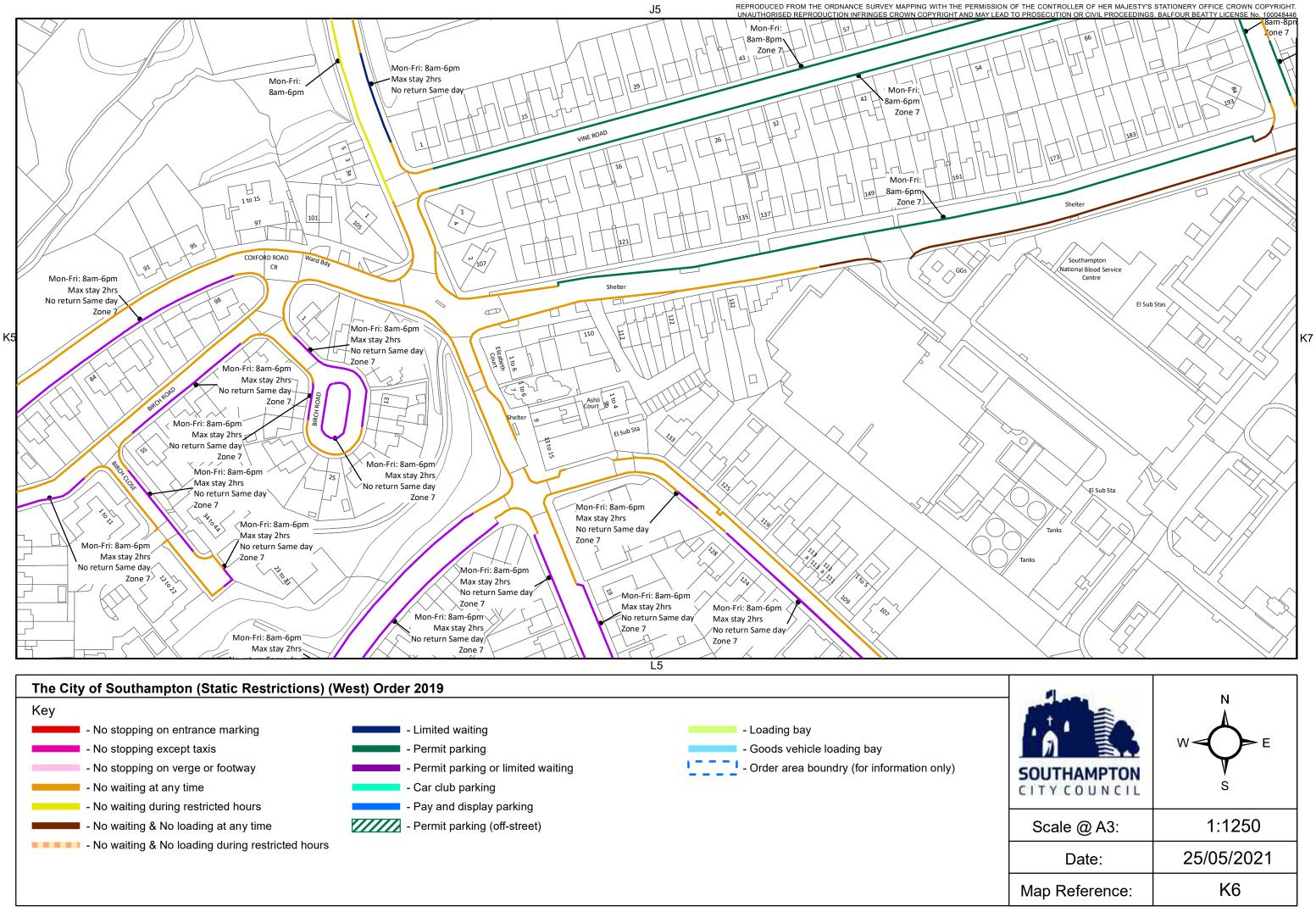




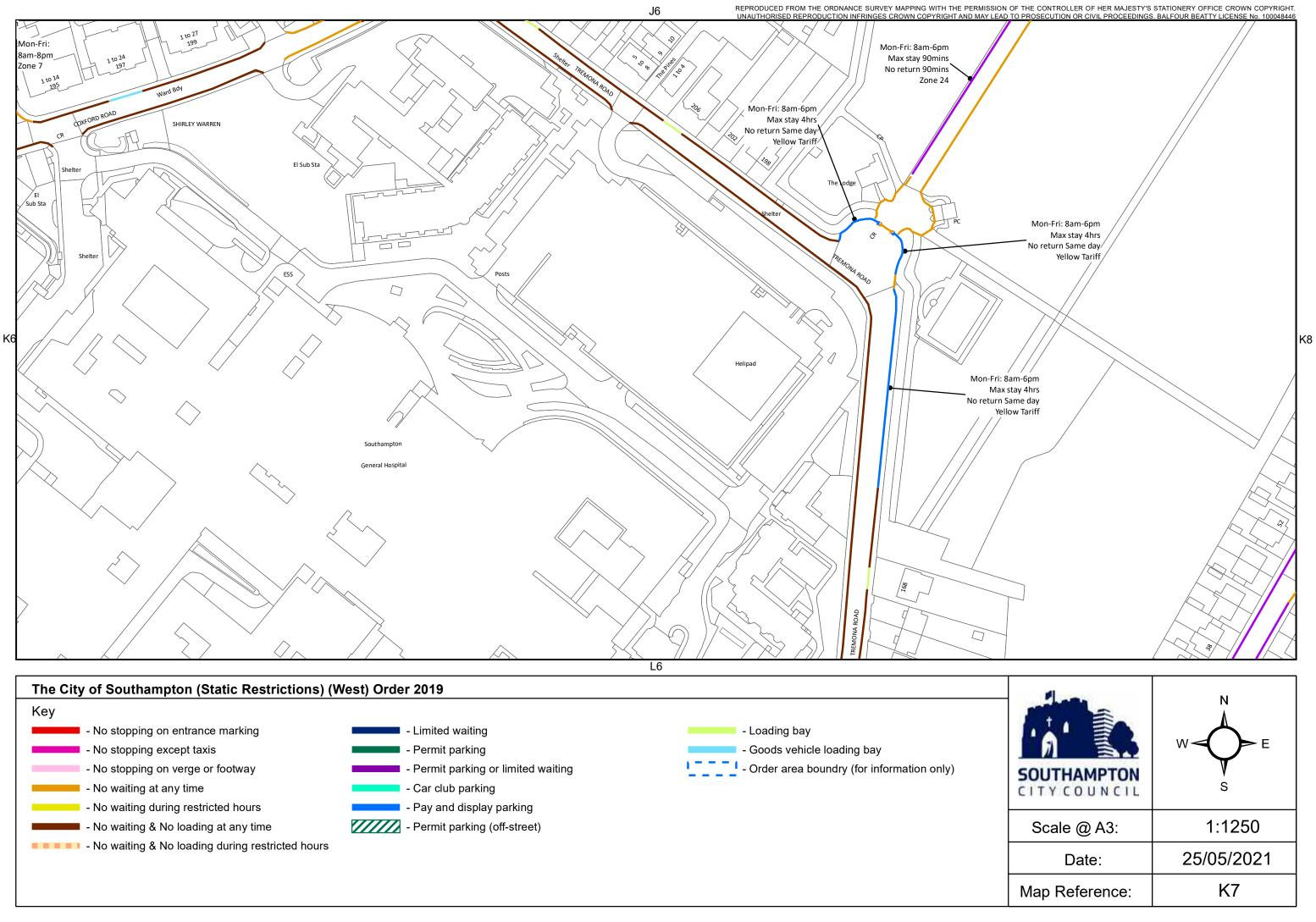


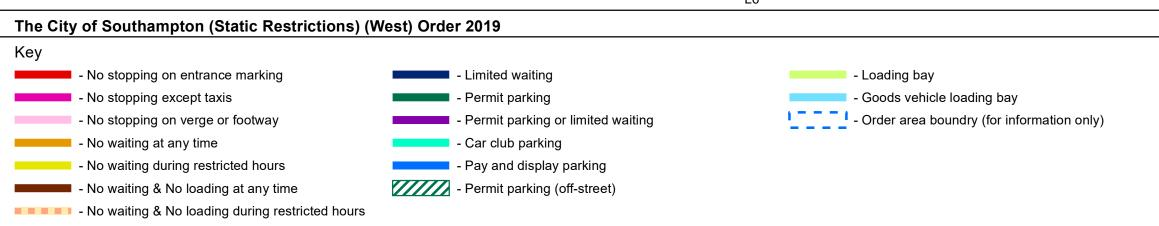


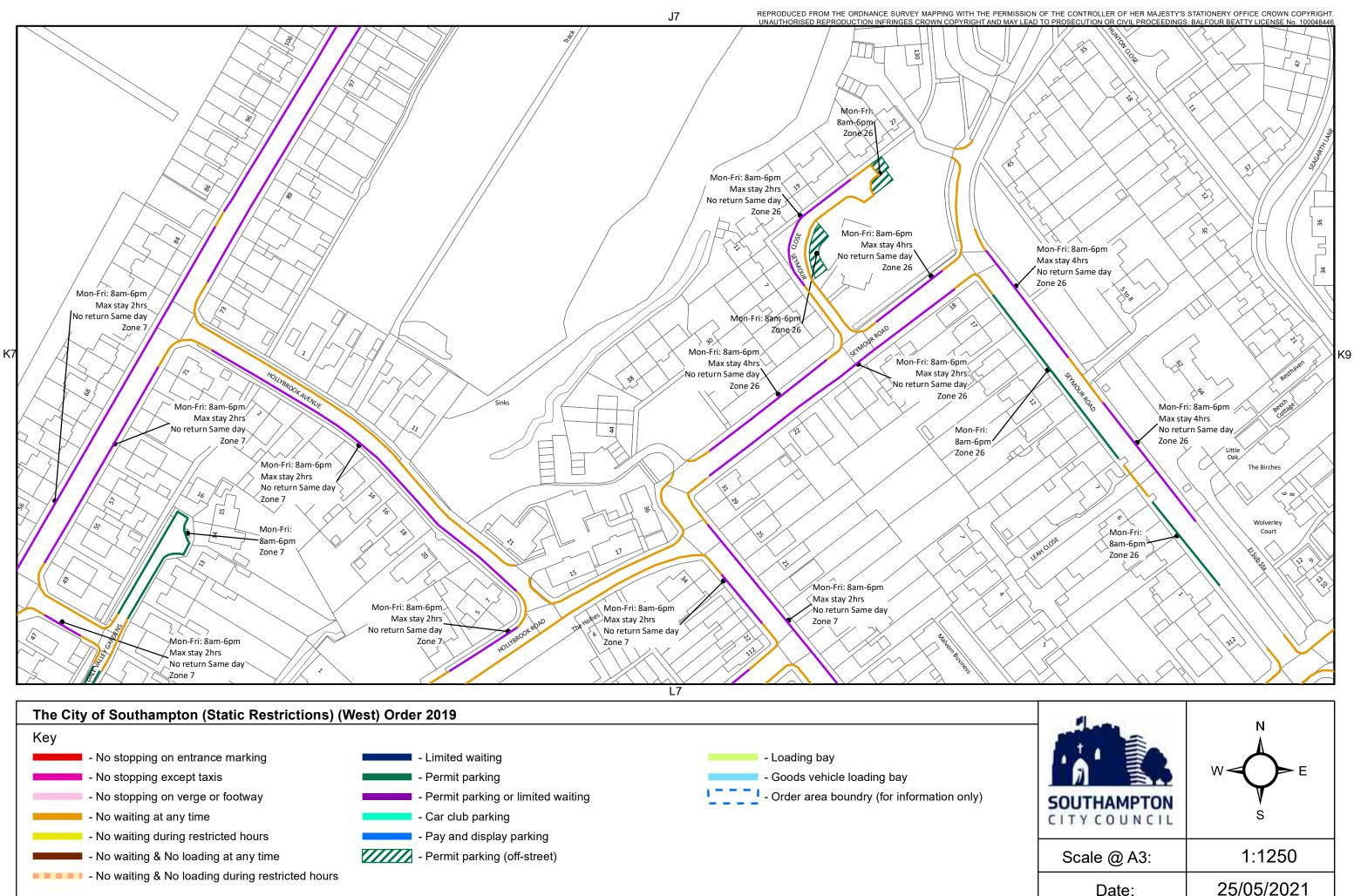


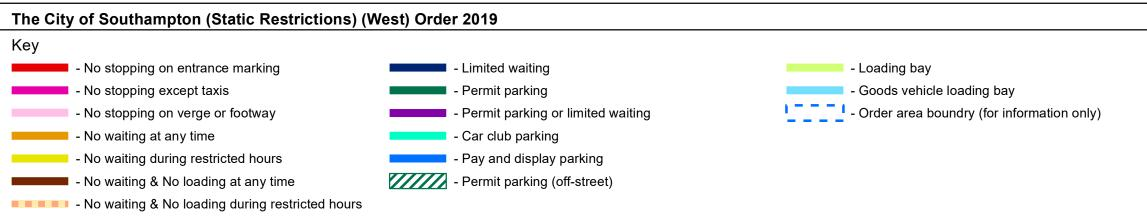






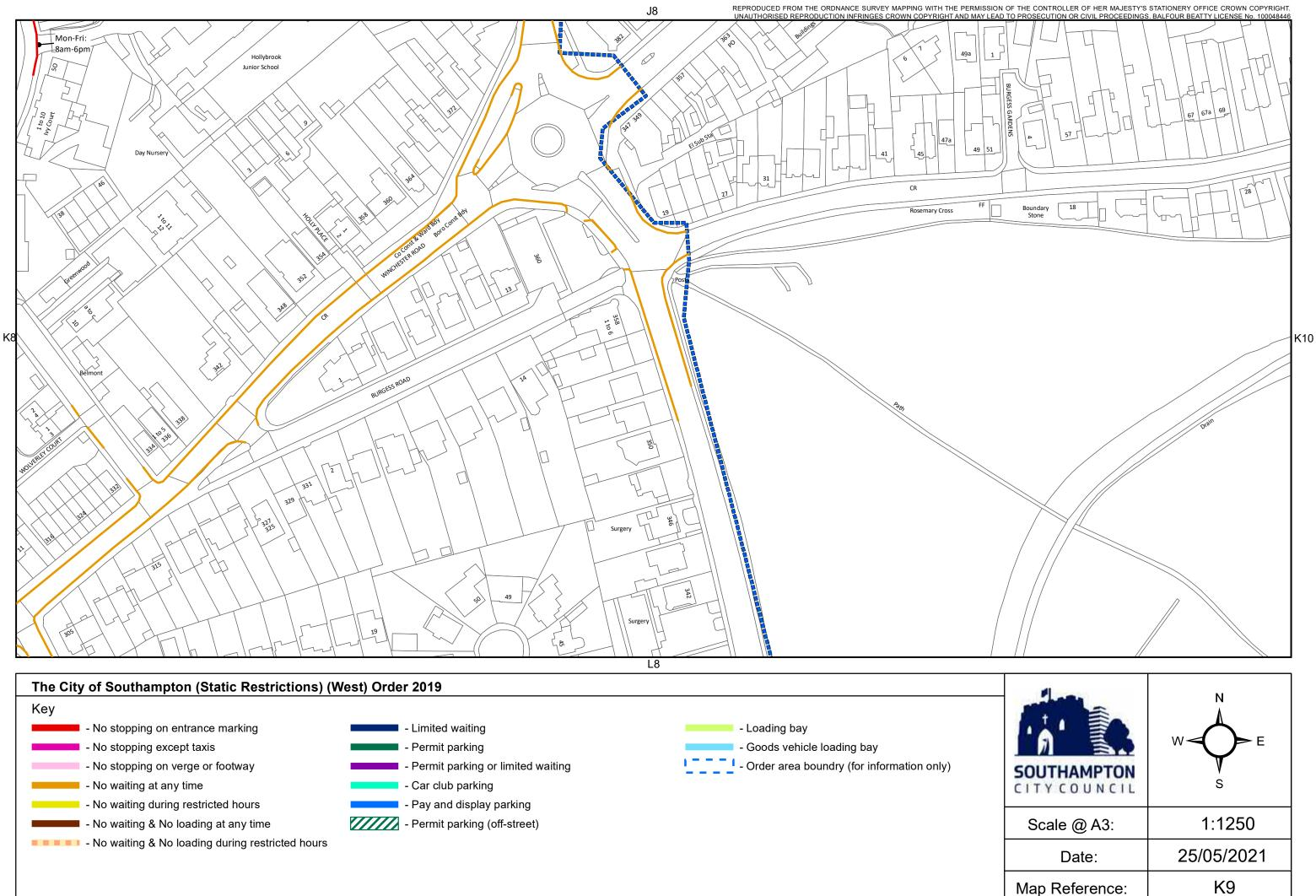




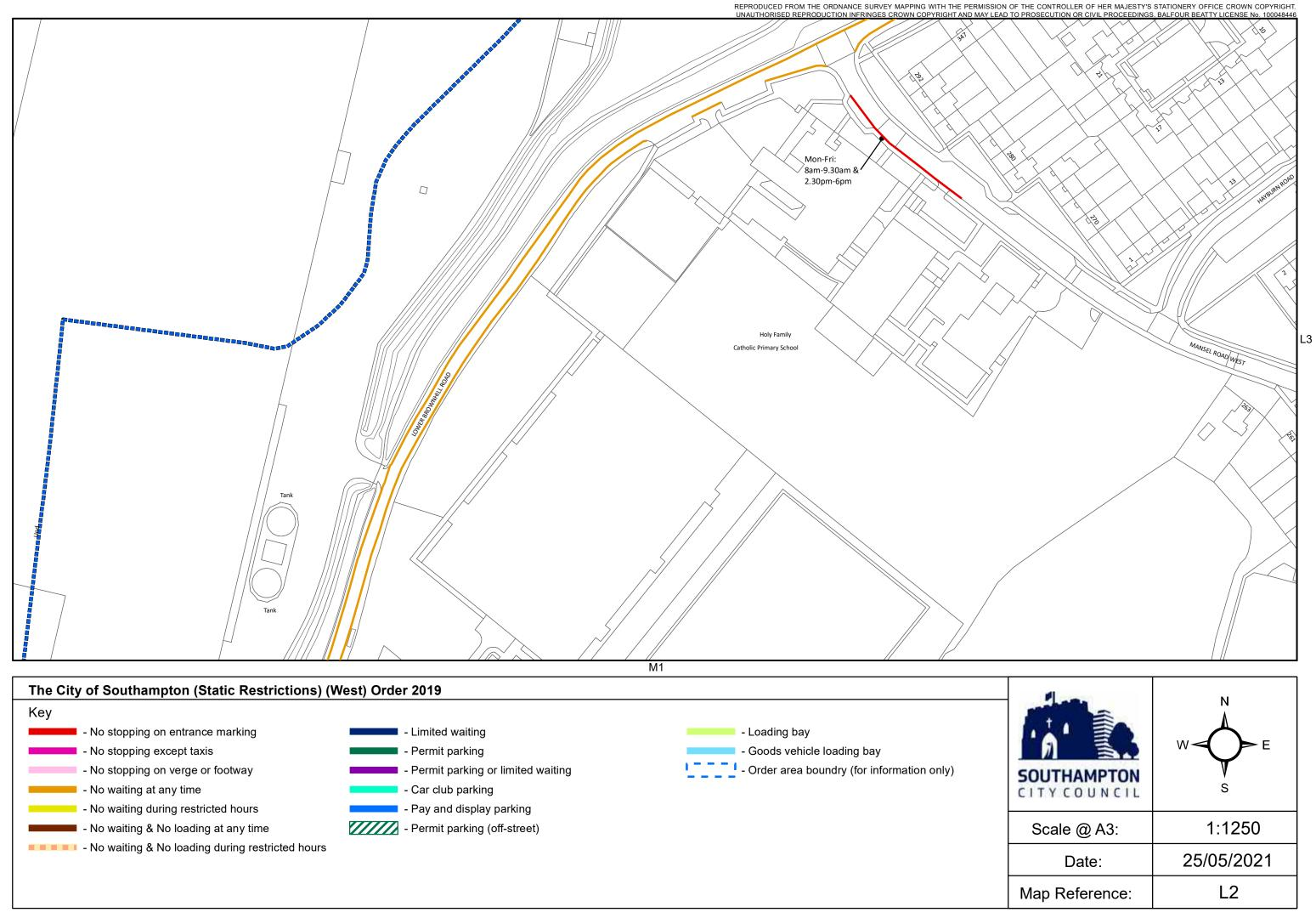


Map Reference:

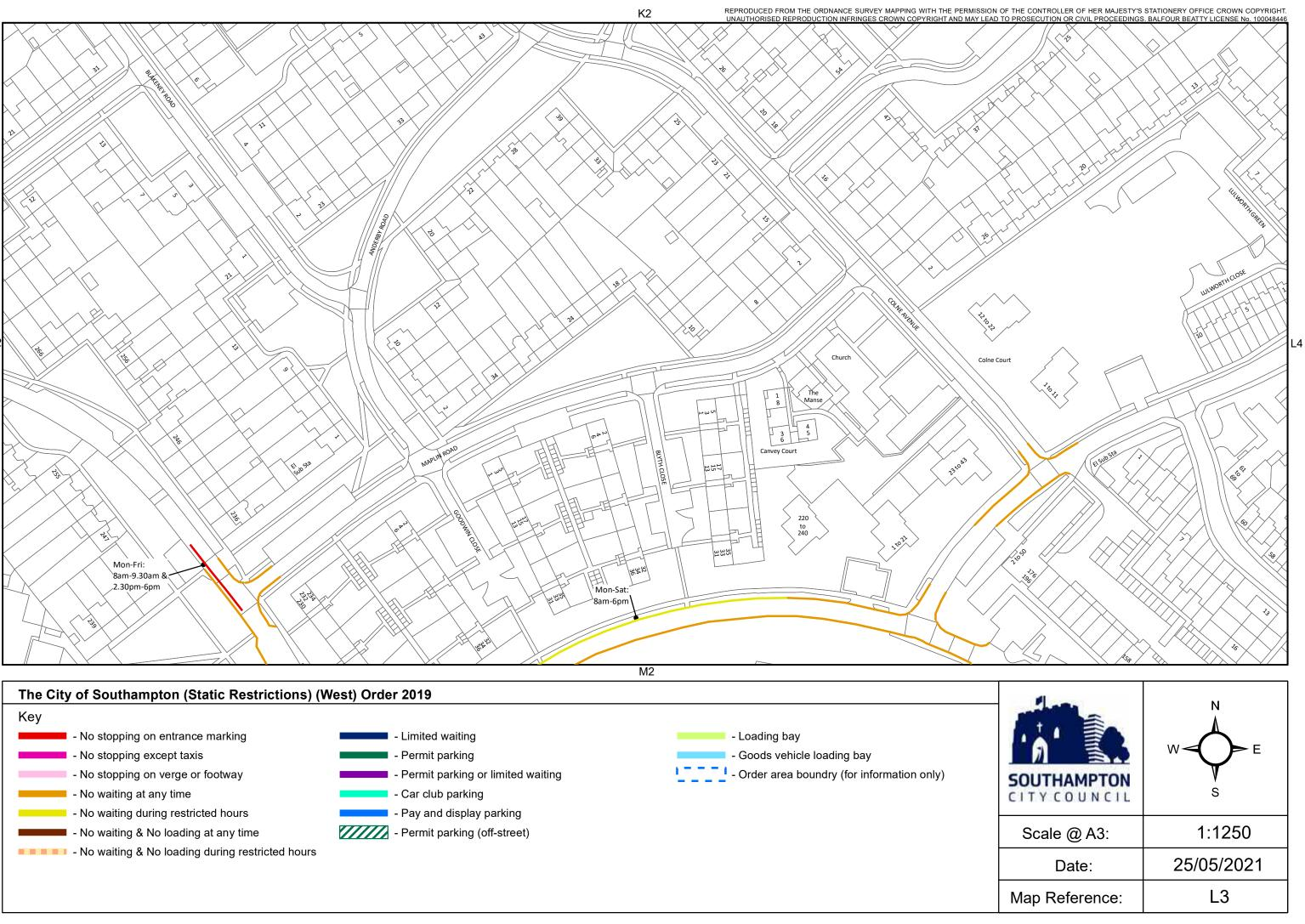
25/05/2021 K8

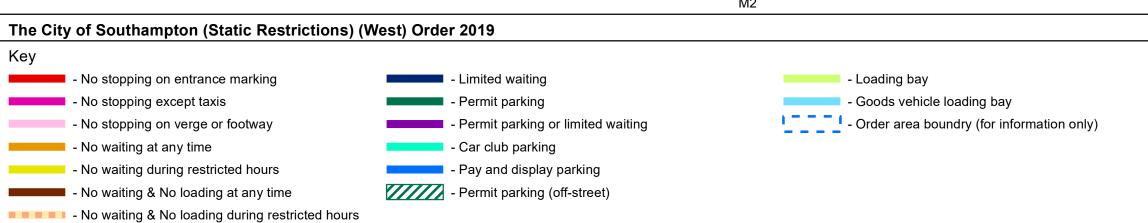


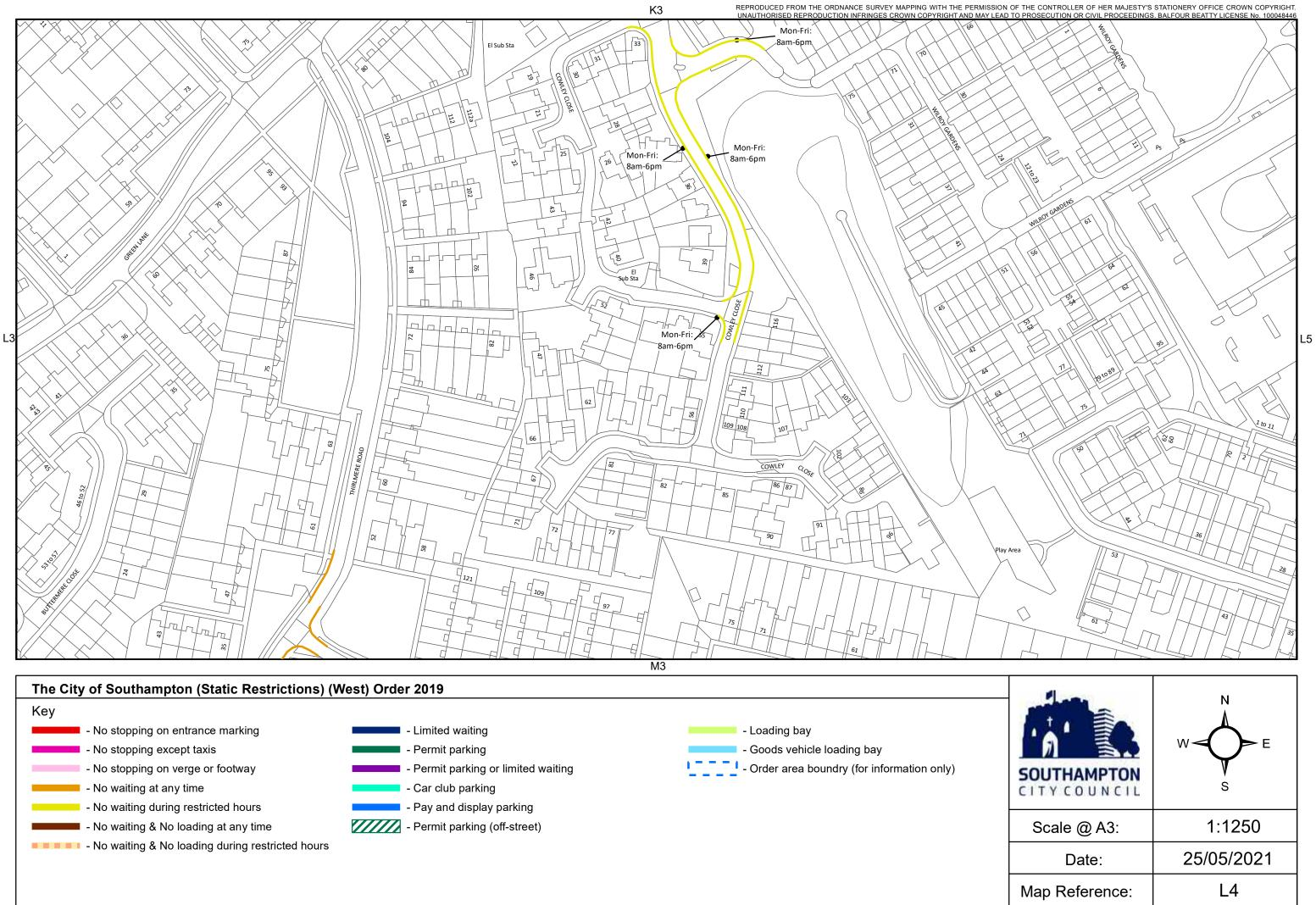


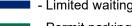


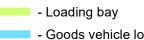




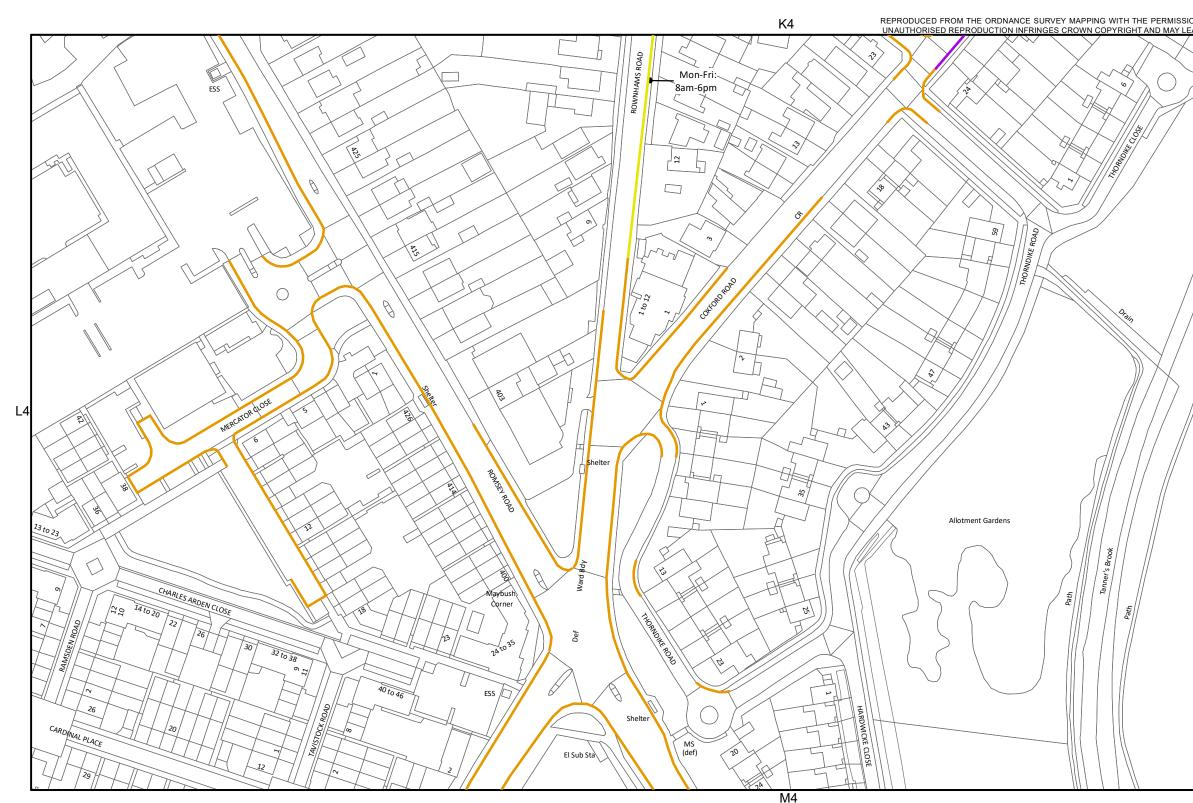




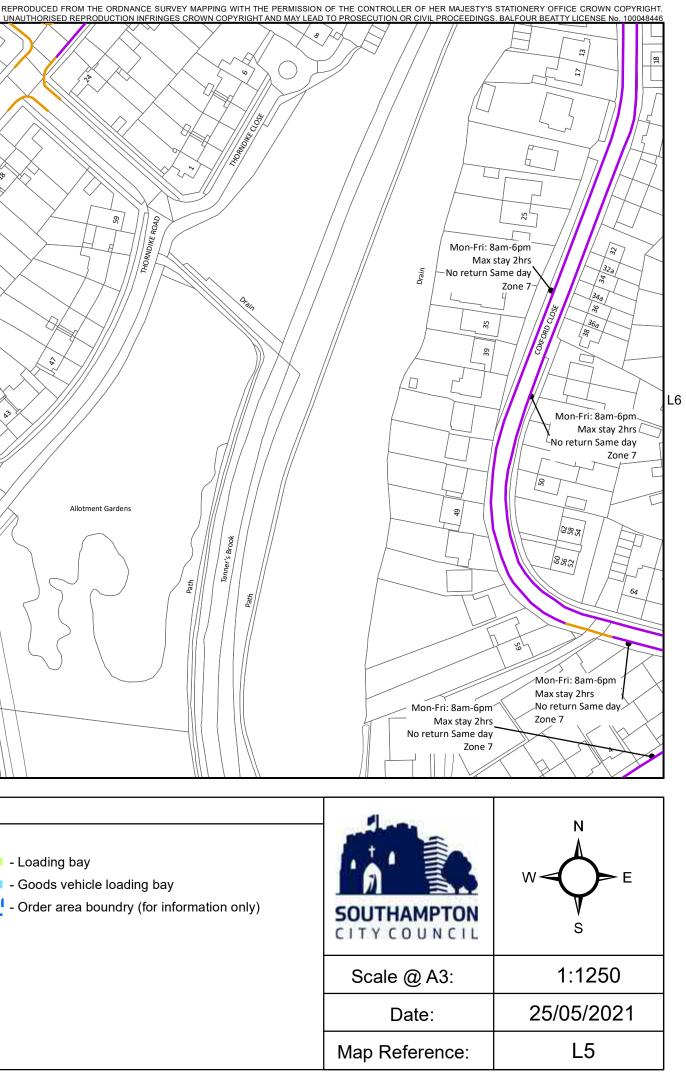


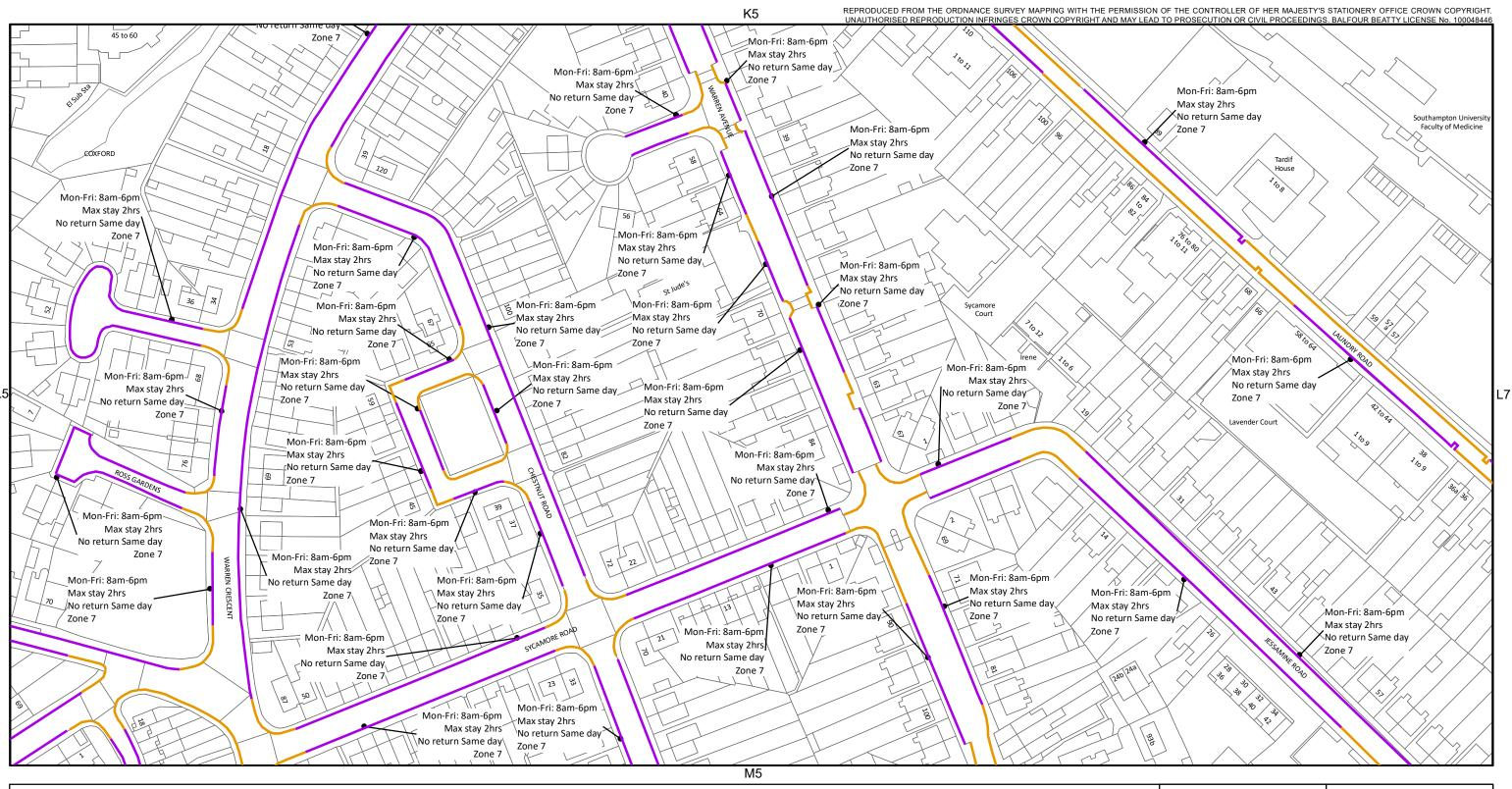




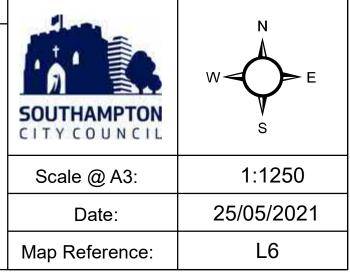


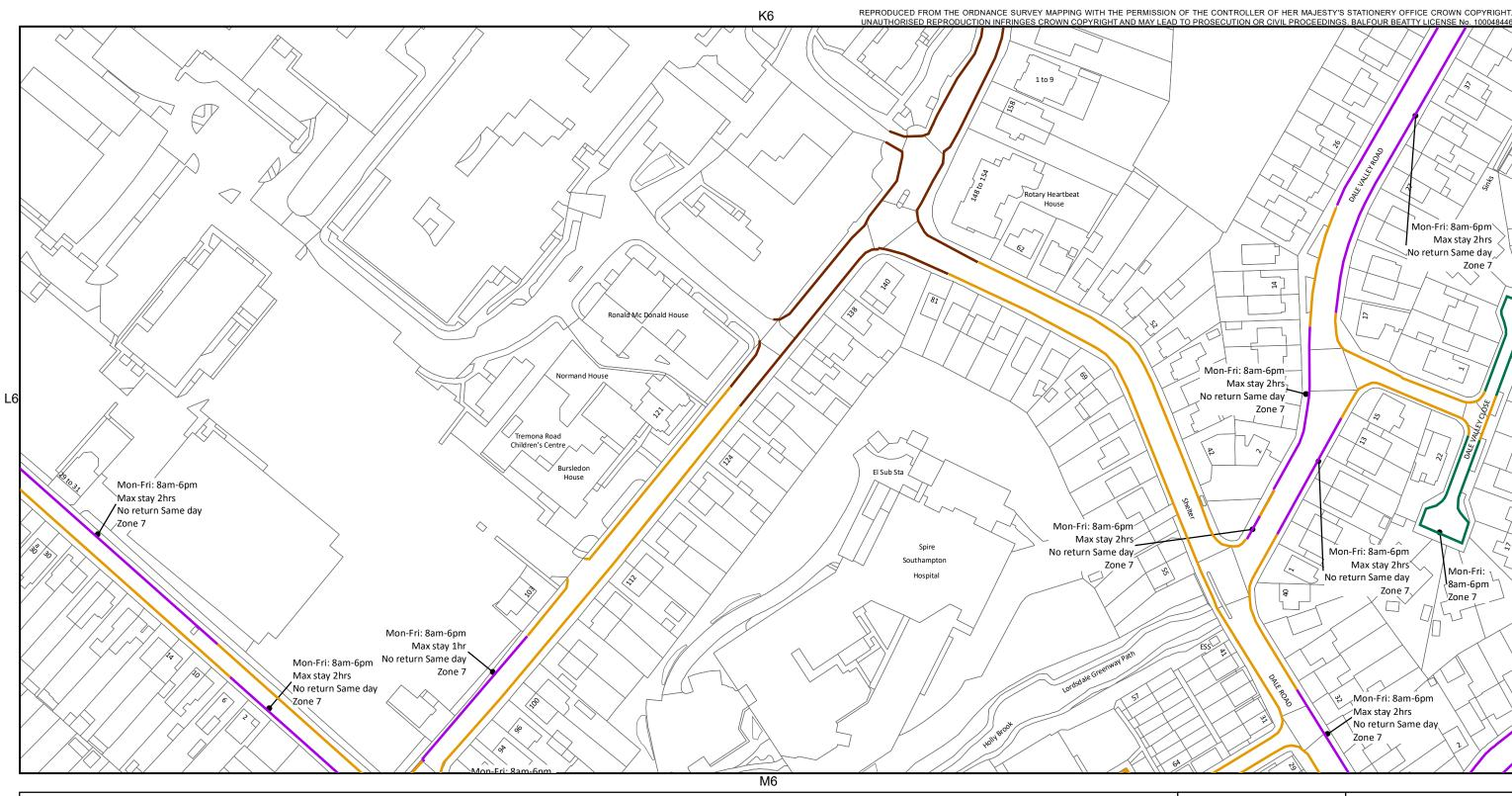
The City of Southampton (Static Restrictions) (West) Order 2019 Key - No stopping on entrance marking - Limited waiting - Loading bay - Goods vehicle loading bay - No stopping except taxis - Permit parking - Order area boundry (for information only) - No stopping on verge or footway - Permit parking or limited waiting - No waiting at any time - Car club parking - Pay and display parking - No waiting during restricted hours - Permit parking (off-street) - No waiting & No loading at any time - No waiting & No loading during restricted hours



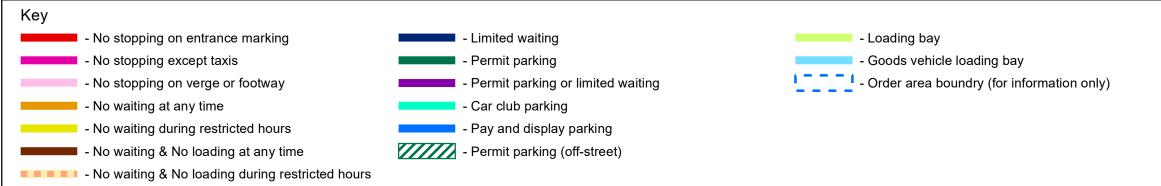


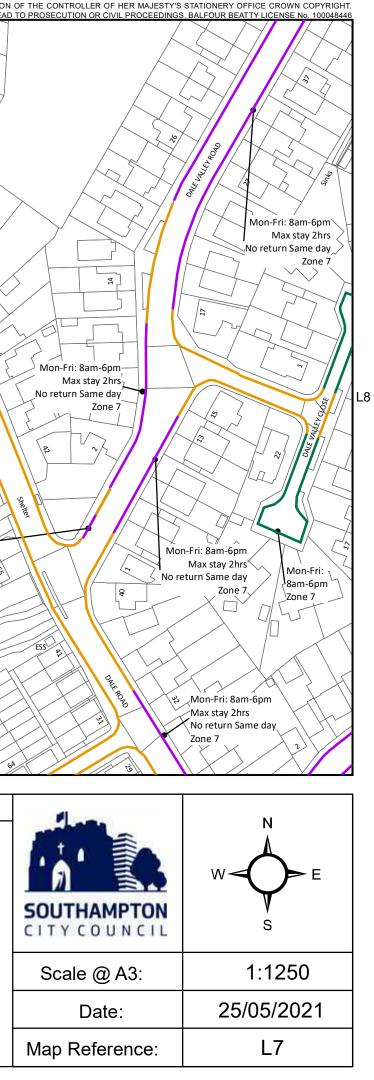


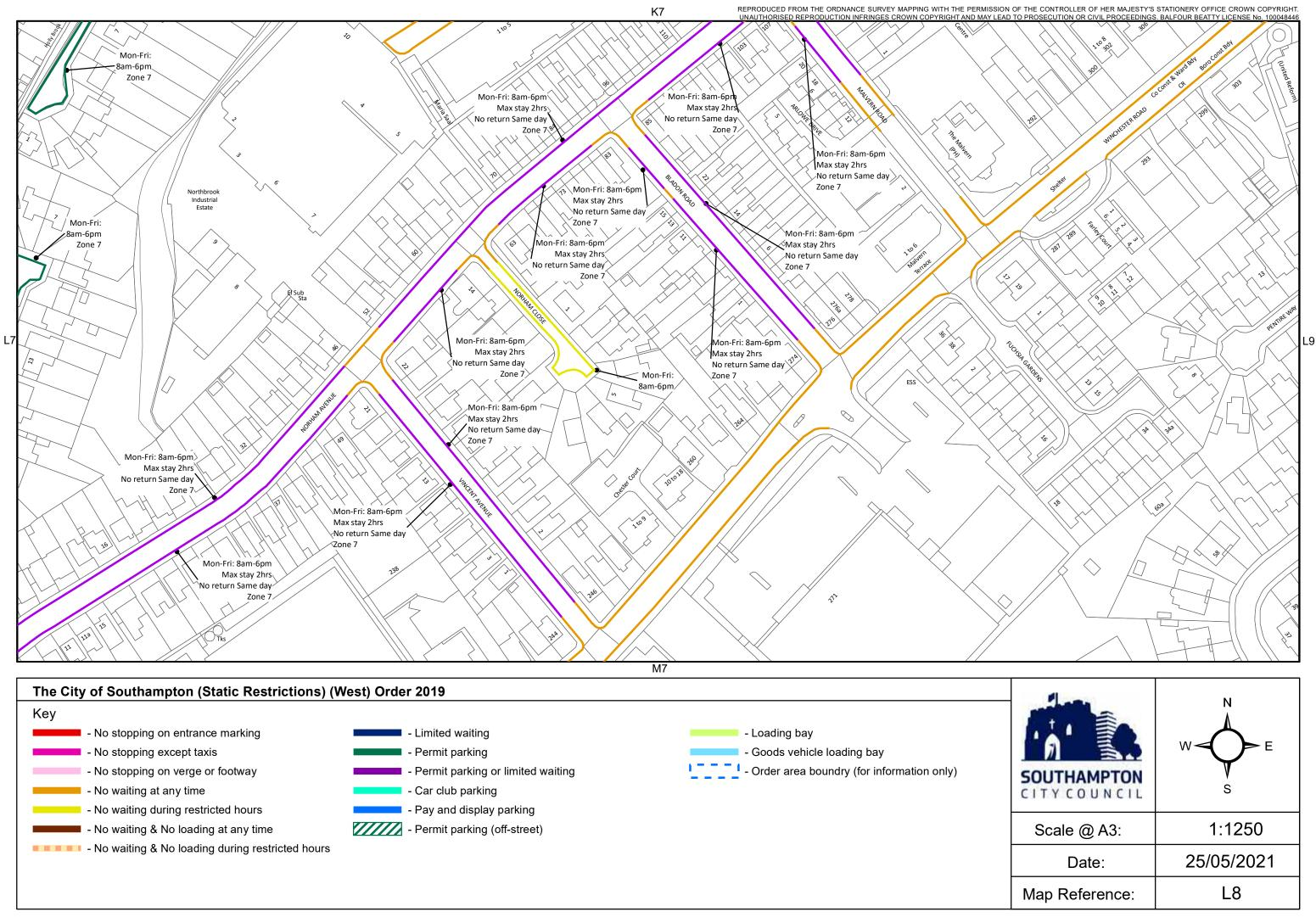


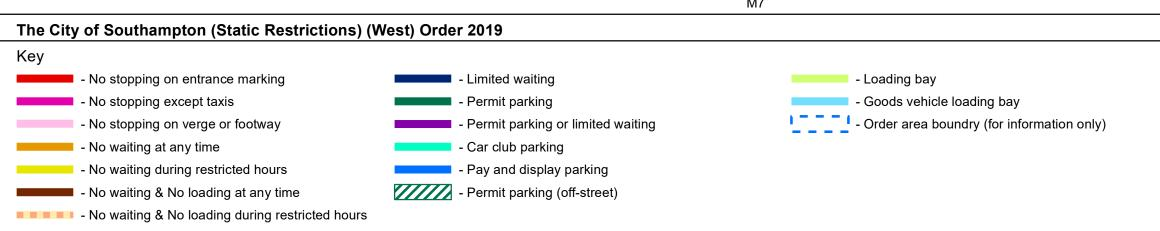


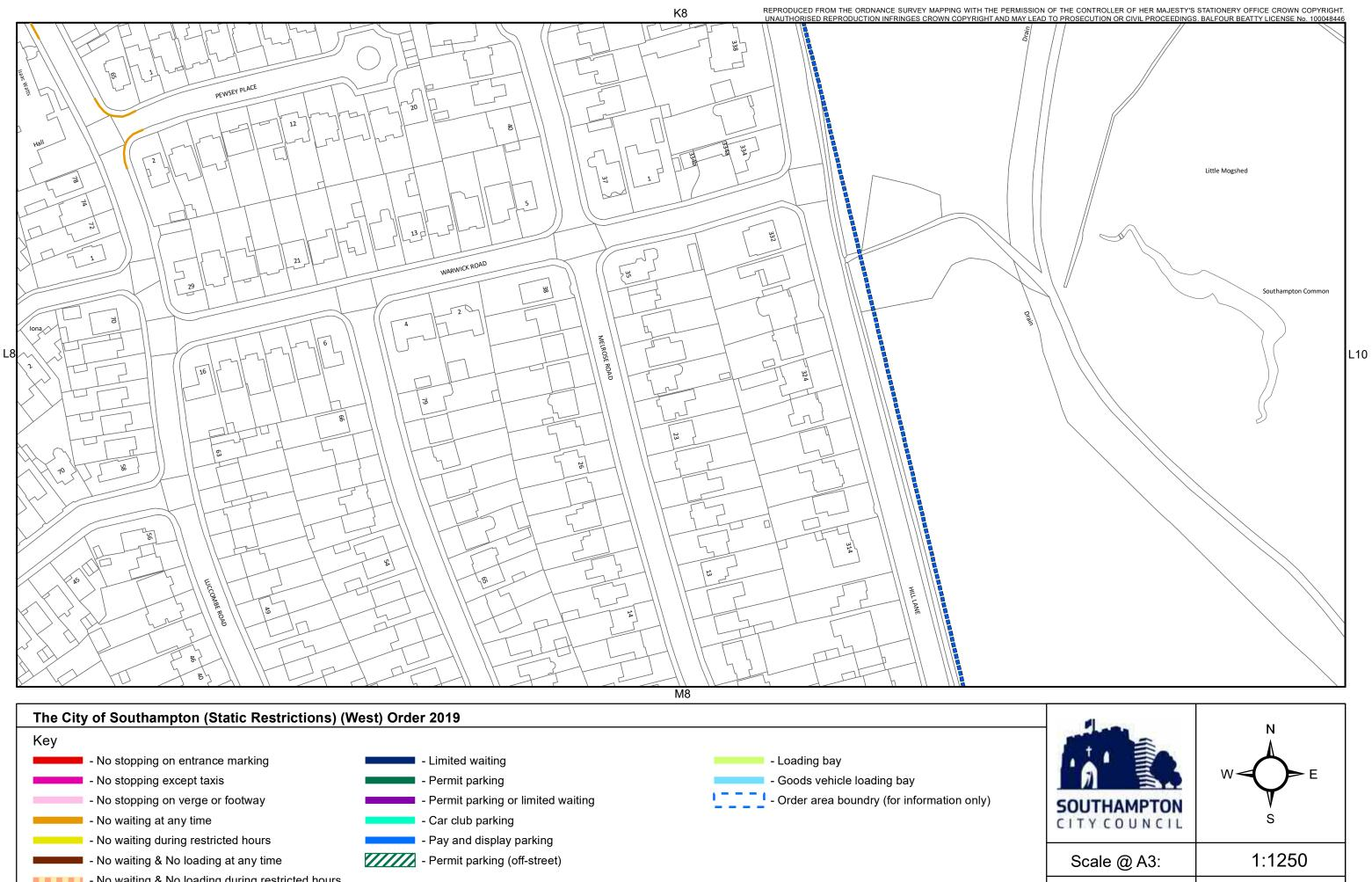
The City of Southampton (Static Restrictions) (West) Order 2019

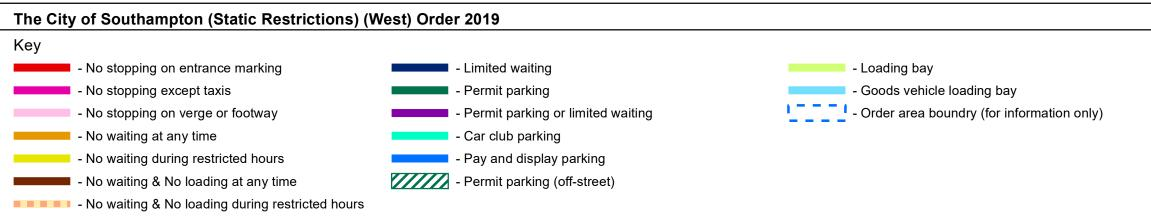






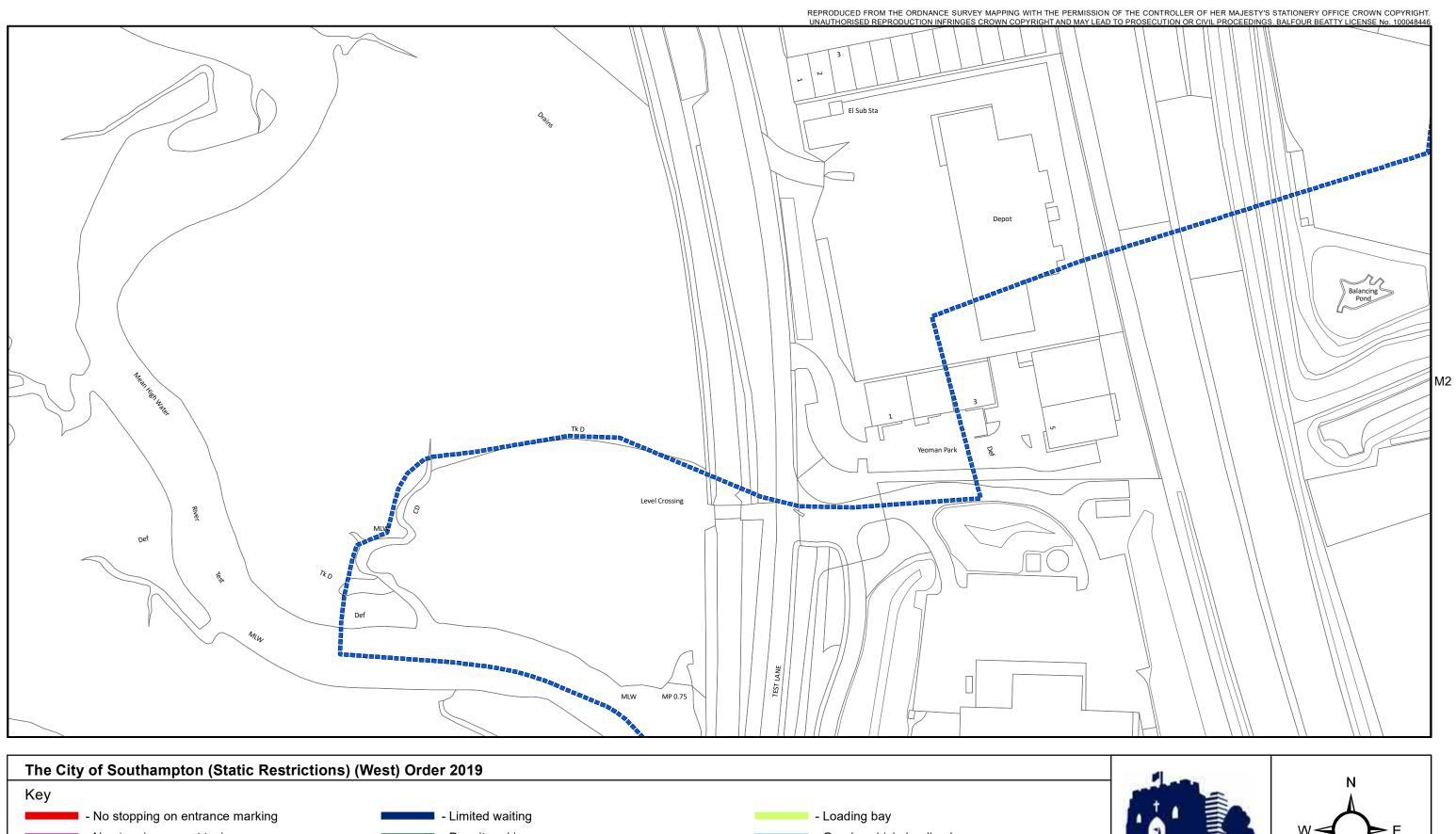


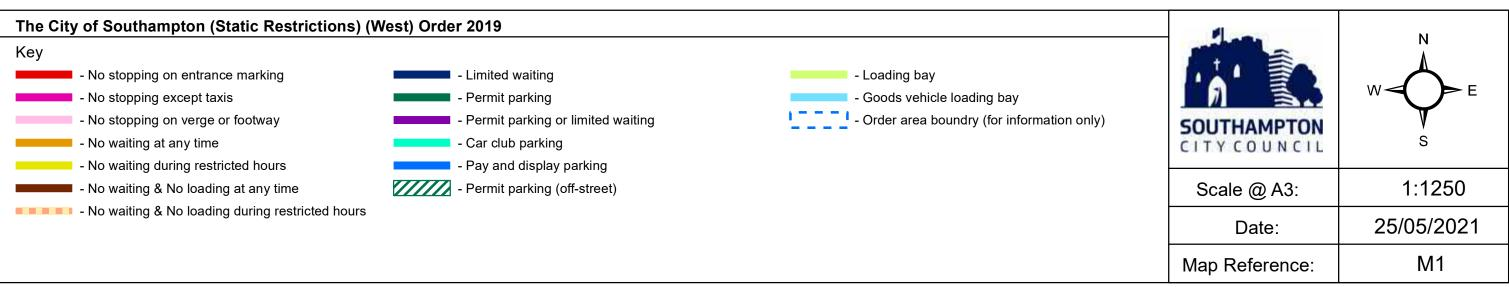


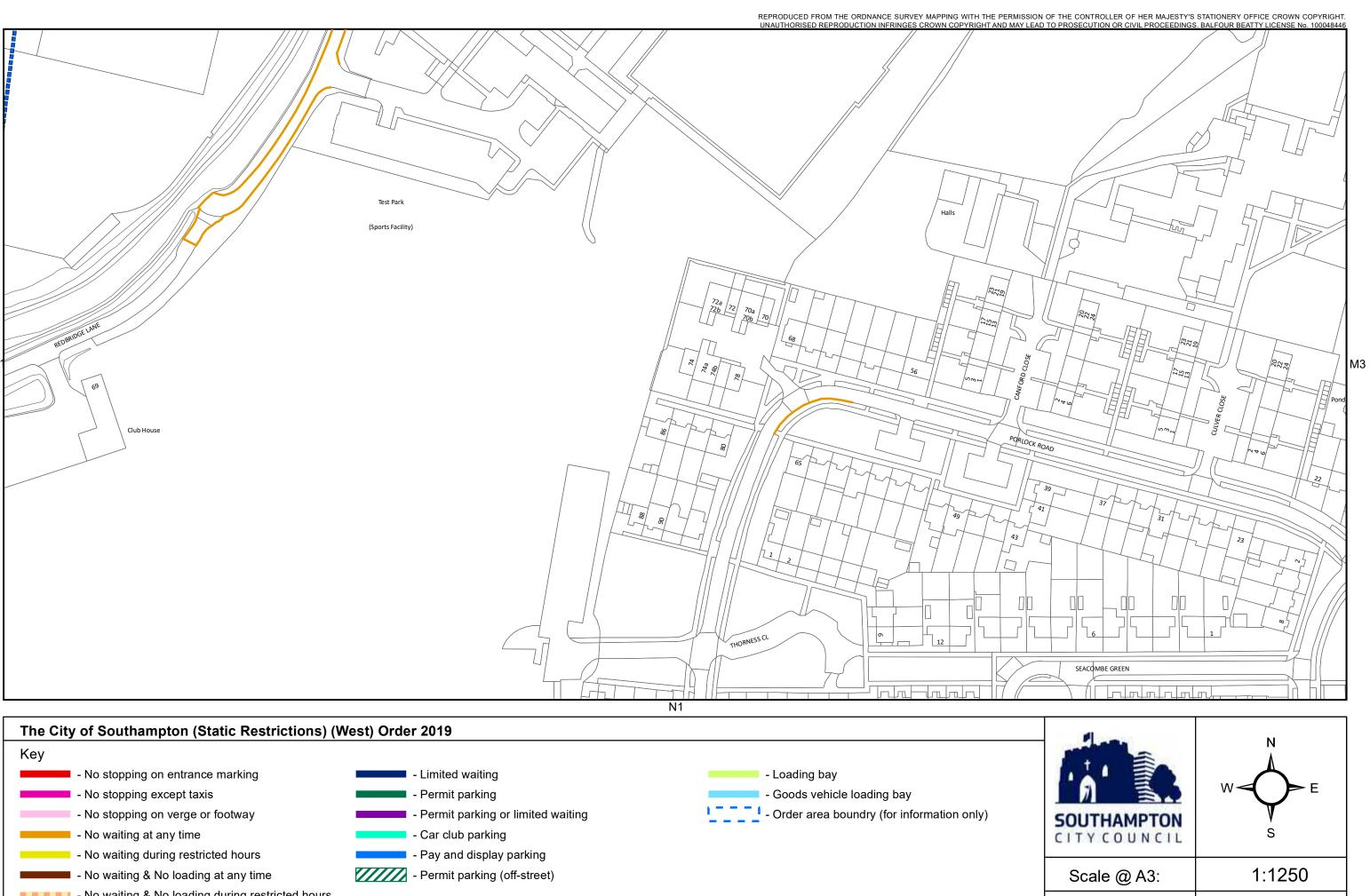


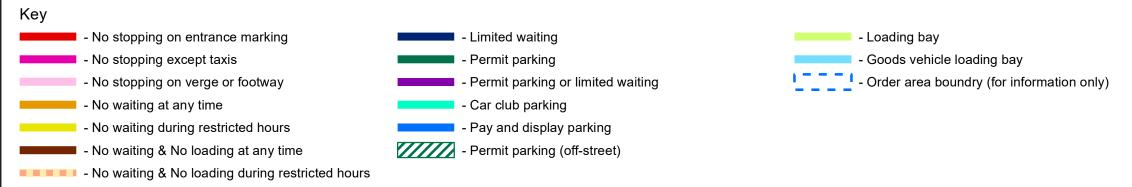
Date: Map Reference: 25/05/2021

L9



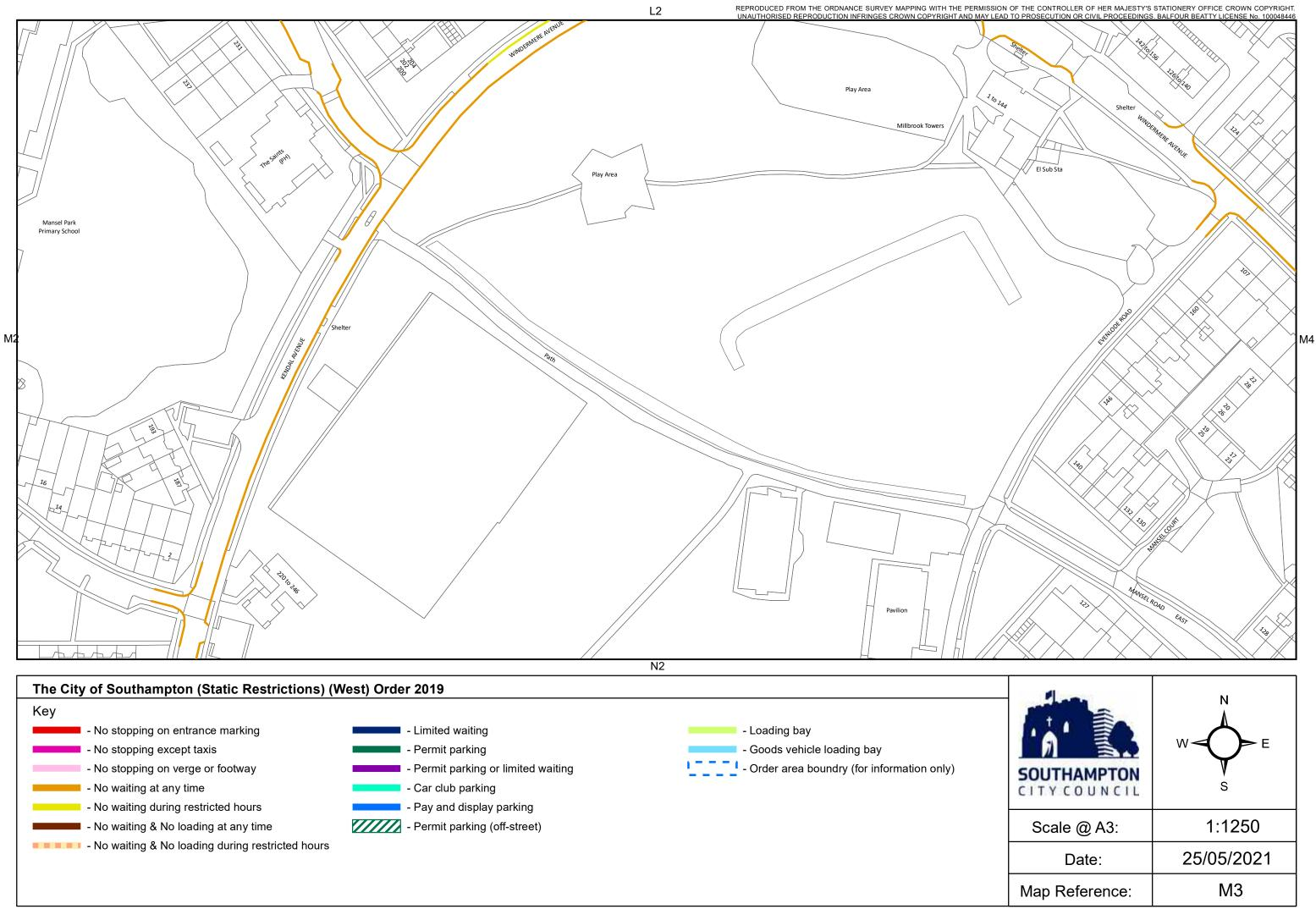


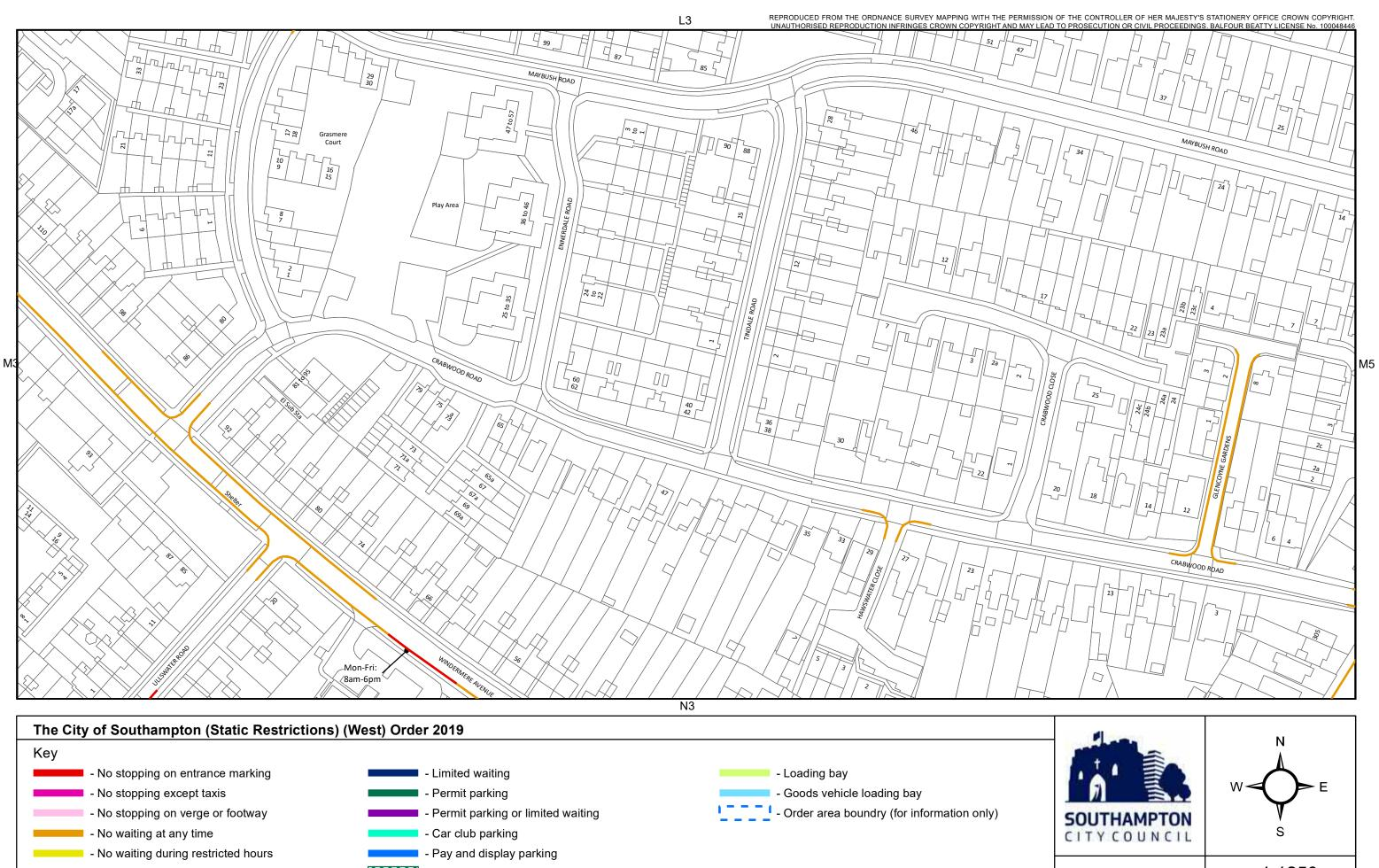




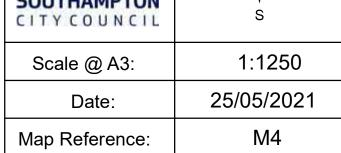
Date: Map Reference: 25/05/2021 M2

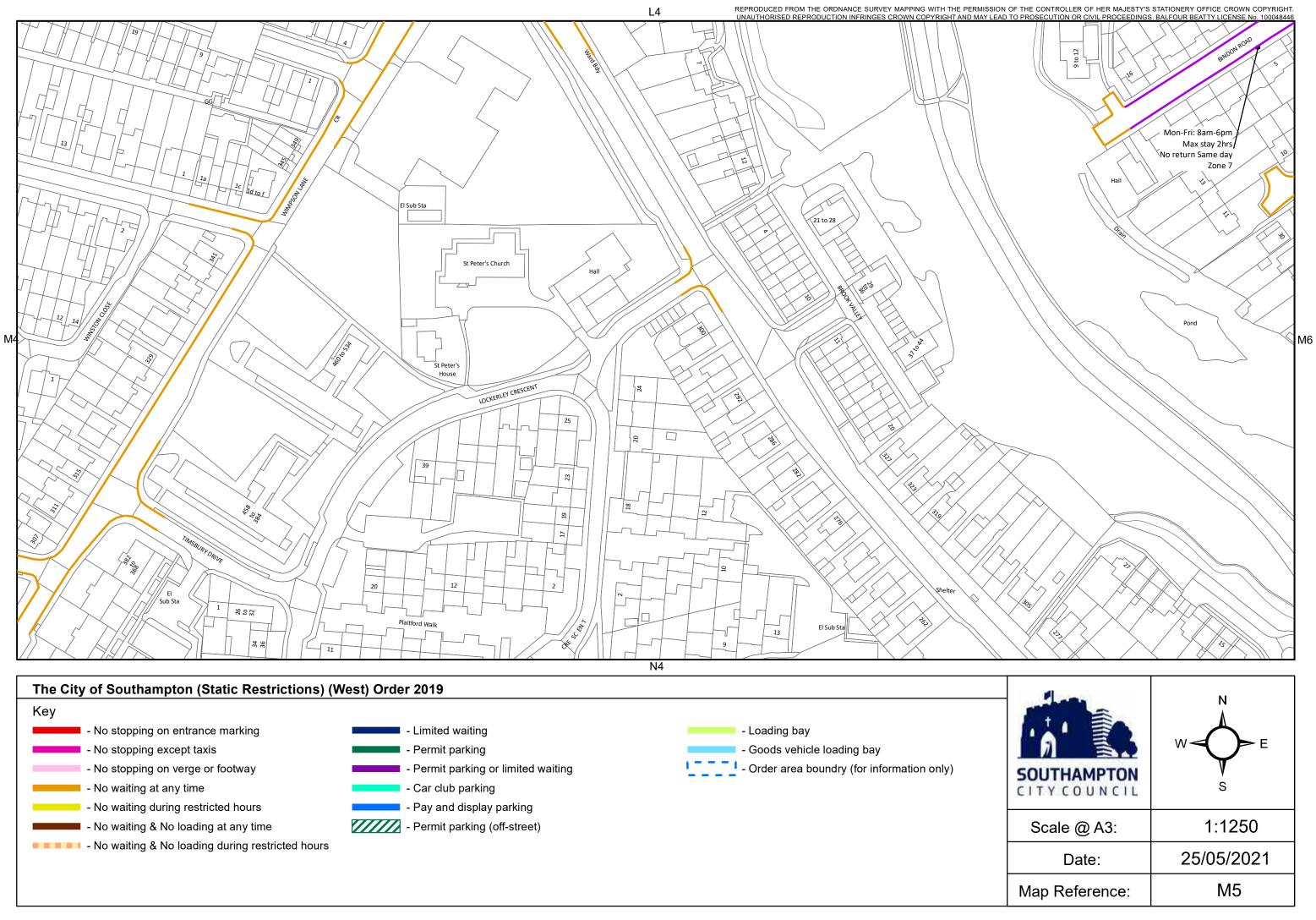


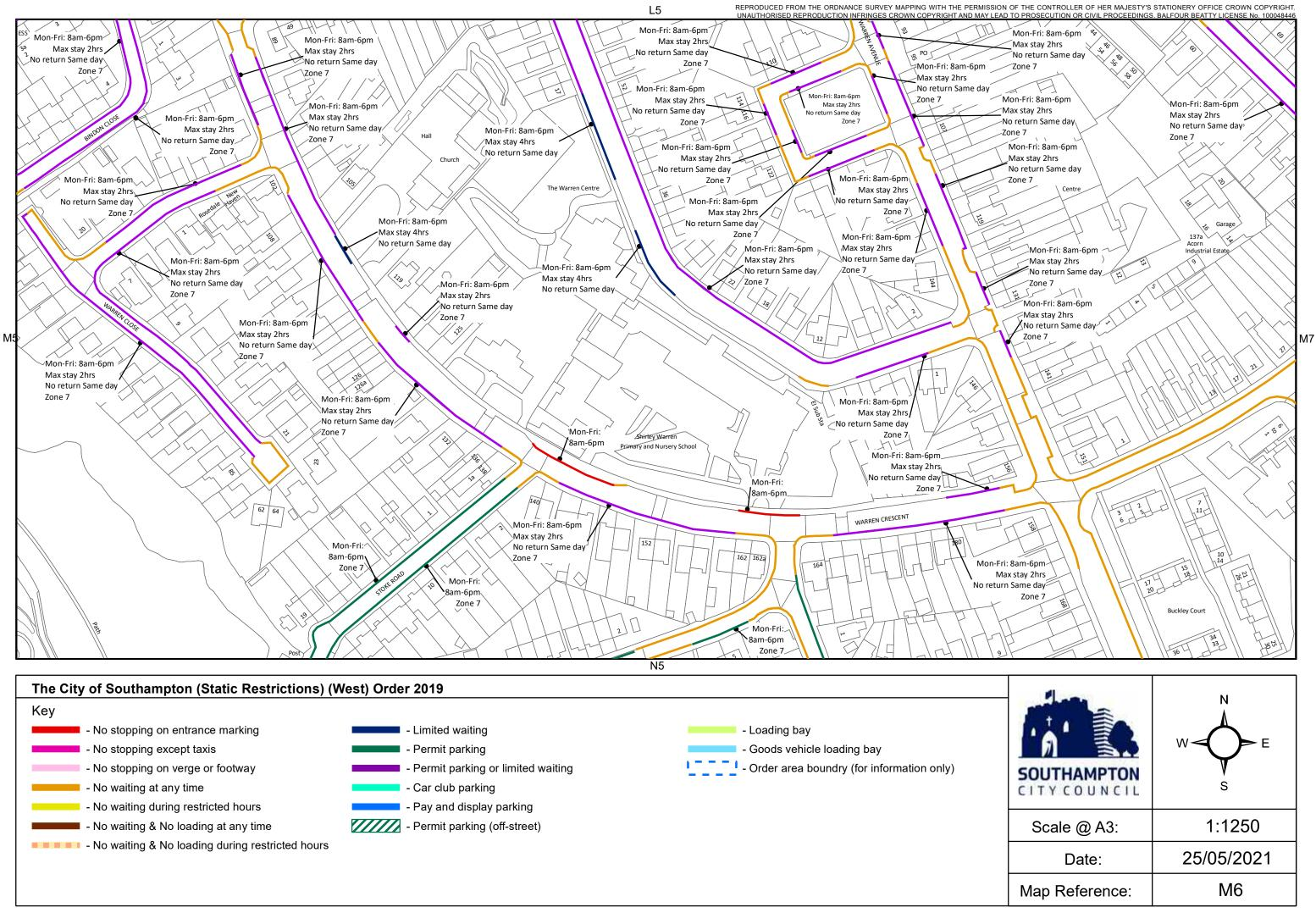




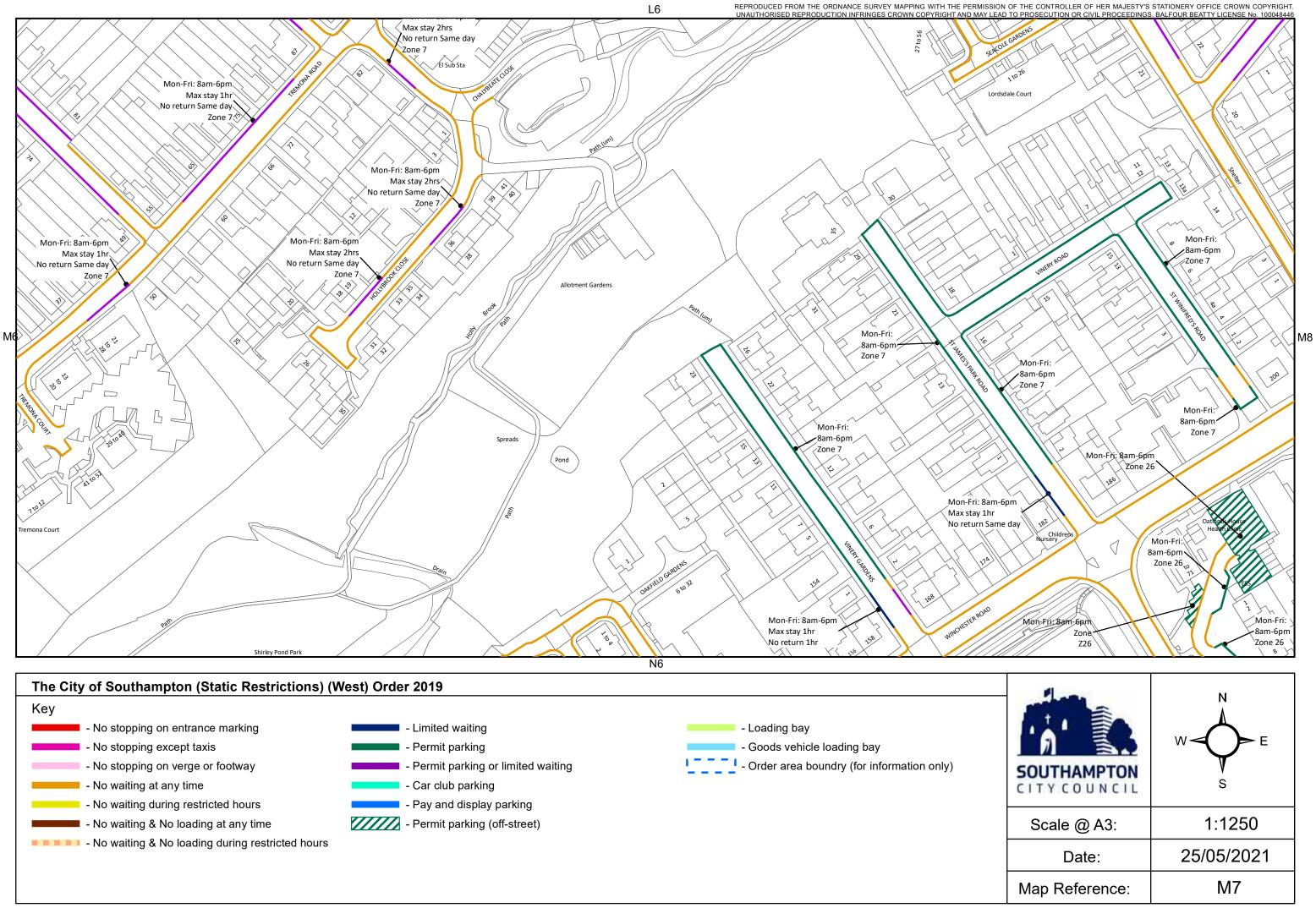
- Permit parking (off-street) - No waiting & No loading at any time - No waiting & No loading during restricted hours

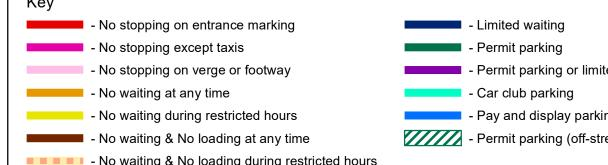


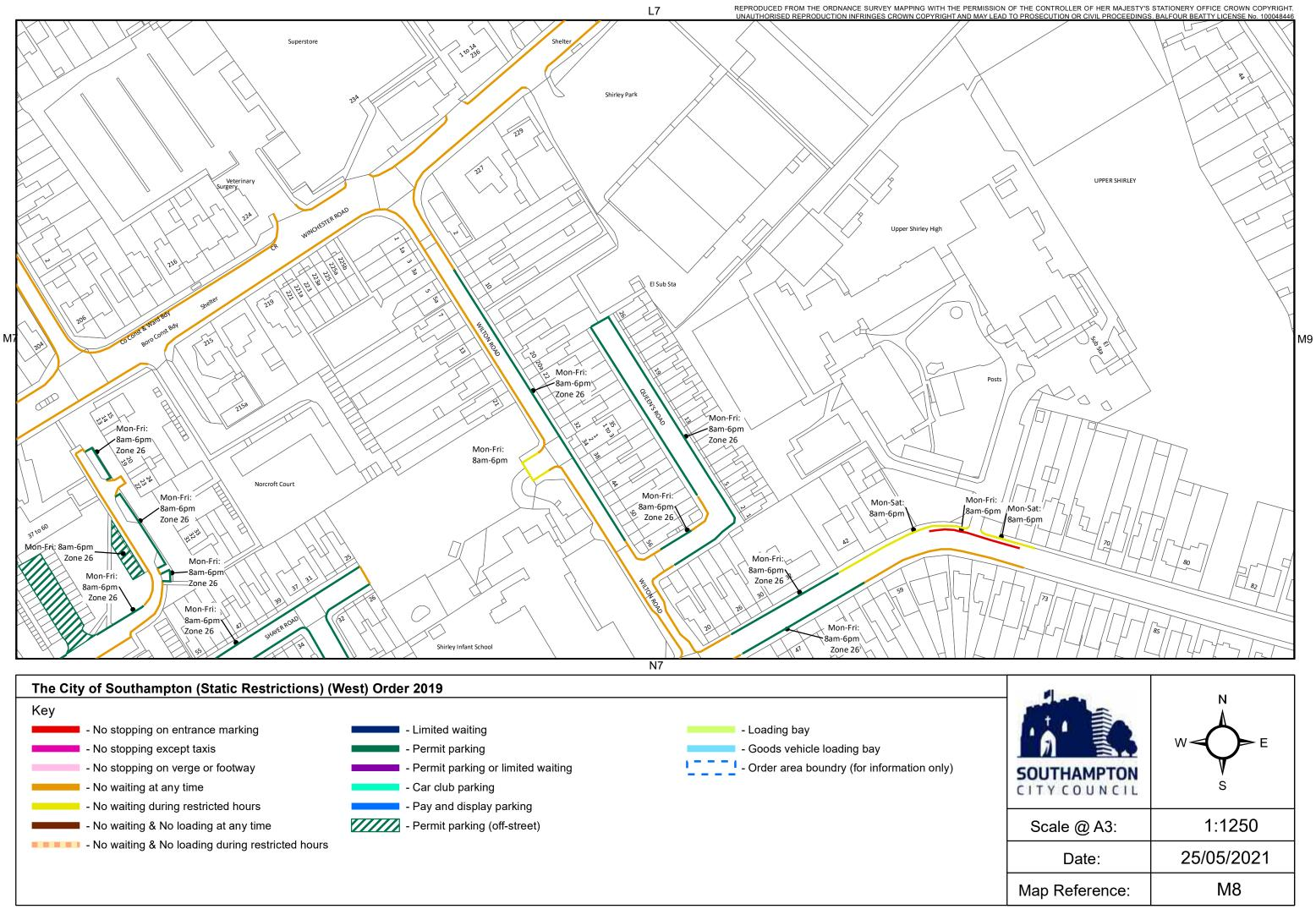














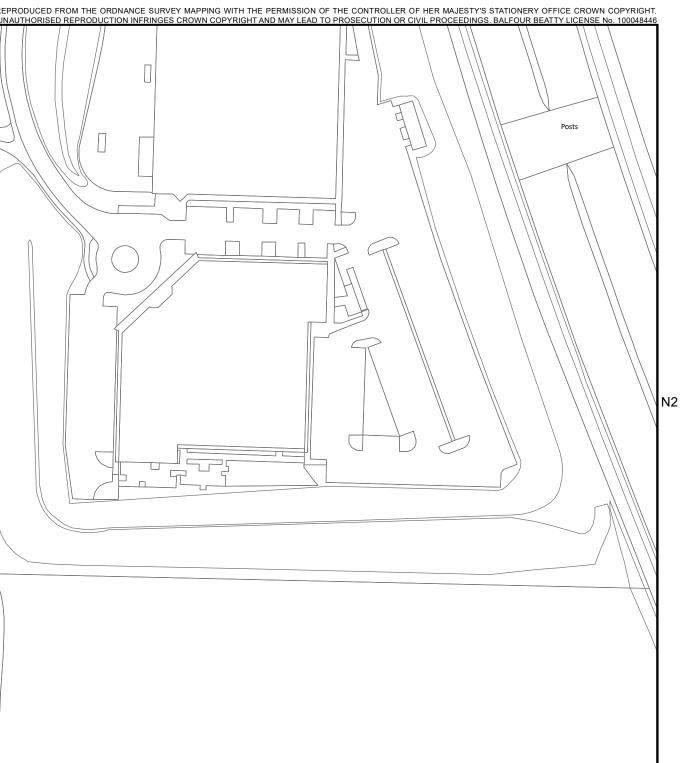
The City of Southampton (Static Restrictions) (West) Order 2019

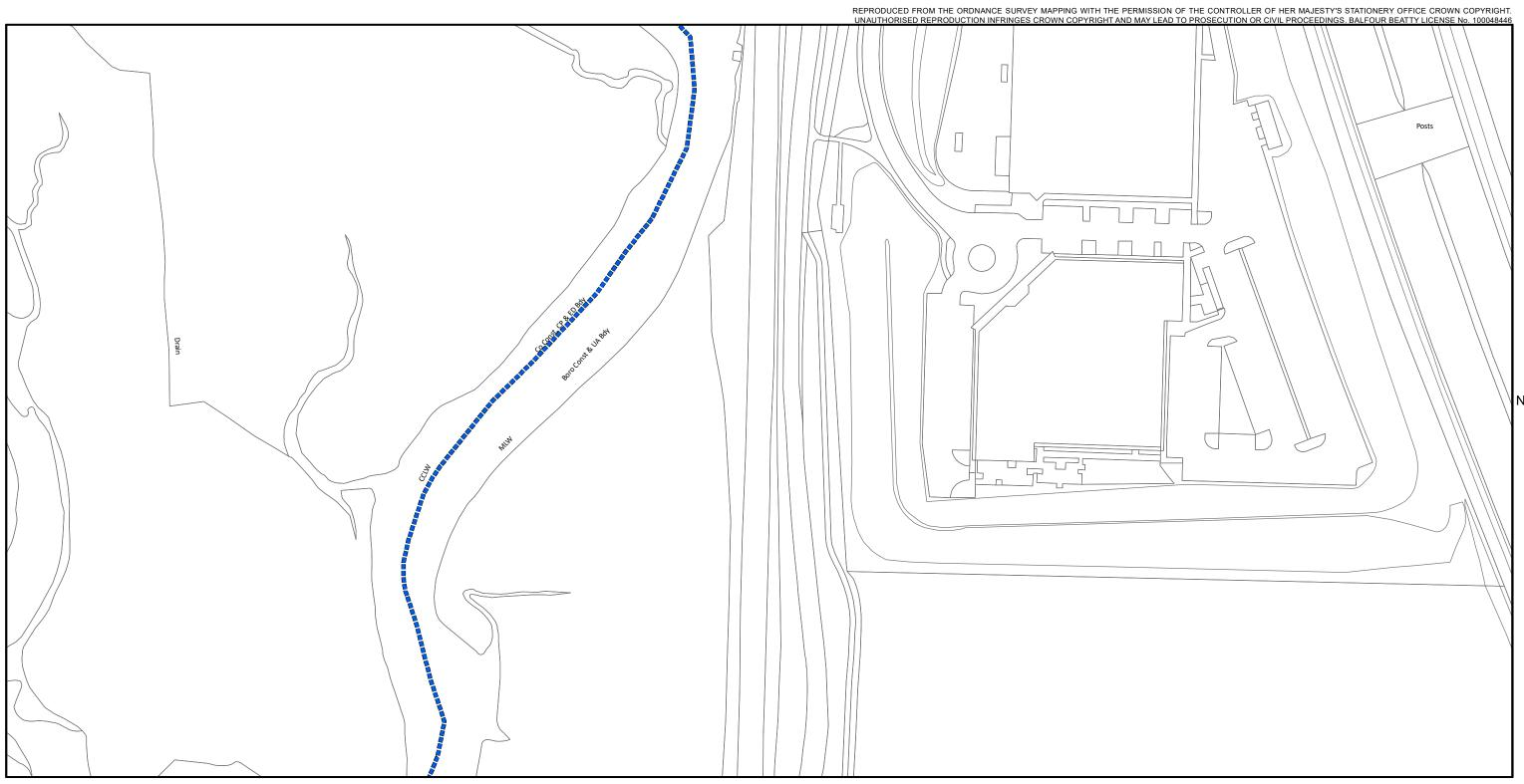
- Key
 No stopping on entrance marking
 No stopping except taxis
 No stopping on verge or footway
 No waiting at any time
 No waiting during restricted hours
 No waiting & No loading at any time
 No waiting & No loading during restricted hours
 - Limited waiting
 Permit parking
 Permit parking or limited waiting
 Car club parking
 Pay and display parking
 - Permit parking (off-street)

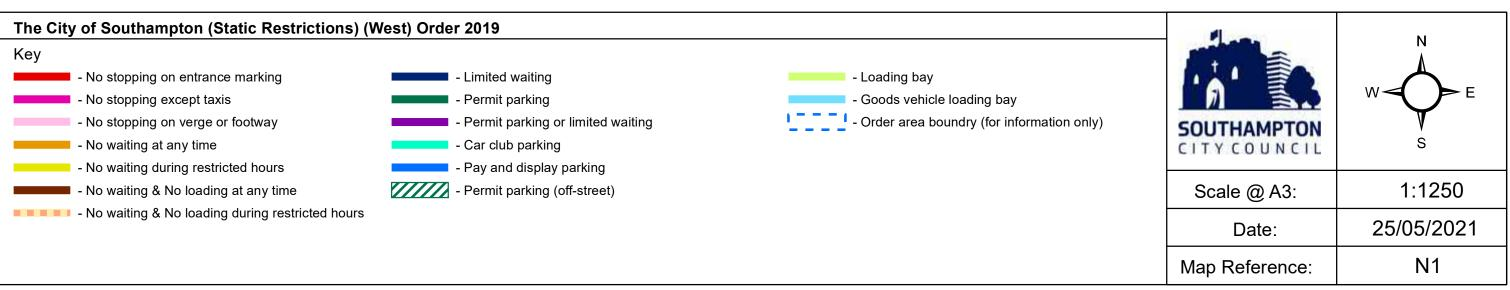
- Loading bay
- Goods vehicle loading bay

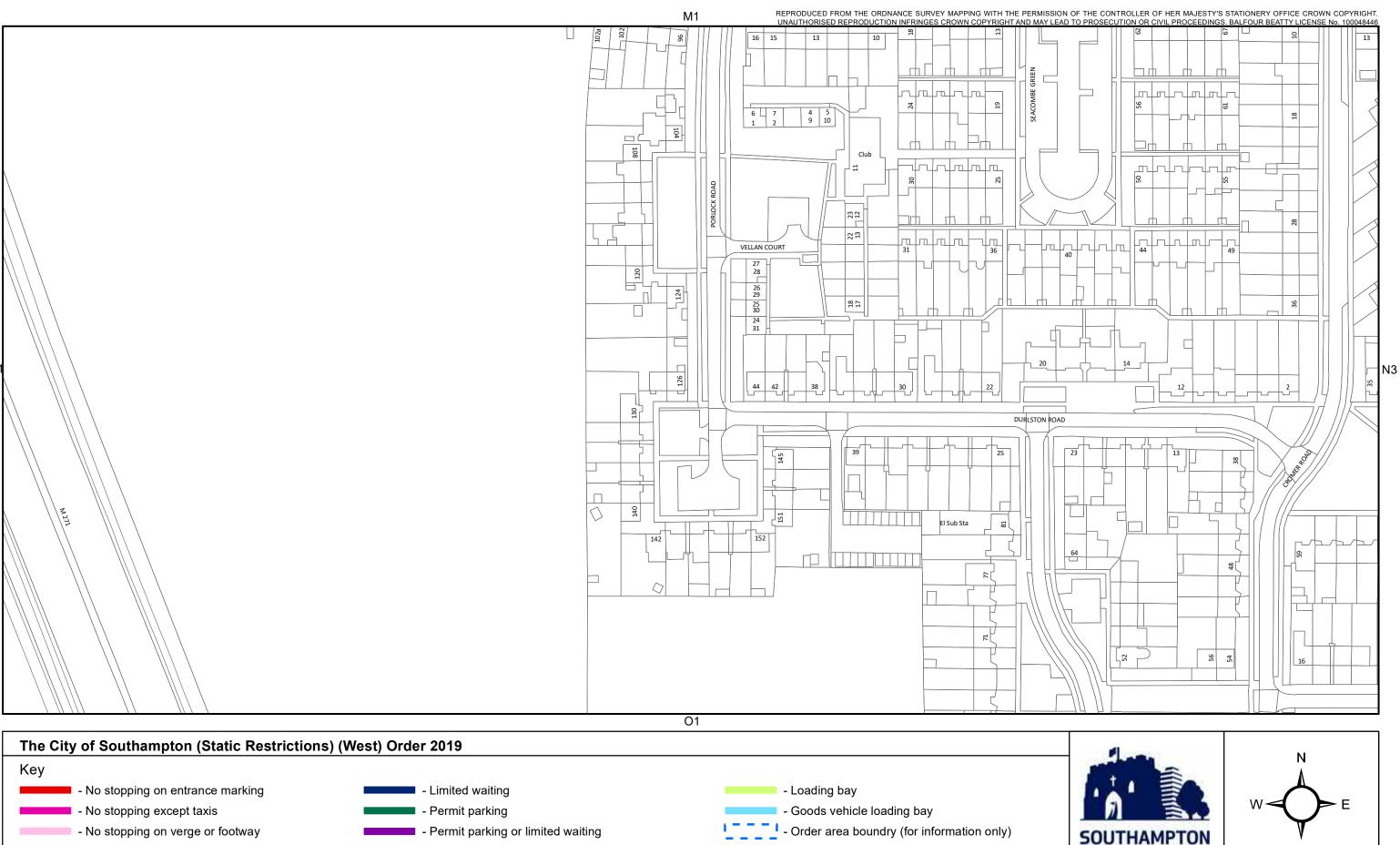
SOUTHAMPTON CITY COUNCIL	
Scale @ A3:	1:1250
Date:	25/05/2021
Map Reference:	M9

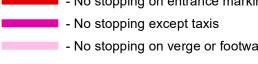
M10







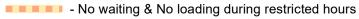




- No waiting at any time

N

- No waiting during restricted hours
- No waiting & No loading at any time





- Car club parking
- Pay and display parking
- Permit parking (off-street)



S

1:1250

25/05/2021

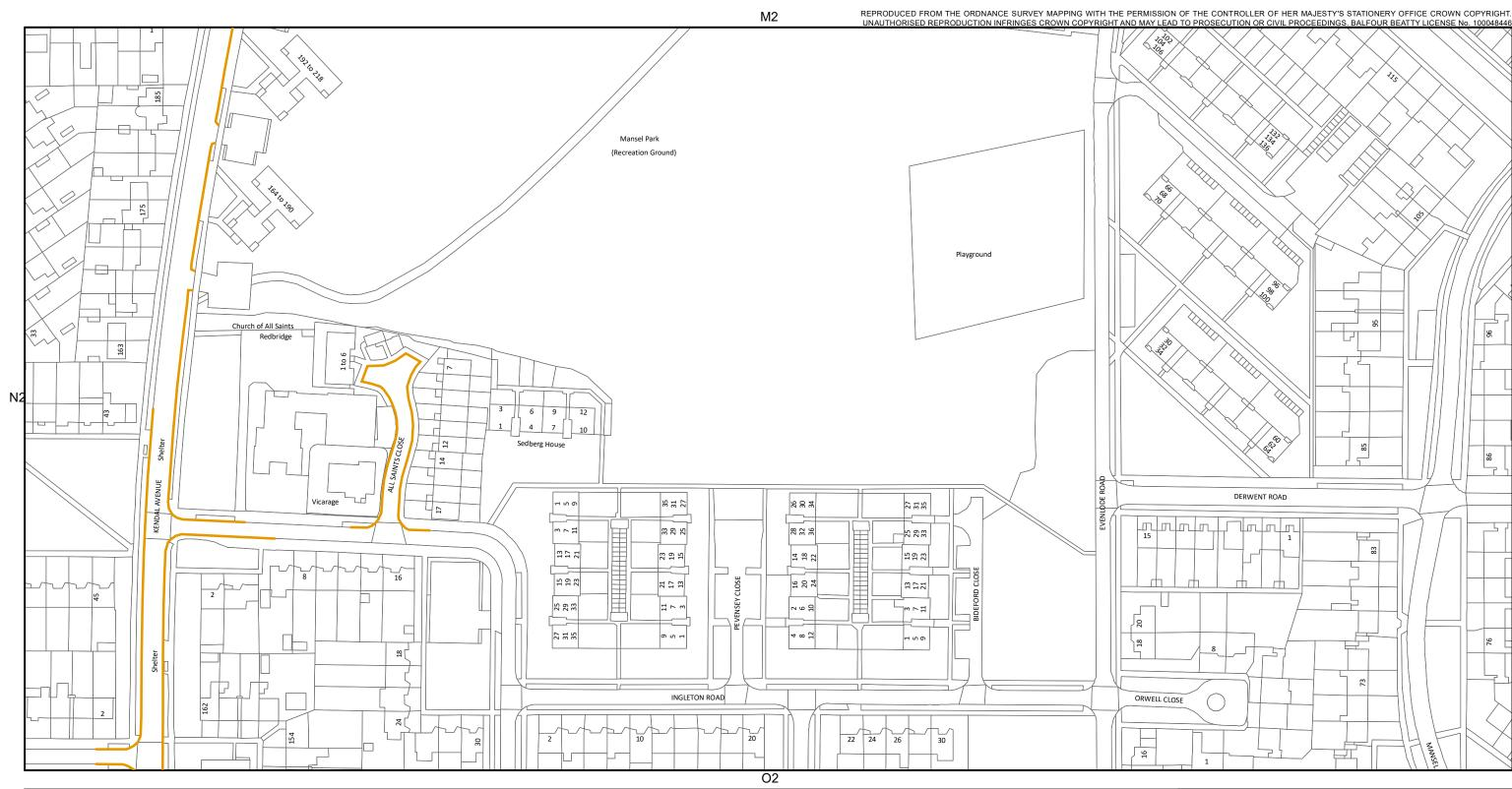
N2

CITY COUNCIL

Scale @ A3:

Map Reference:

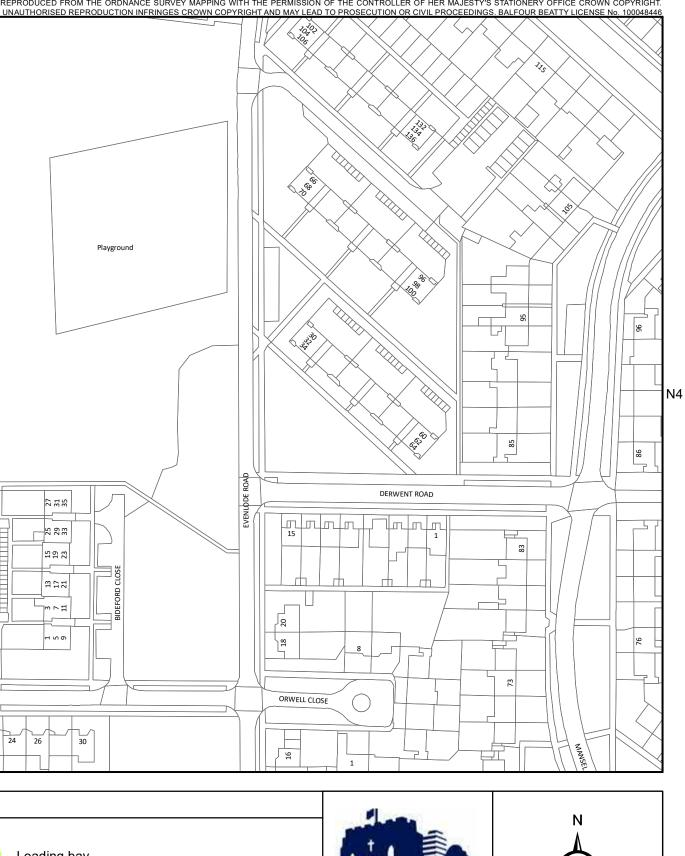
Date:

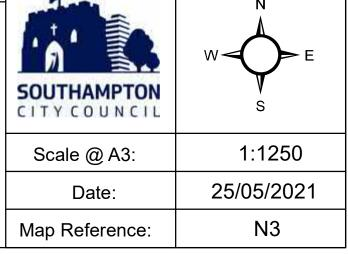


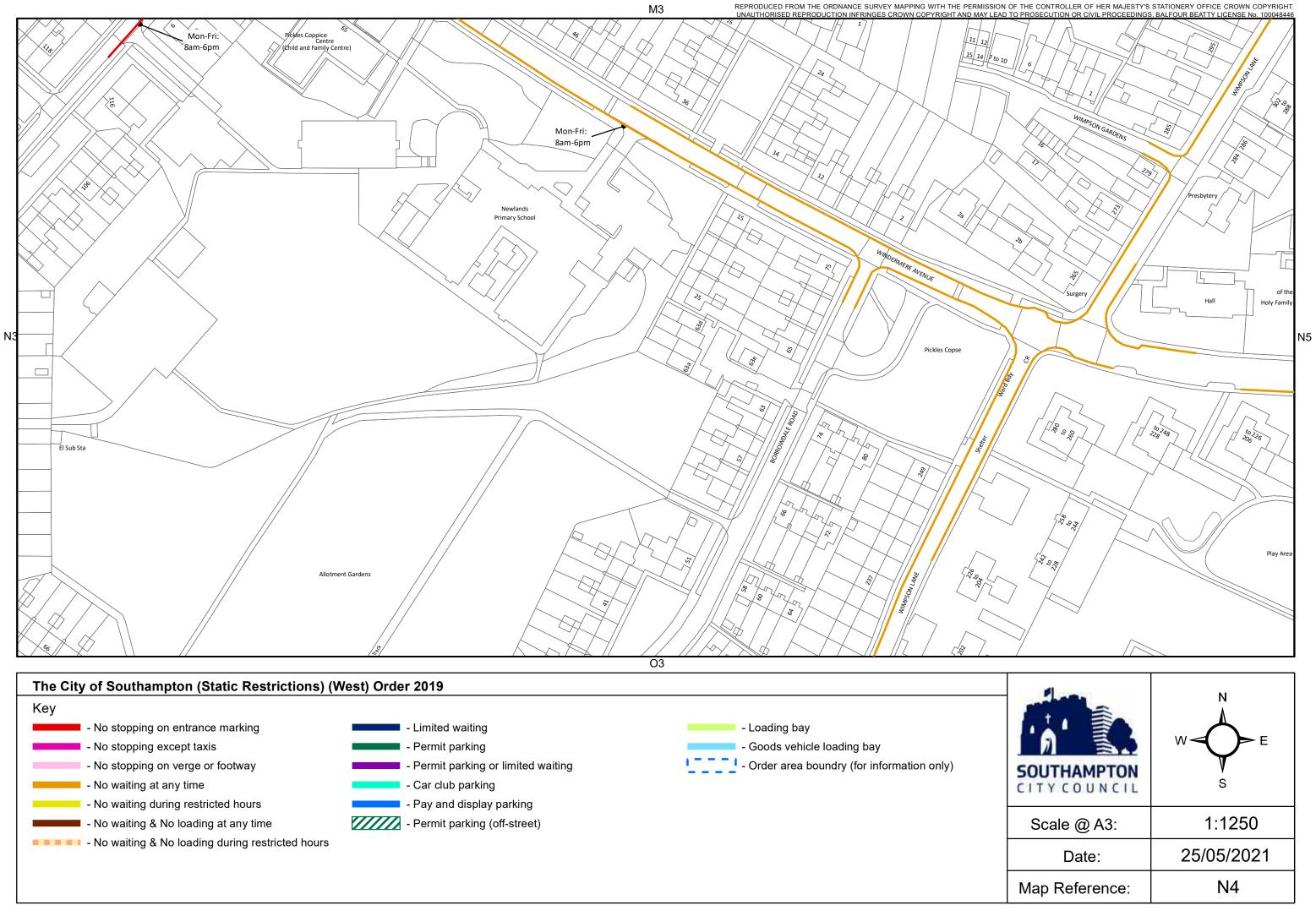
The City of Southampton (Static Restrictions) (West) Order 2019 Key - No stopping on entrance marking - Limited waiting - No stopping except taxis - Permit parking - No stopping on verge or footway - No waiting at any time - Car club parking - No waiting during restricted hours

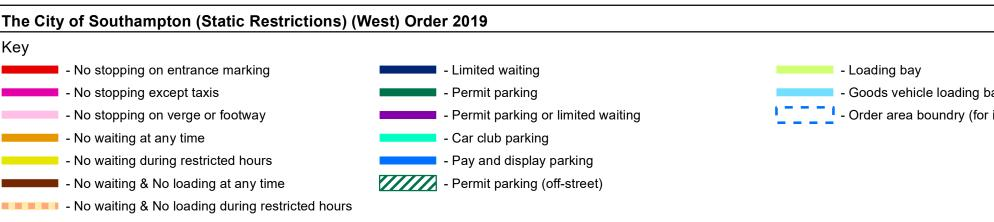
- No waiting & No loading at any time
- No waiting & No loading during restricted hours
- Permit parking or limited waiting
- Pay and display parking
- Permit parking (off-street)

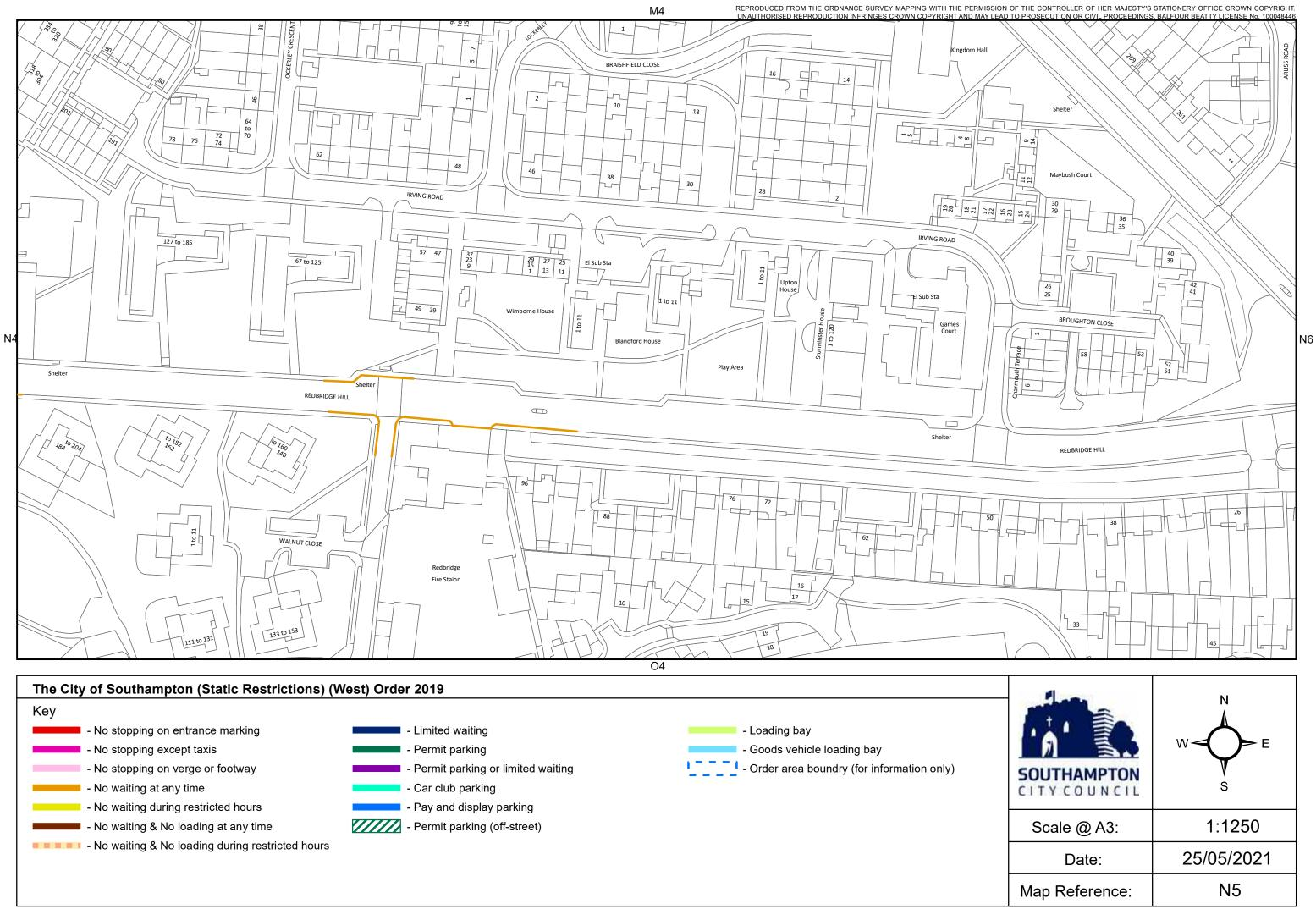
- Loading bay
 - Goods vehicle loading bay
 - Order area boundry (for information only)

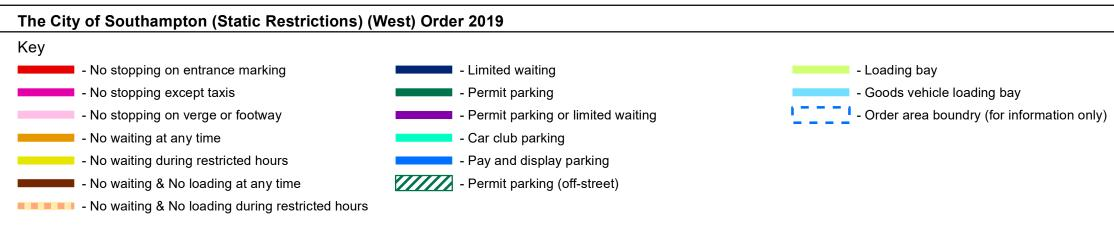


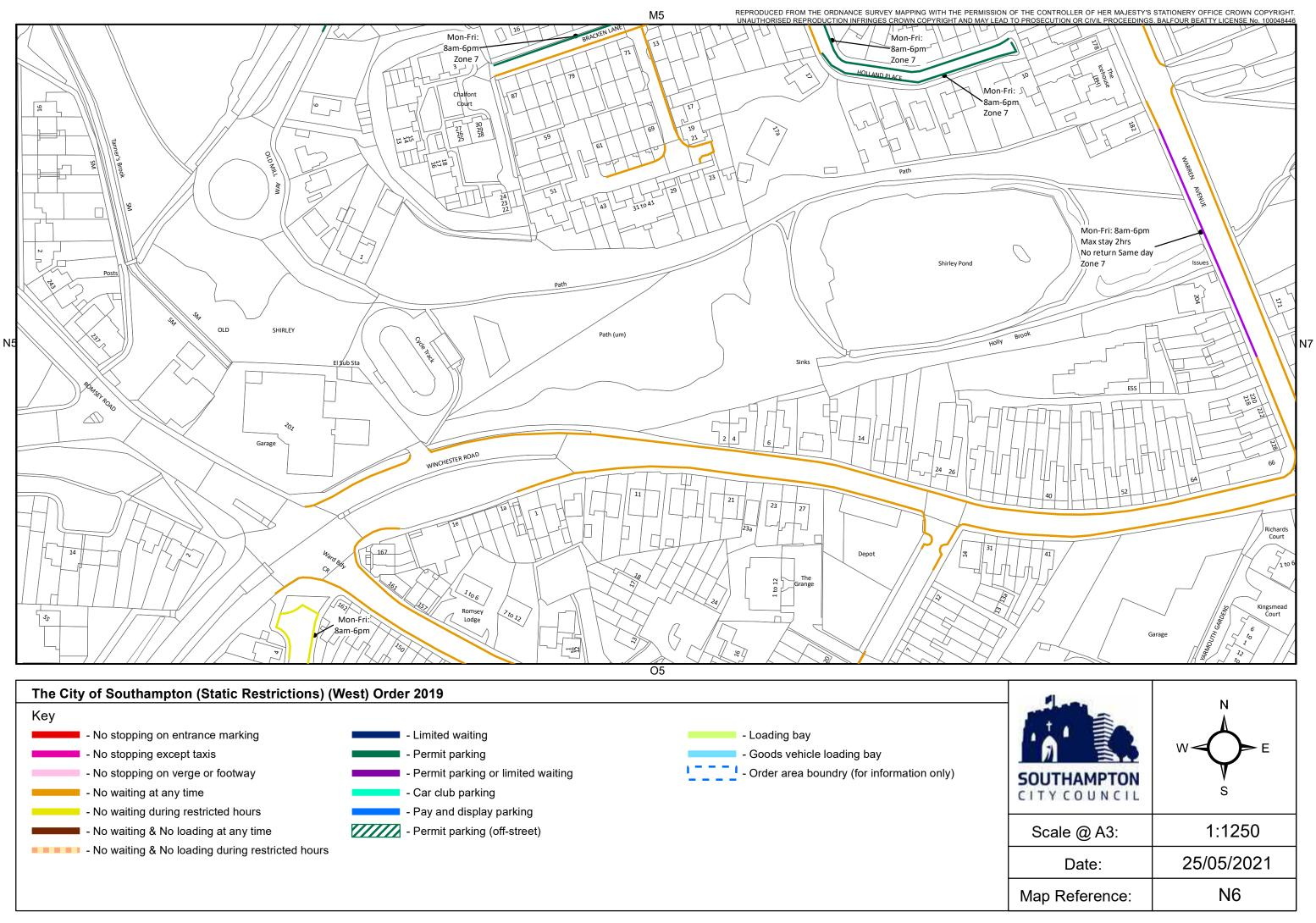


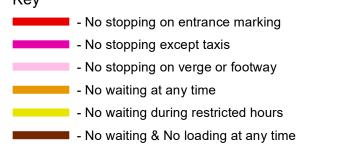


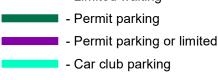


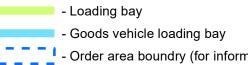


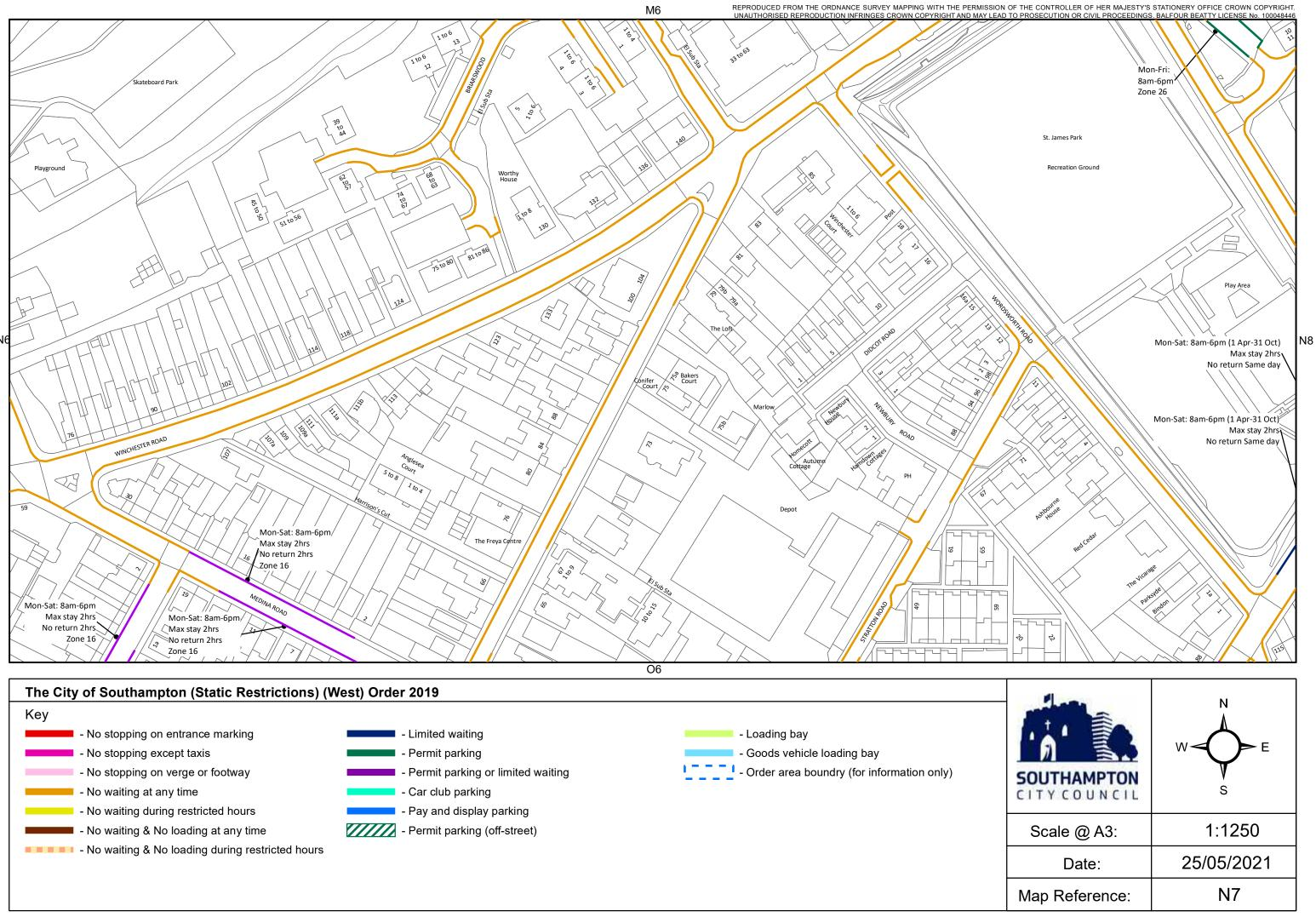


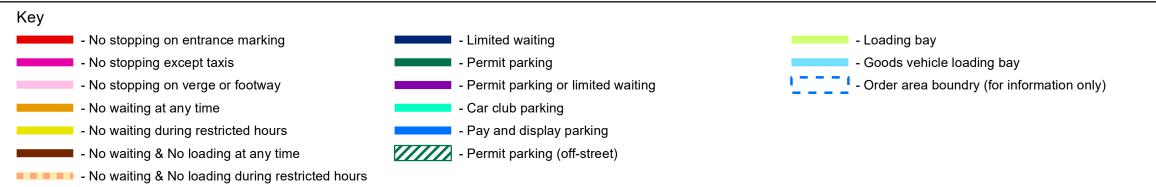


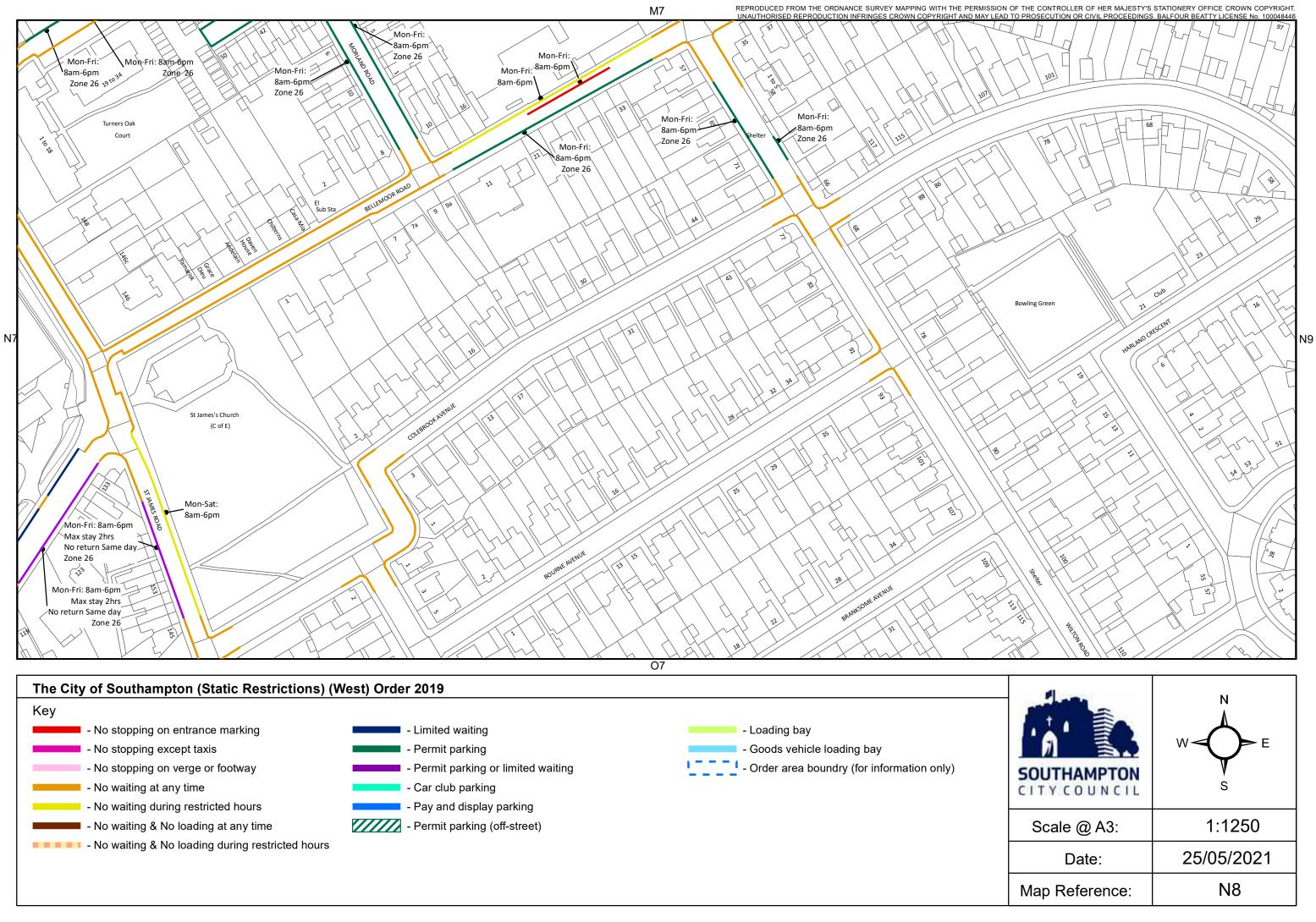


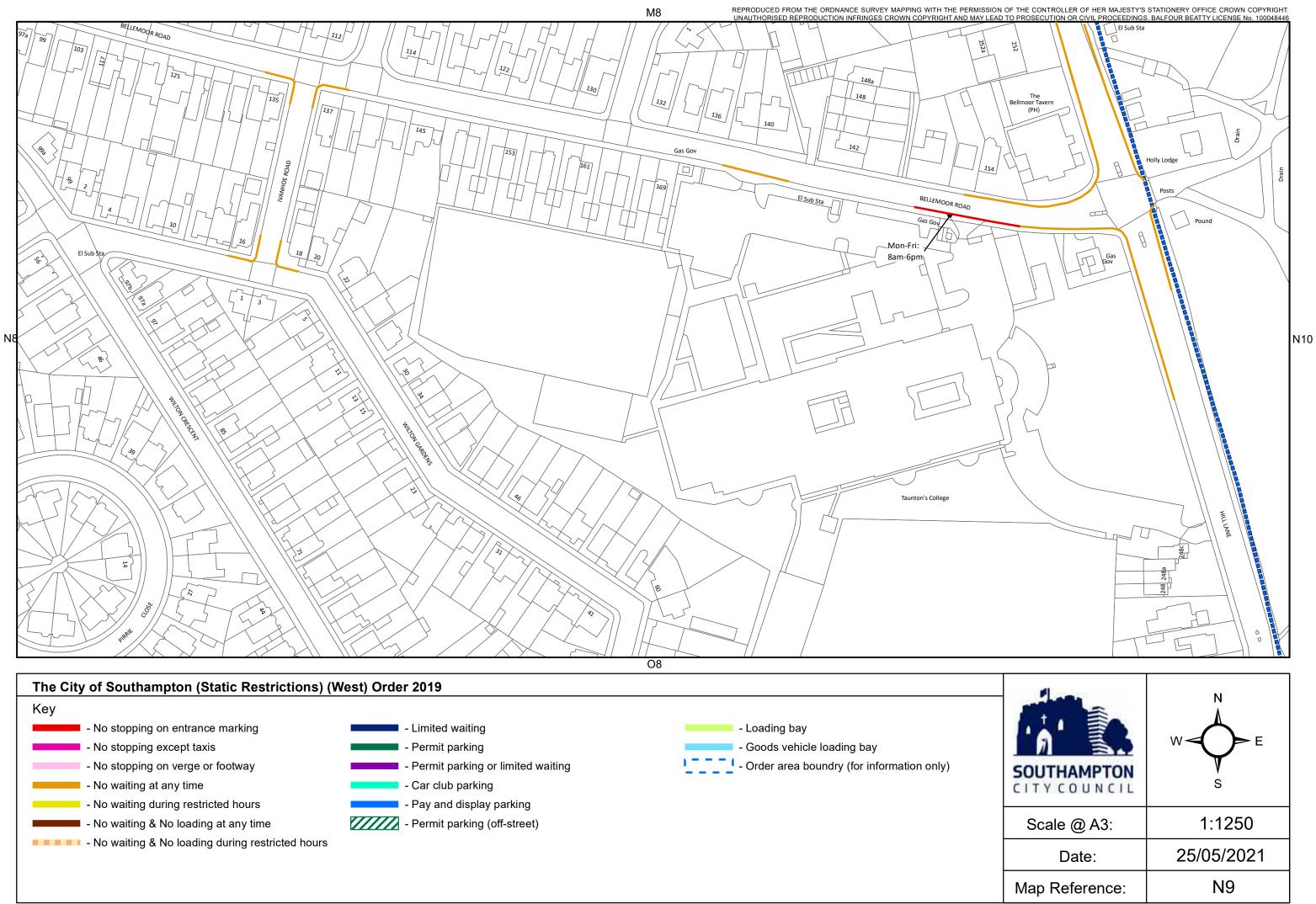


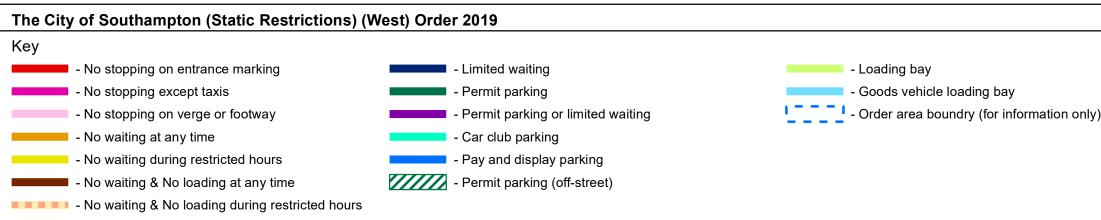


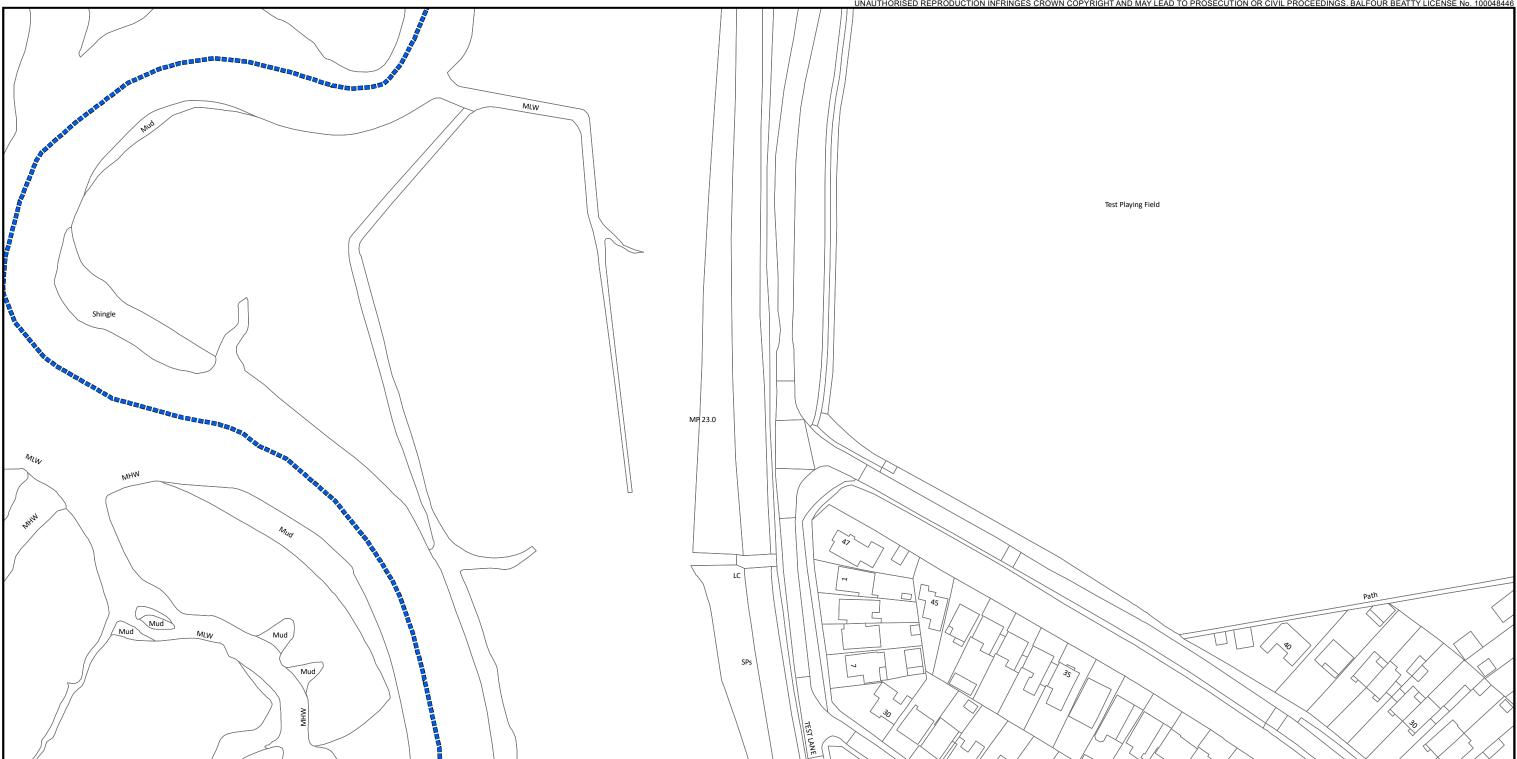


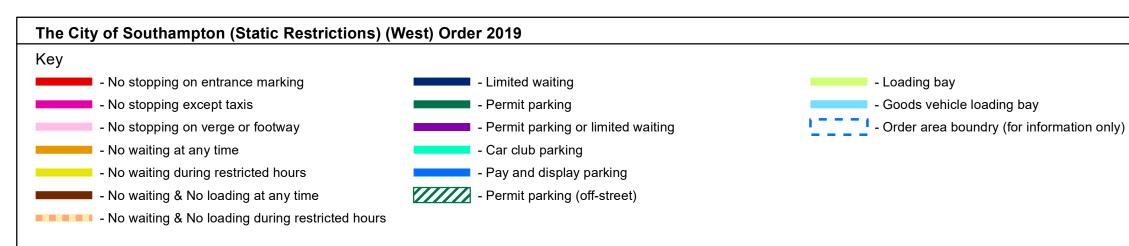


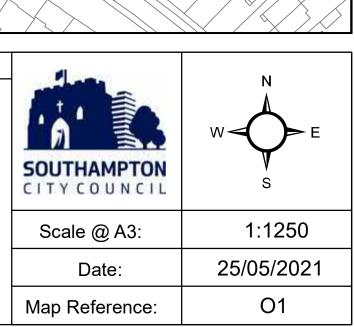






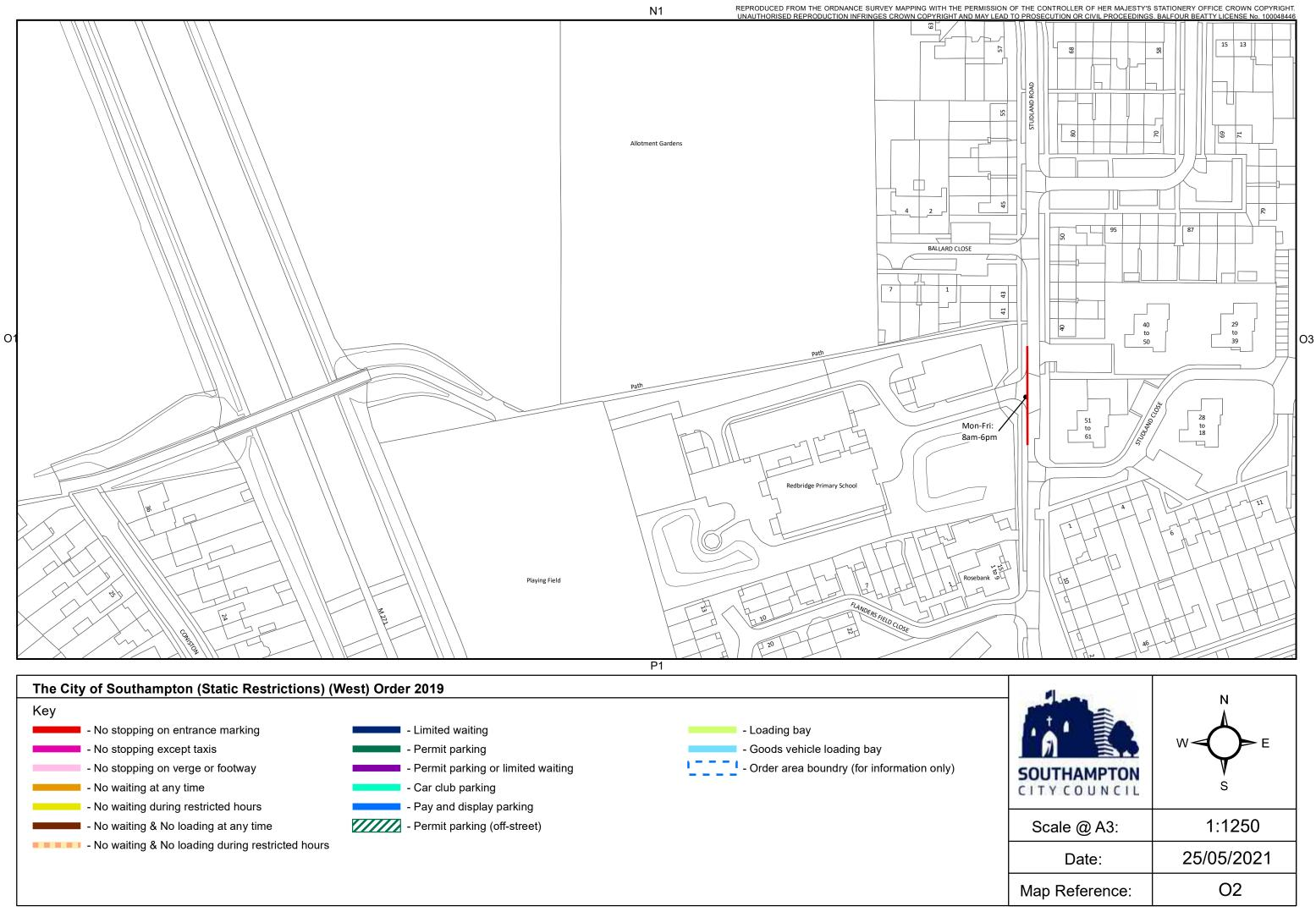


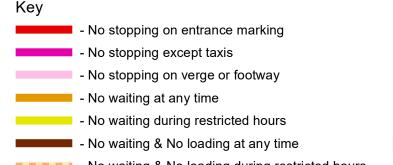


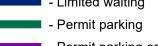


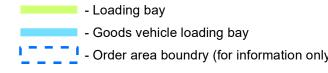
02

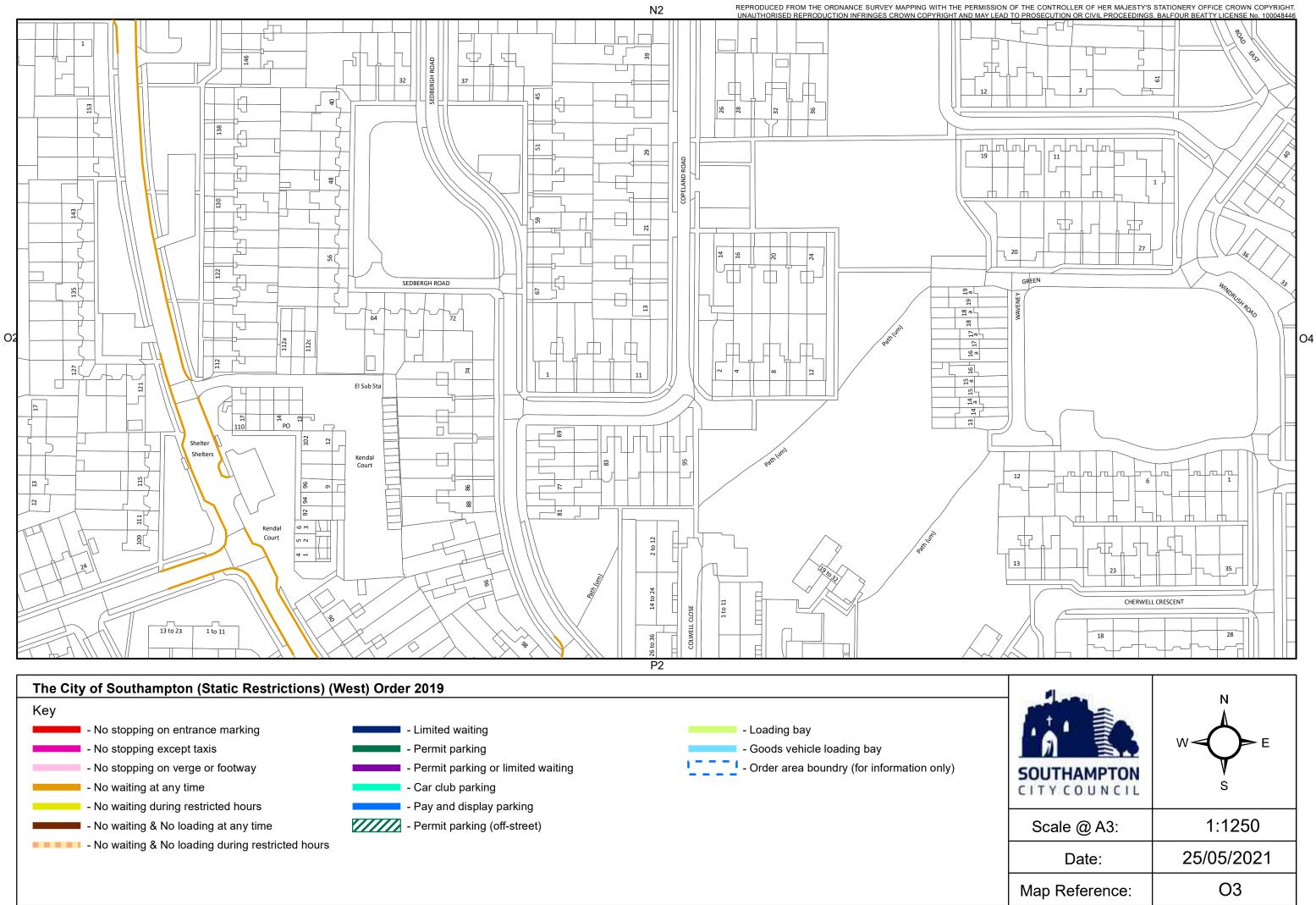
REPRODUCED FROM THE ORDNANCE SURVEY MAPPING WITH THE PERMISSION OF THE CONTROLLER OF HER MAJESTY'S STATIONERY OFFICE CROWN COPYRIGHT. UNAUTHORISED REPRODUCTION INFRINGES CROWN COPYRIGHT AND MAY LEAD TO PROSECUTION OR CIVIL PROCEEDINGS. BALFOUR BEATTY LICENSE No. 100048446

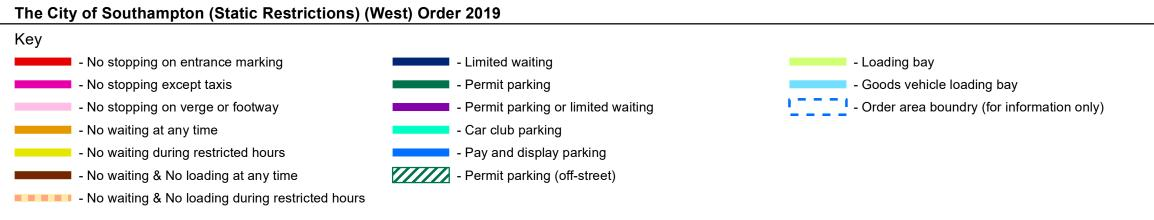


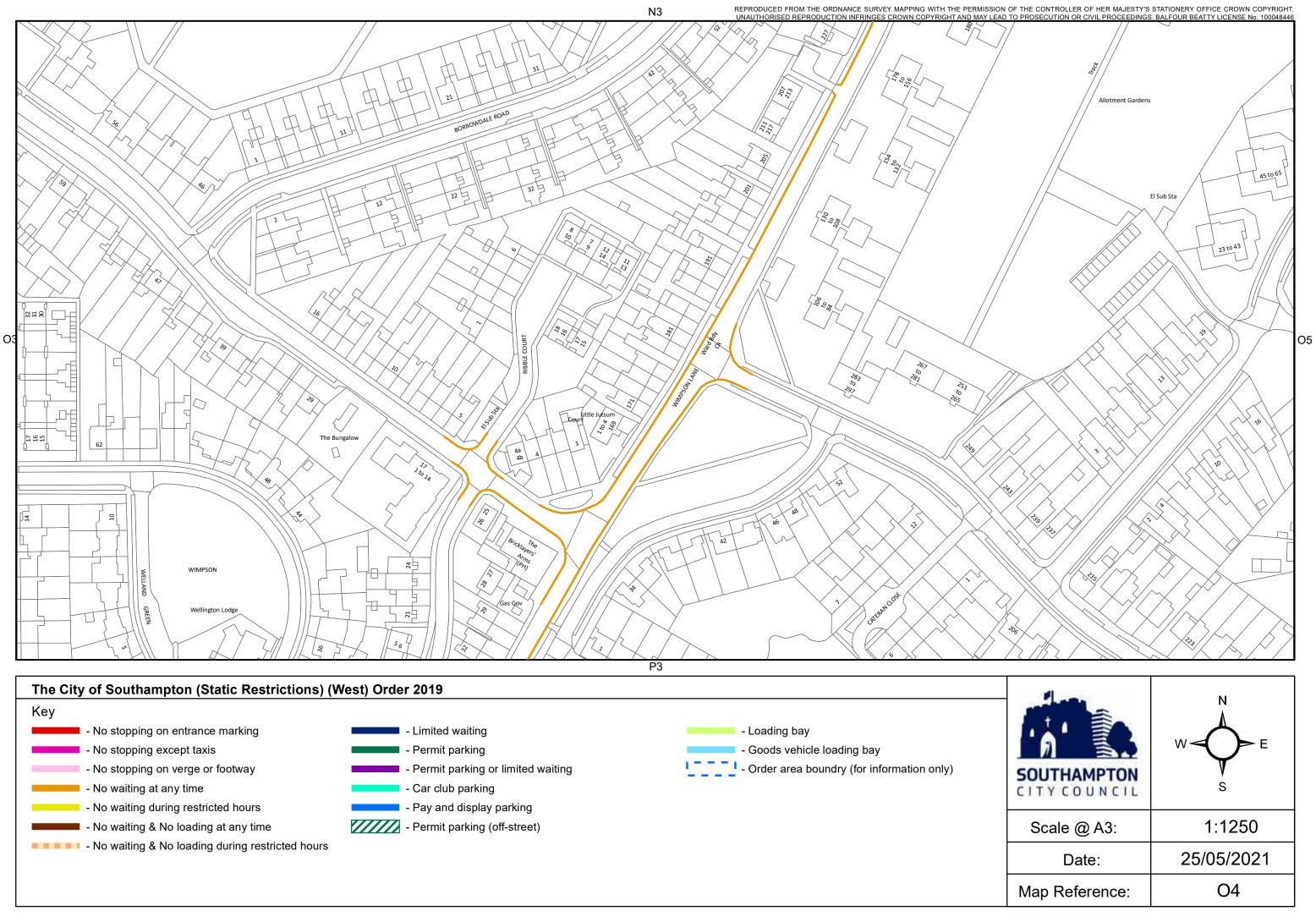




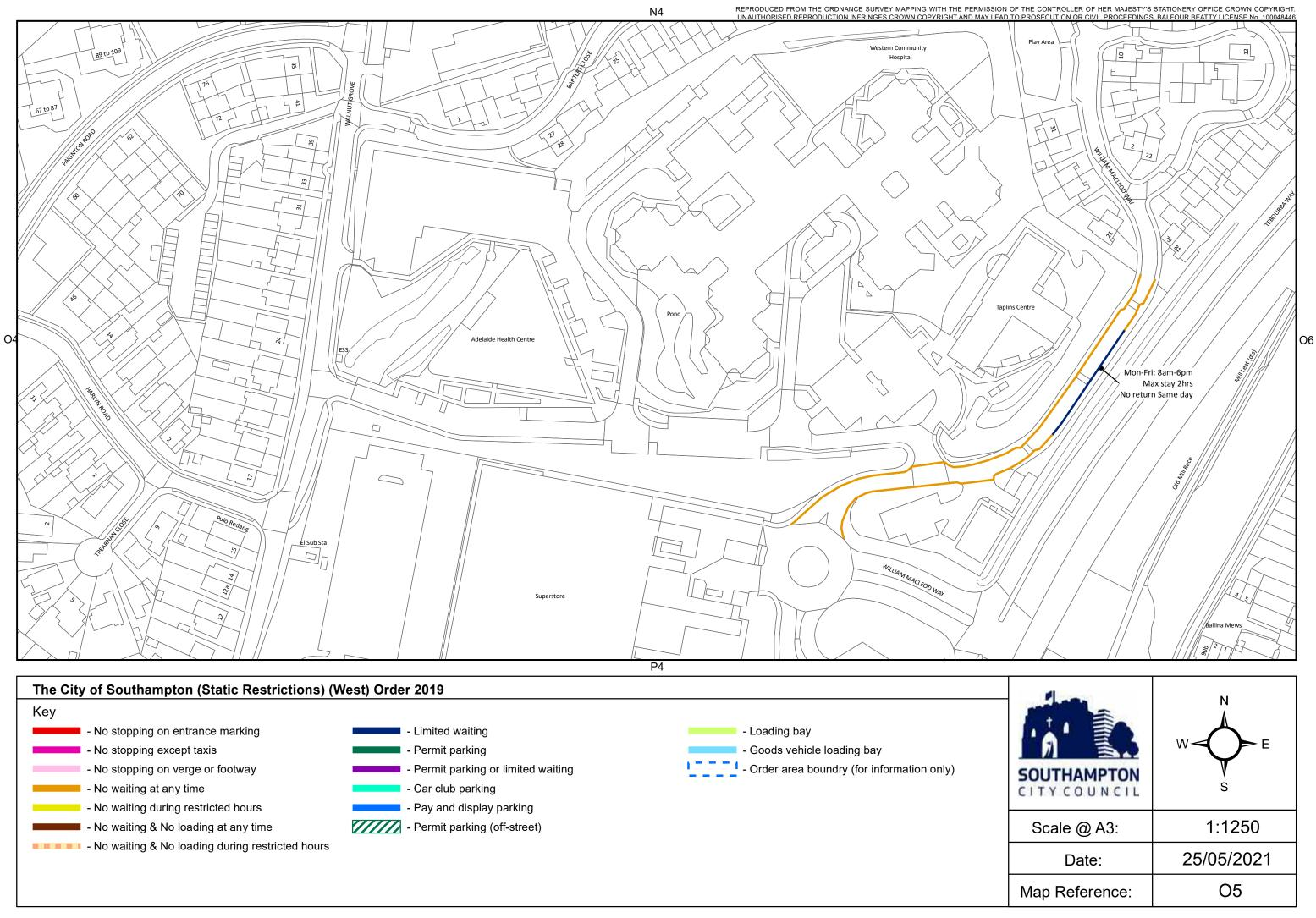




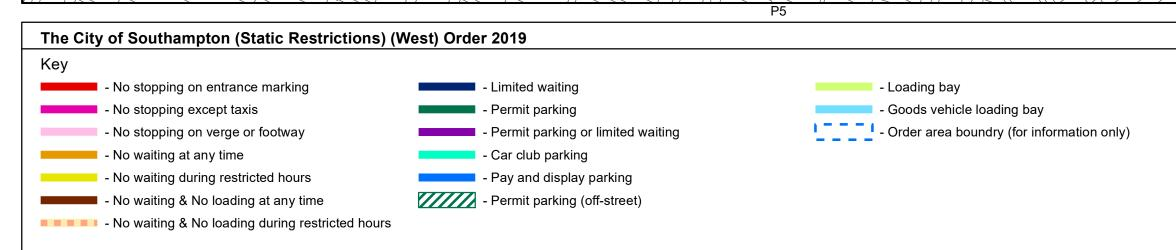


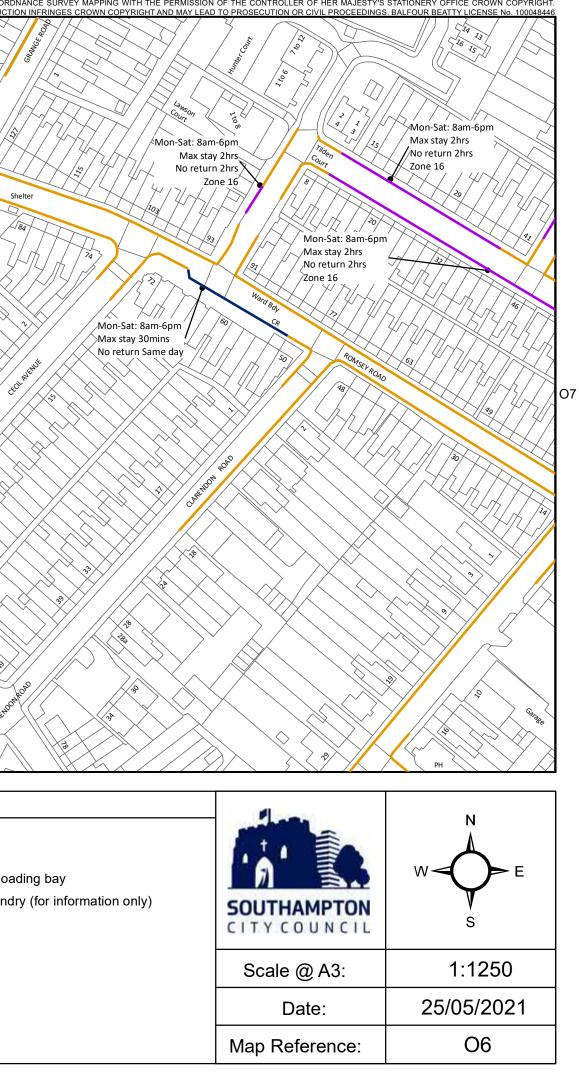


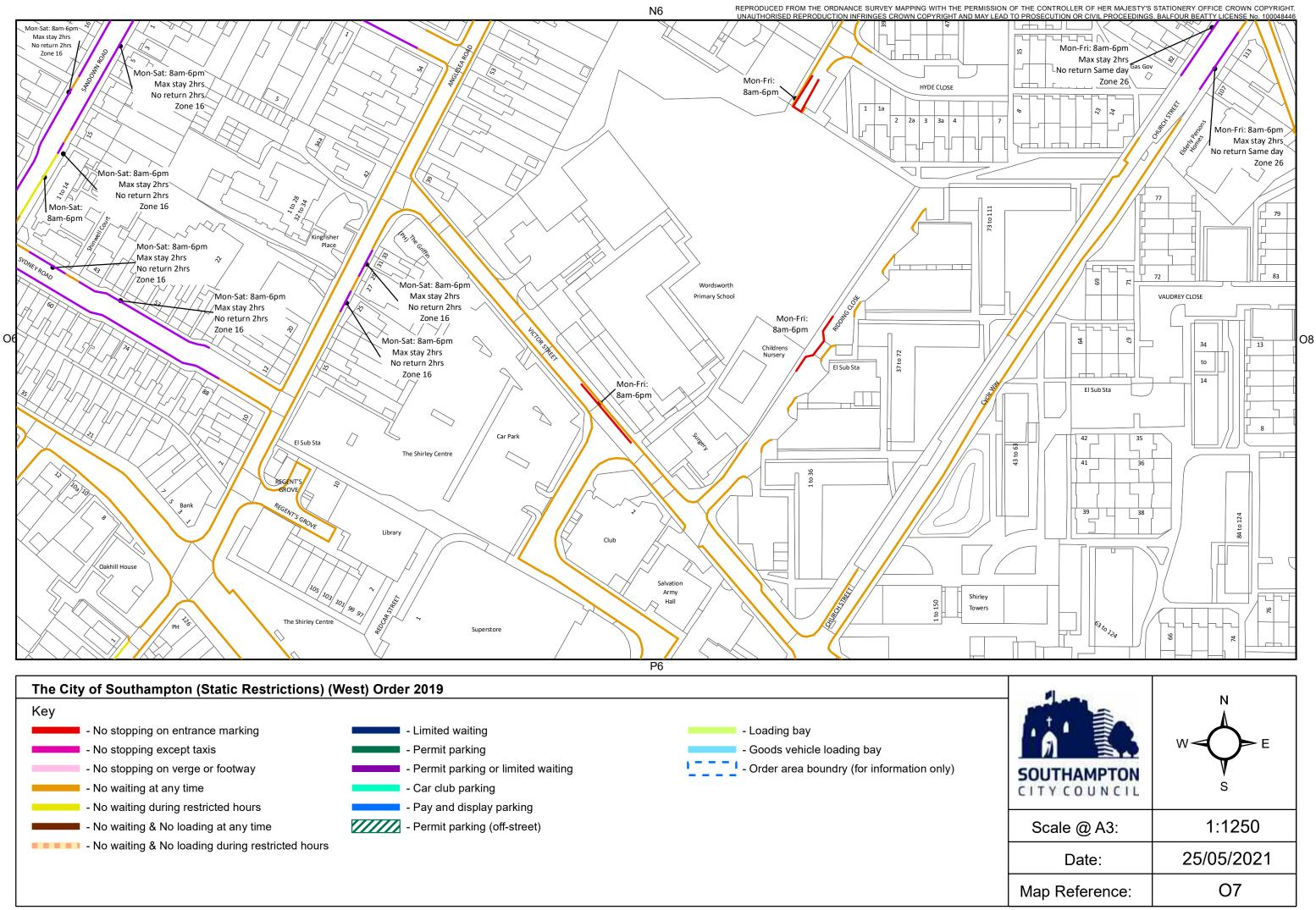


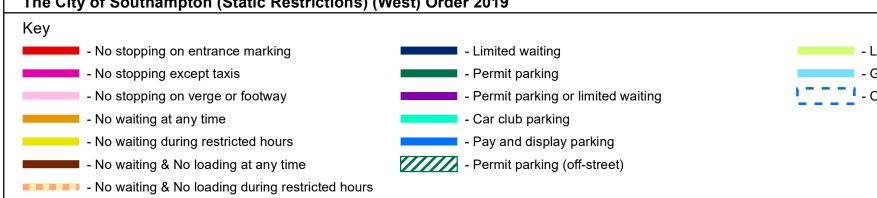


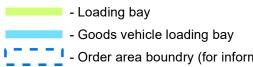


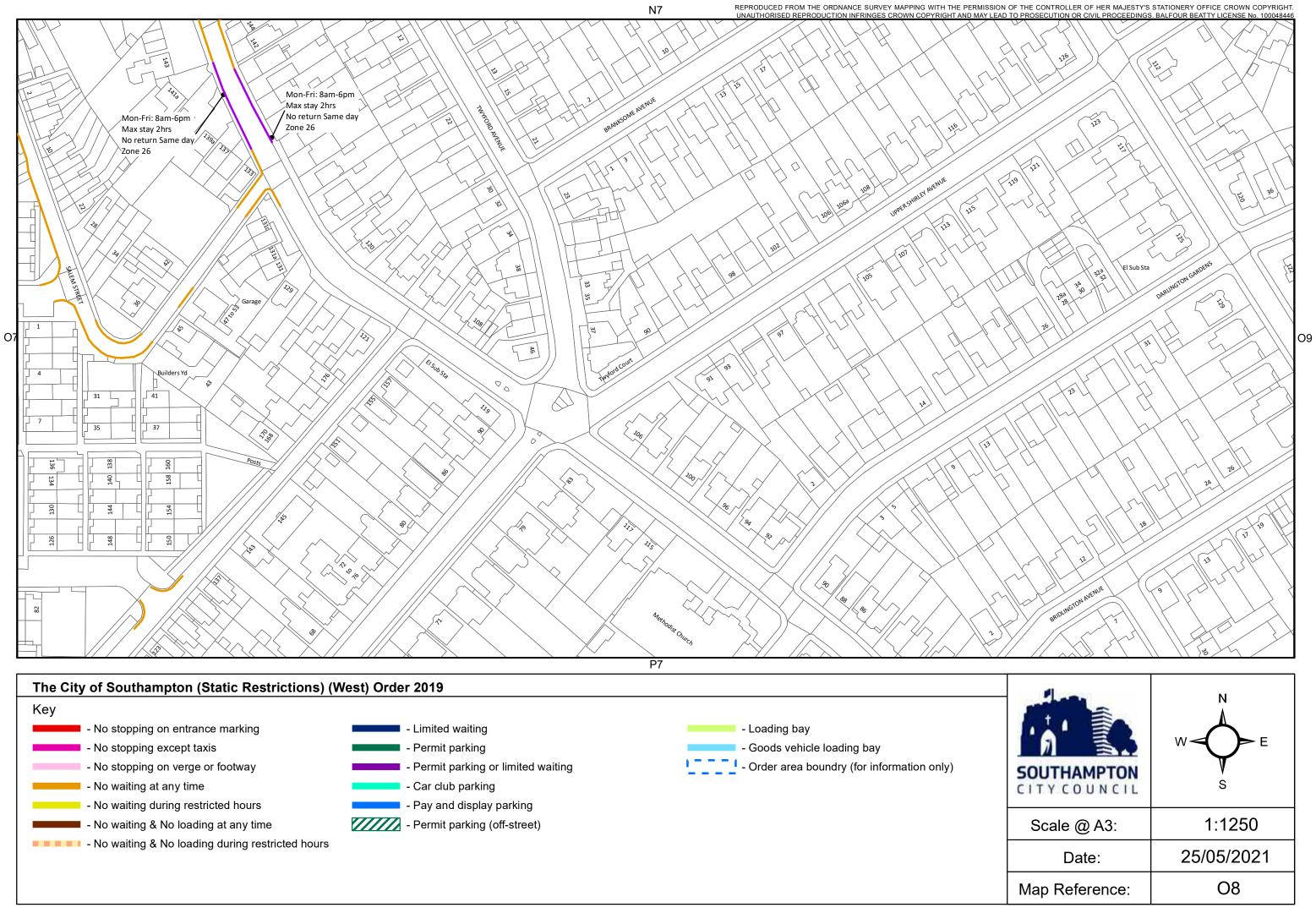


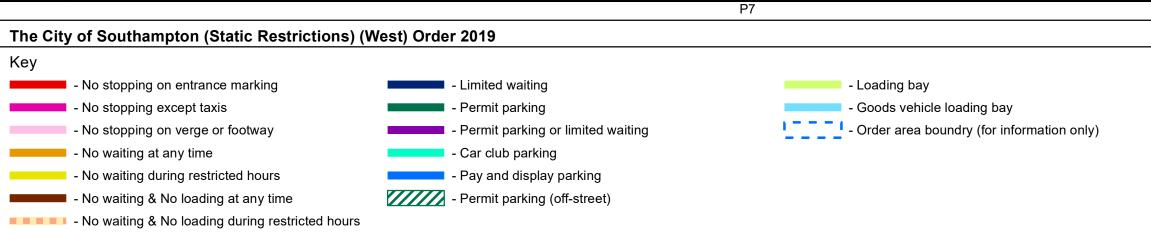


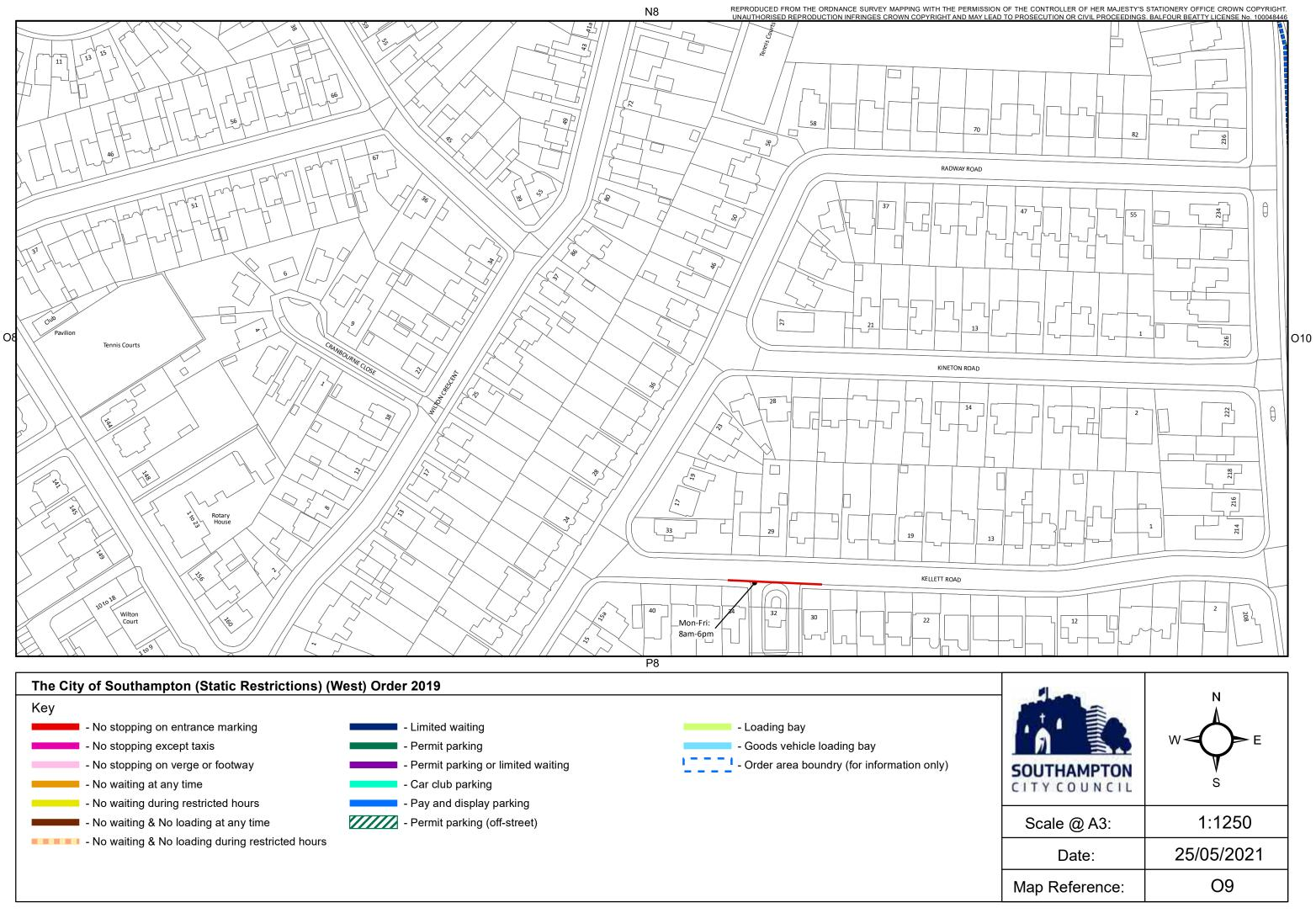


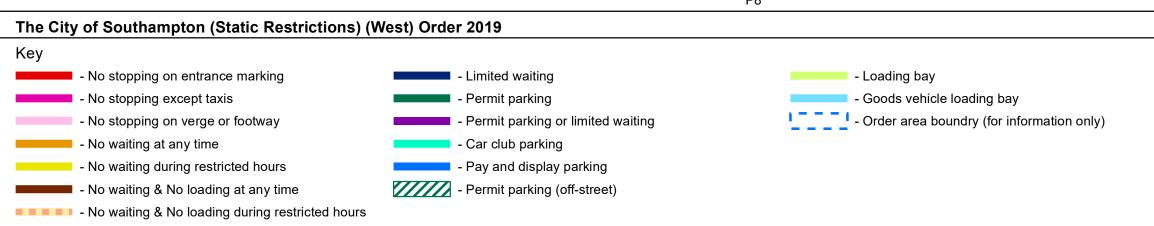


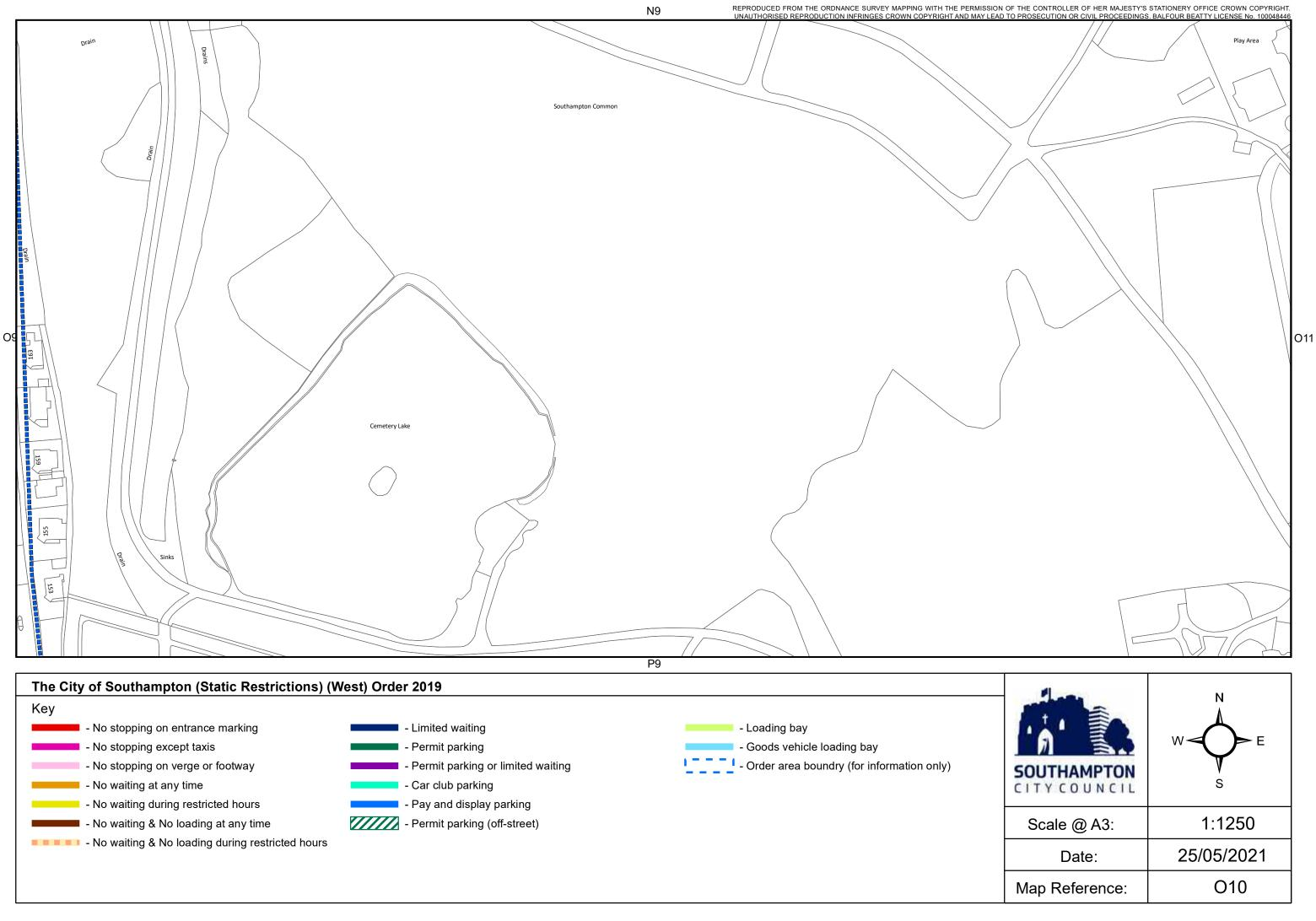


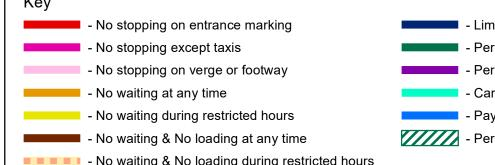




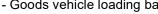




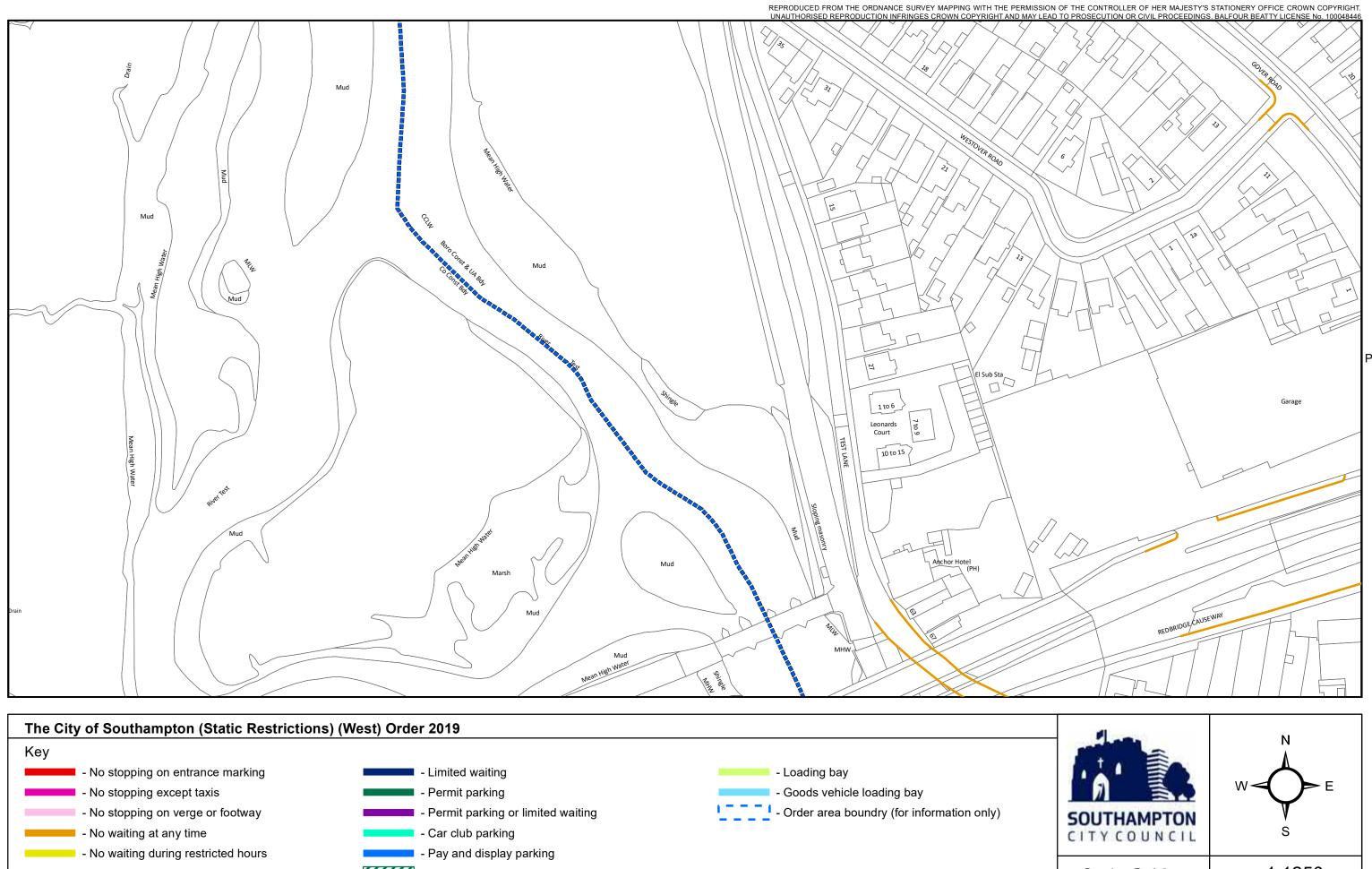


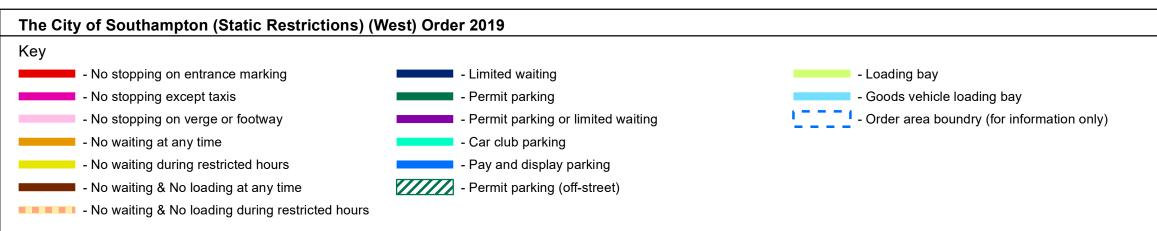




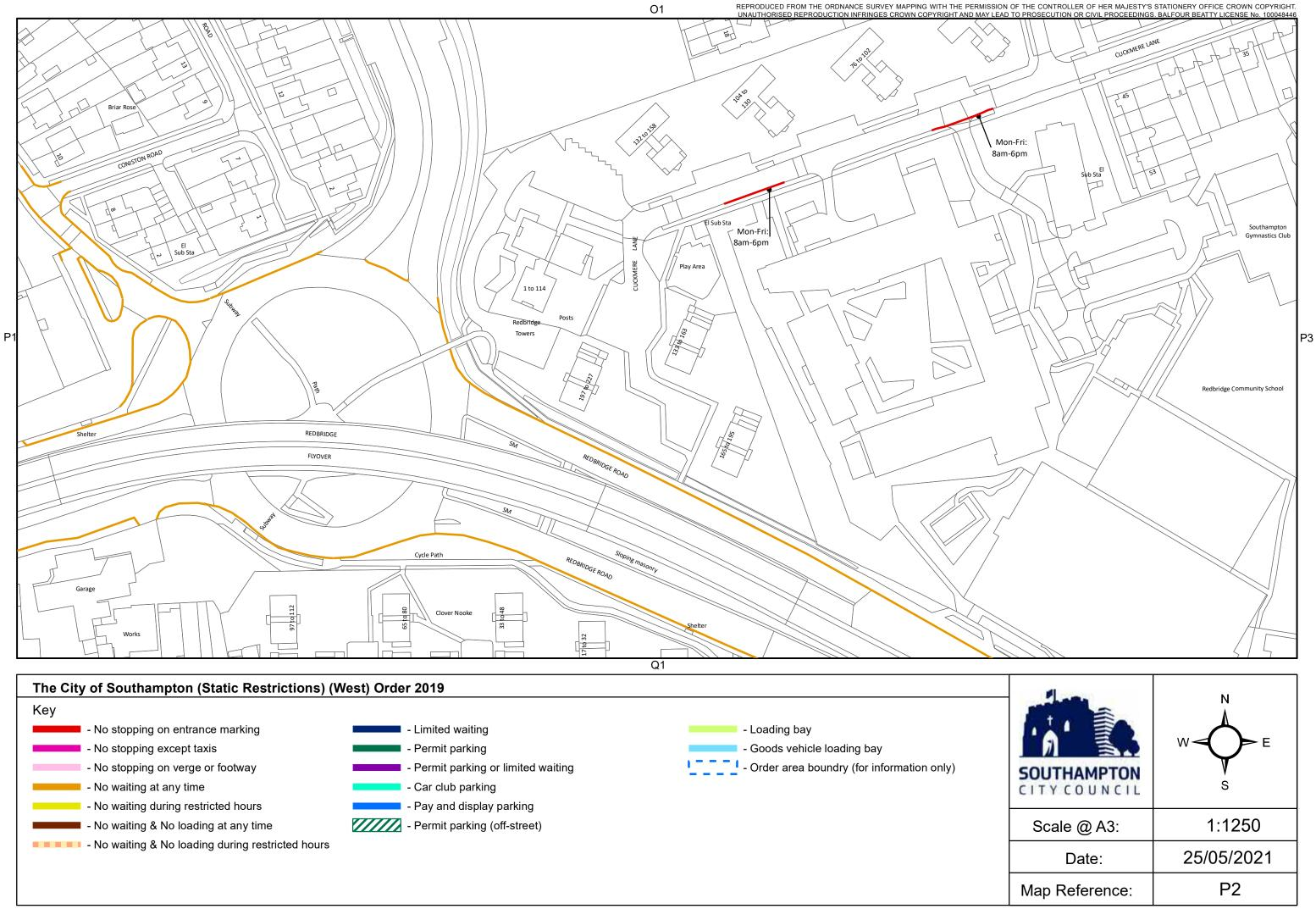


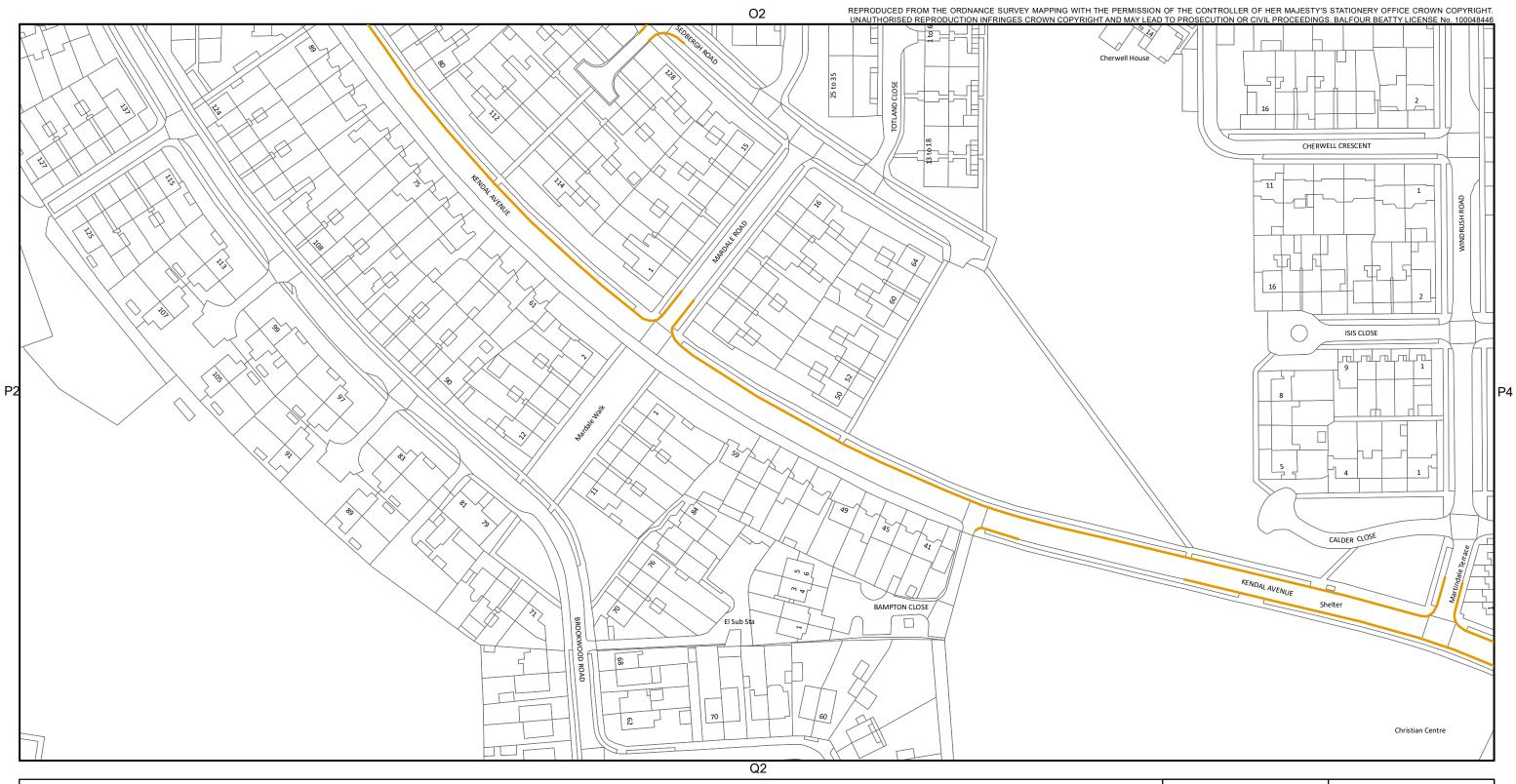


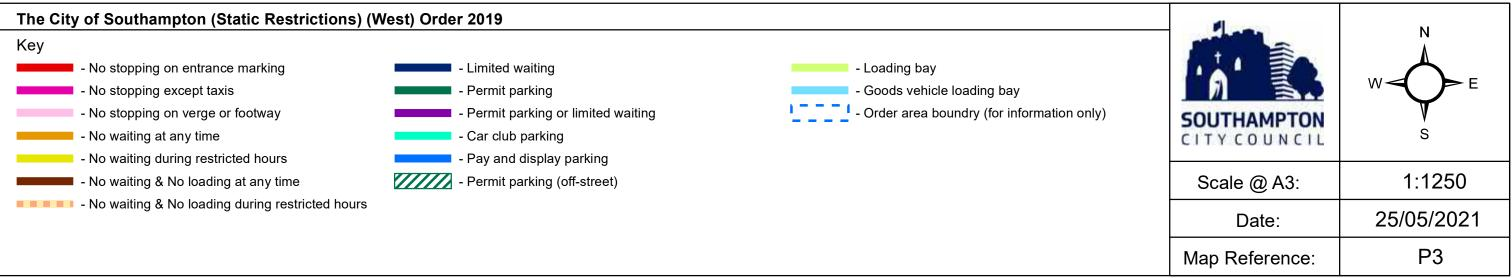


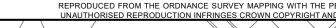


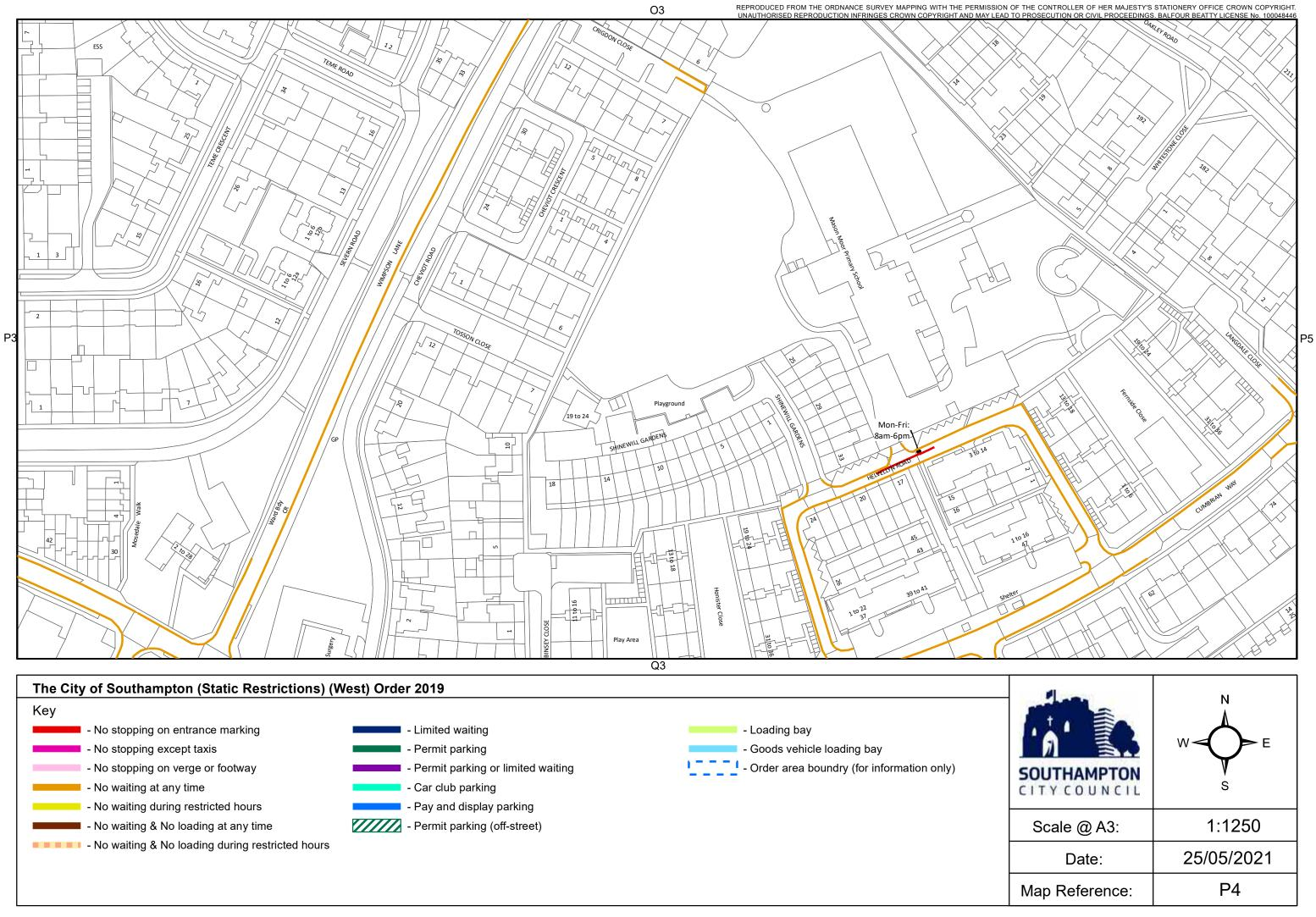


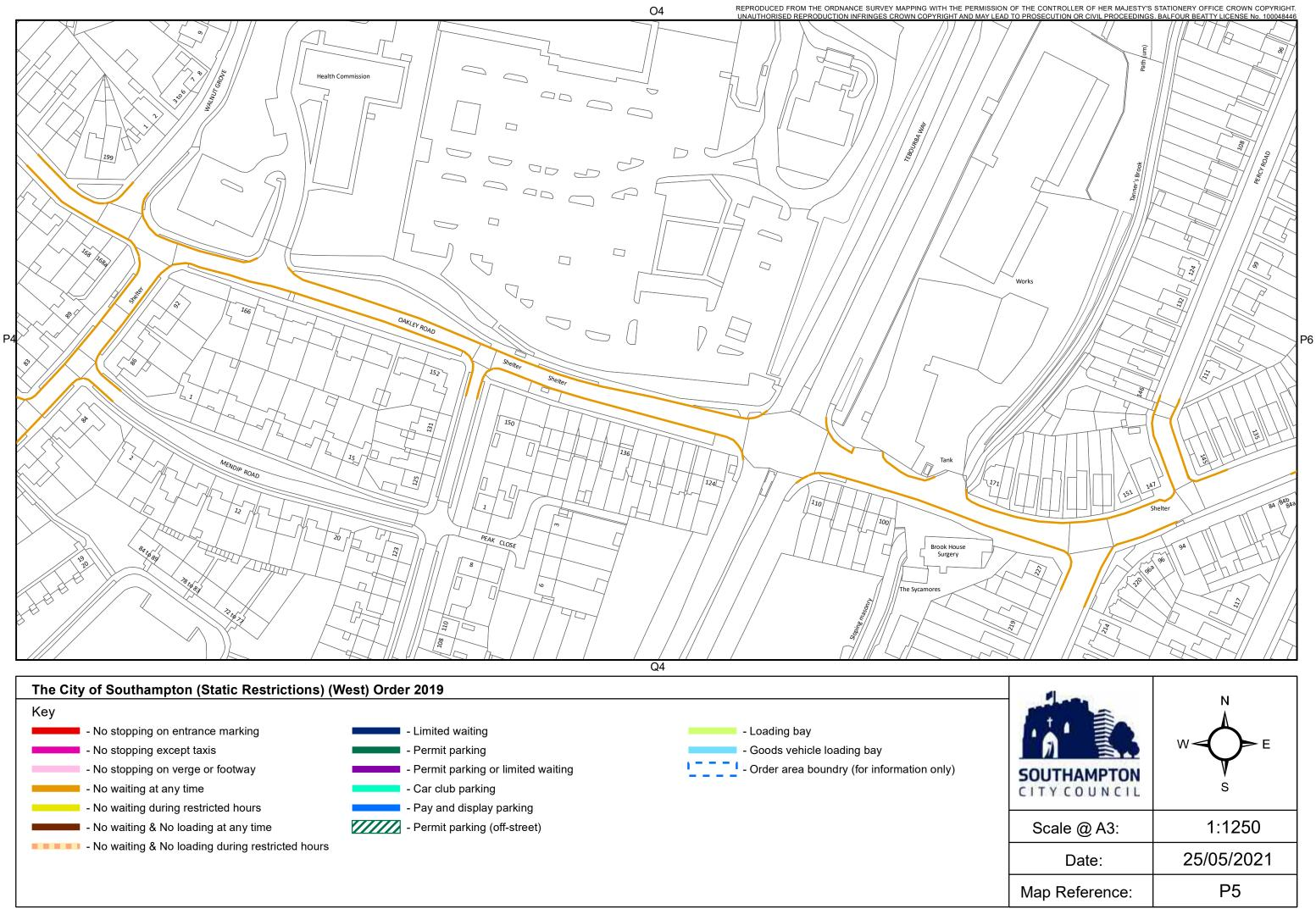


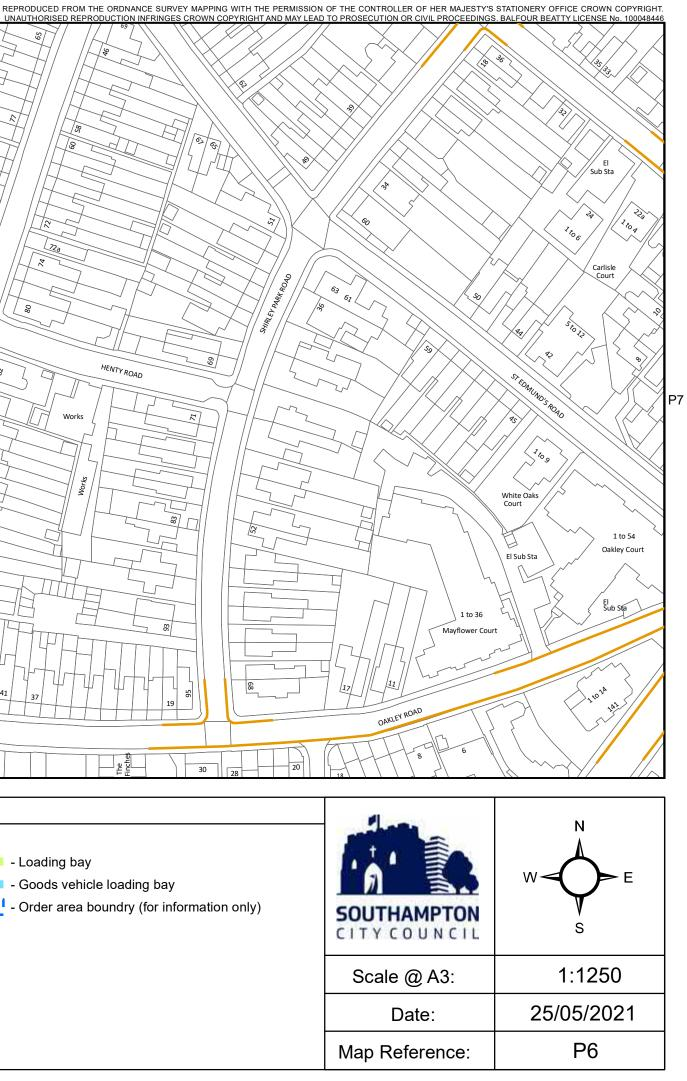


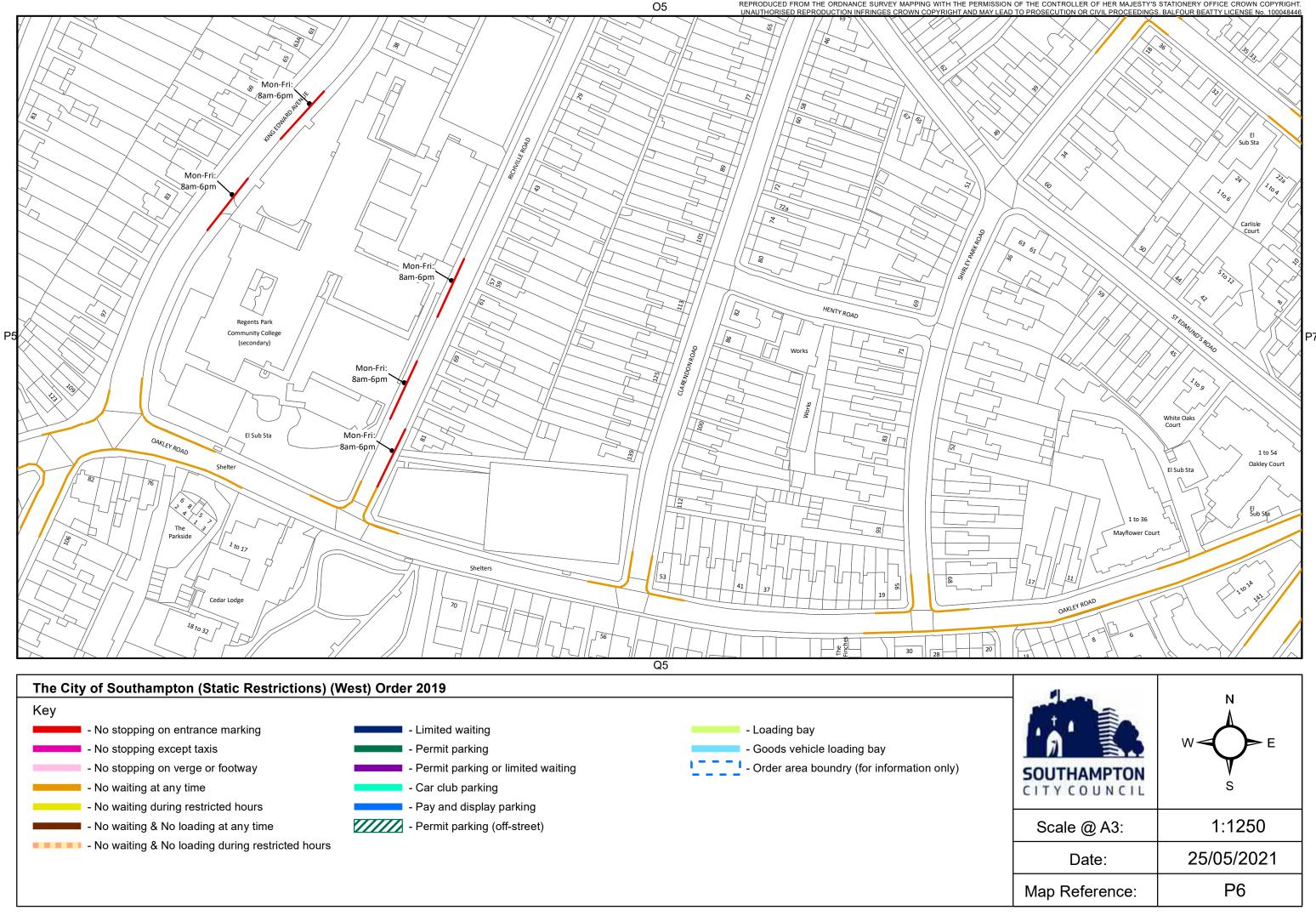


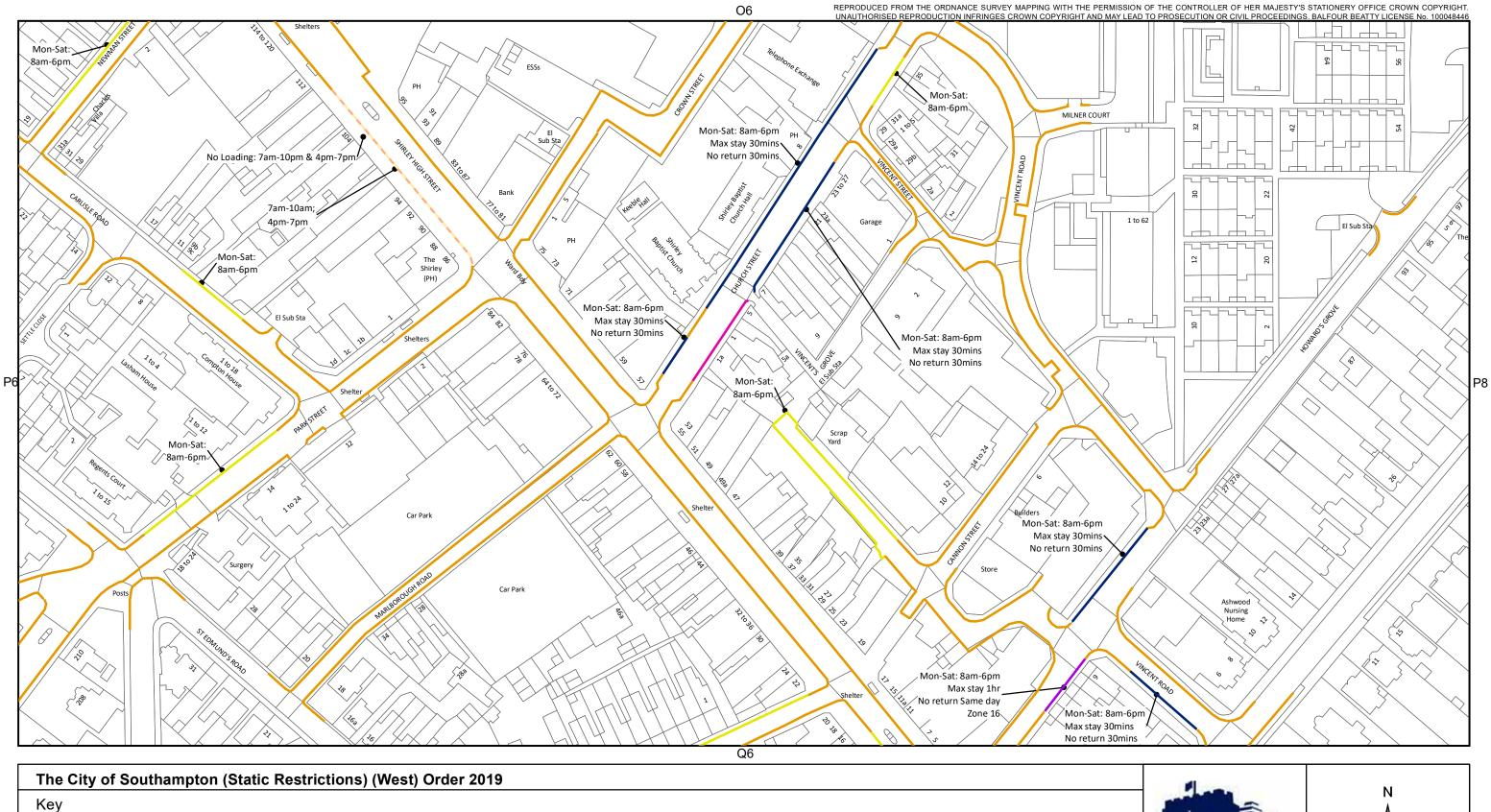


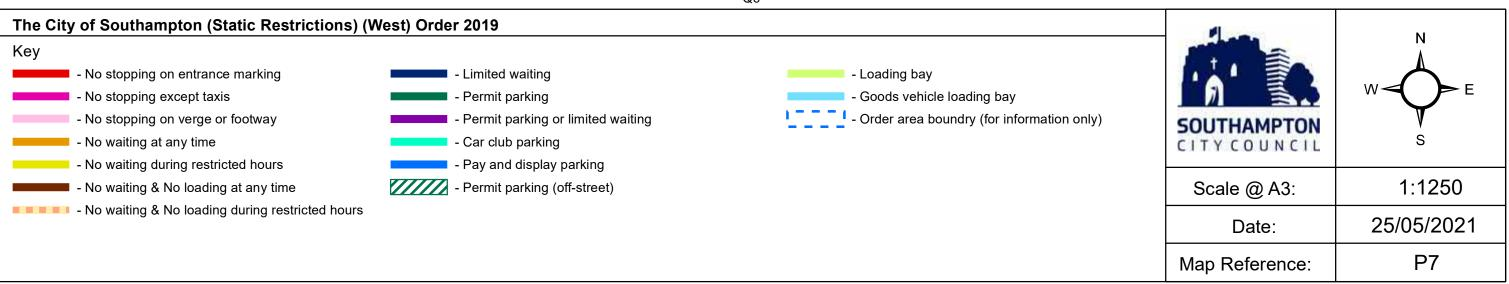


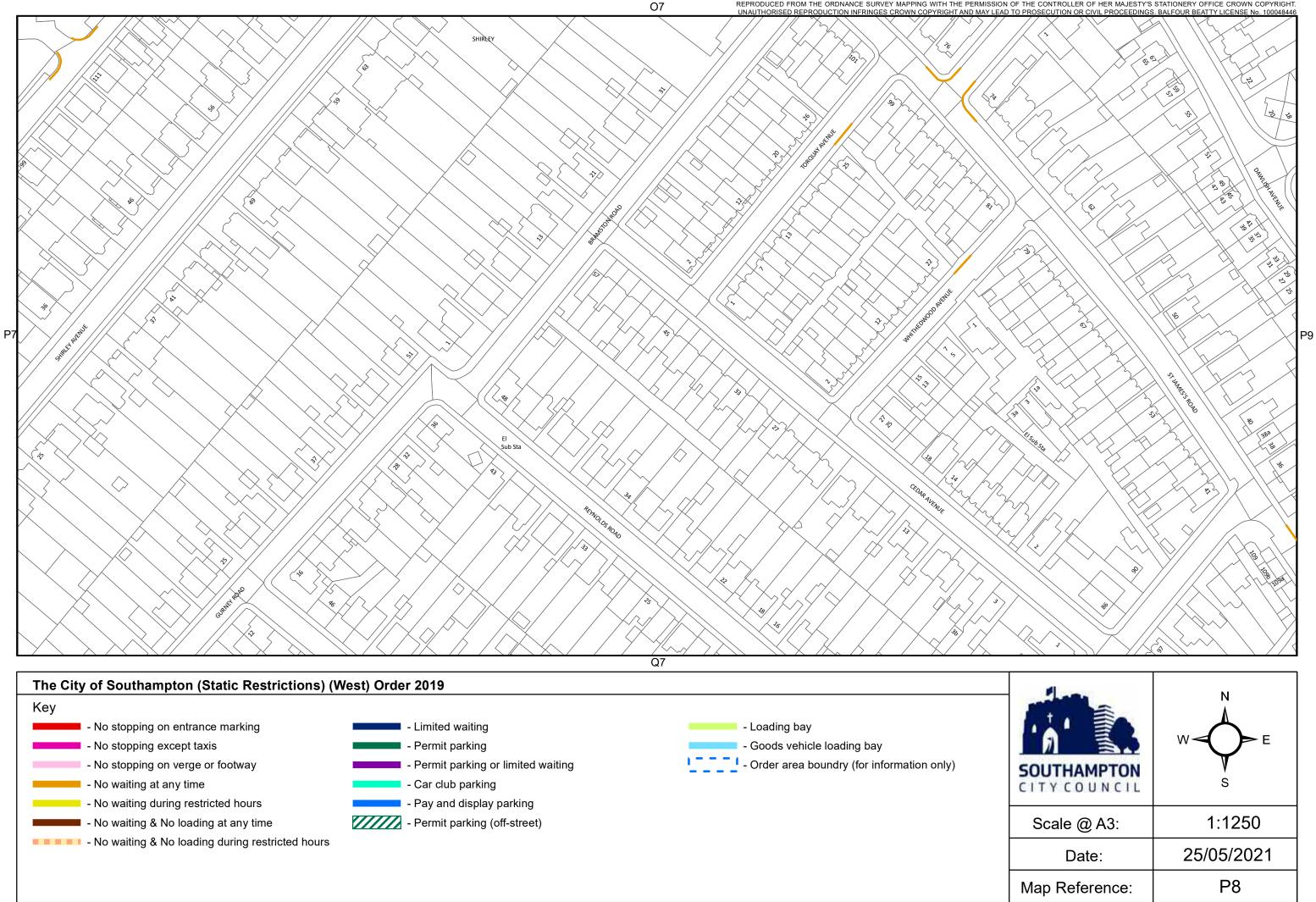




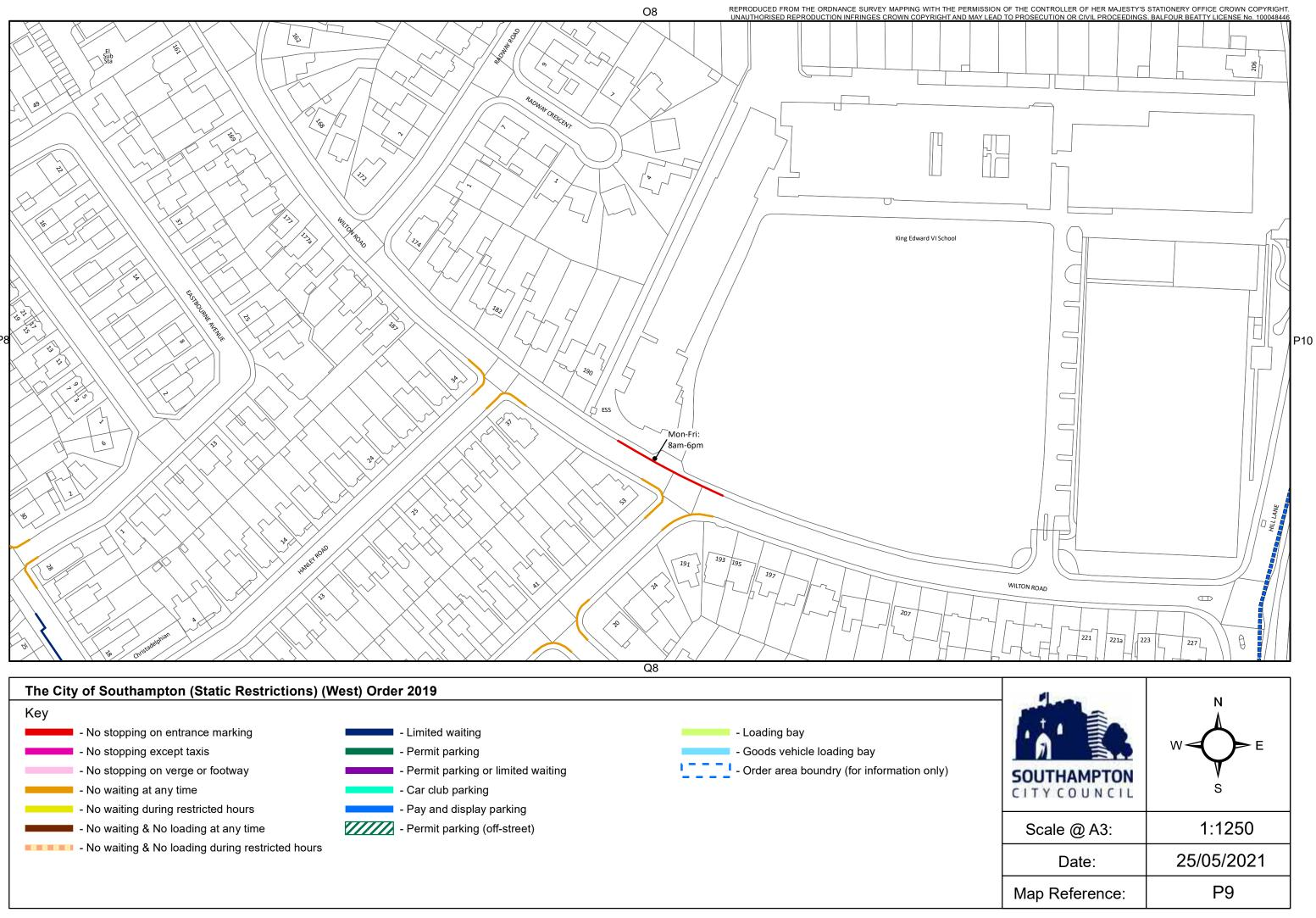


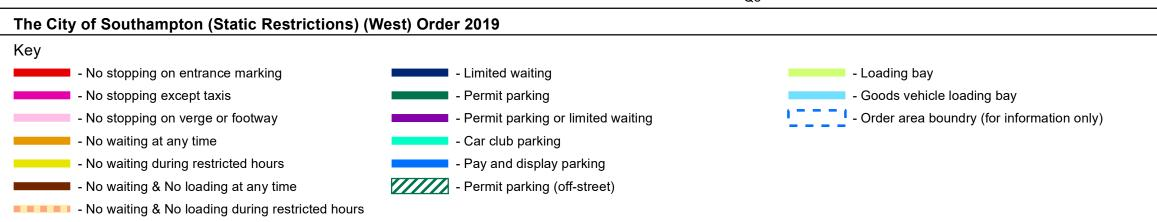


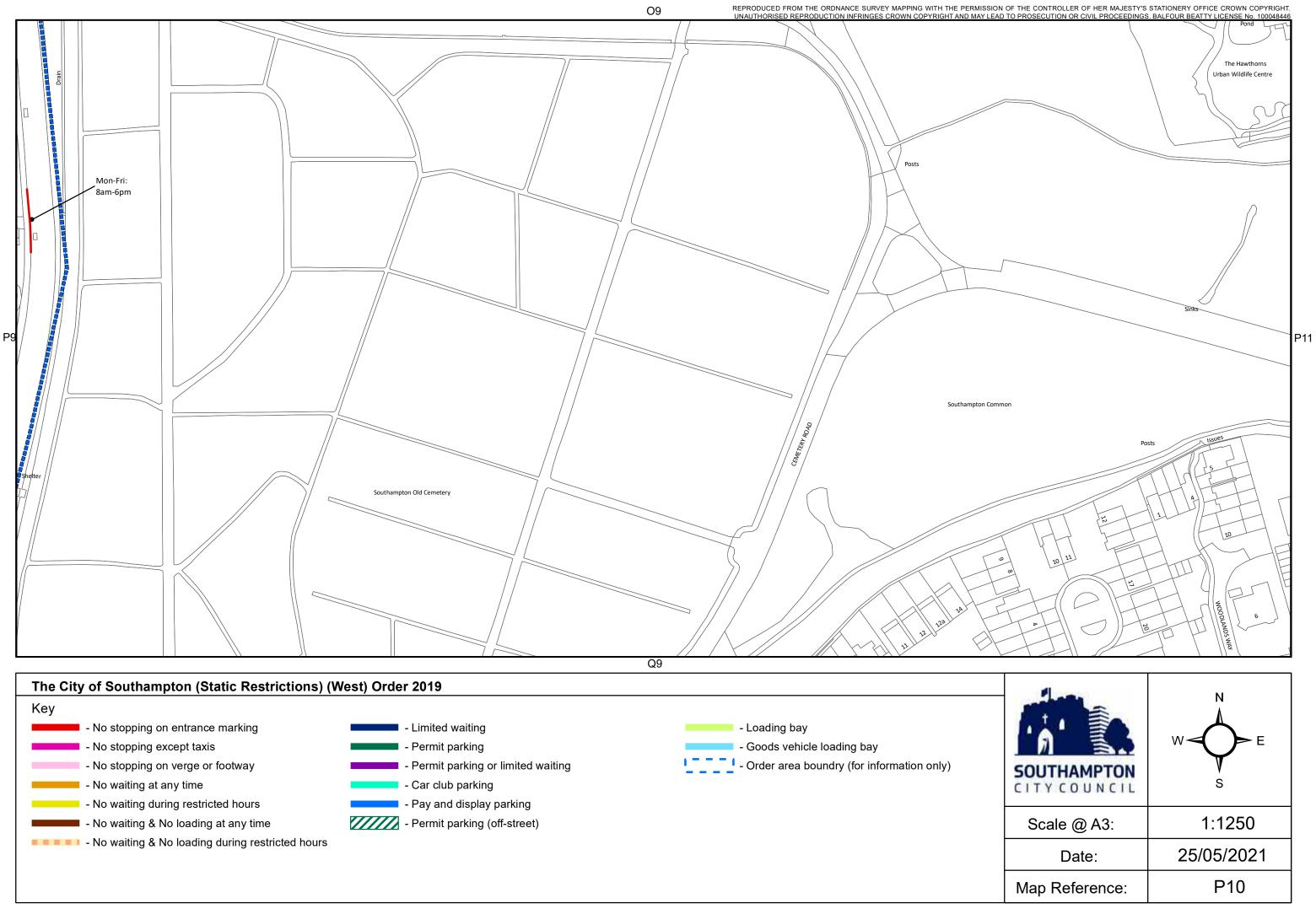


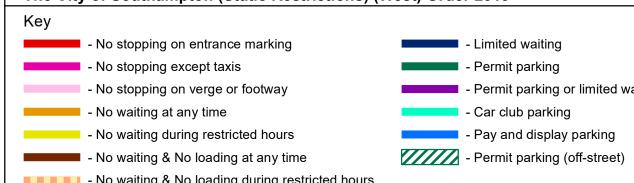


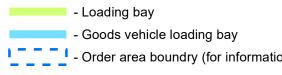


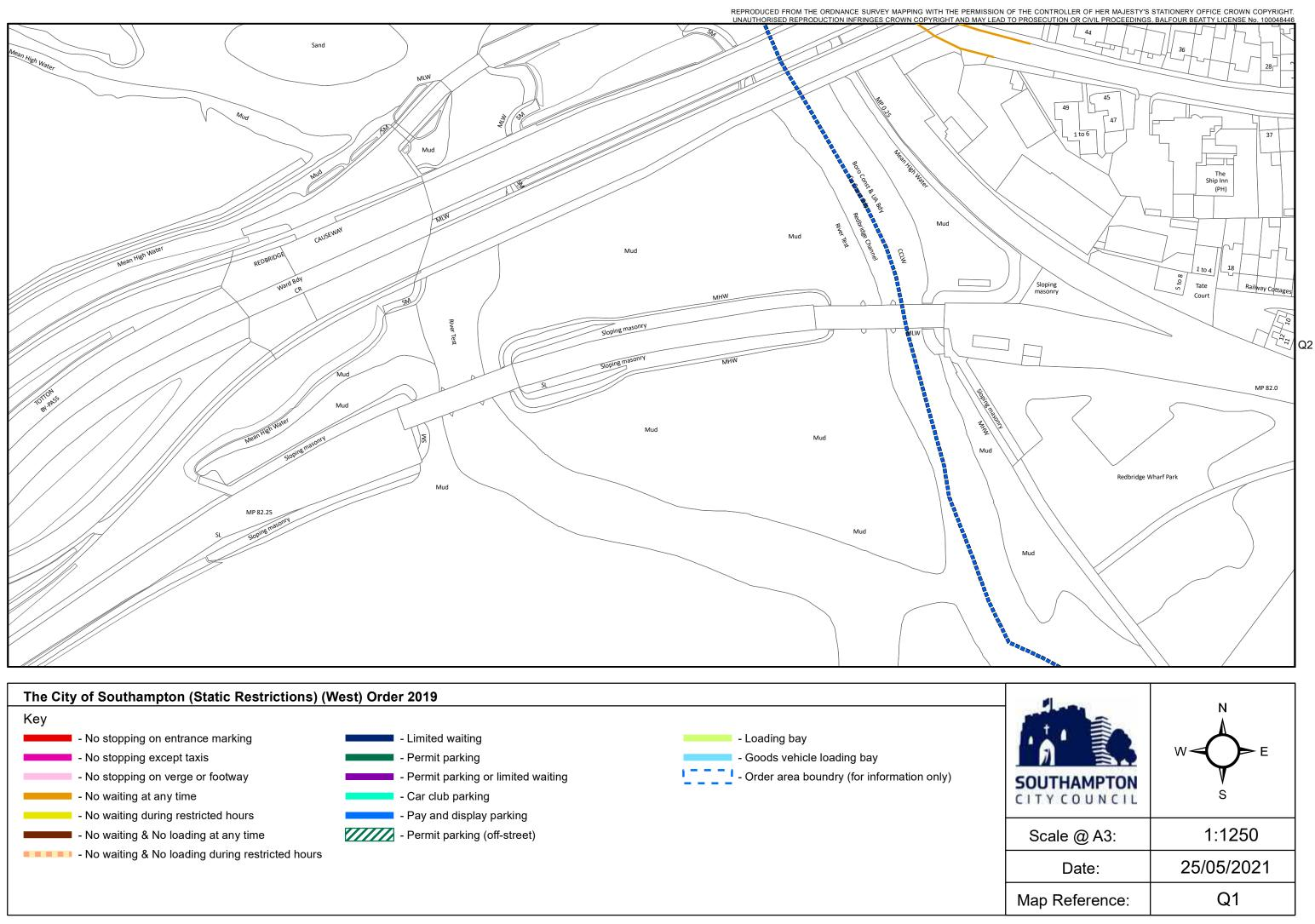


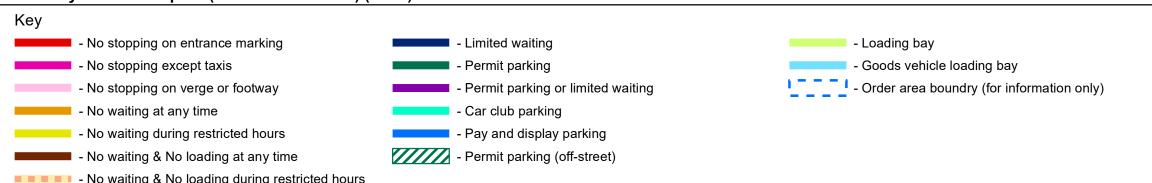


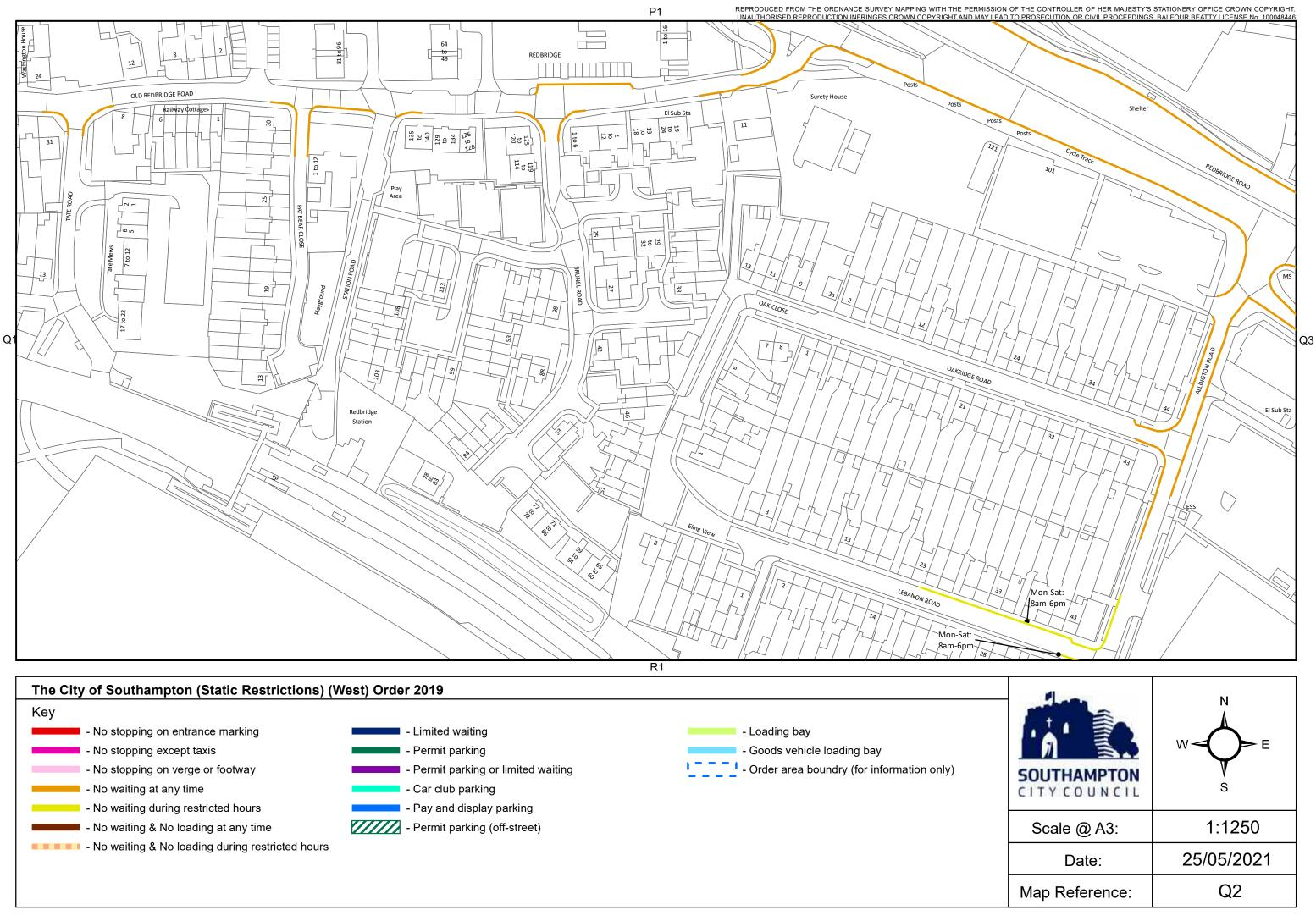


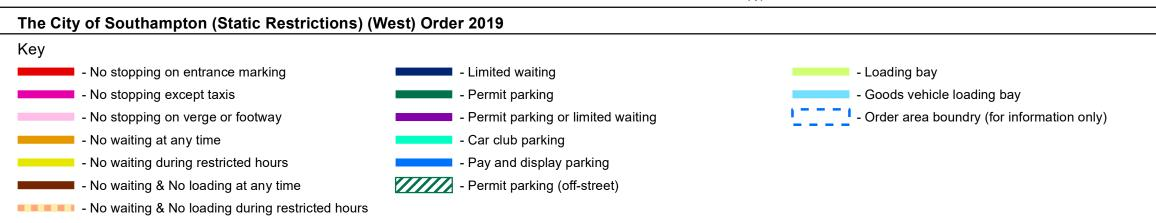


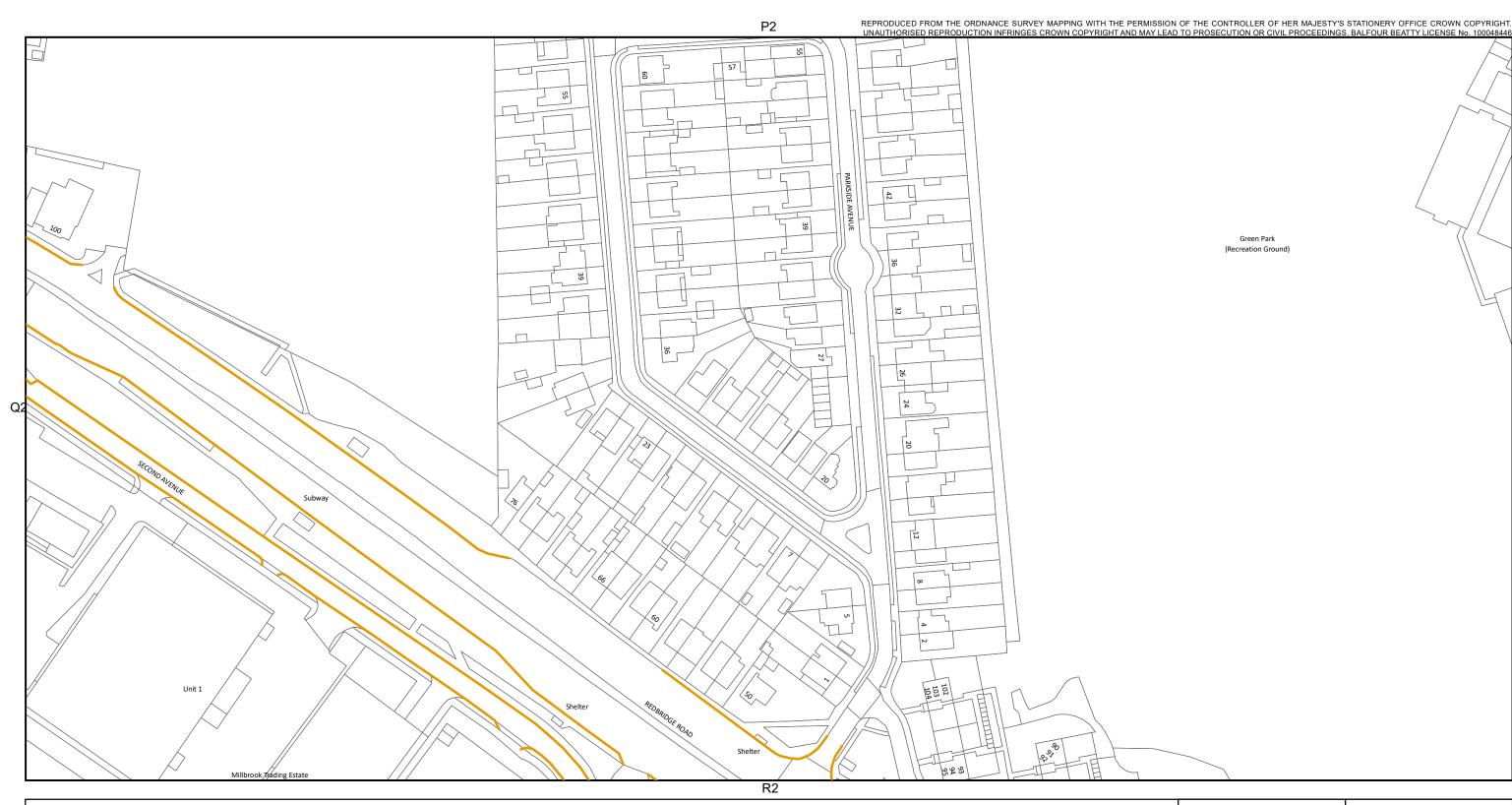












The City of Southampton (Static Restrictions) (West) Order 2019



- Loading bay



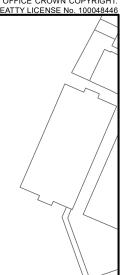
- Goods vehicle loading bay

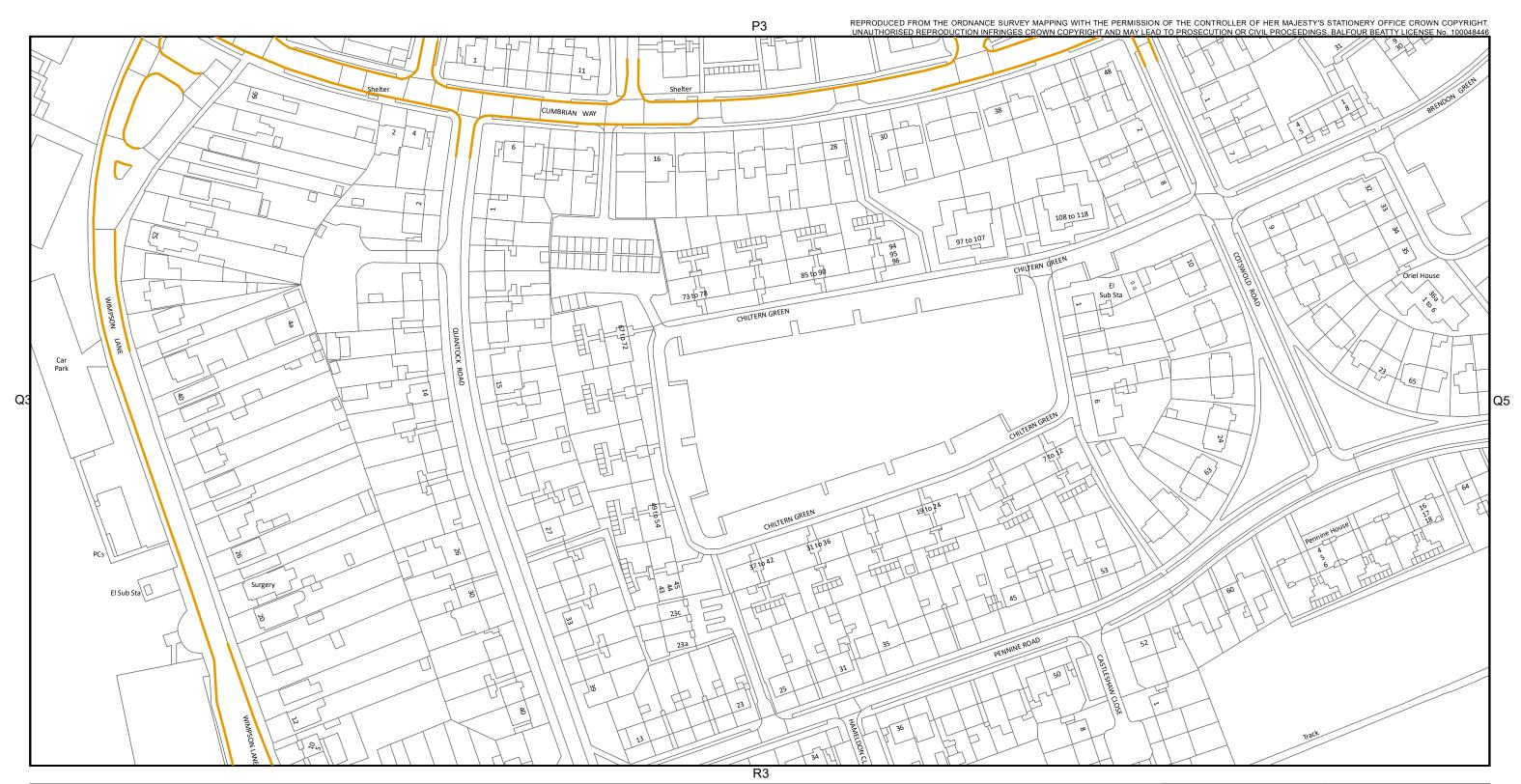
Green Park

(Recreation Ground)

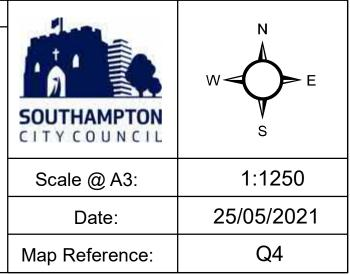
Ν Ŵ SOUTHAMPTON S CITYCOUNCIL 1:1250 Scale @ A3: 25/05/2021 Date: Q3 Map Reference:

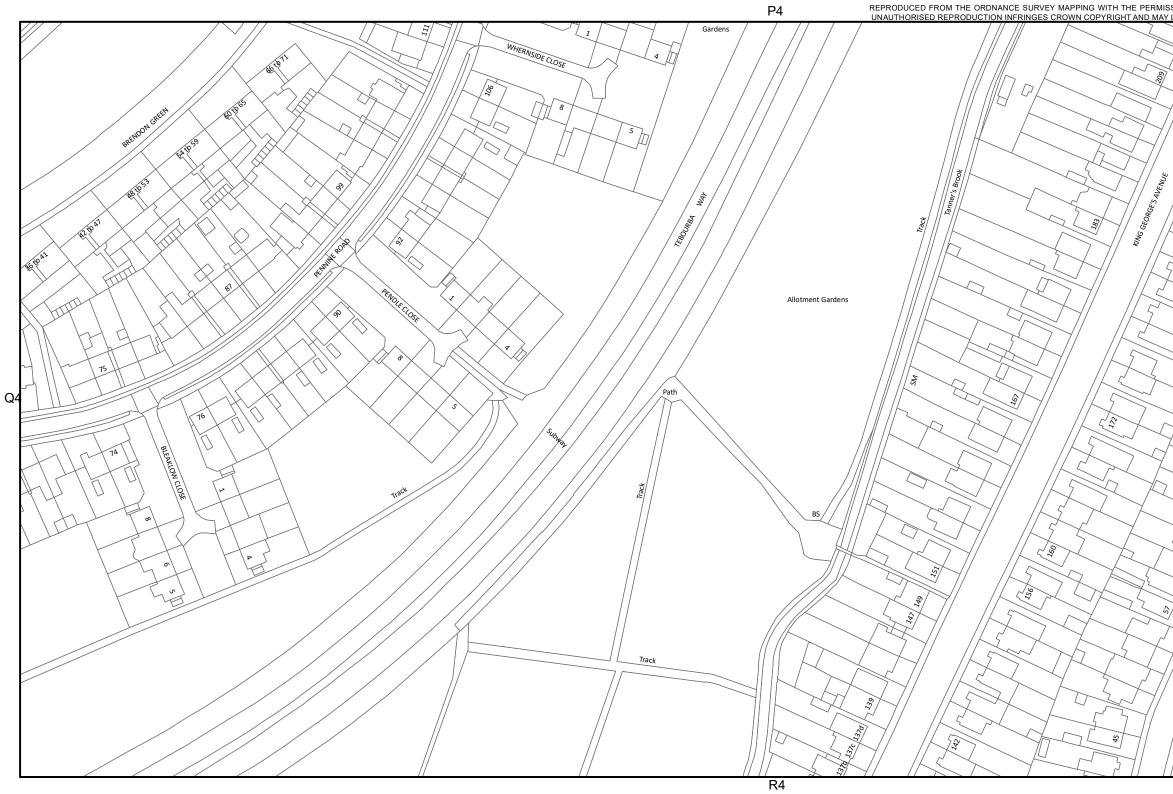
Q4

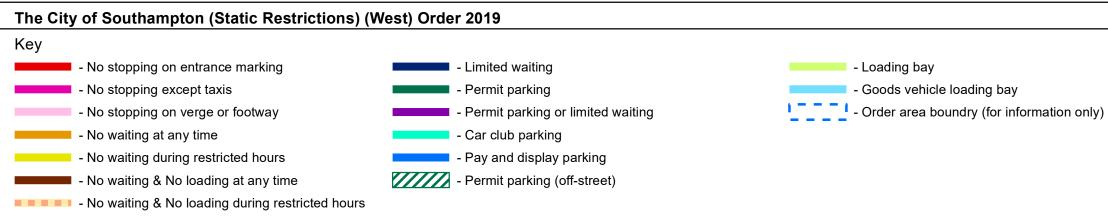


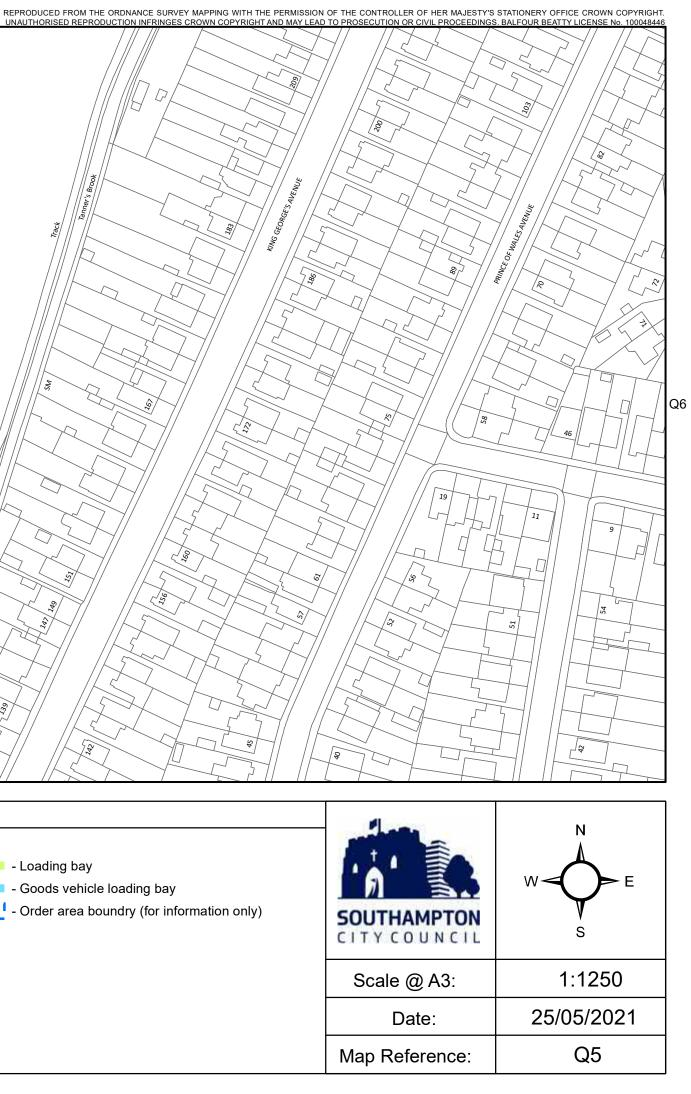


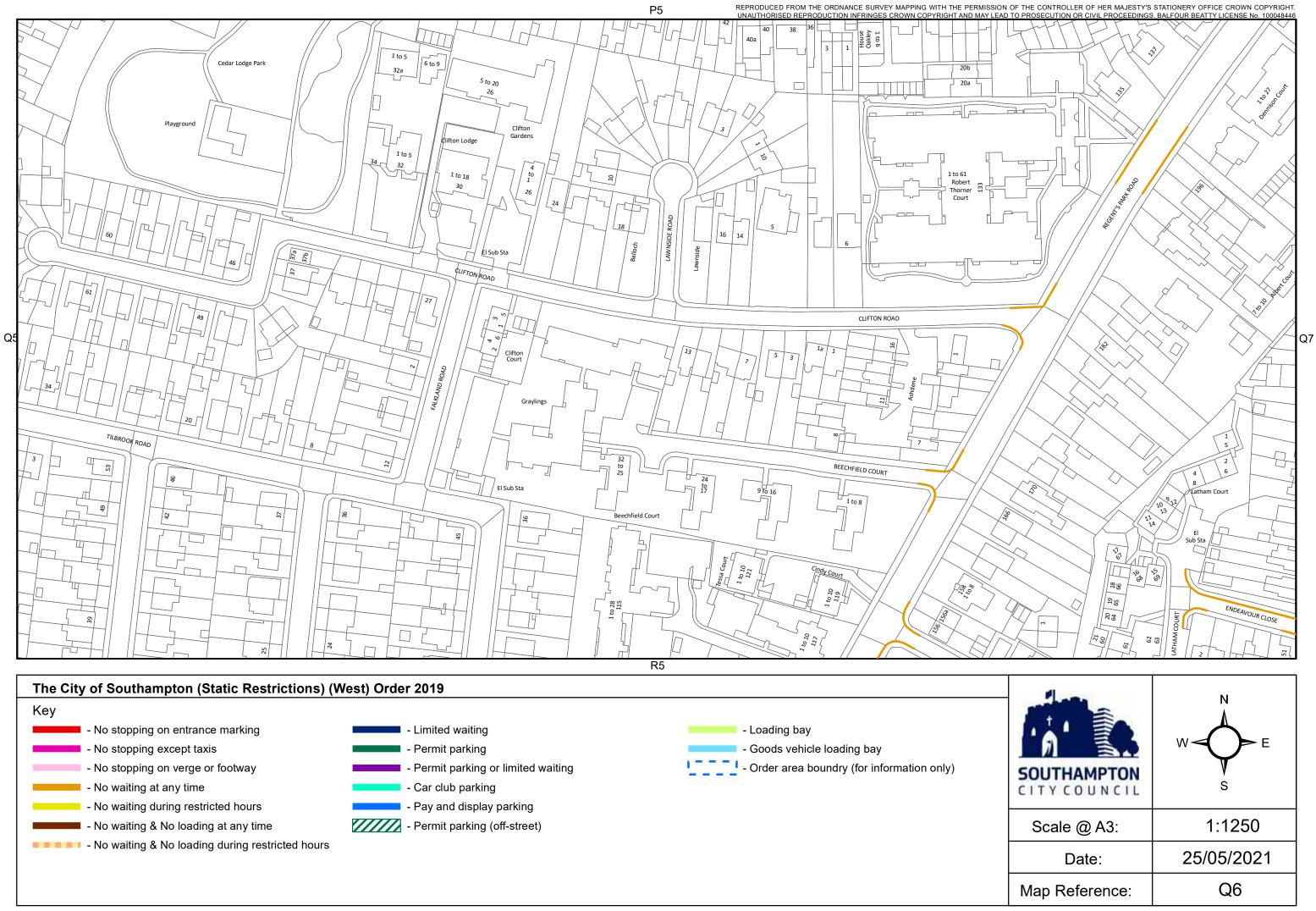


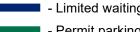


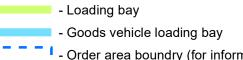


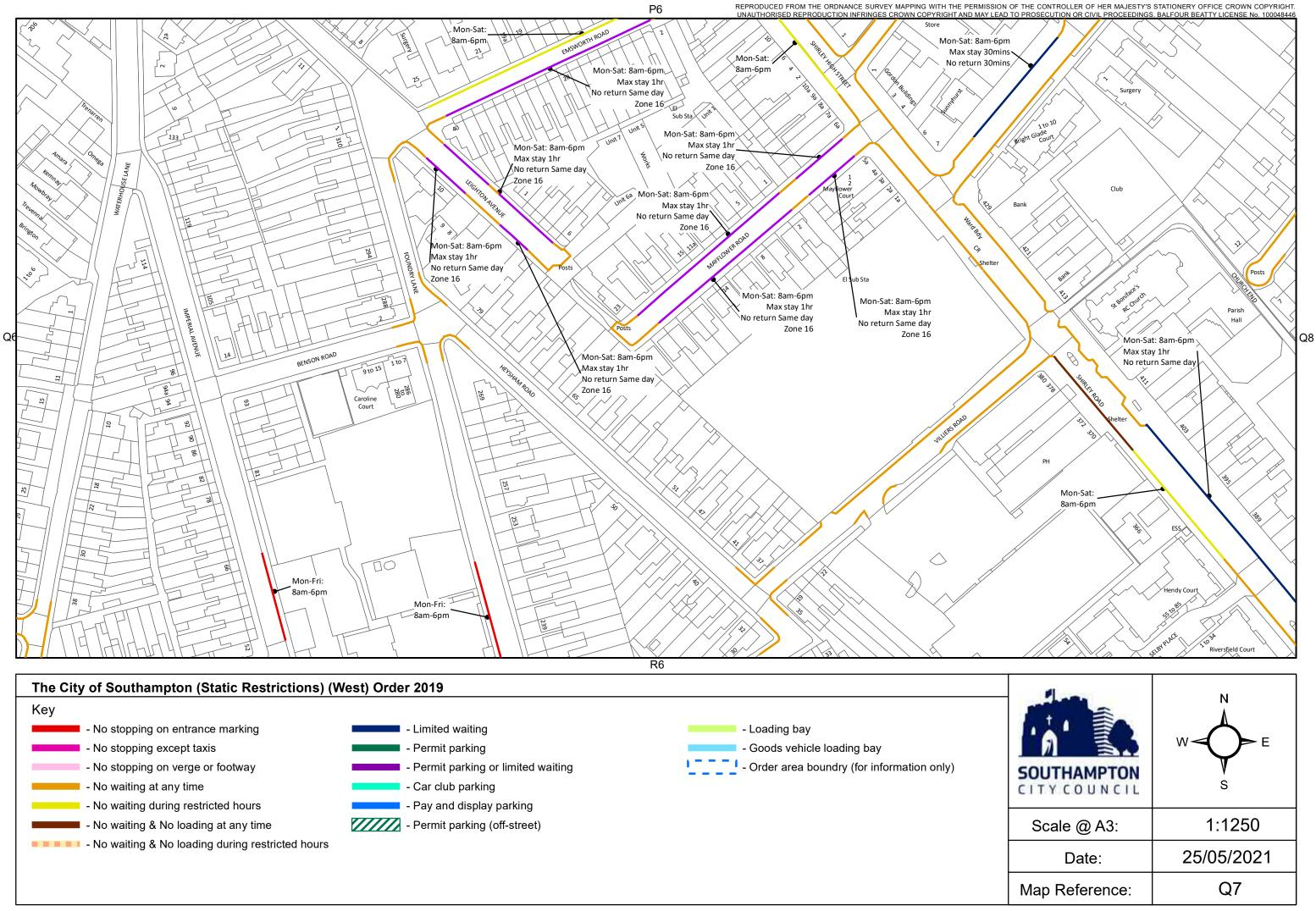


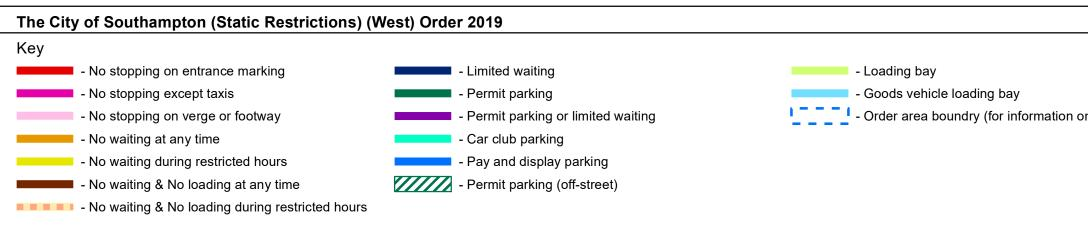


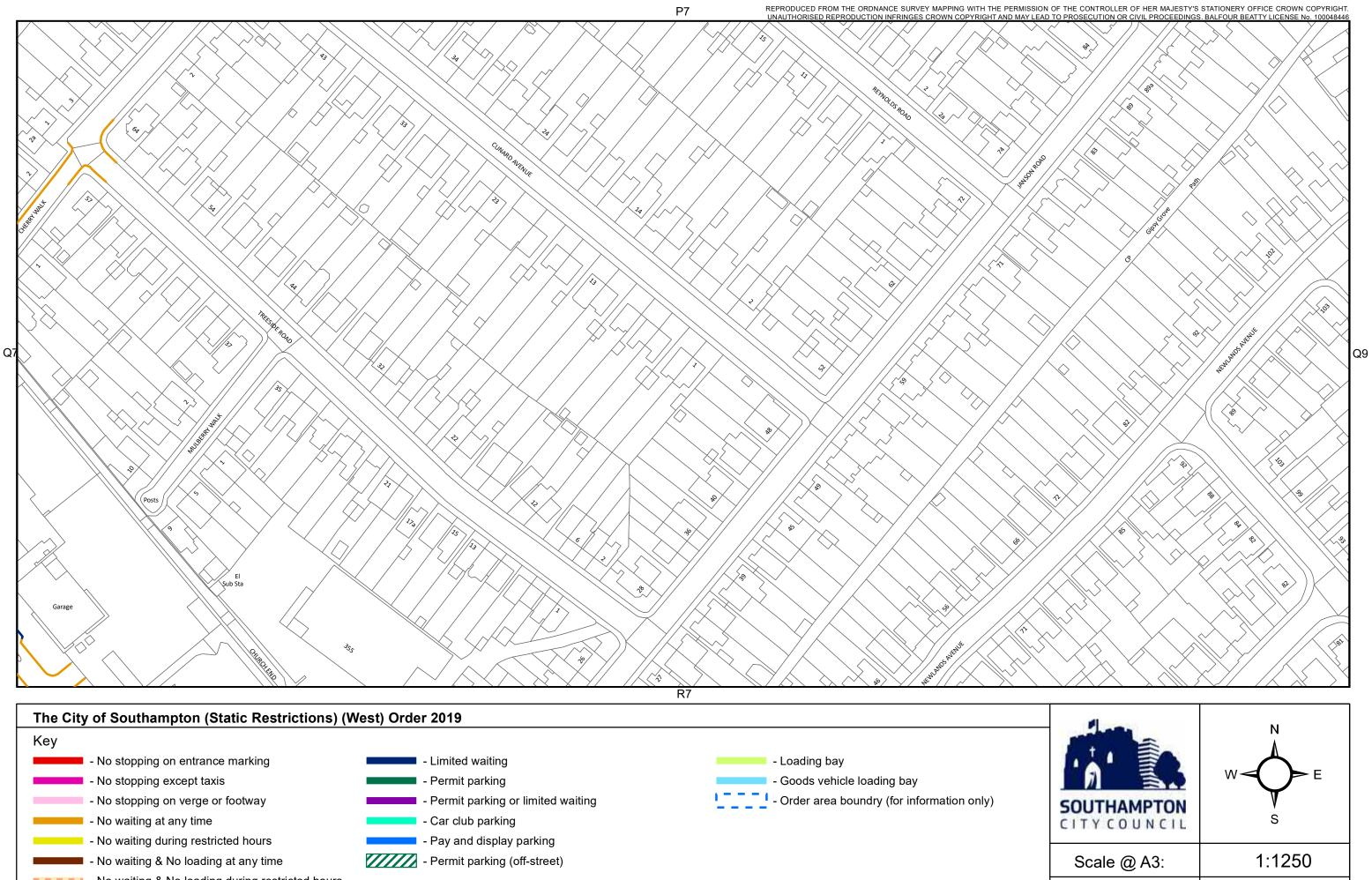










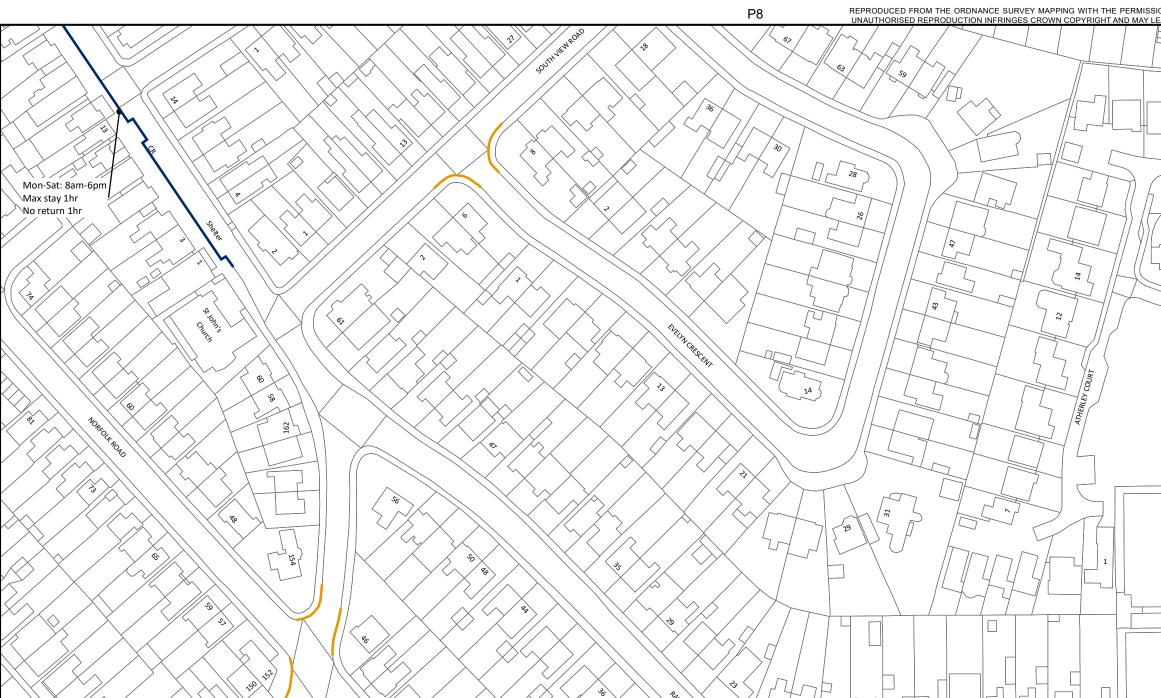




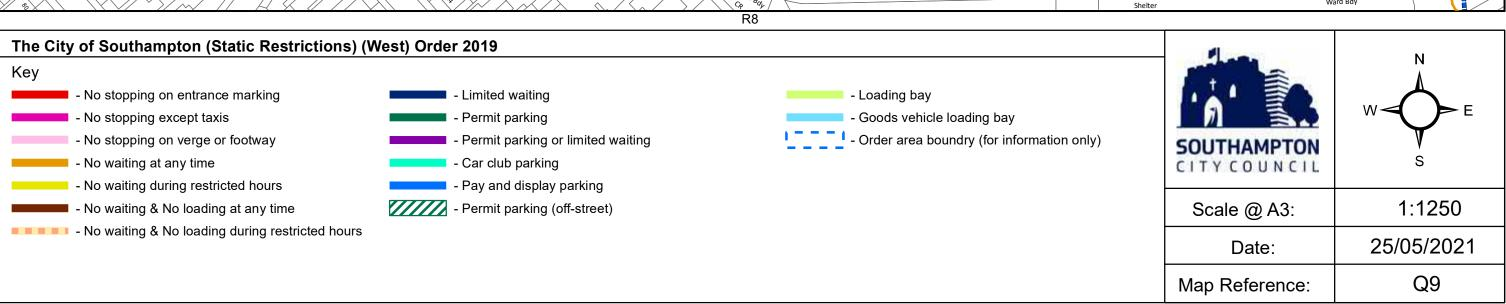
Map Reference:

Date:

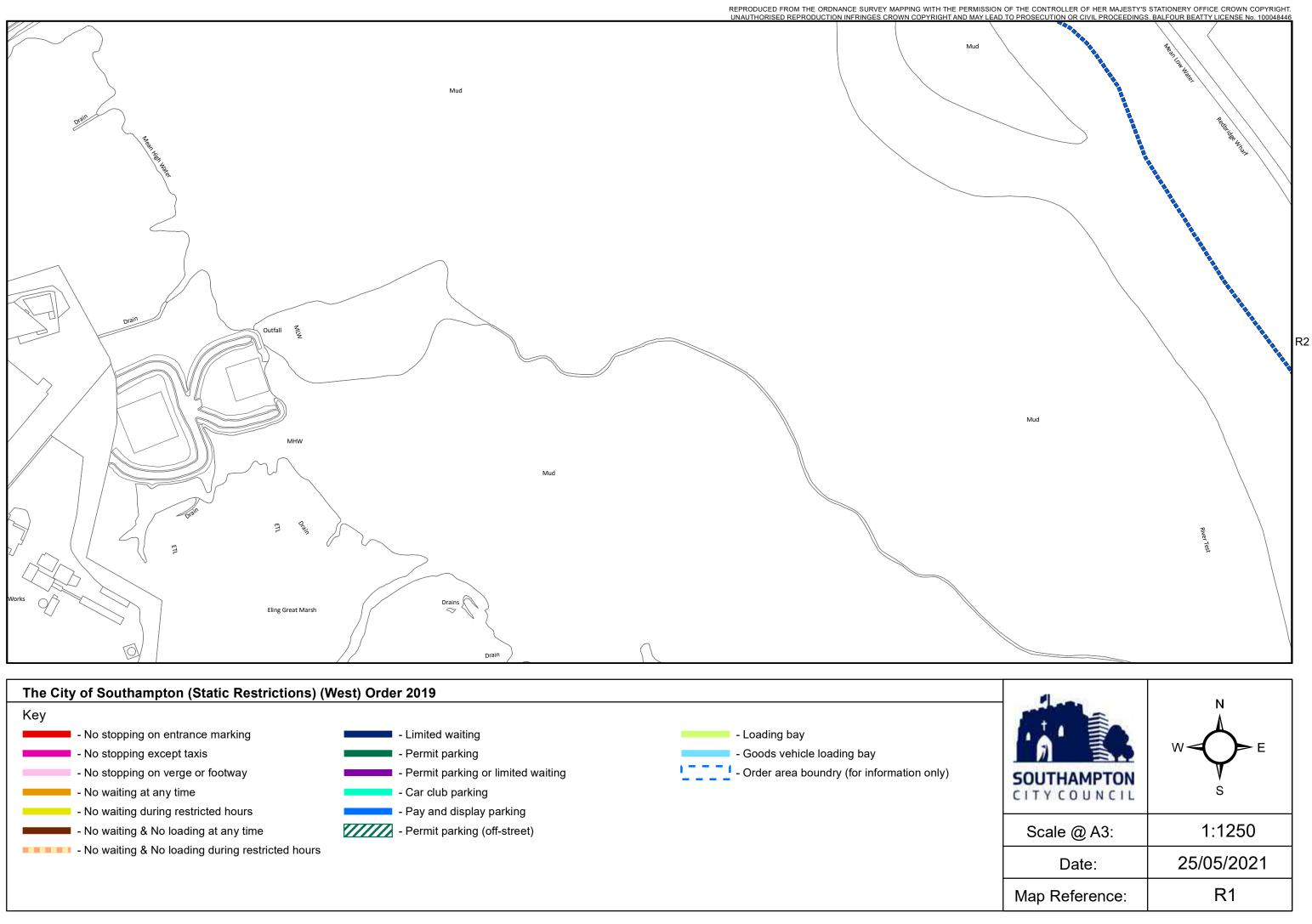
25/05/2021 Q8



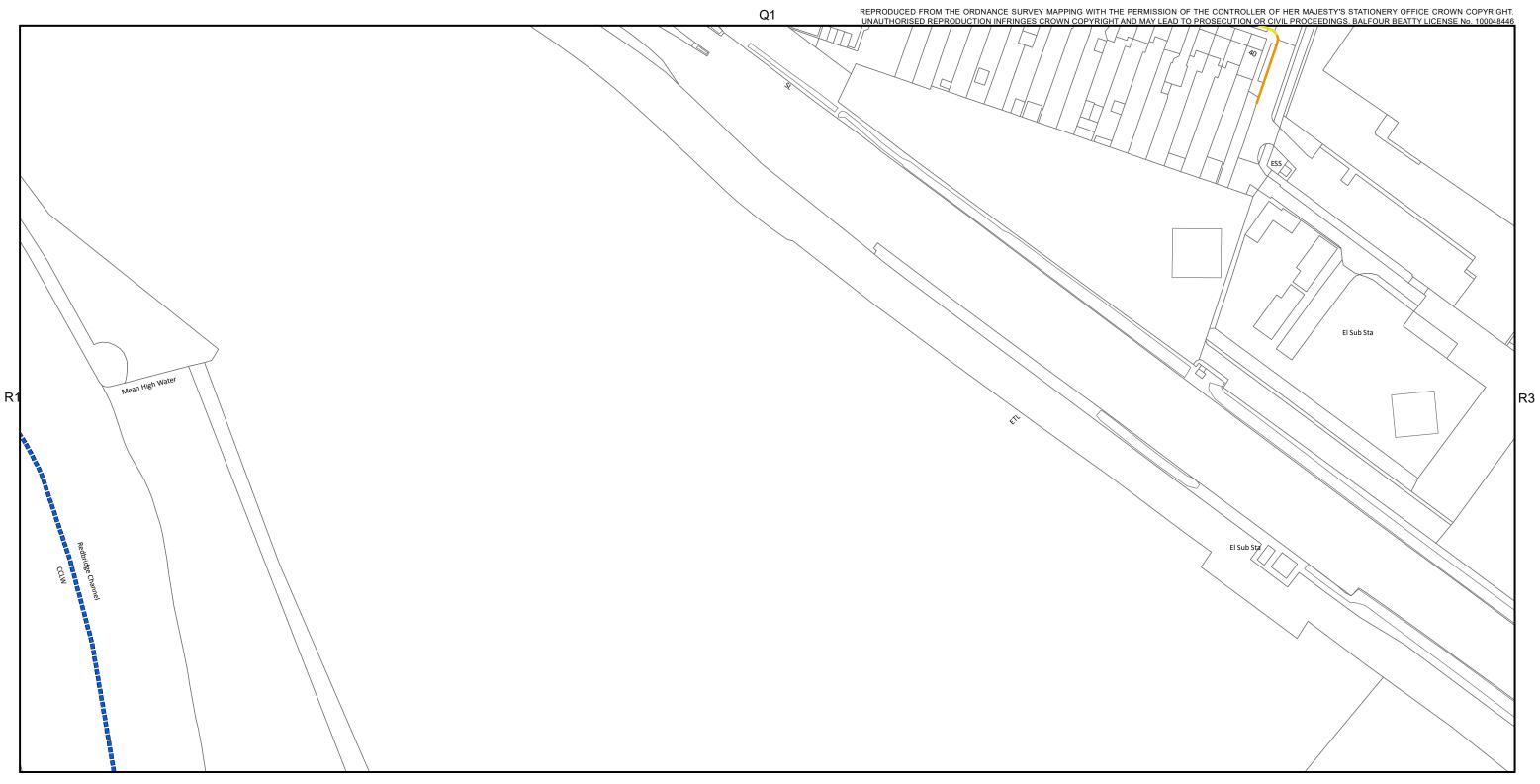
Surgery

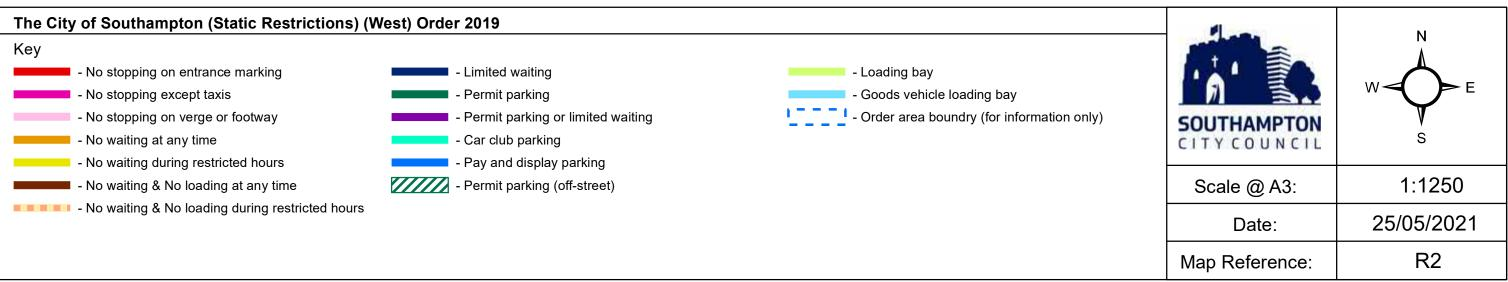


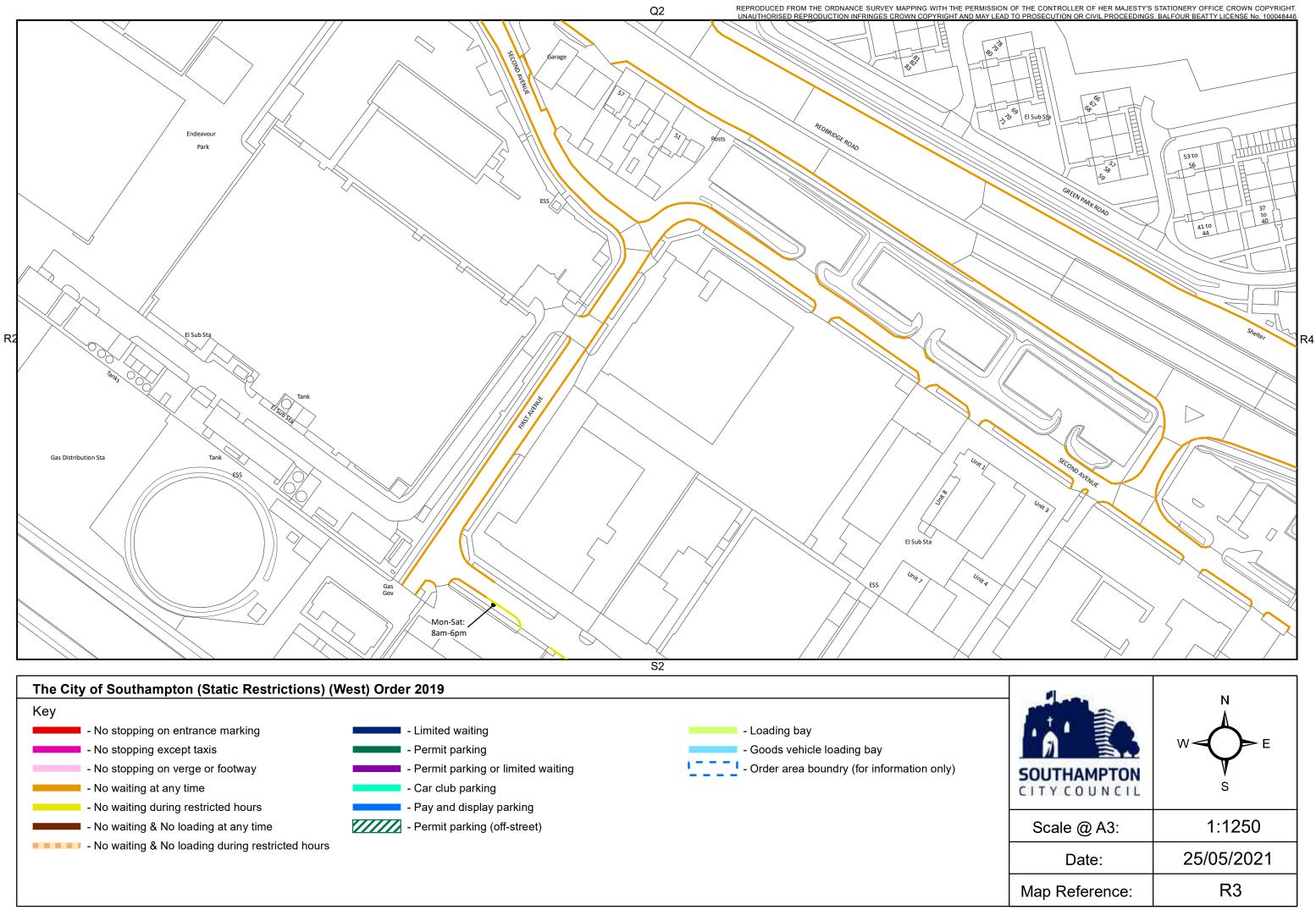




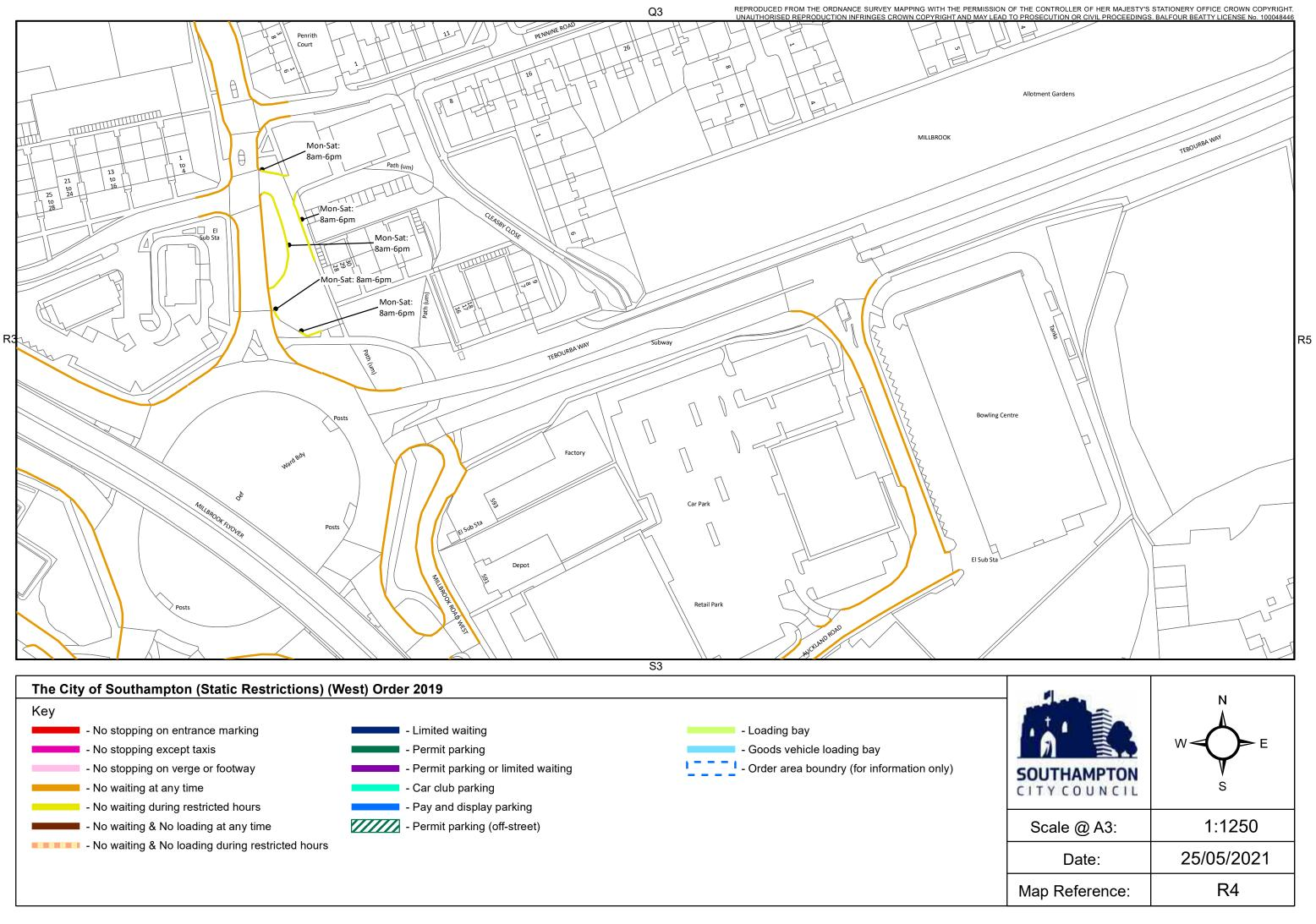


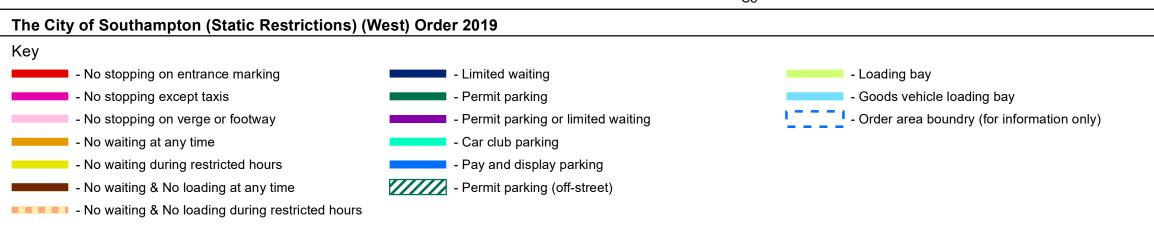


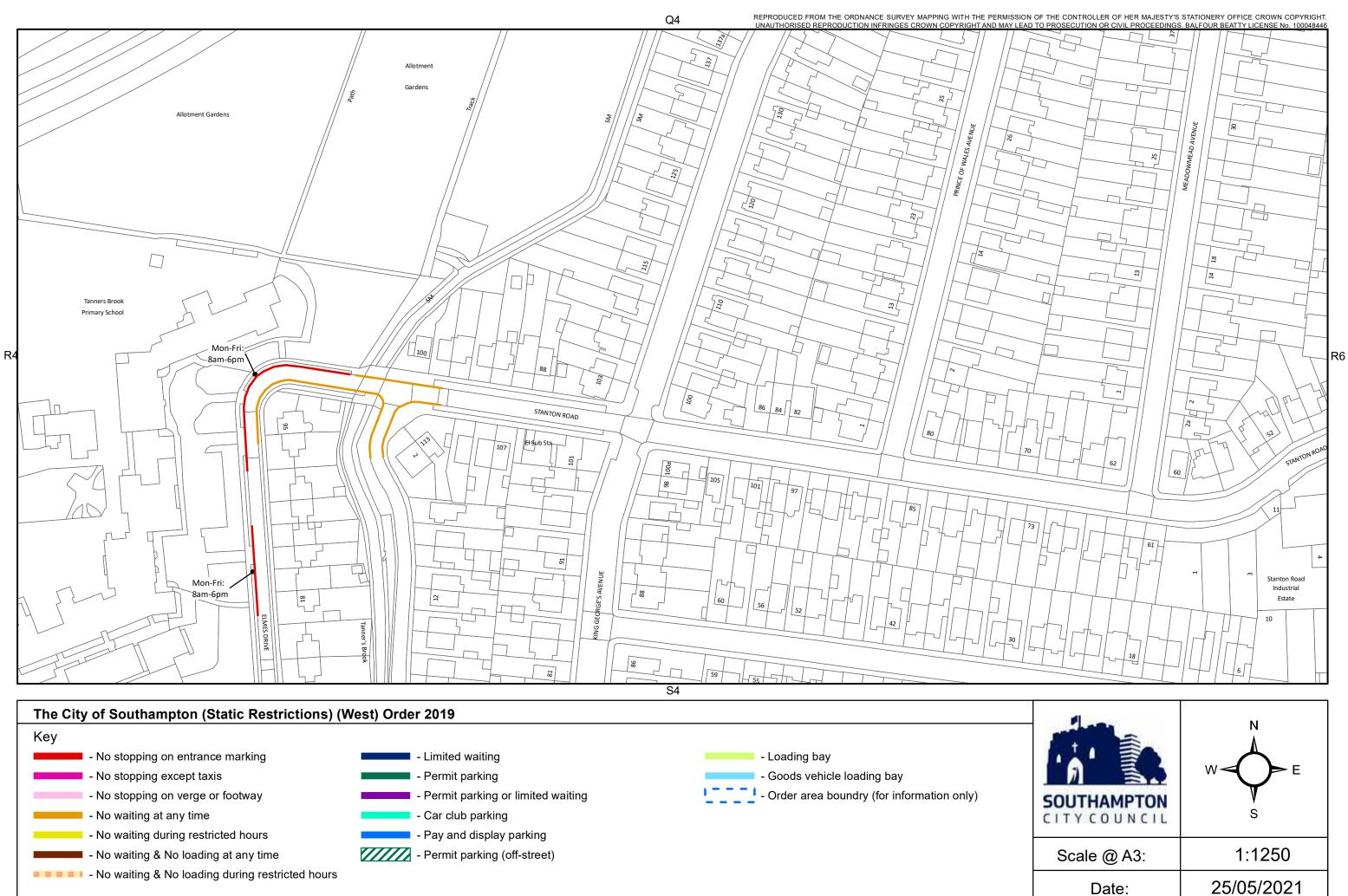


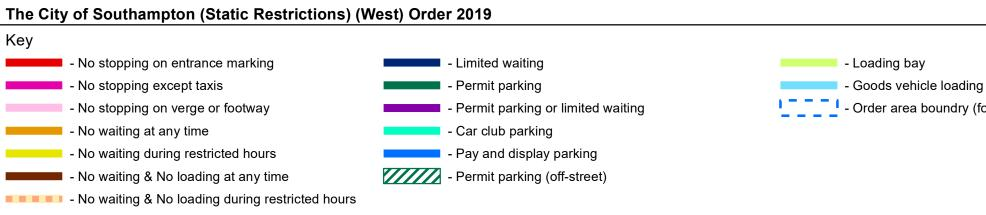






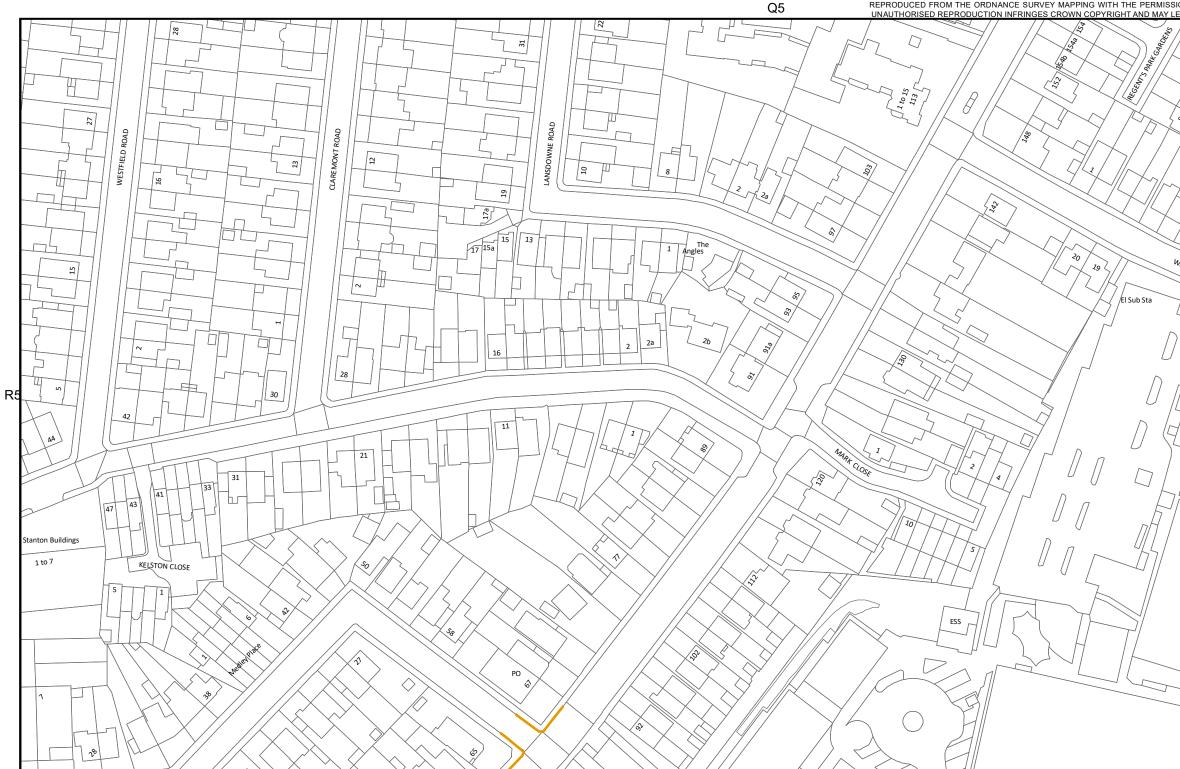






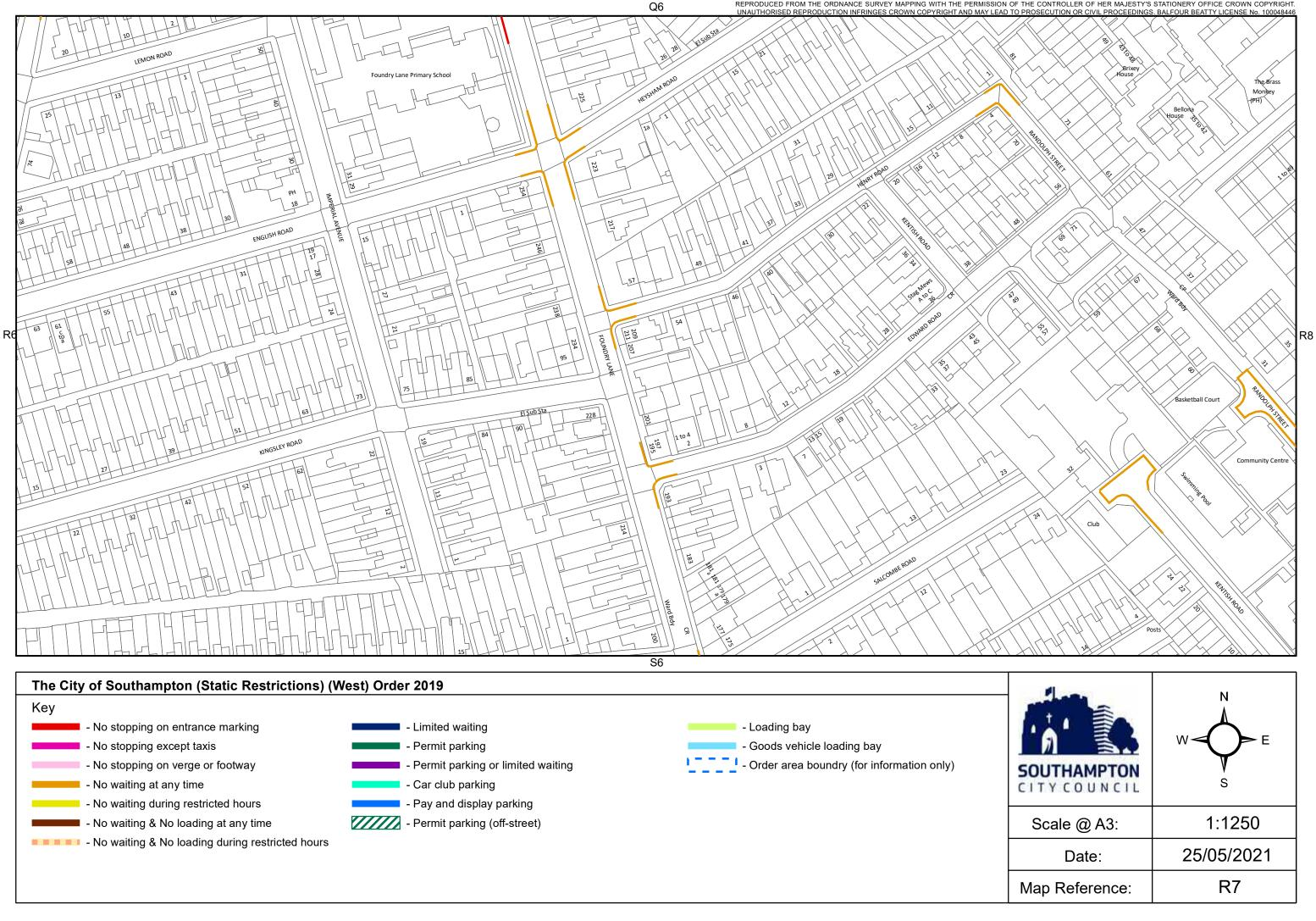
Man	Reference:
iviap	

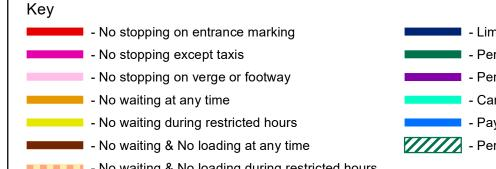
R5





REPRODUCED FROM THE ORDNANCE SURVEY MAPPING WITH THE PERMISSION OF THE CONTROLLER OF HER MAJESTY'S STATIONERY OFFICE CROWN COPYRIGHT. UNAUTHORISED REPRODUCTION INFRINGES CROWN COPYRIGHT AND MAY LEAD TO PROSECUTION OR CIVIL PROCEEDINGS, BALFOUR BEATTY LICENSE No. 100048446 ~ ~ ~ 572 582 H 25 25 7,55 ન્દુર્જ 30 57 50 49 32 48 31 $\begin{array}{c|c}
44 & 43 \\
40 & 39
\end{array}$ 42 R7 173 Ŵ SOUTHAMPTON S CITYCOUNCIL 1:1250 Scale @ A3: 25/05/2021 Date: R6 Map Reference:



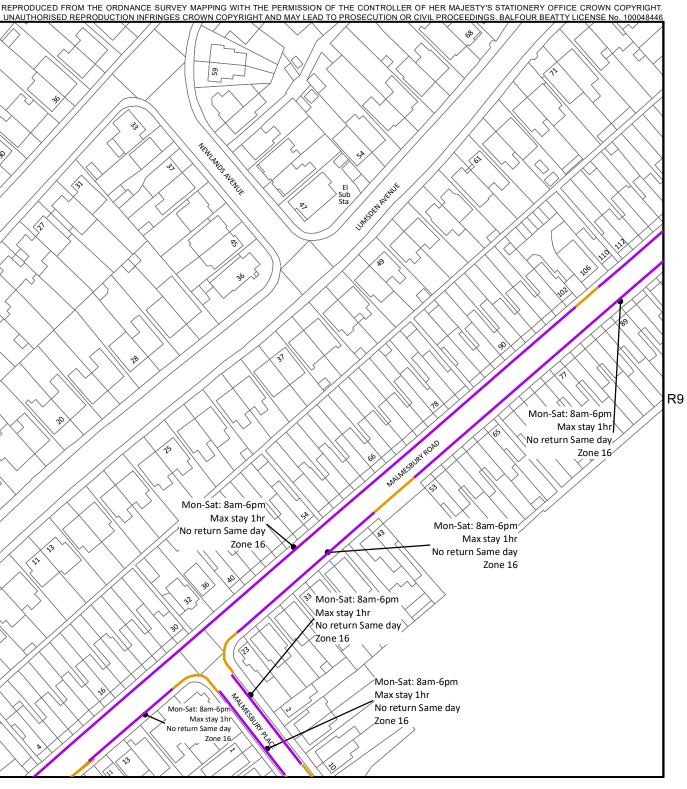


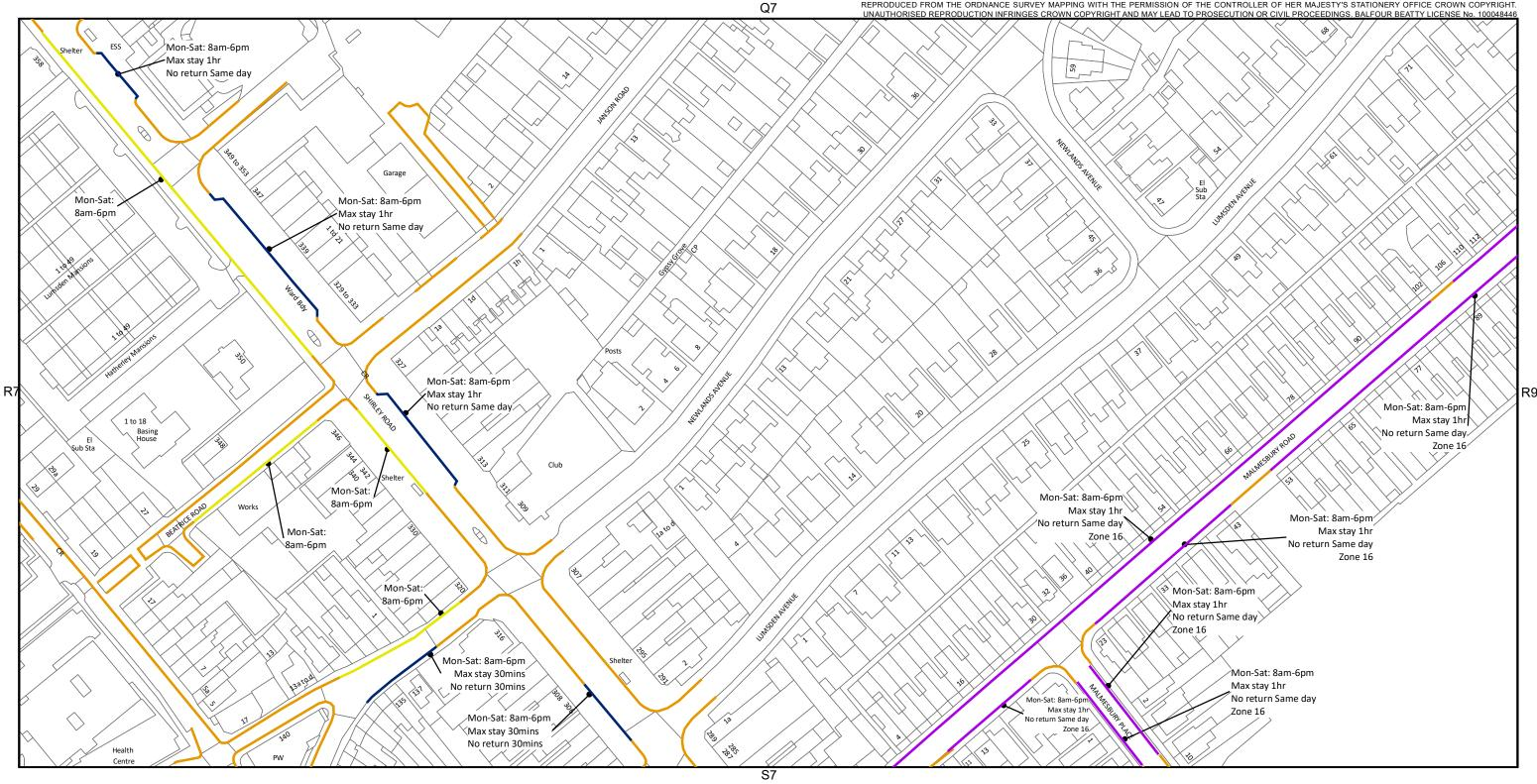


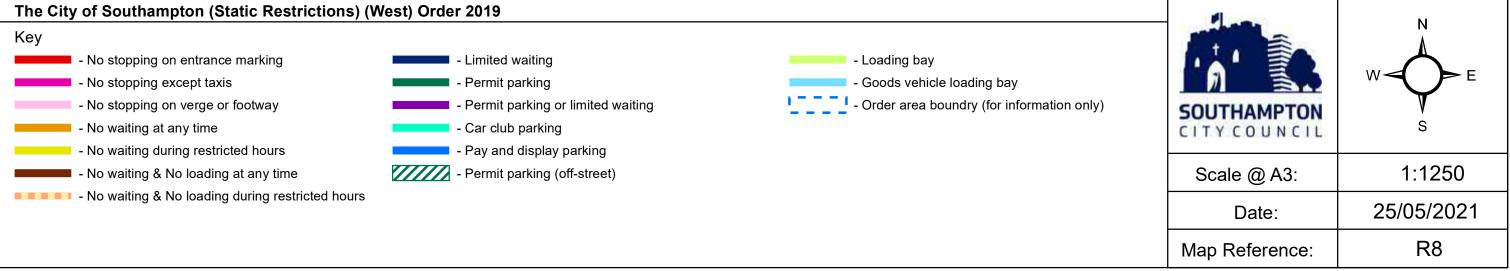


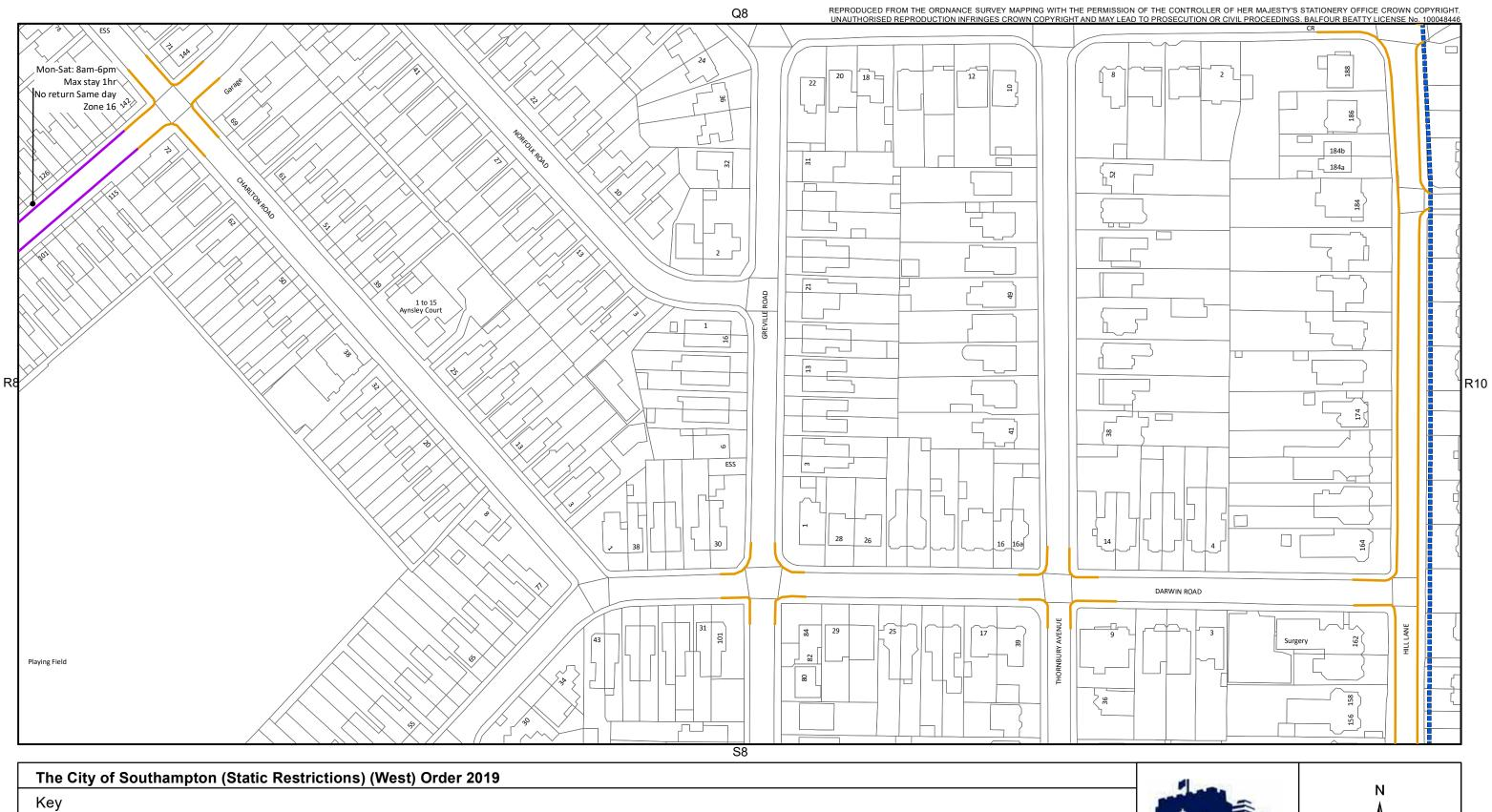


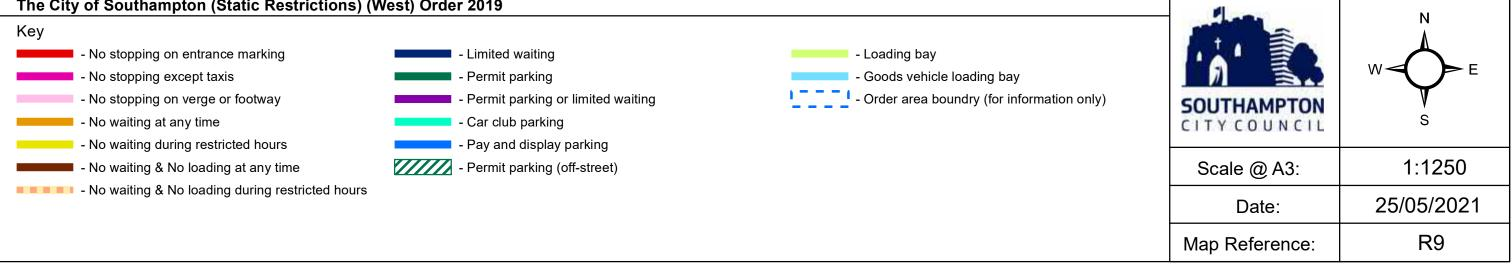
REPRODUCED FROM THE ORDNANCE SURVEY MAPPING WITH THE PERMISSION OF THE CONTROLLER OF HER MAJESTY'S STATIONERY OFFICE CROWN COPYRIGHT.

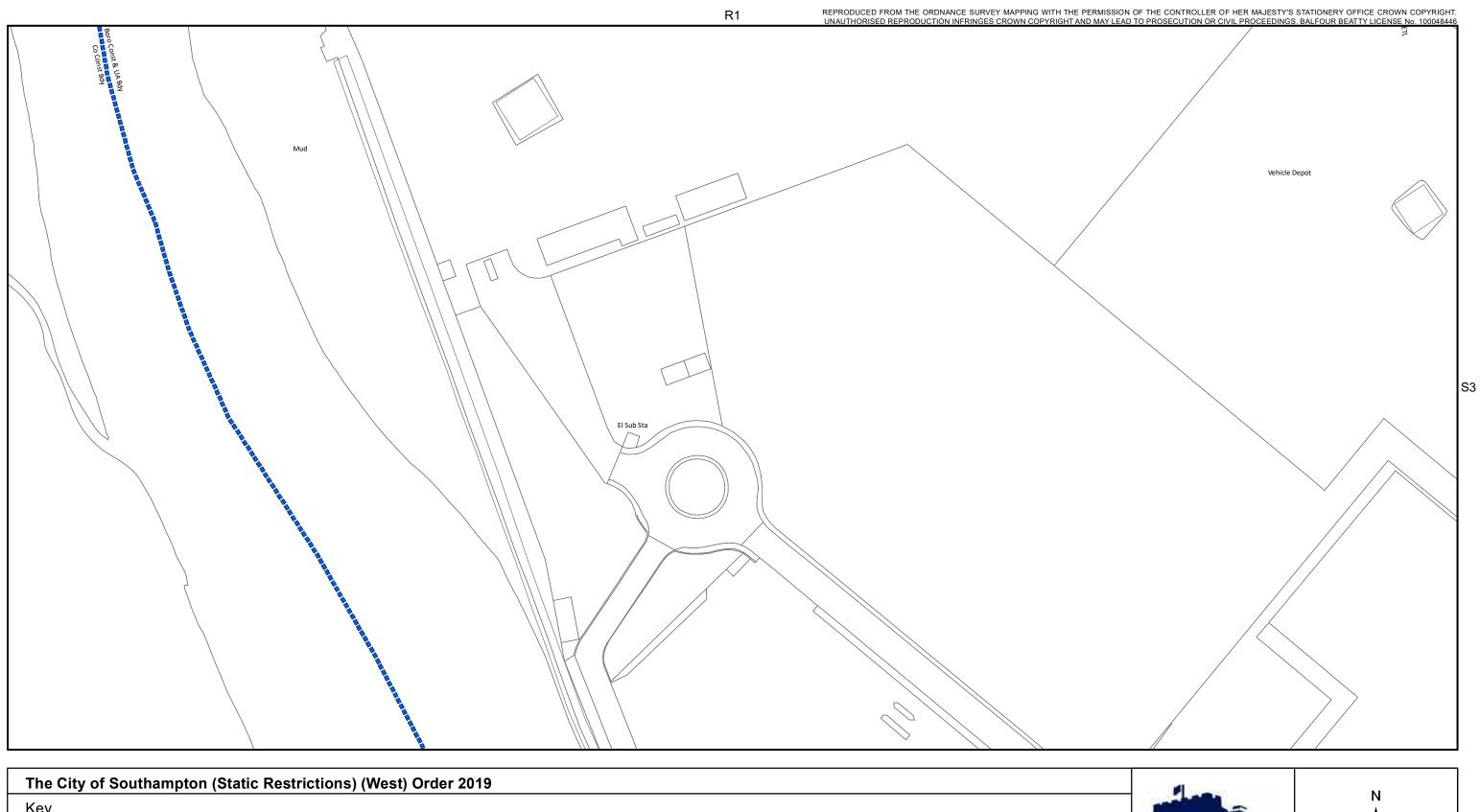


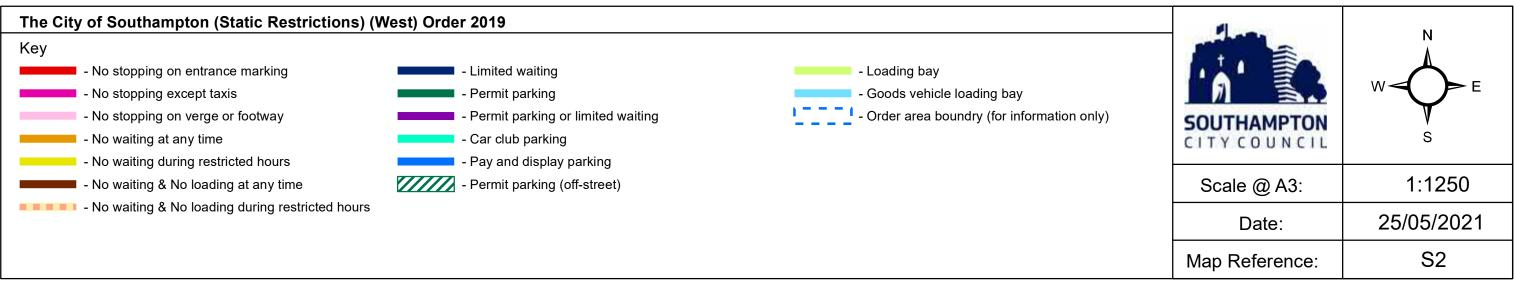




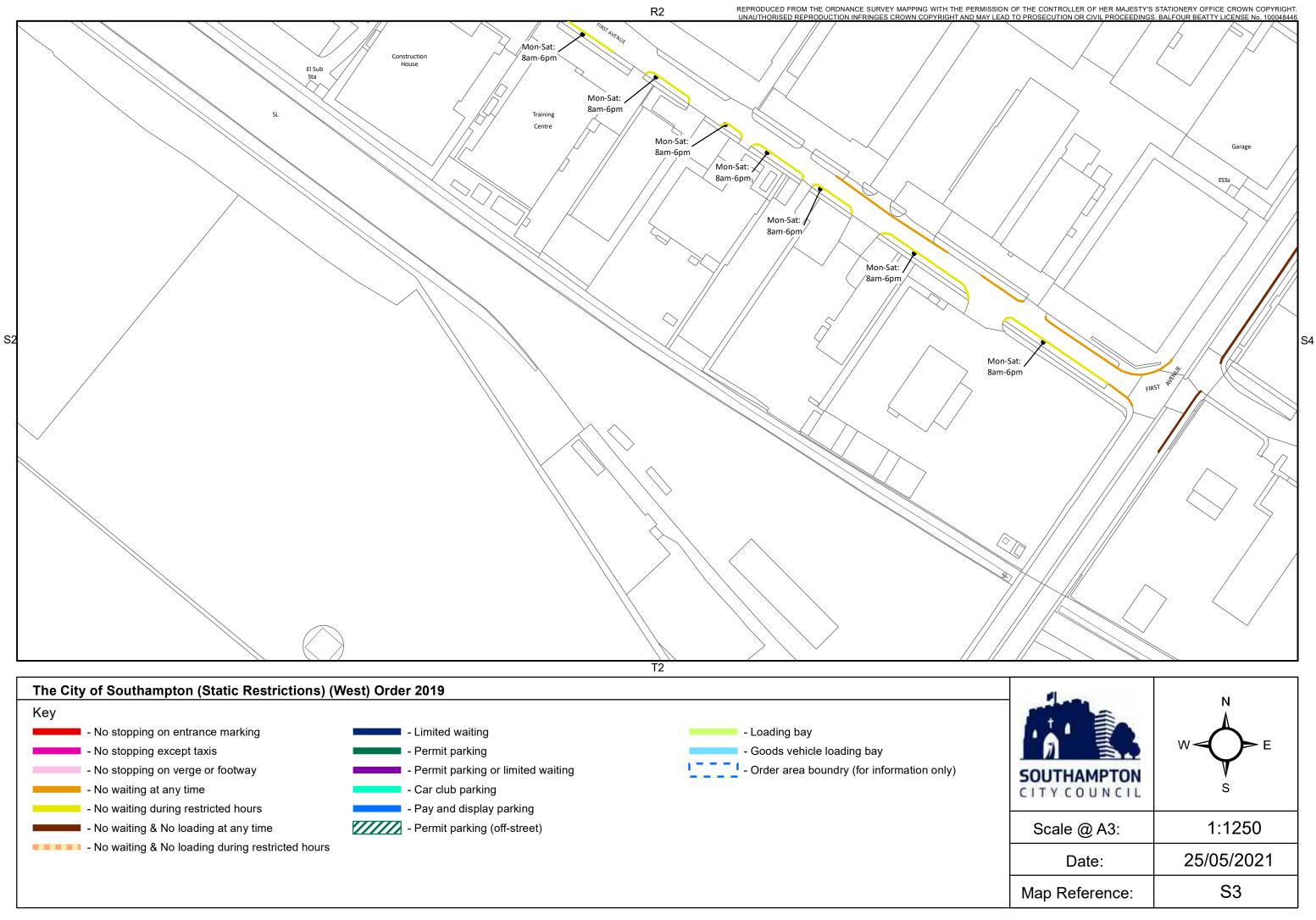




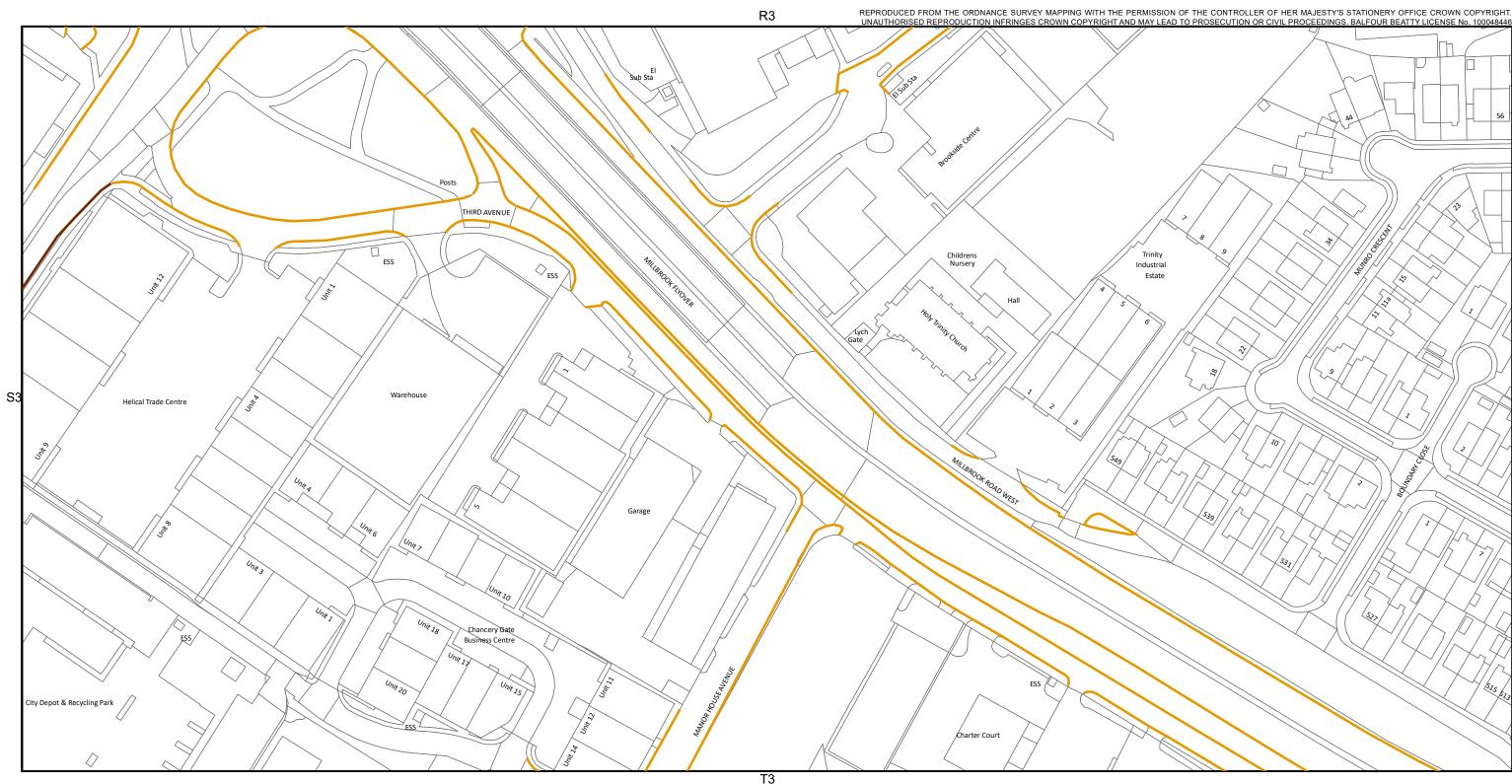




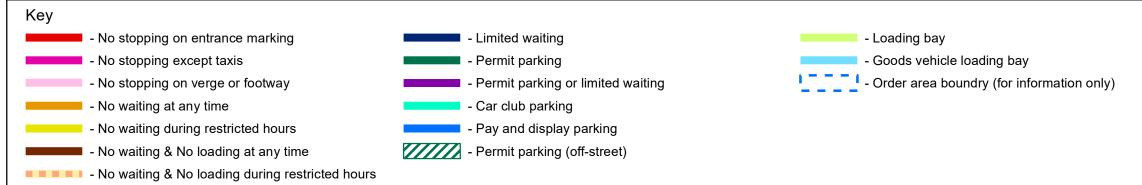




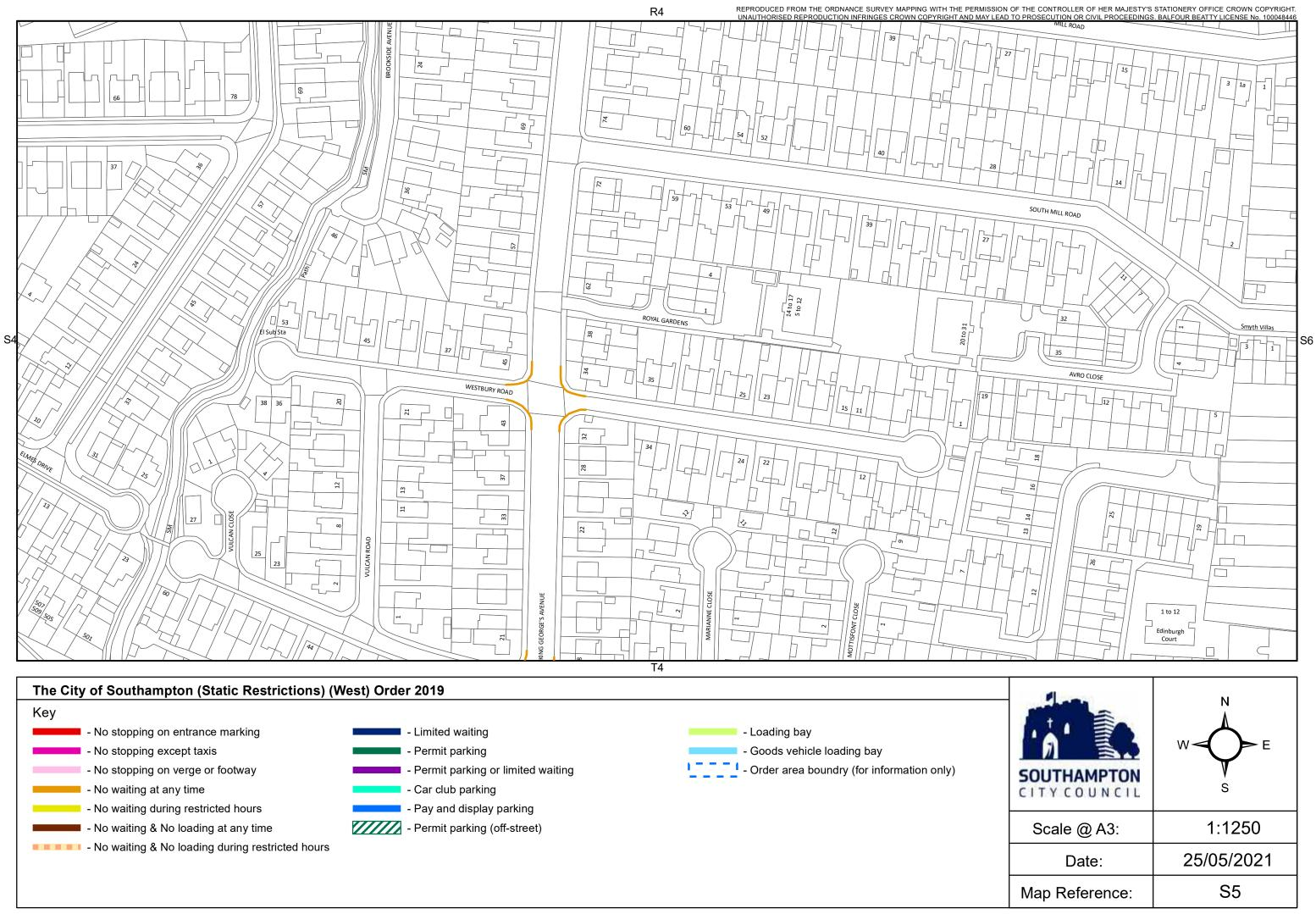


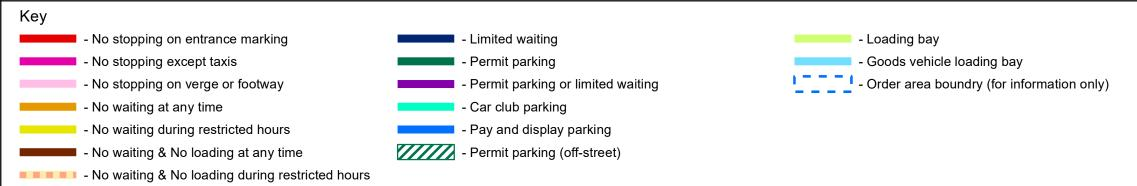


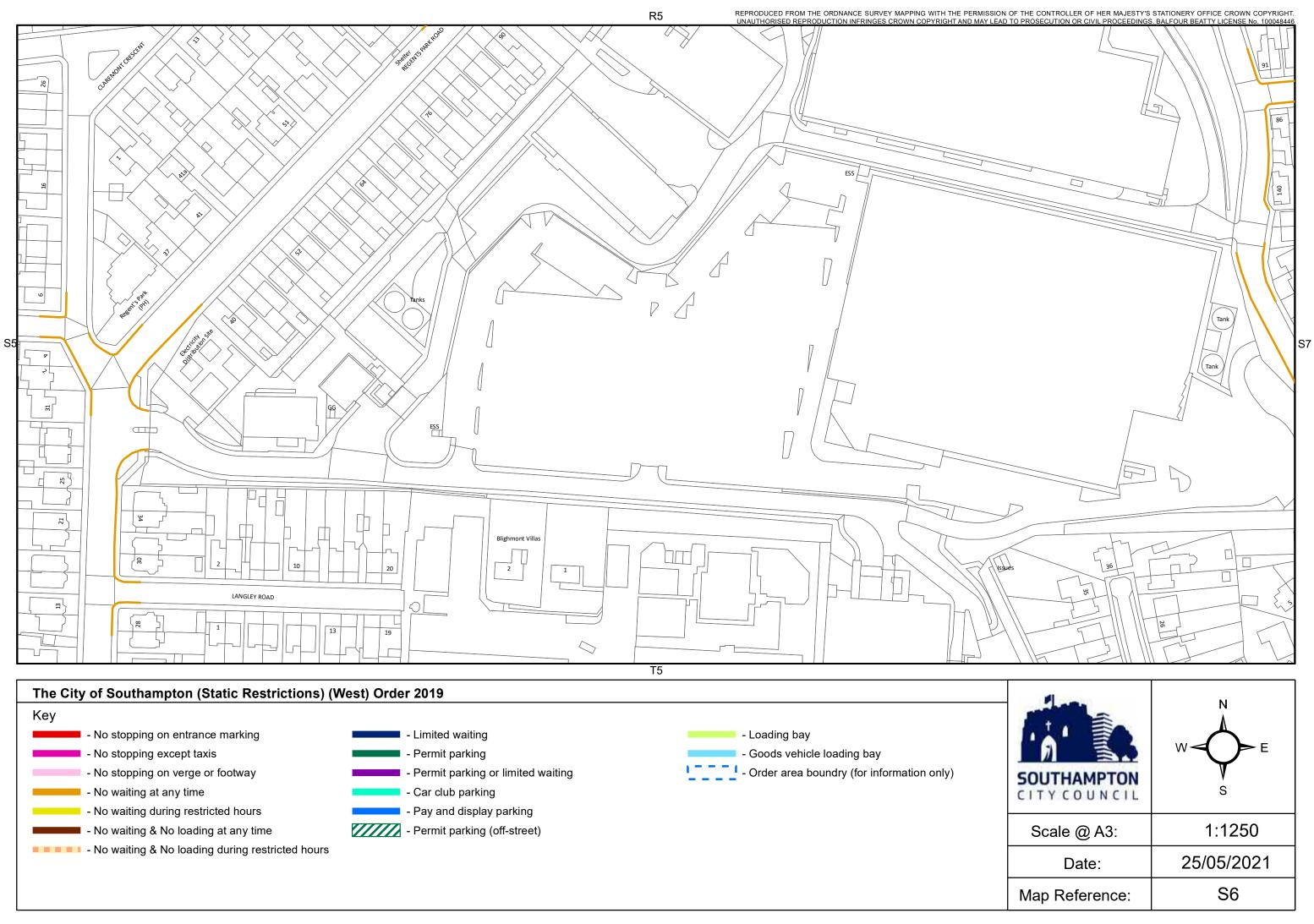
The City of Southampton (Static Restrictions) (West) Order 2019



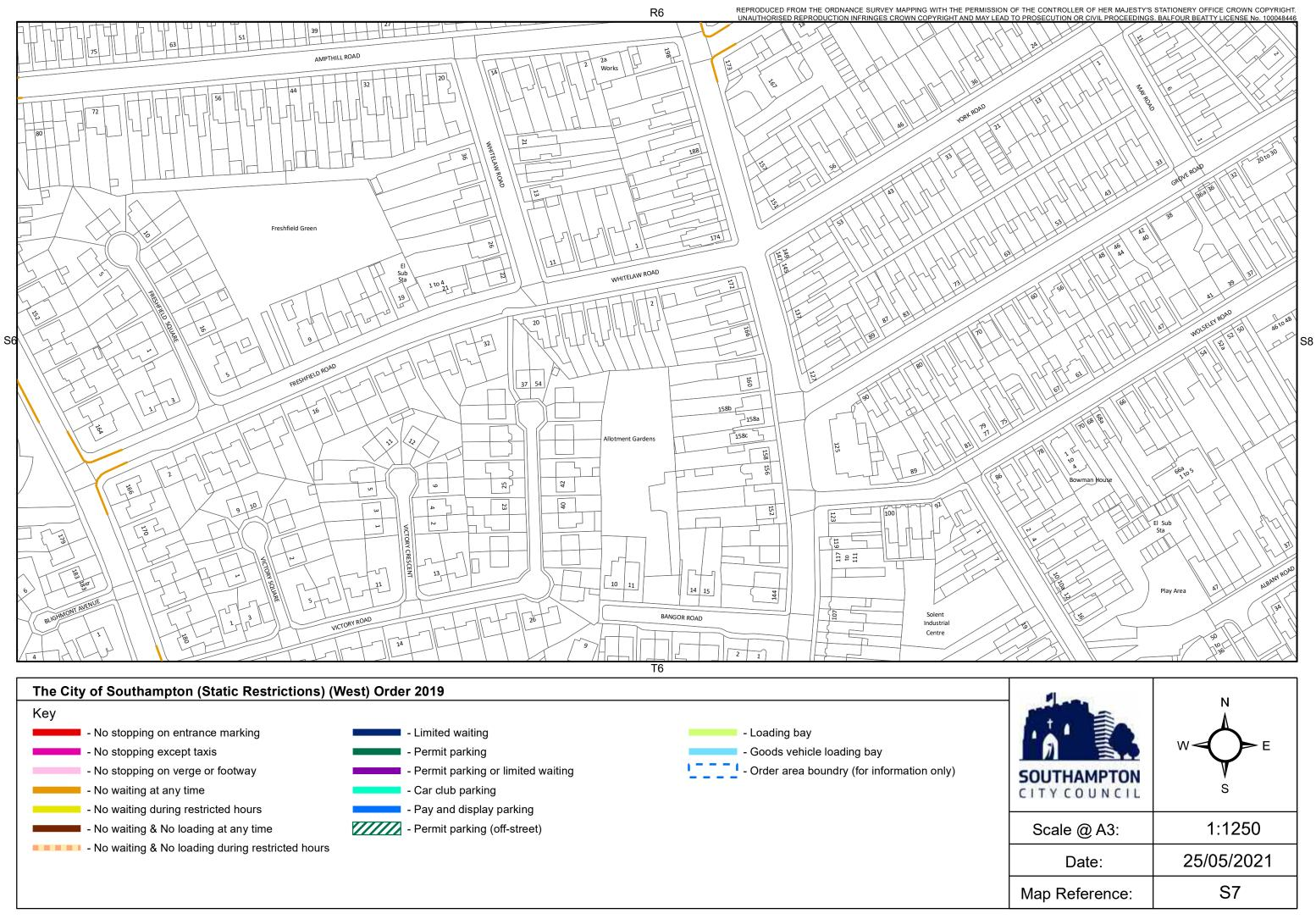




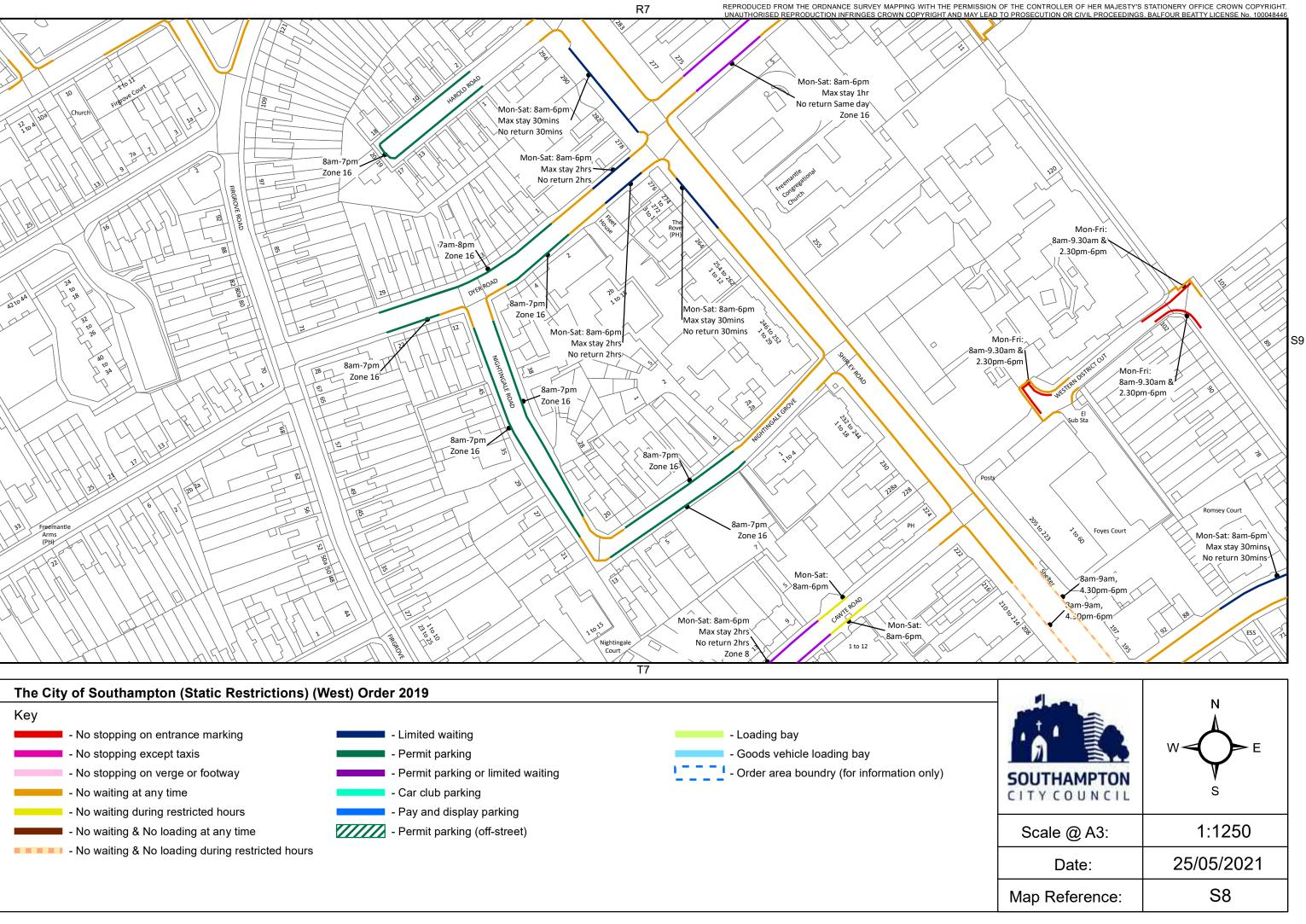


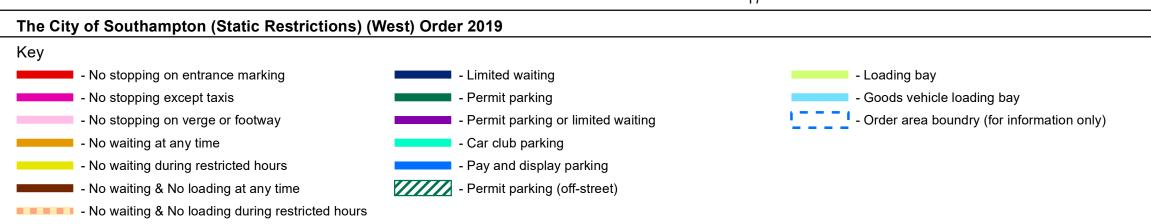


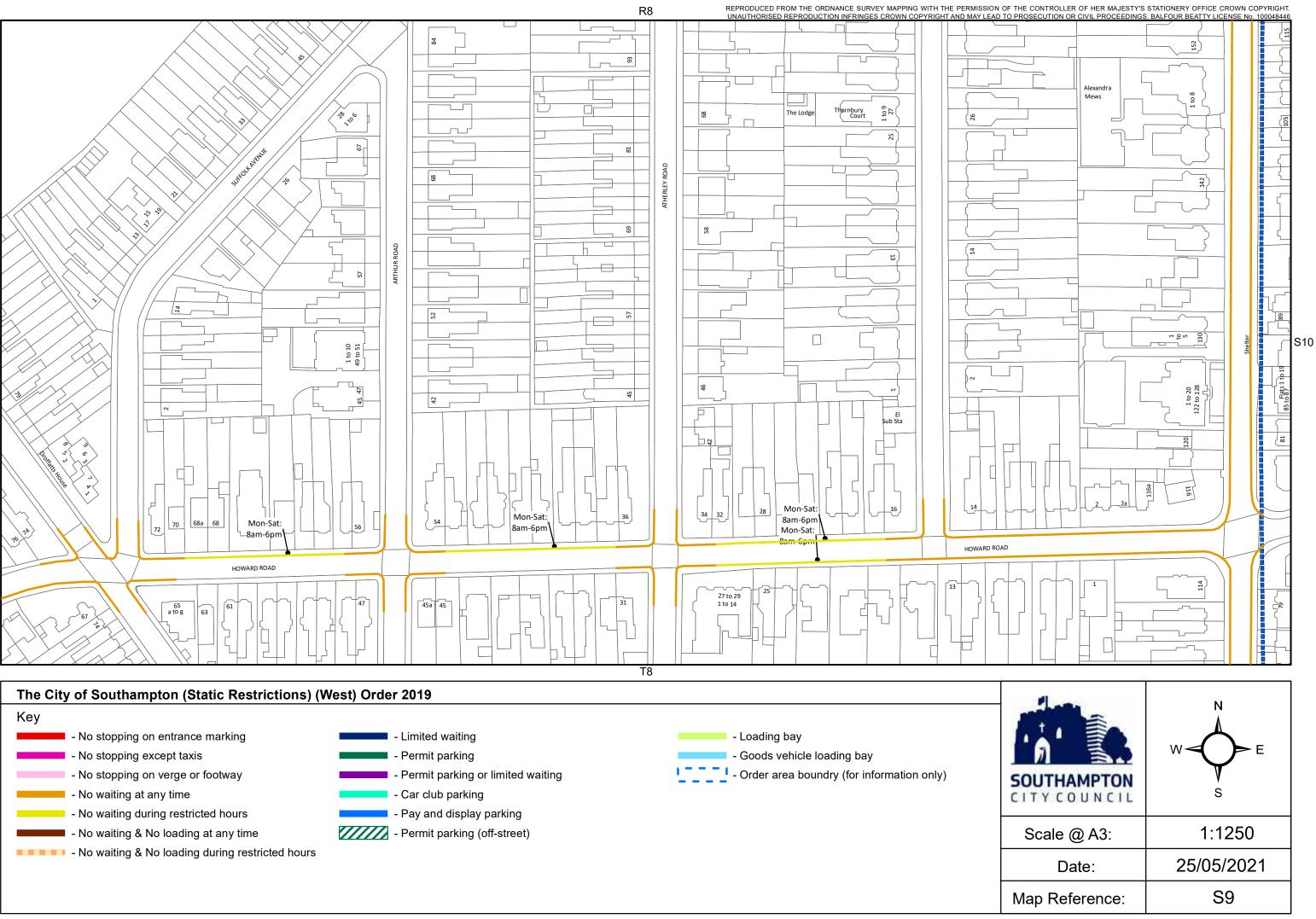


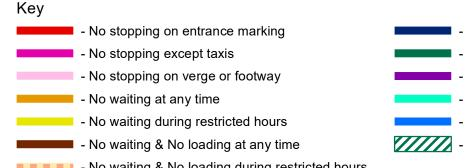




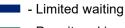


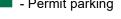




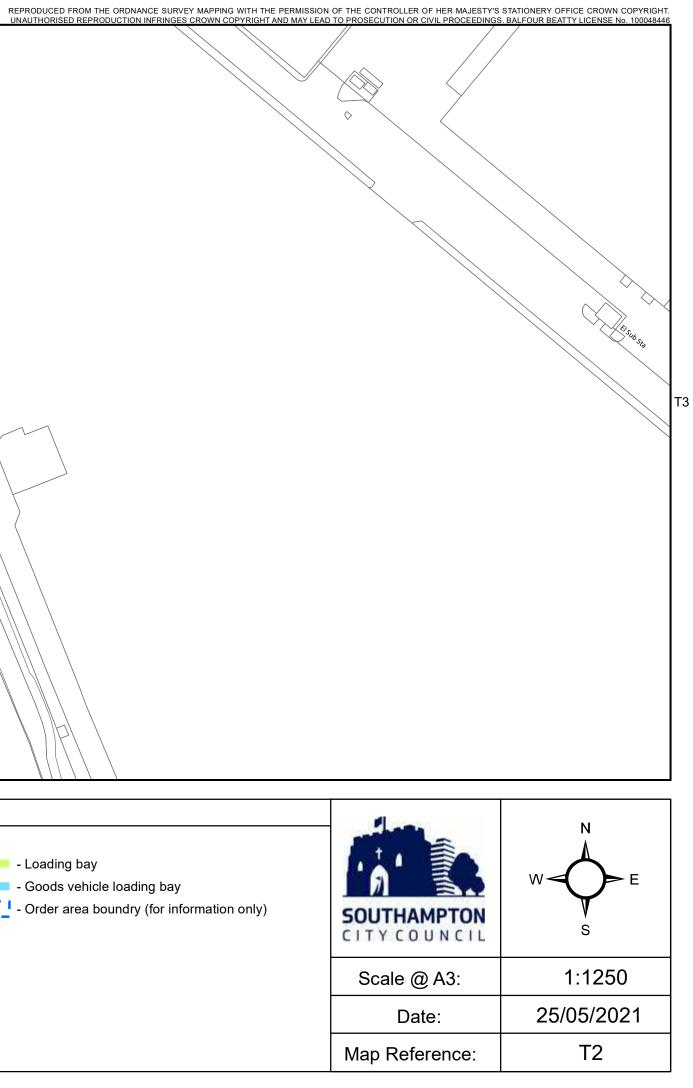


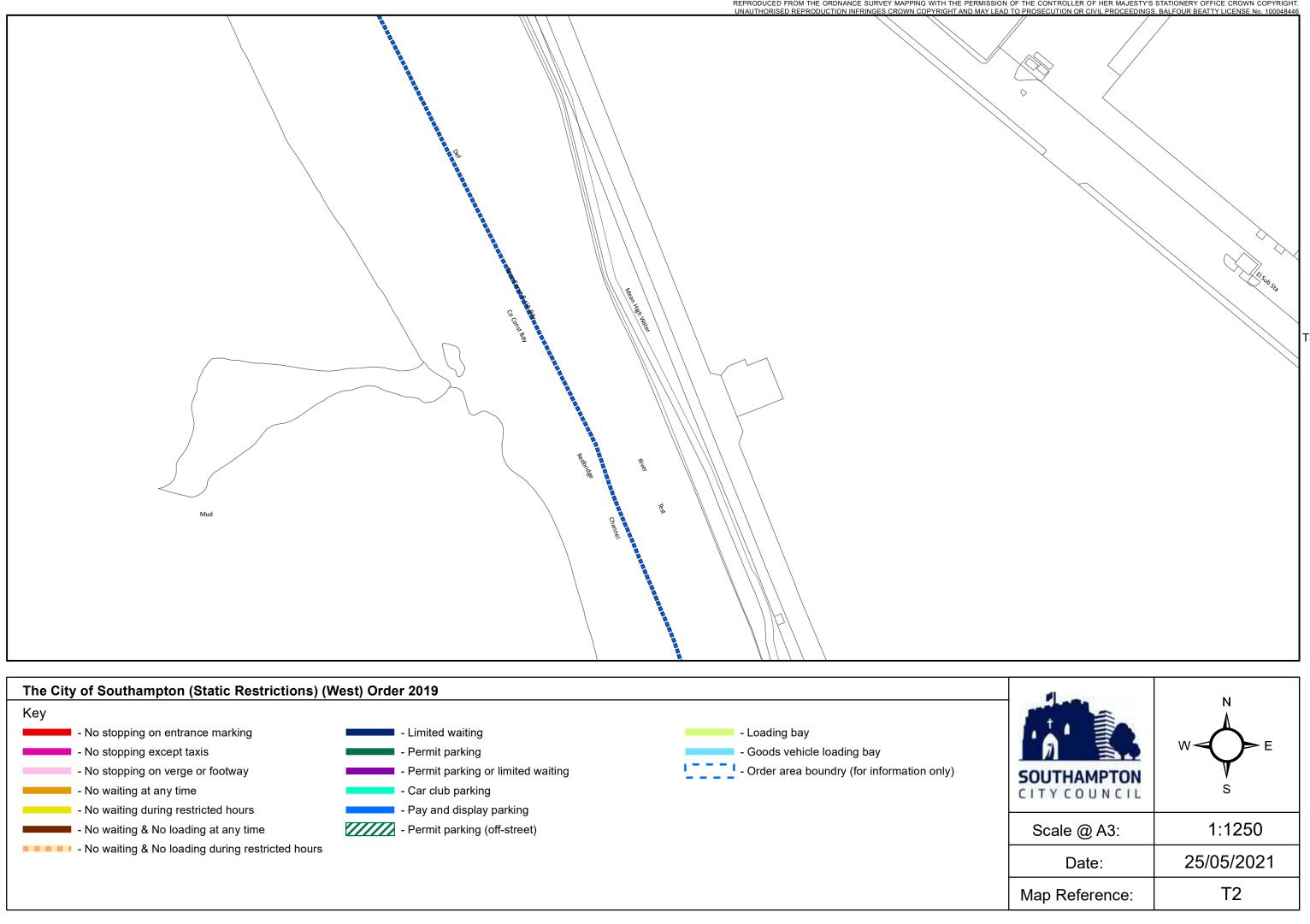
S8

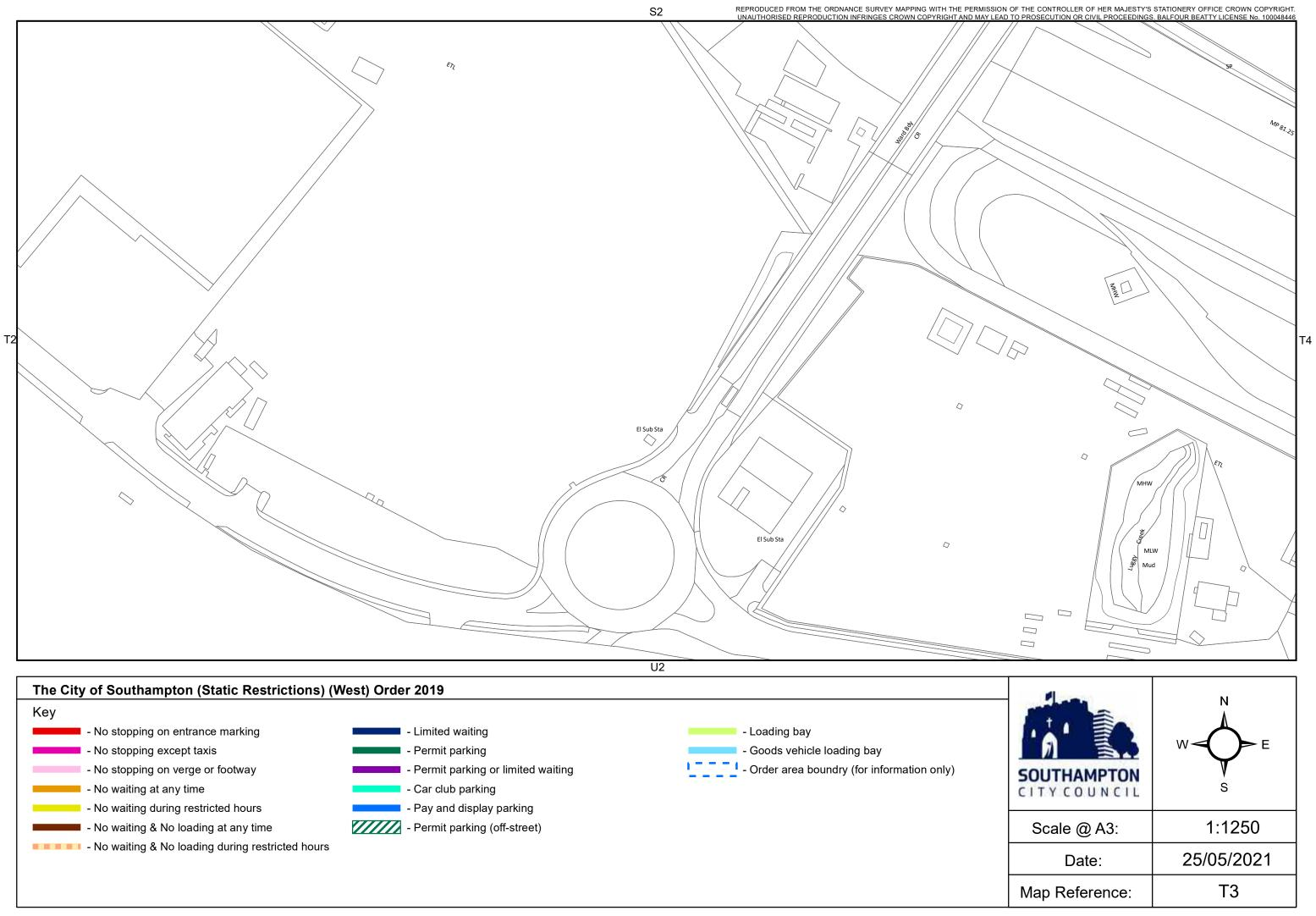


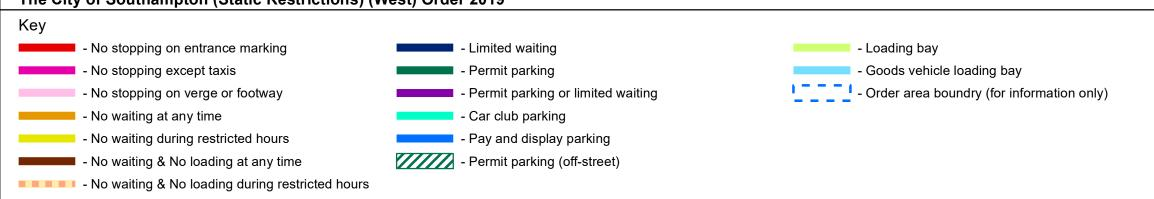




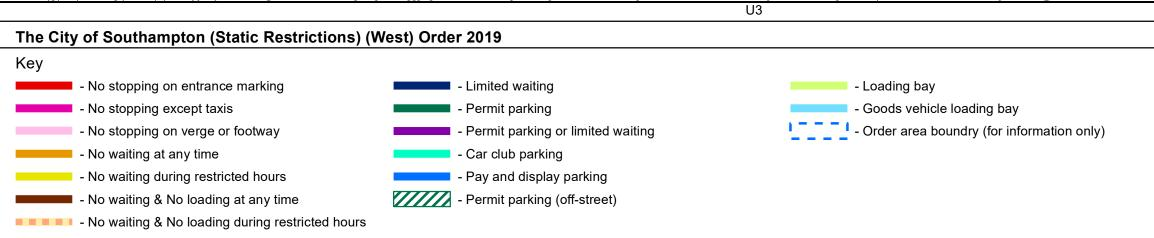


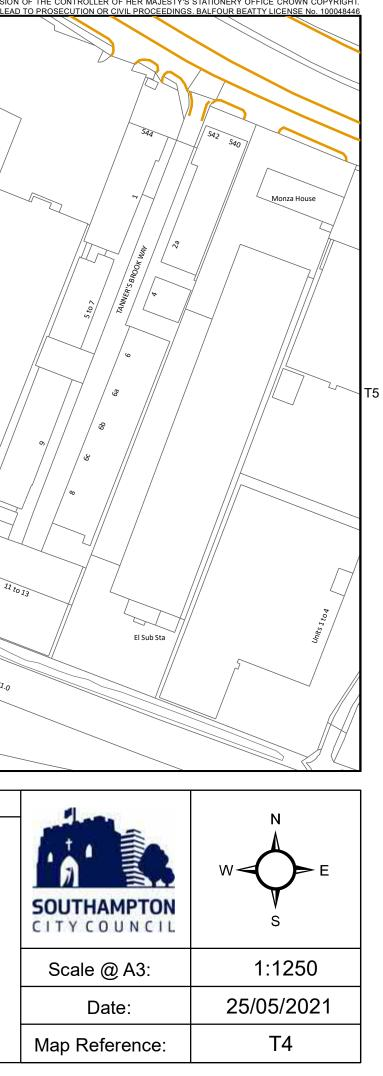


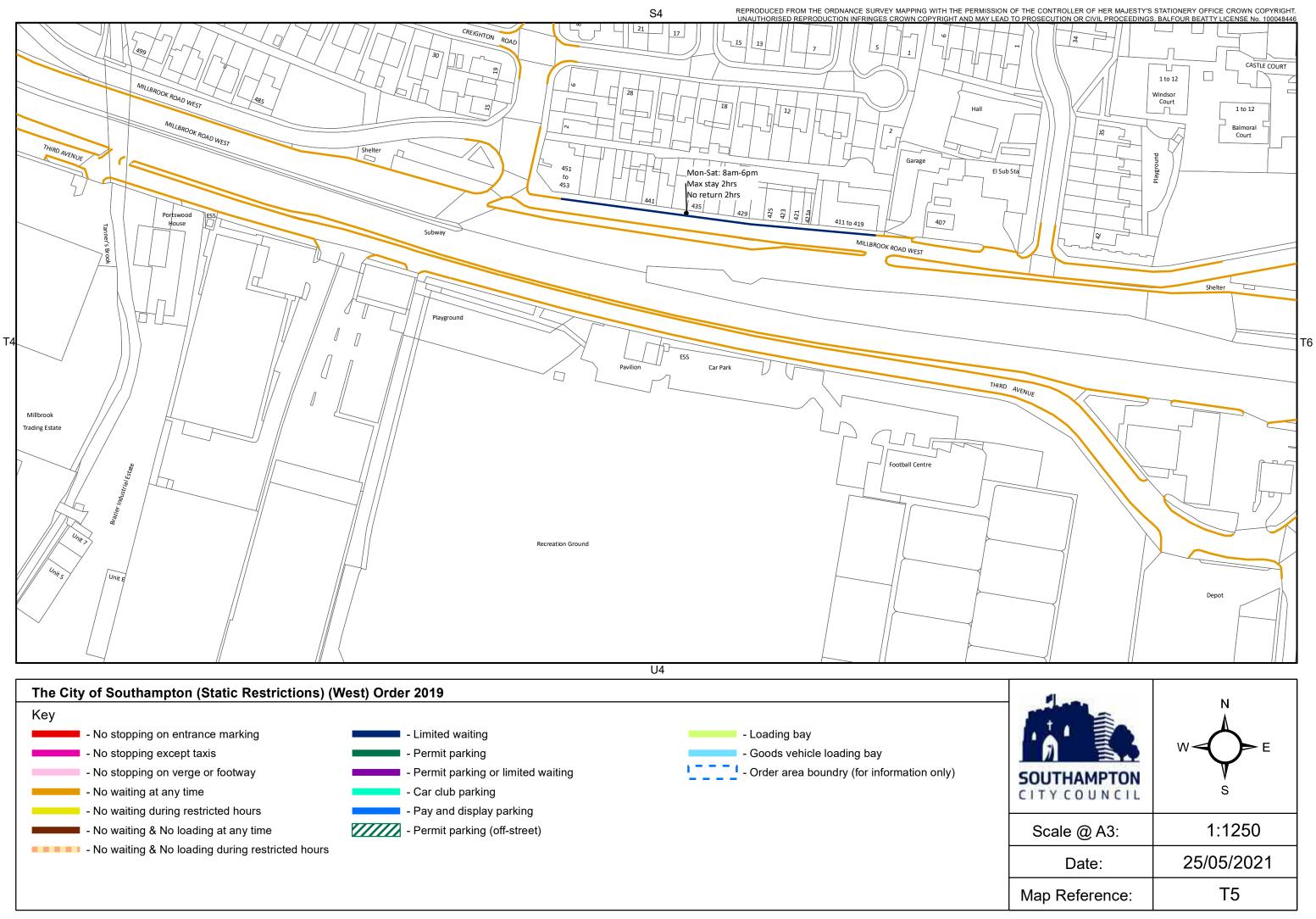


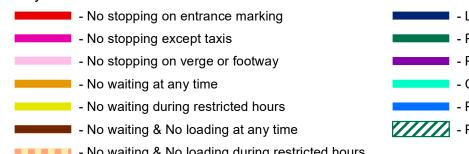




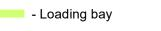


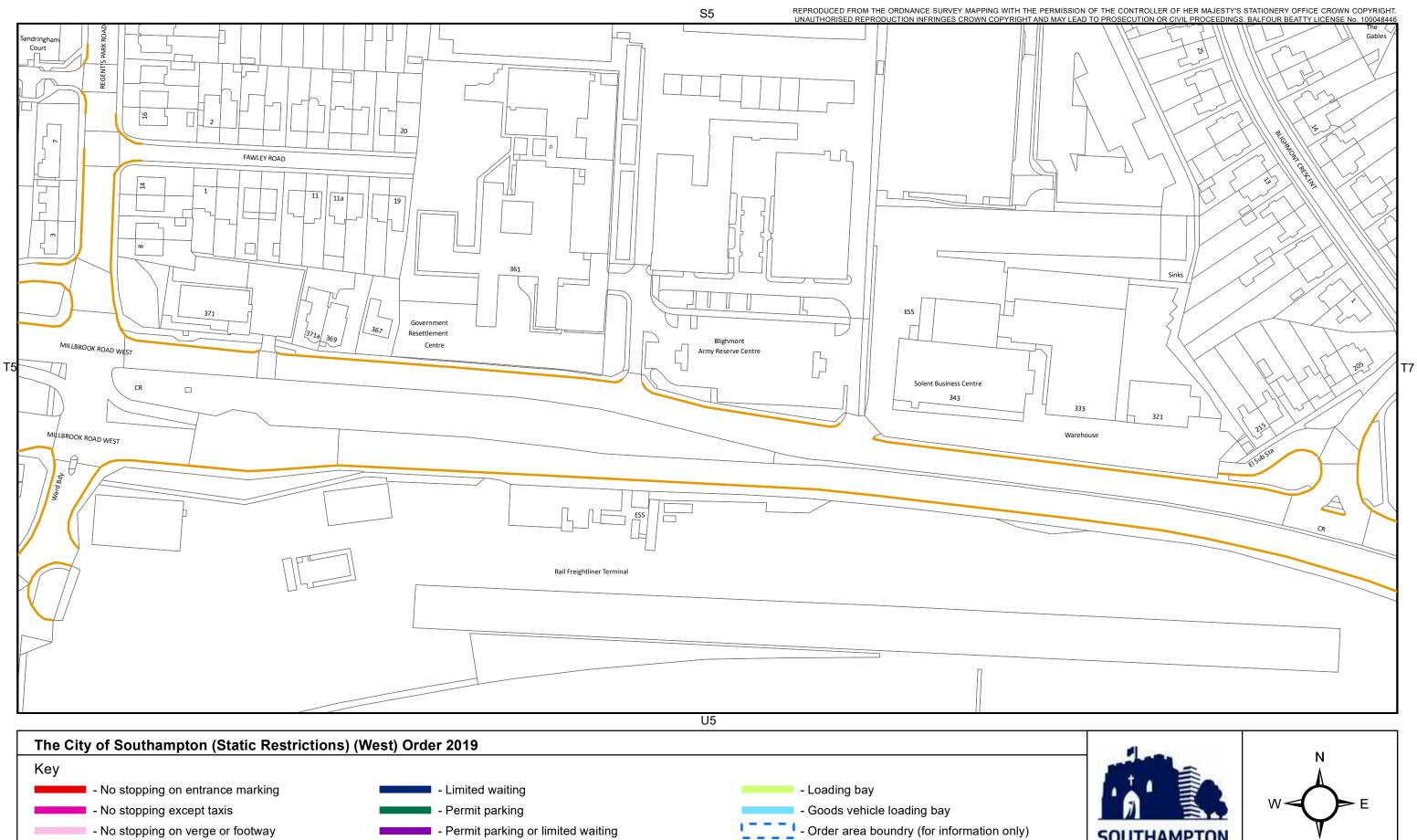












- No waiting during restricted hours

- Car club parking

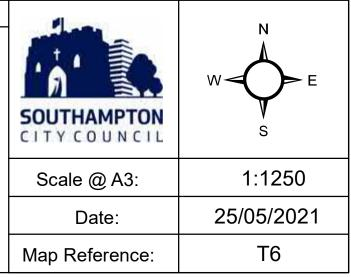
- Permit parking (off-street)

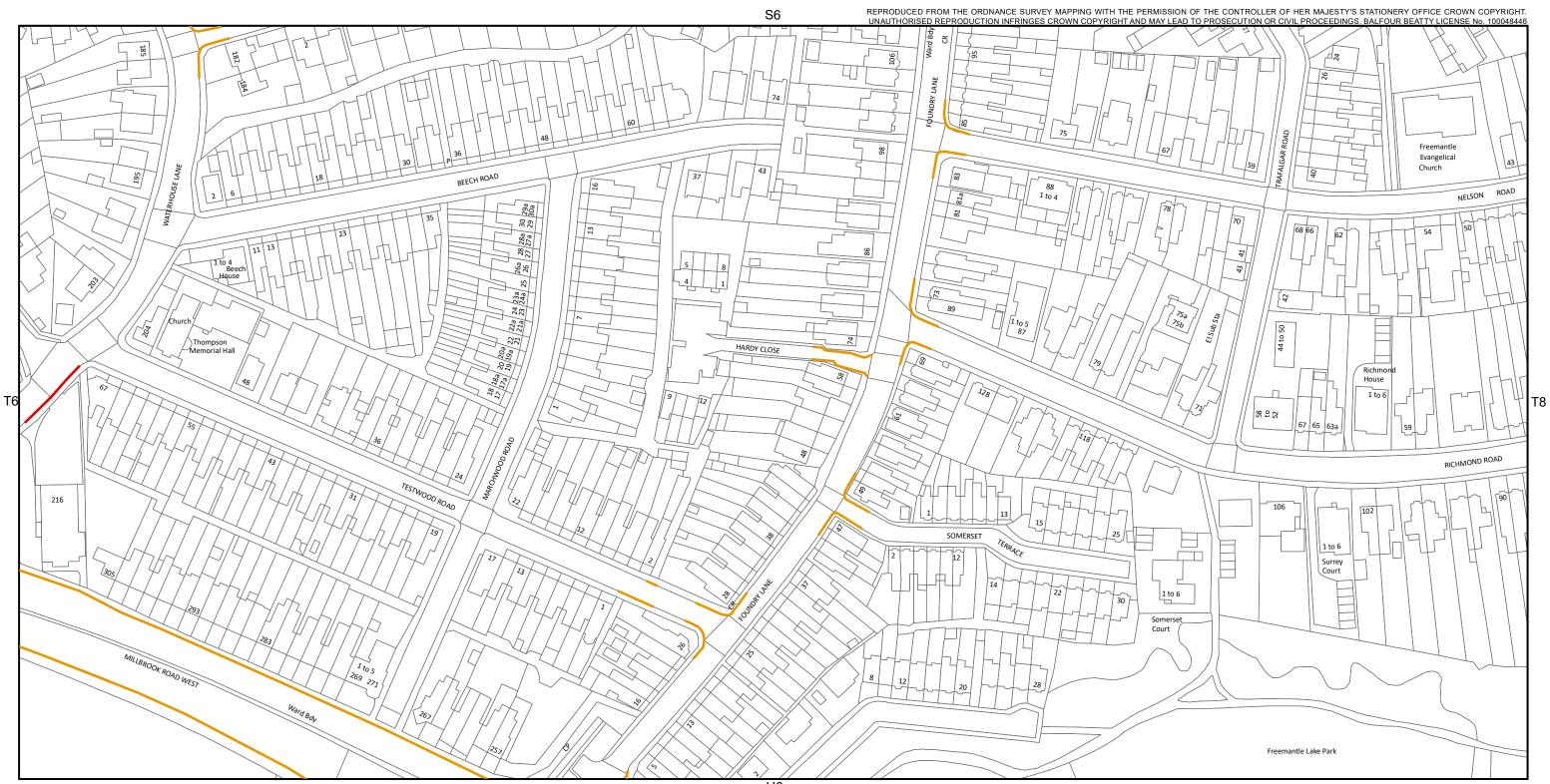
- Pay and display parking

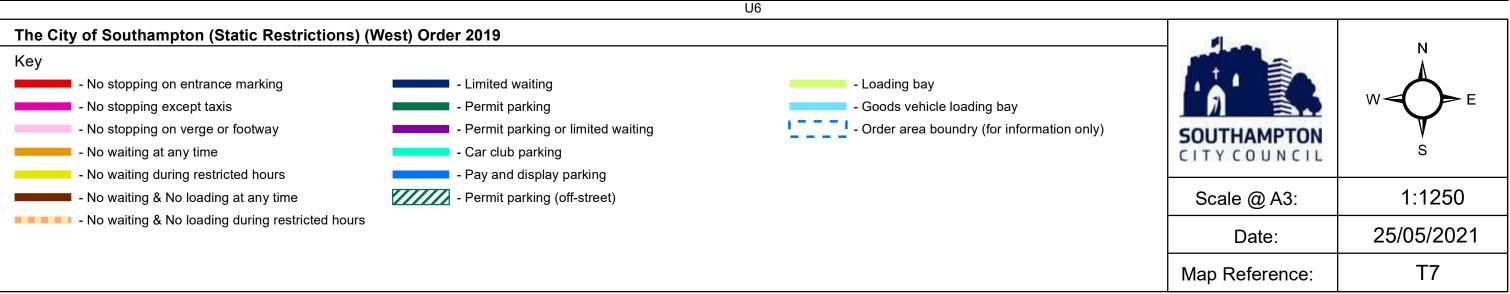
- No waiting & No loading at any time

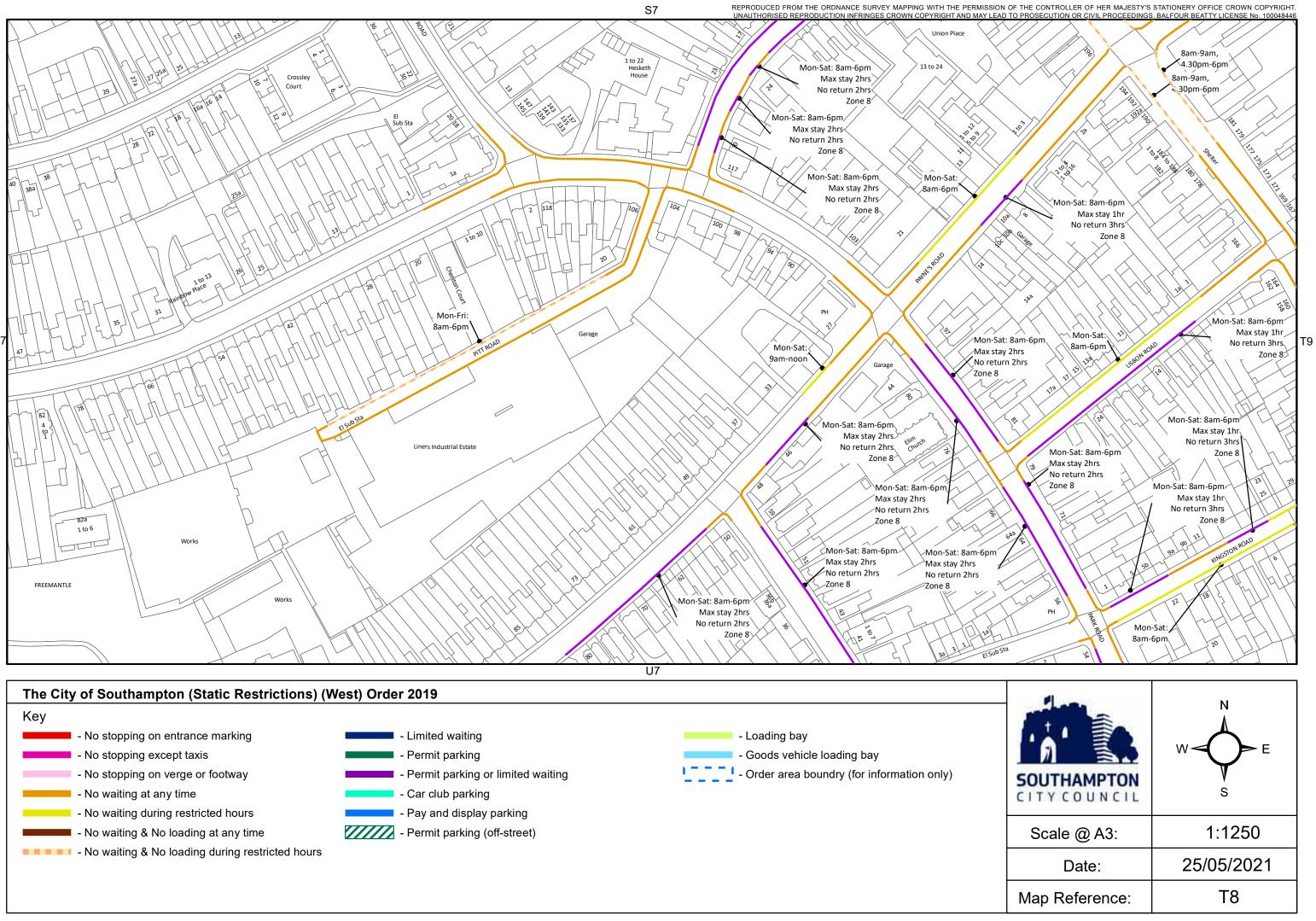
- No waiting at any time

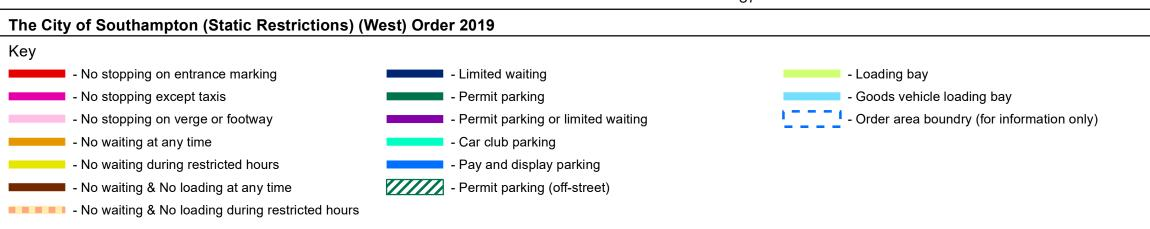
- No waiting & No loading during restricted hours

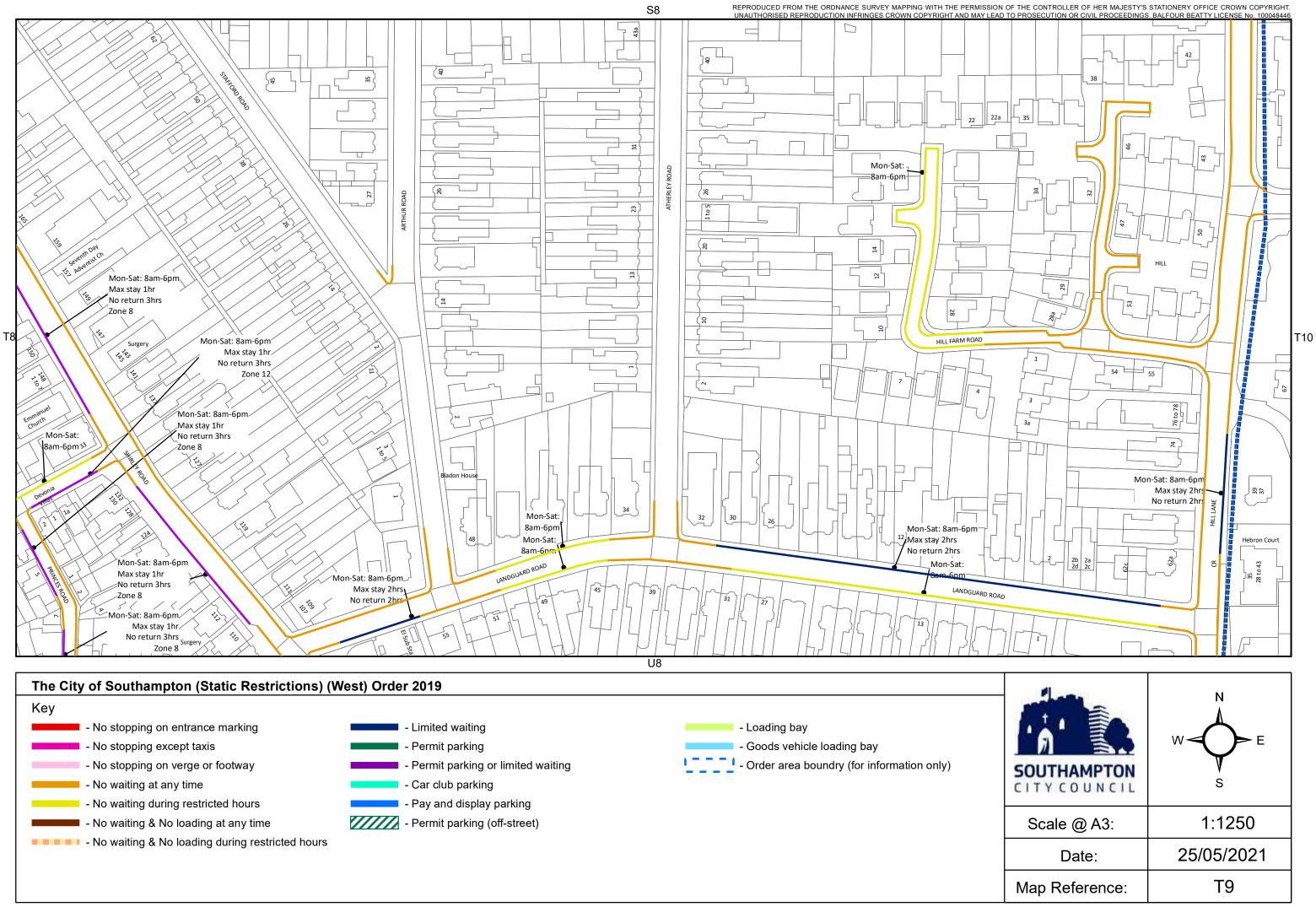




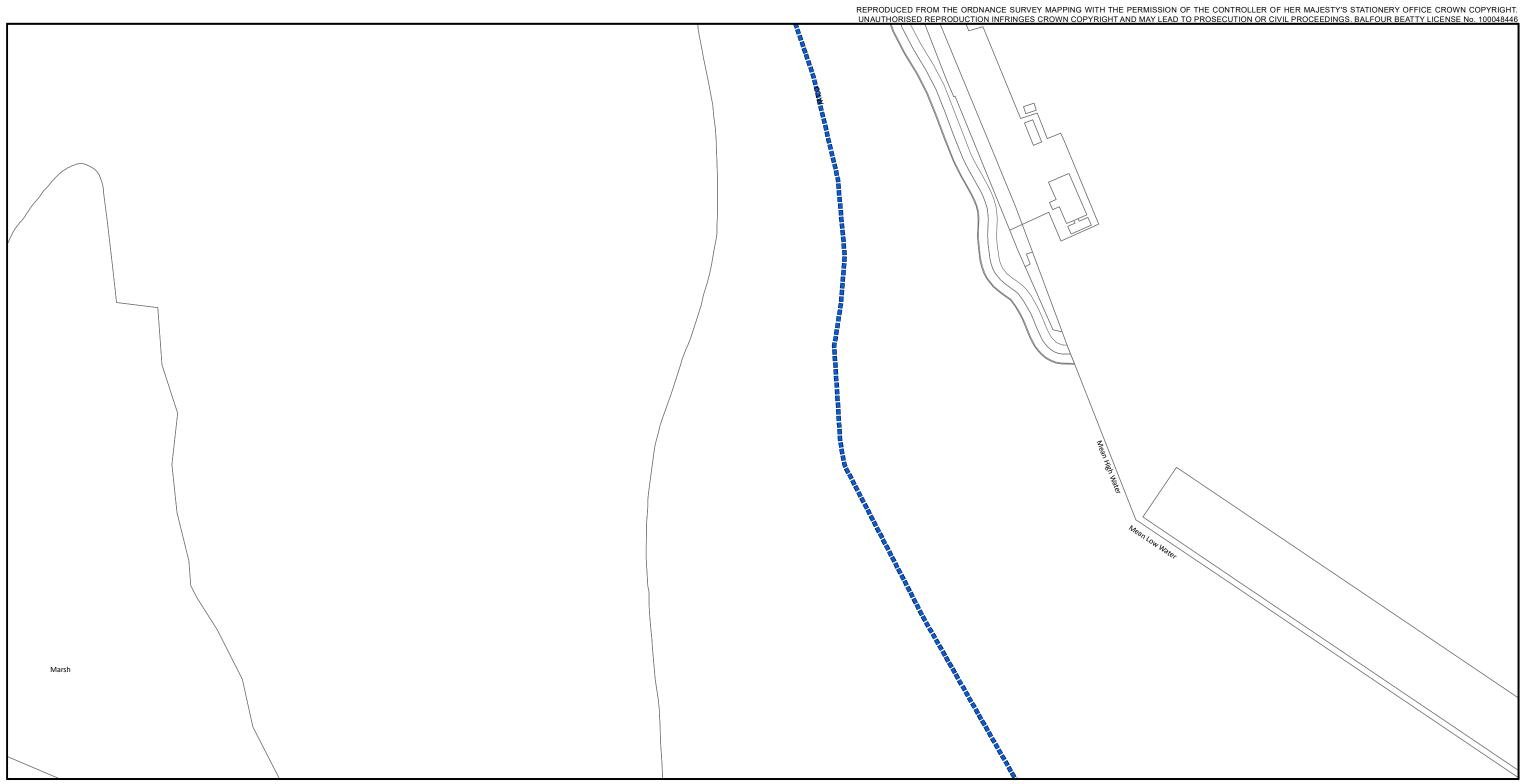




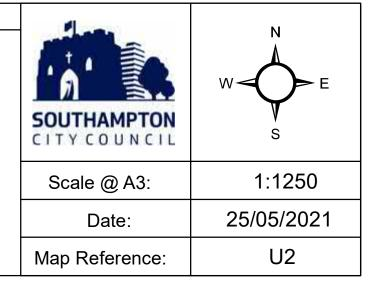




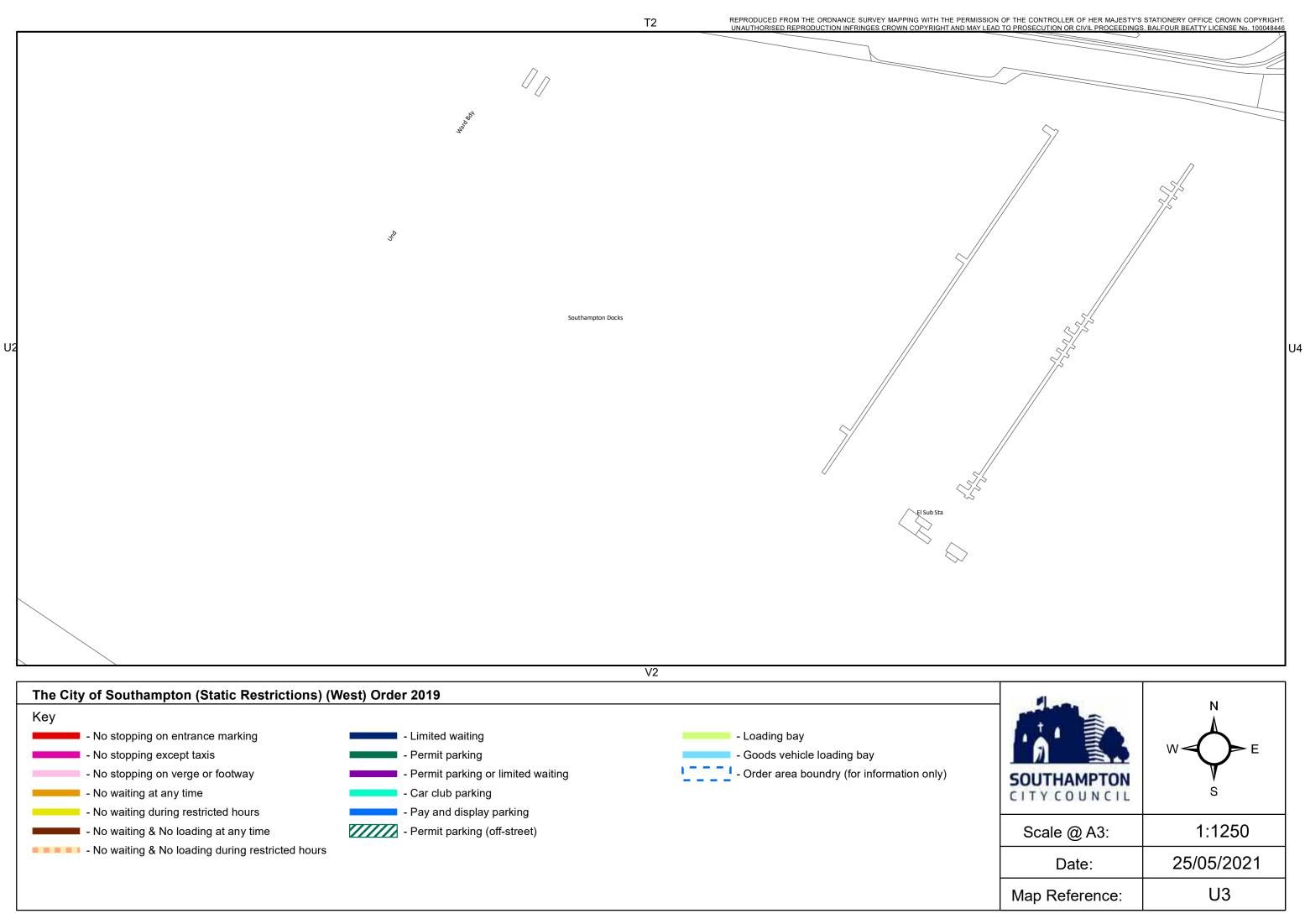


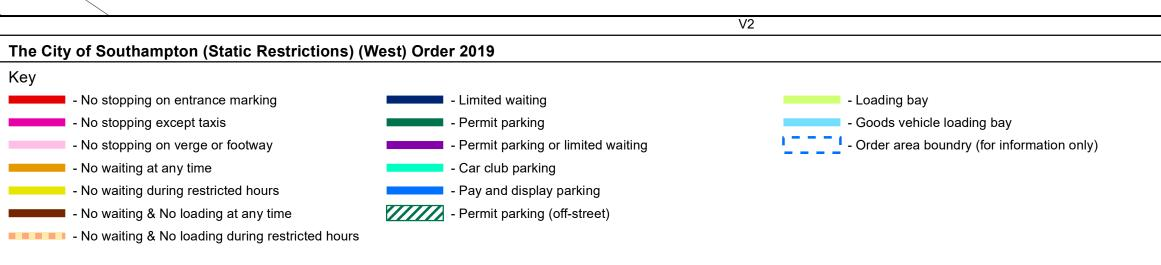


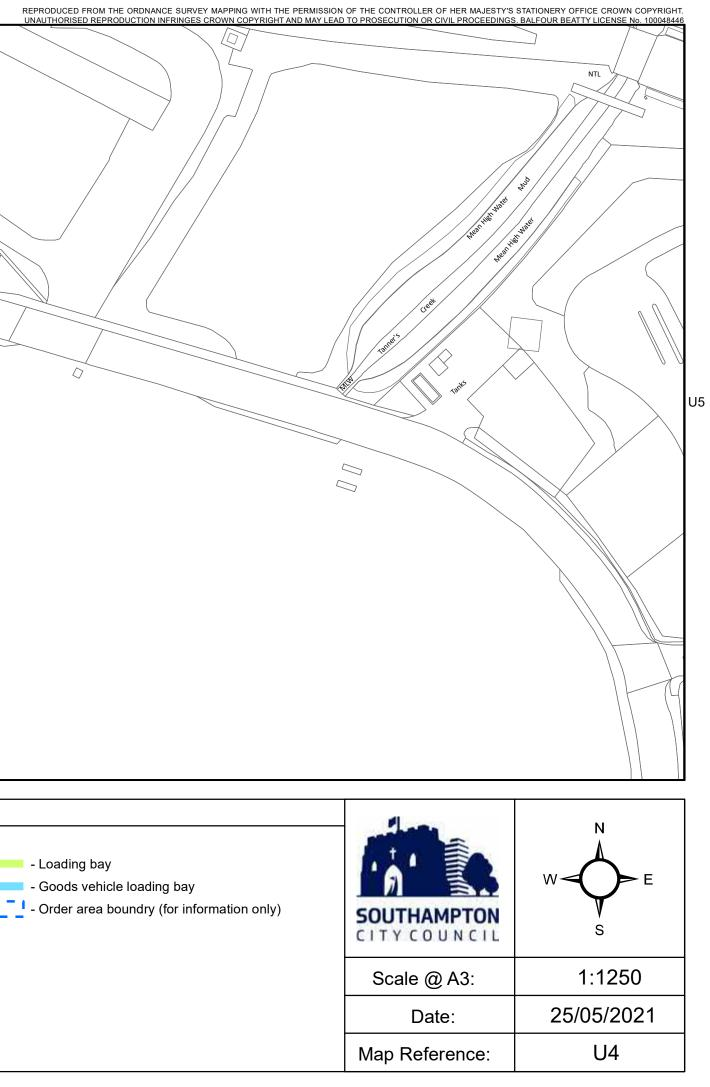
The City of Southampton (Static Restrictions) (West) Order 2019 Key - No stopping on entrance marking Limited waiting - Loading bay - No stopping except taxis - Goods vehicle loading bay - Permit parking ____ - Order area boundry (for information only) - Permit parking or limited waiting - No stopping on verge or footway - No waiting at any time - Car club parking - No waiting during restricted hours Pay and display parking - Permit parking (off-street) - No waiting & No loading at any time - No waiting & No loading during restricted hours

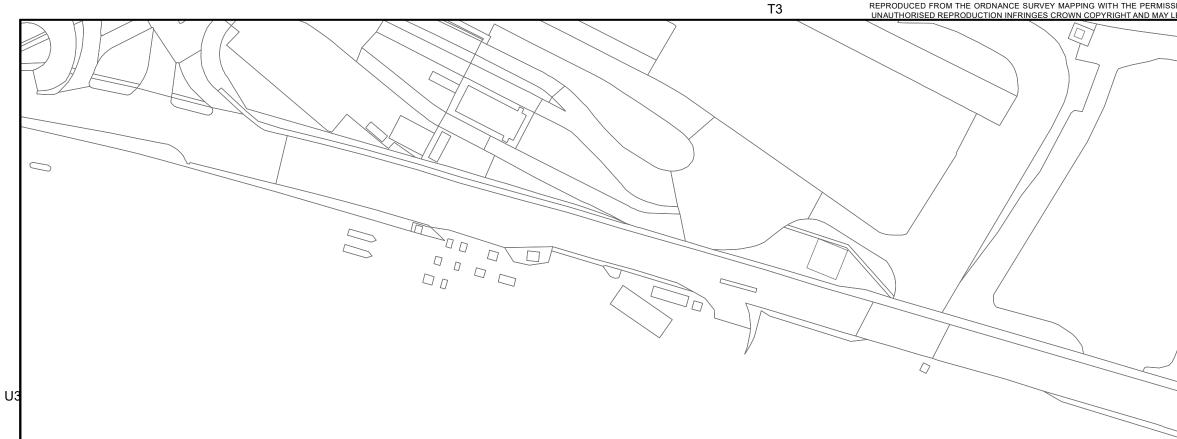


U3

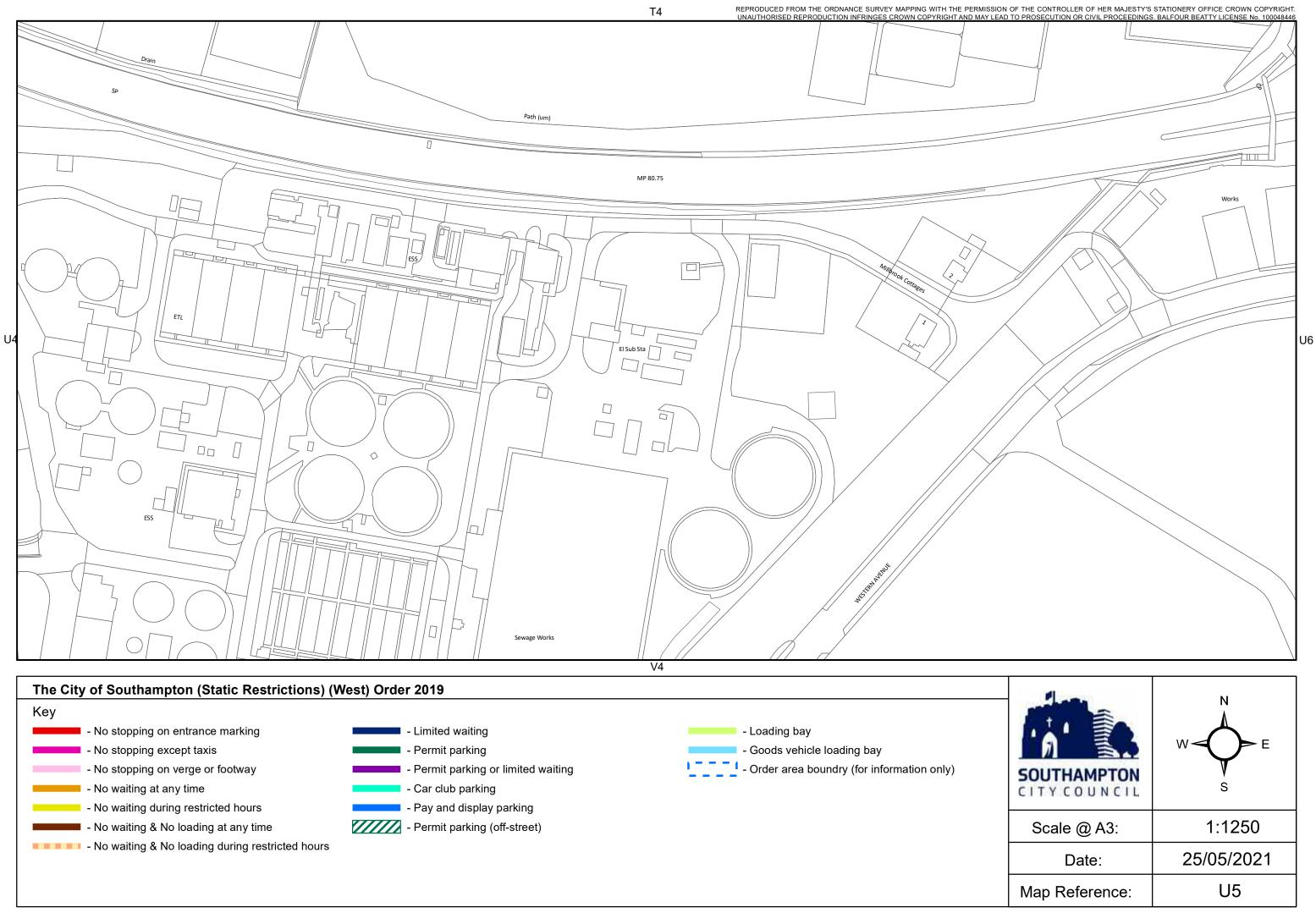




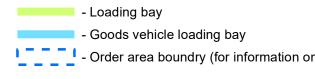


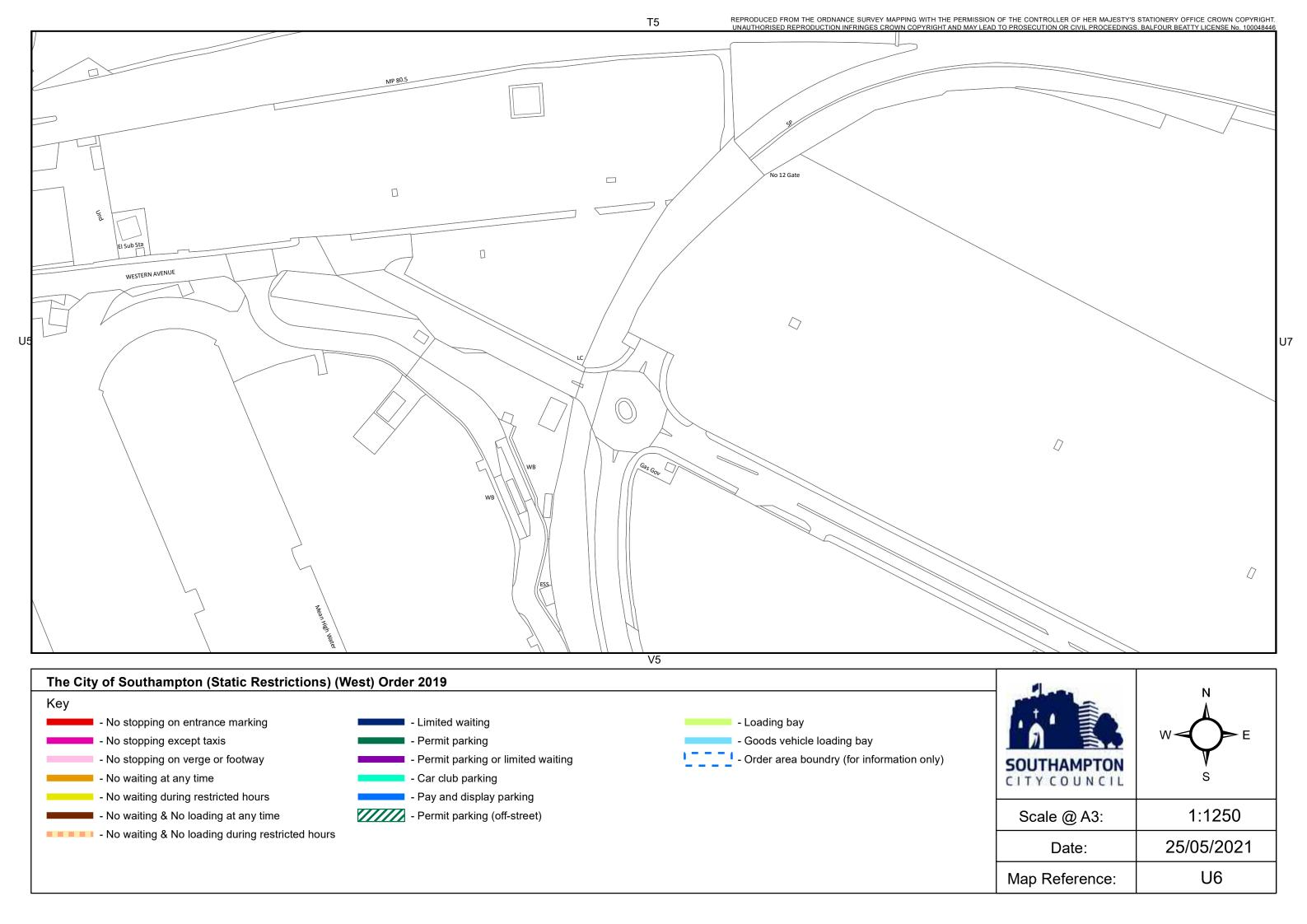


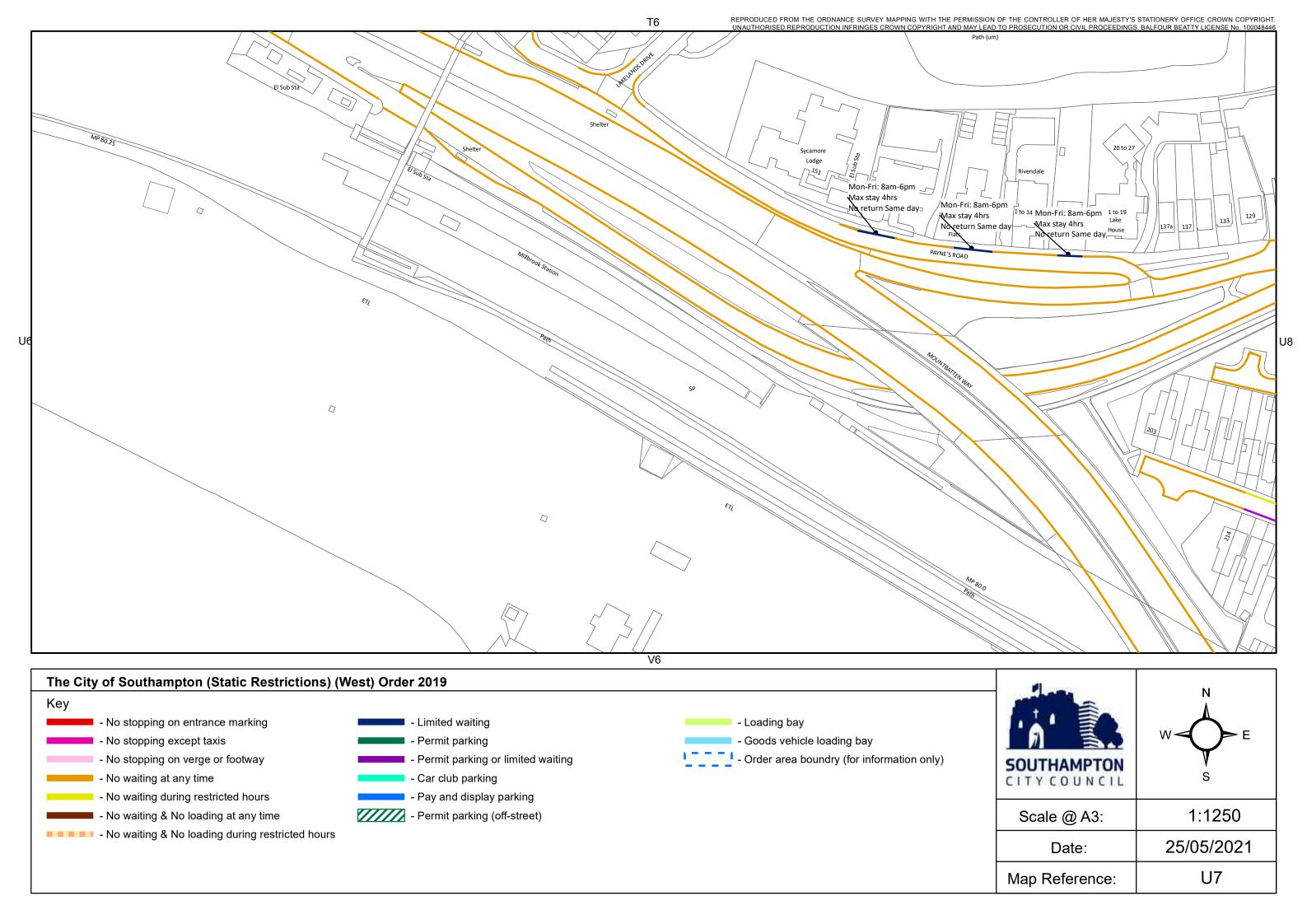


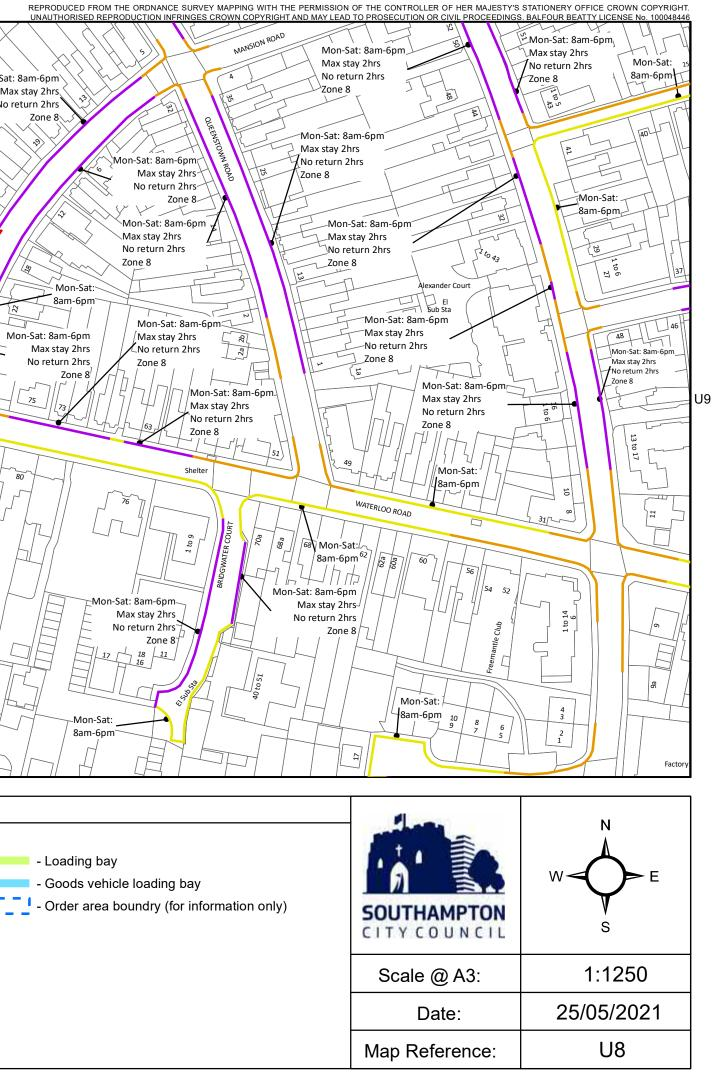


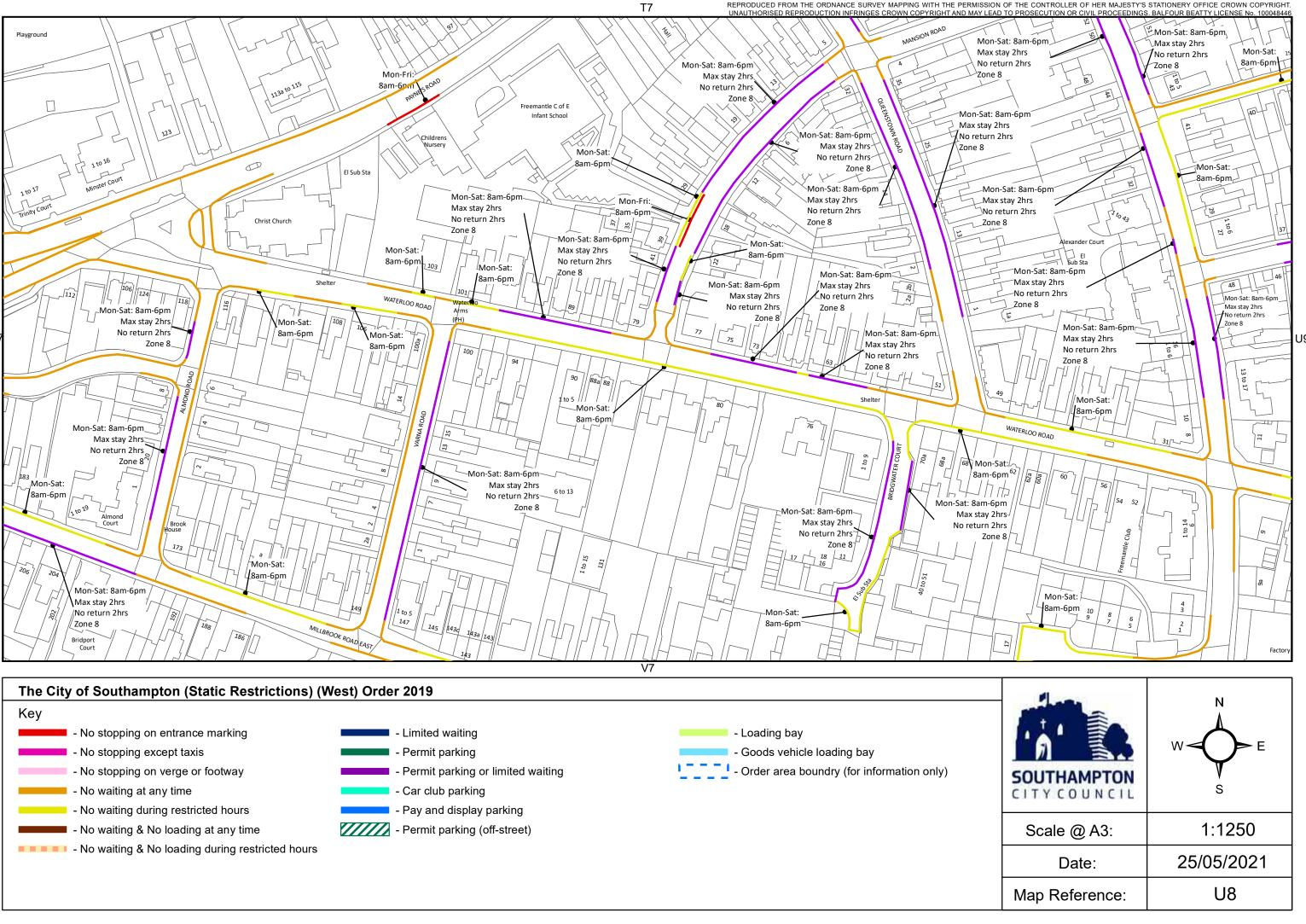






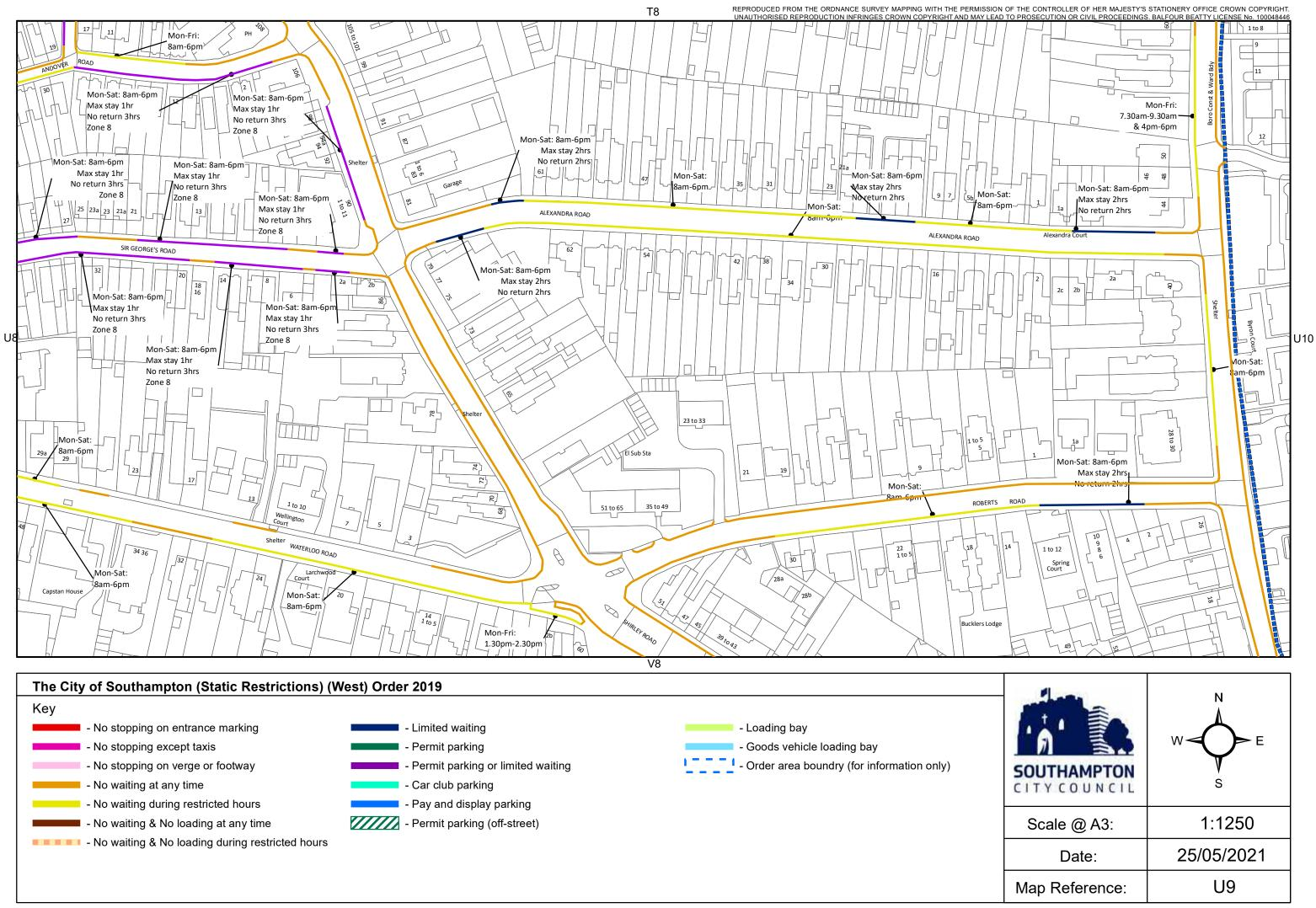


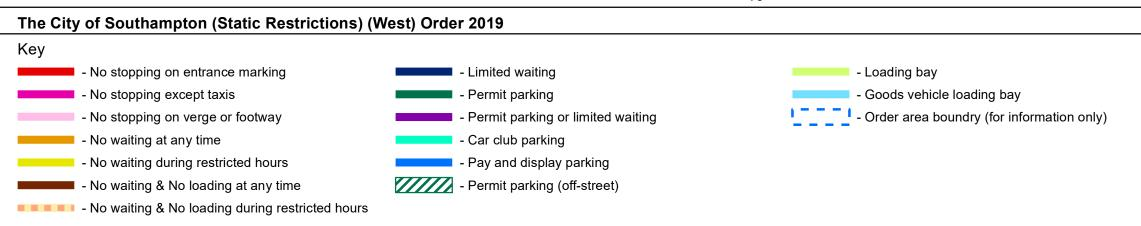







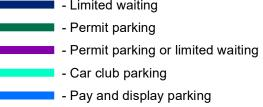
U








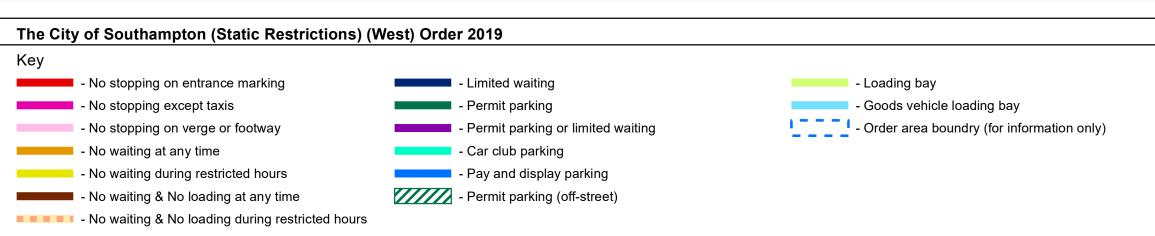
- No stopping on verge or footway - No waiting at any time
- No waiting during restricted hours
- No waiting & No loading at any time
- No waiting & No loading during restricted hours



- Permit parking (off-street)





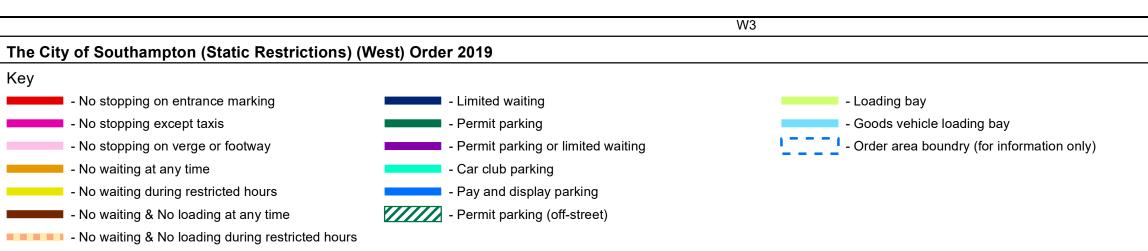


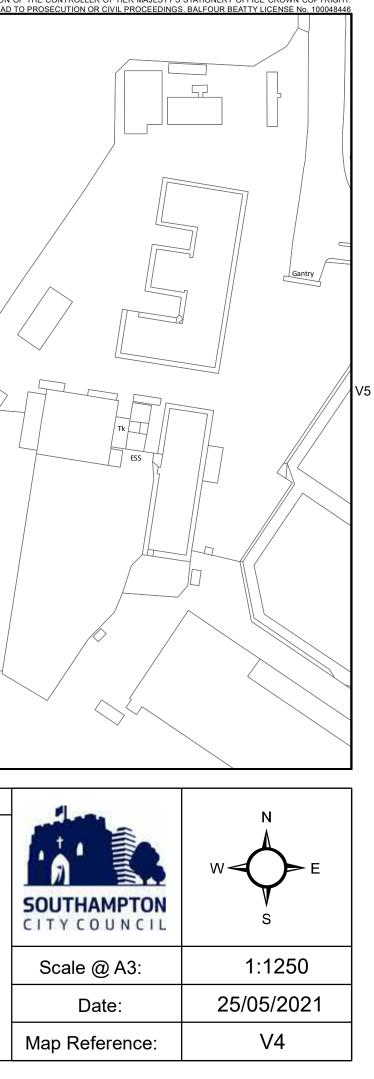
SOUTHAMPTON CITY COUNCIL	
Scale @ A3:	1:1250
Date:	25/05/2021
Map Reference:	V3

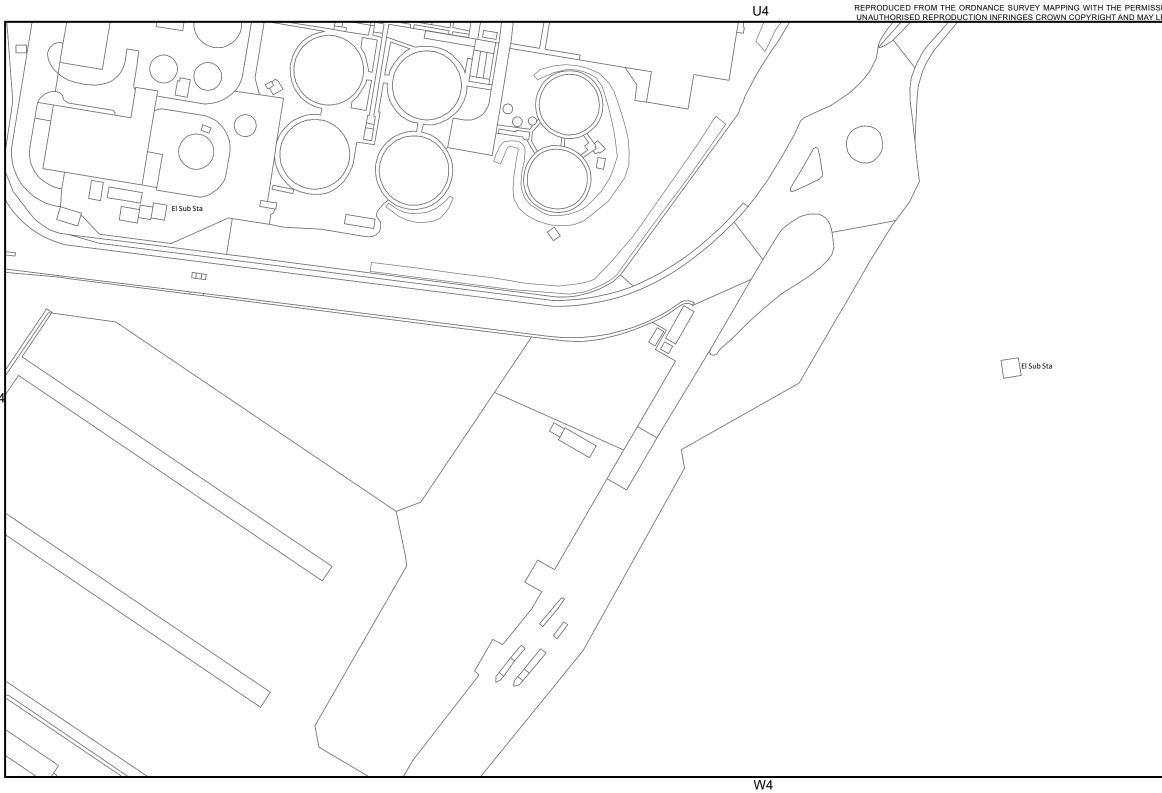
V4

V3

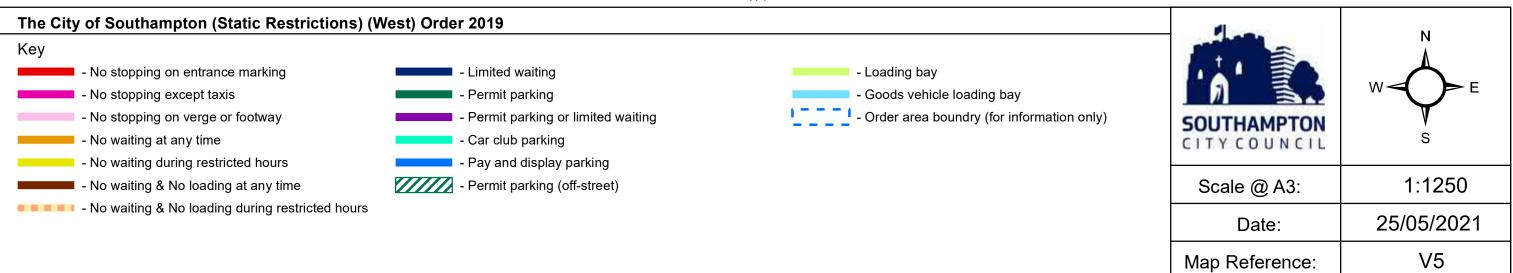
Prince Charles Container Port





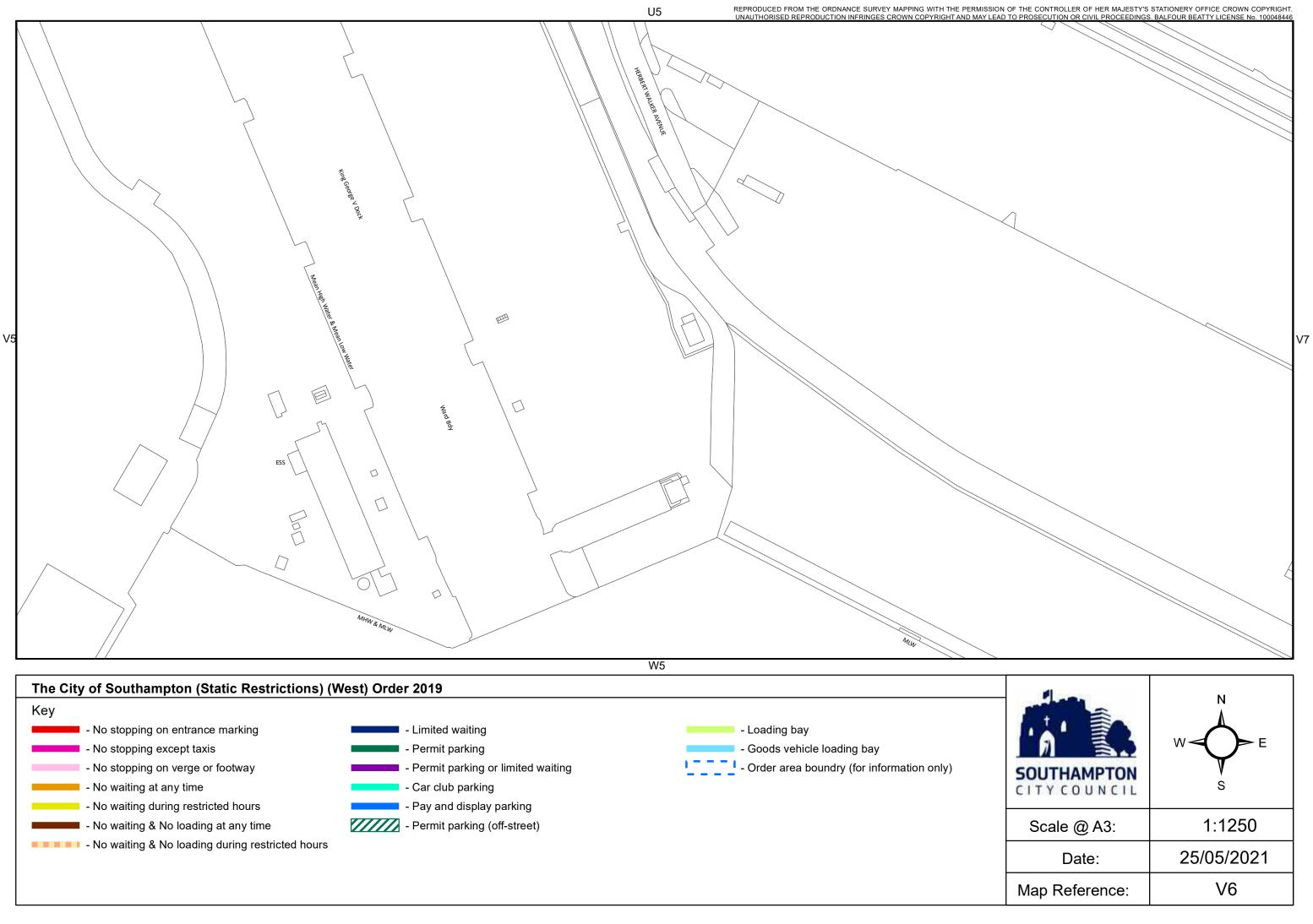


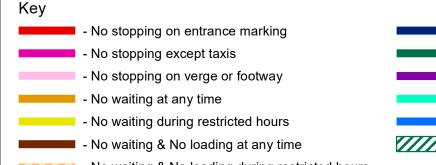
V



V6

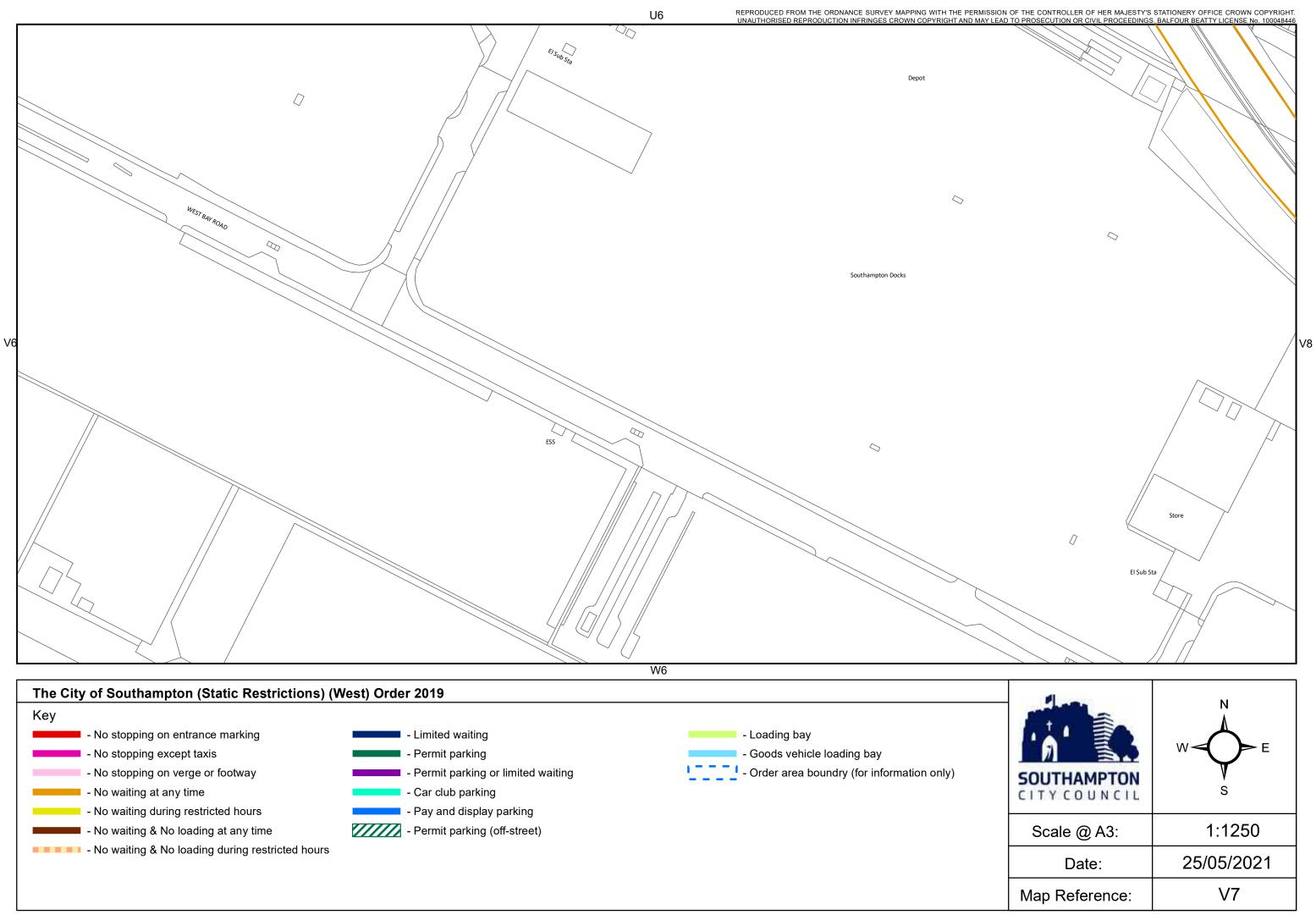
REPRODUCED FROM THE ORDNANCE SURVEY MAPPING WITH THE PERMISSION OF THE CONTROLLER OF HER MAJESTY'S STATIONERY OFFICE CROWN COPYRIGHT. UNAUTHORISED REPRODUCTION INFRINGES CROWN COPYRIGHT AND MAY LEAD TO PROSECUTION OR CIVIL PROCEEDINGS. BALFOUR BEATTY LICENSE No. 100048446

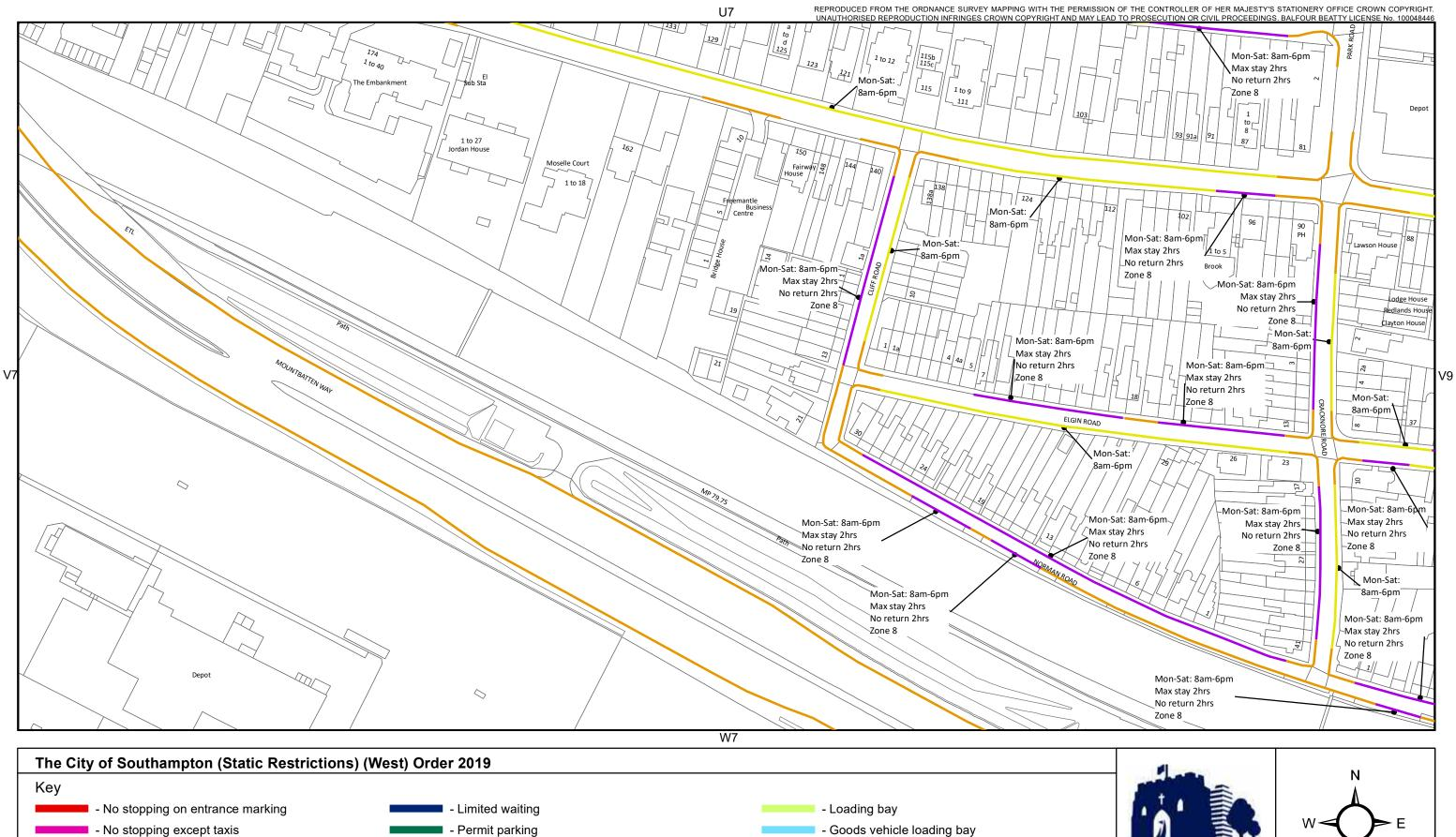


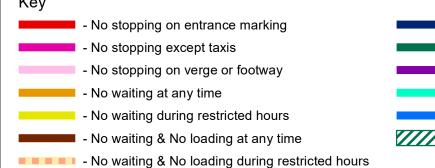


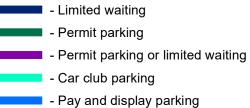




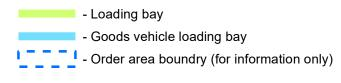




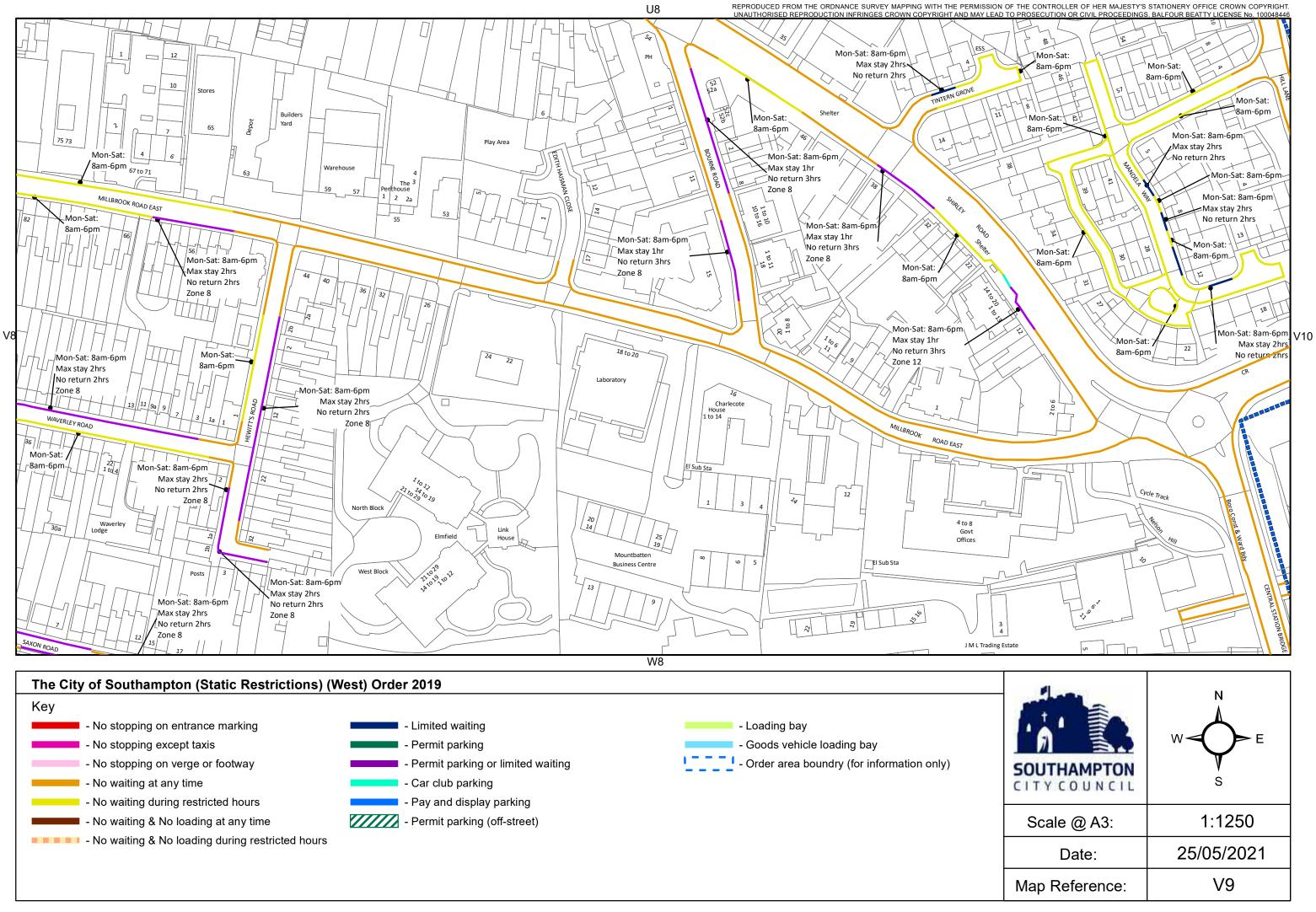


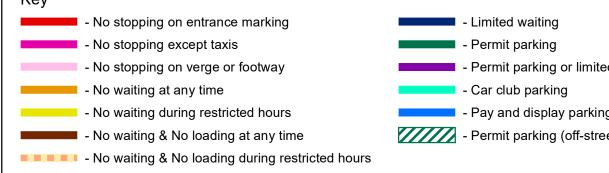


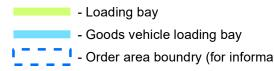
- Permit parking (off-street)

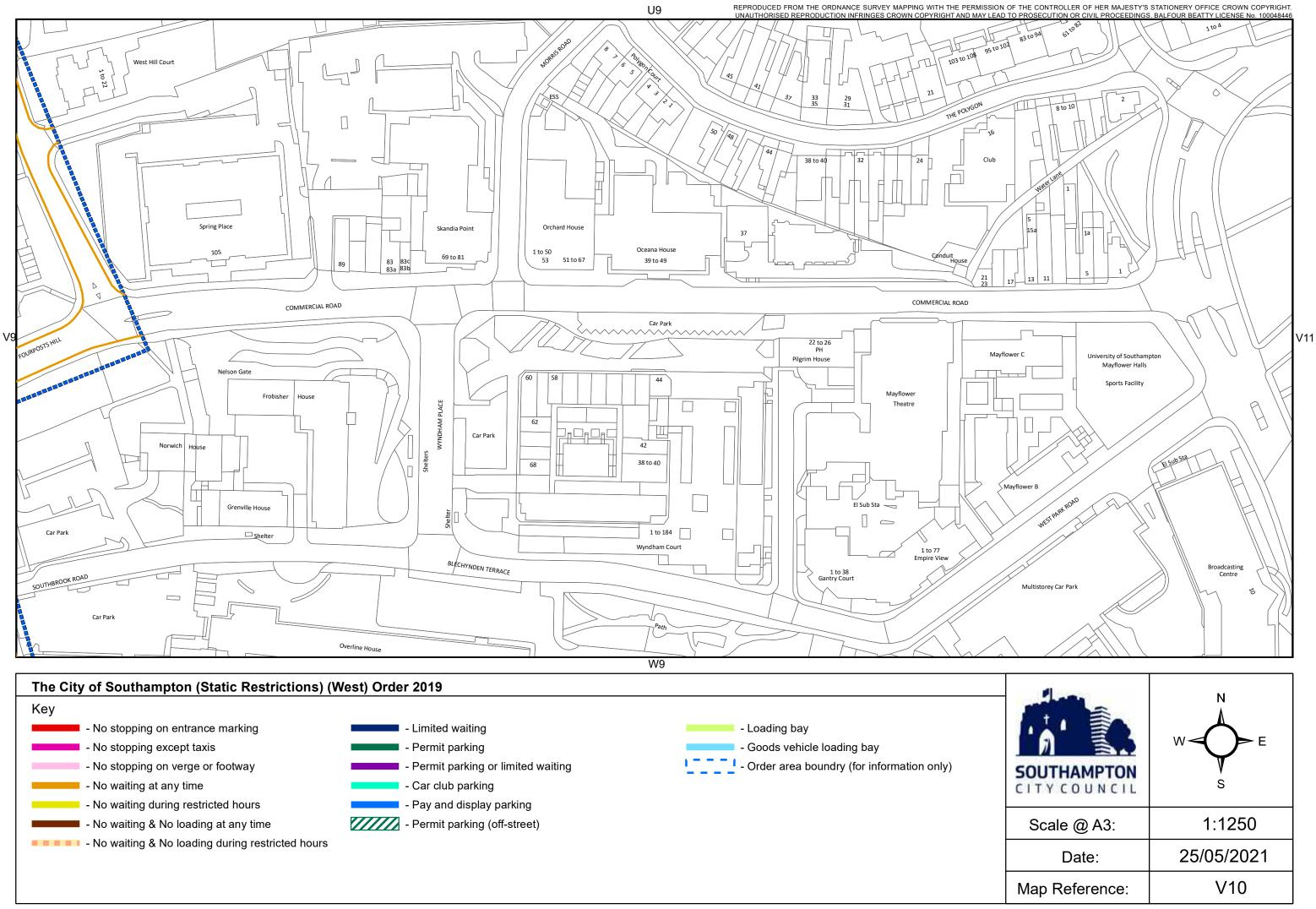


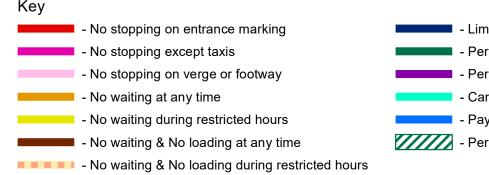


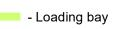






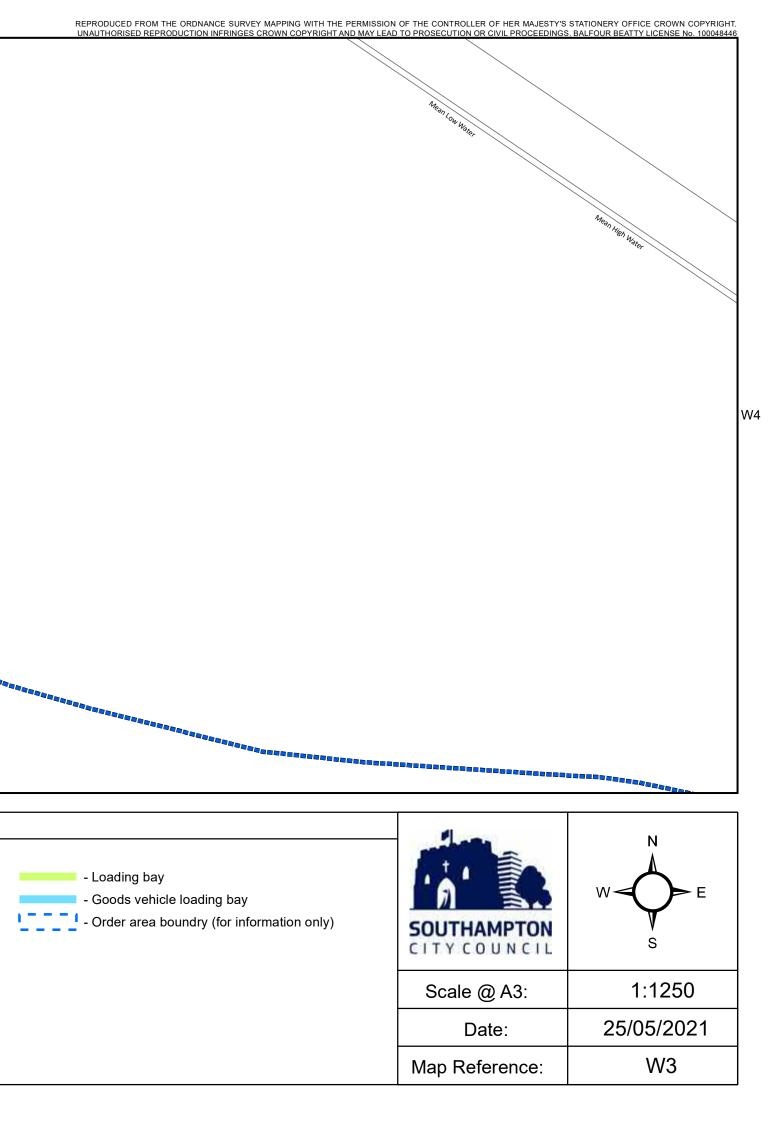


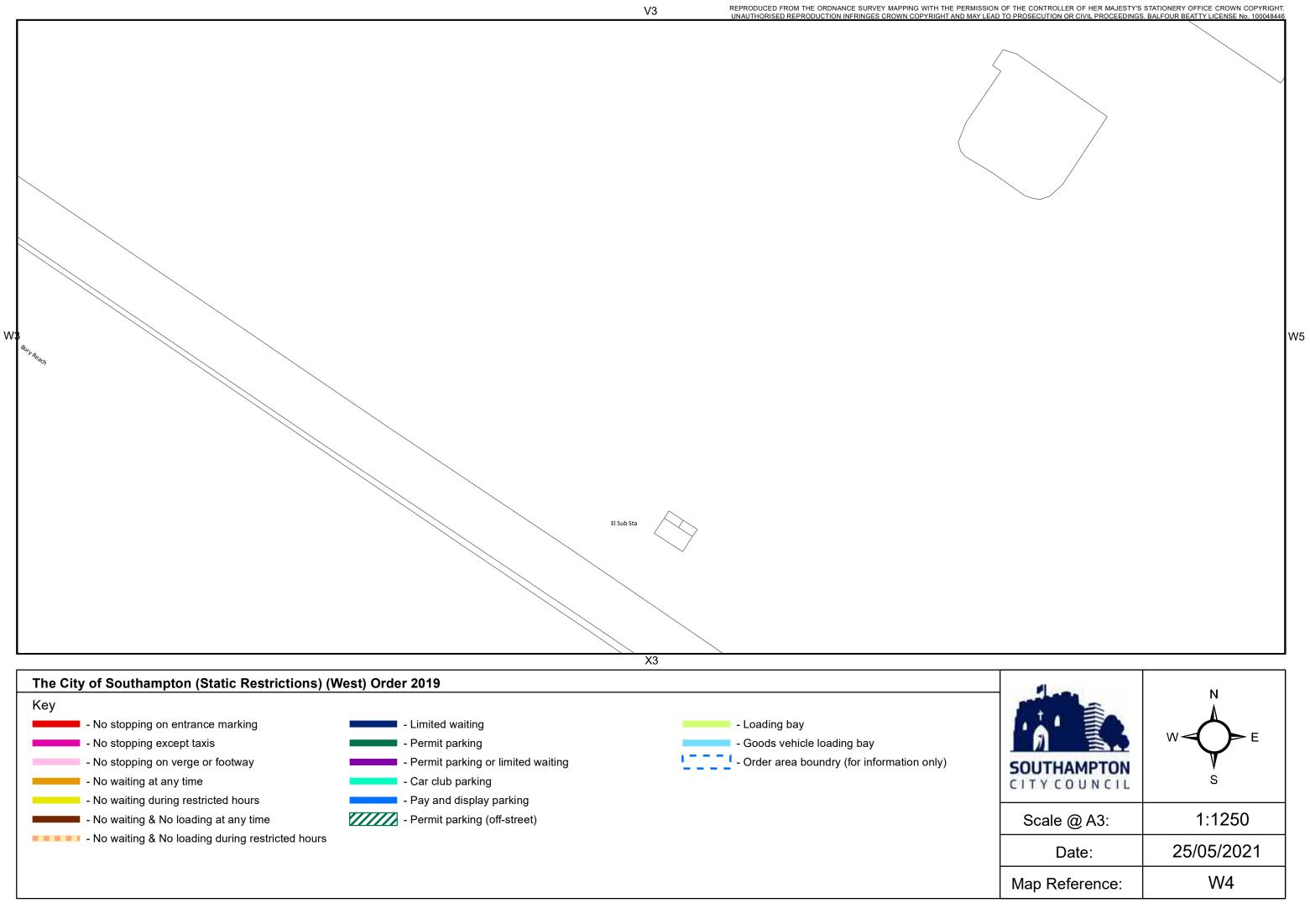


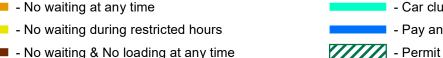


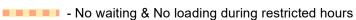
The City of Southampton (Static Restrictions) (West) Order 2019

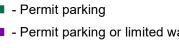






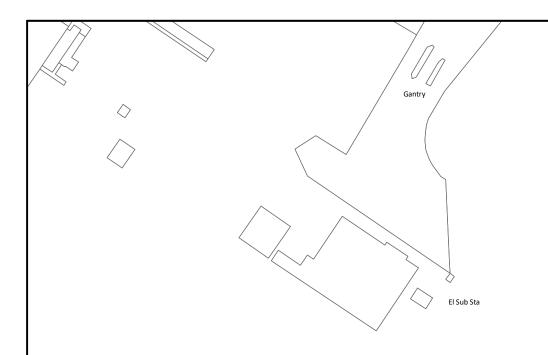




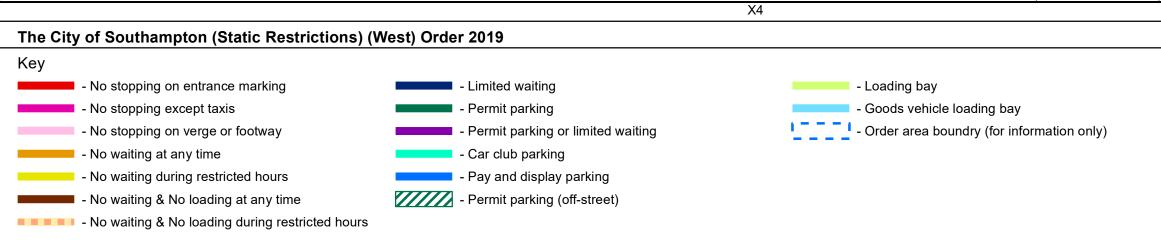


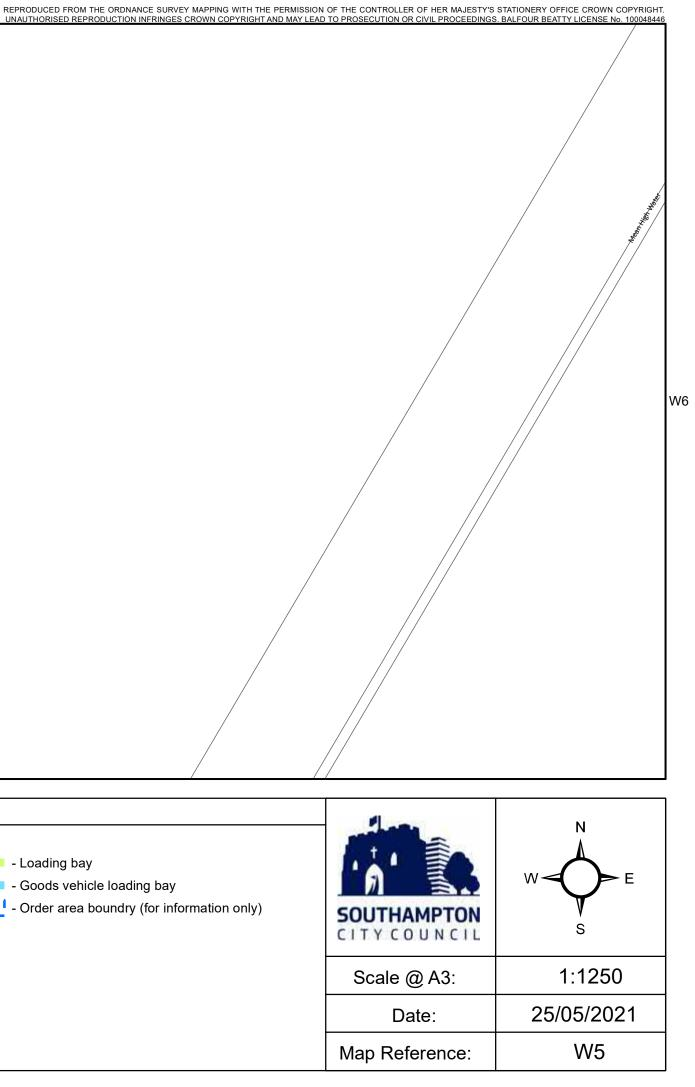


V4

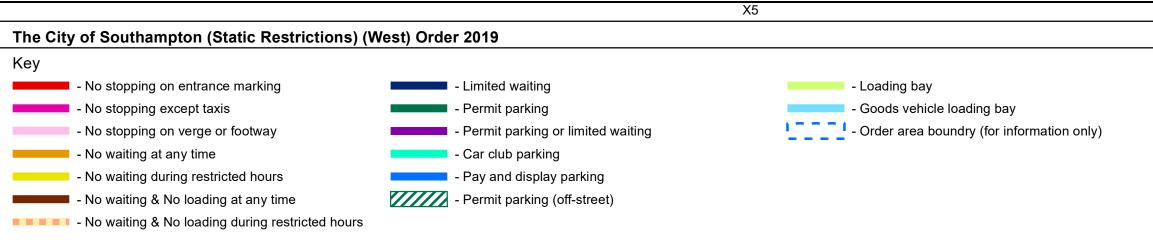


W4






Ward Bdy

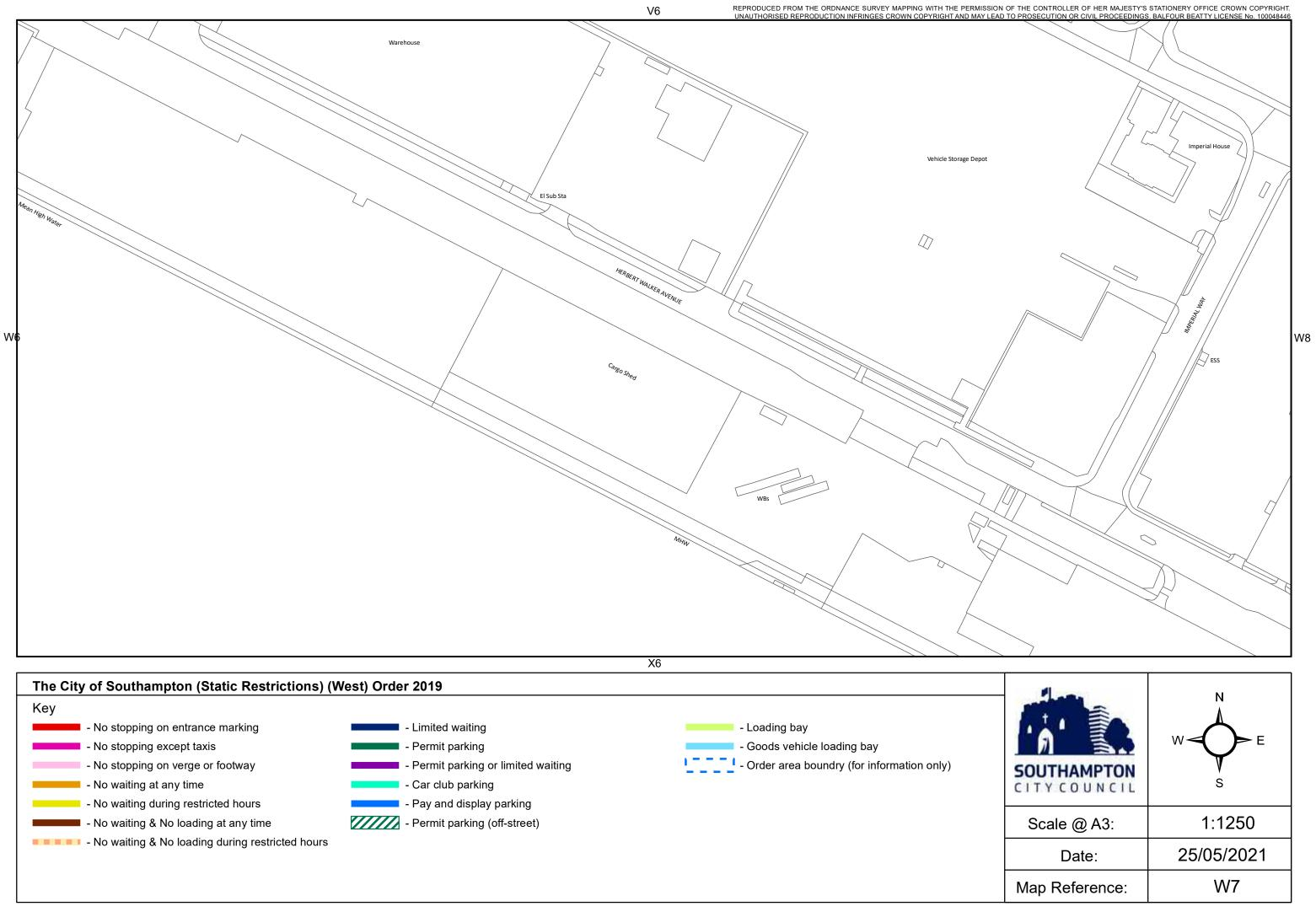


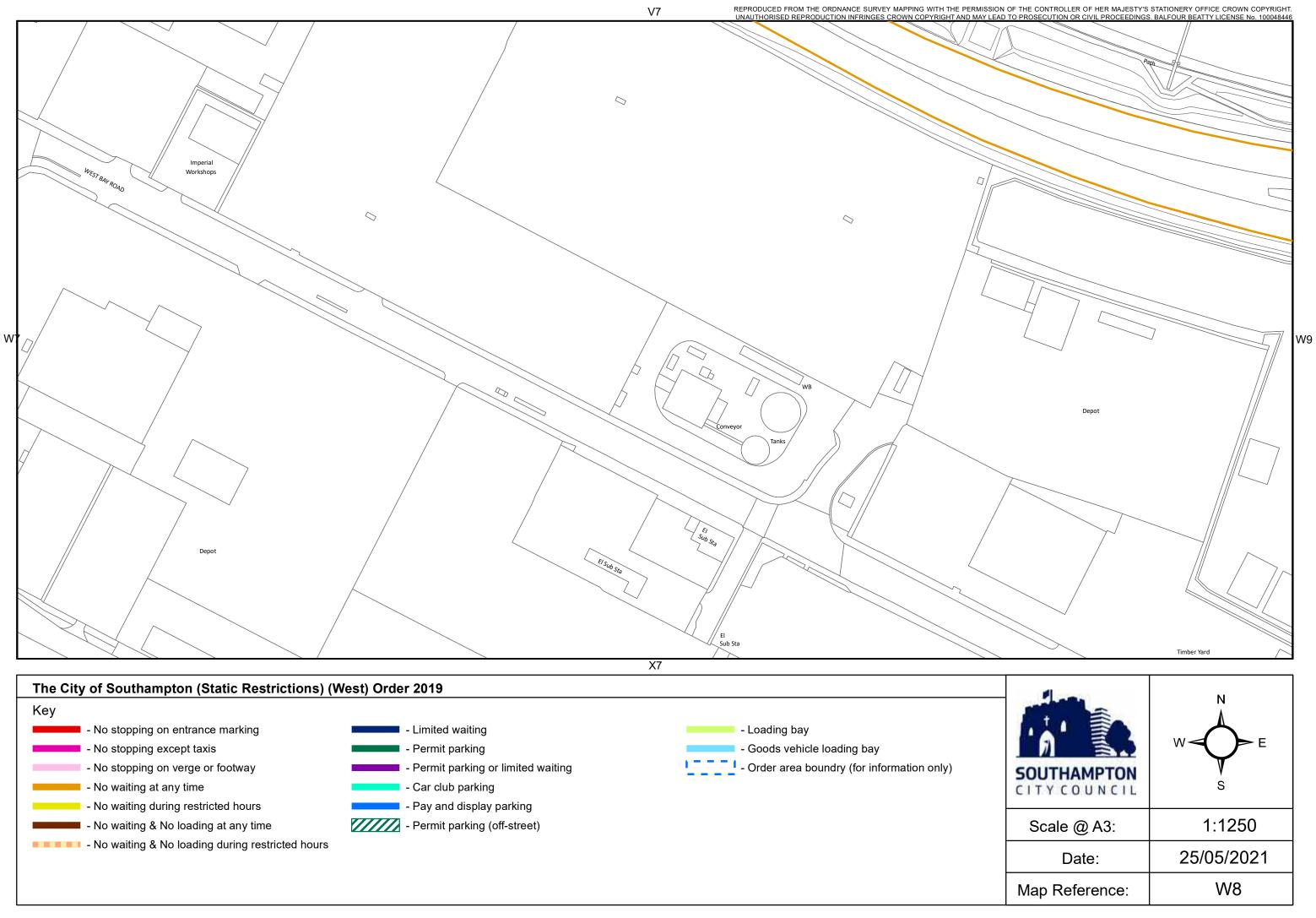
Und

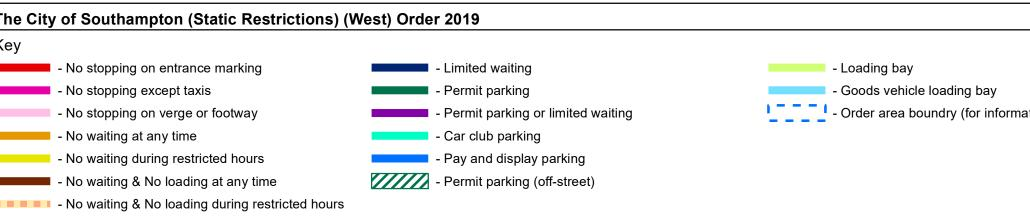
River Test

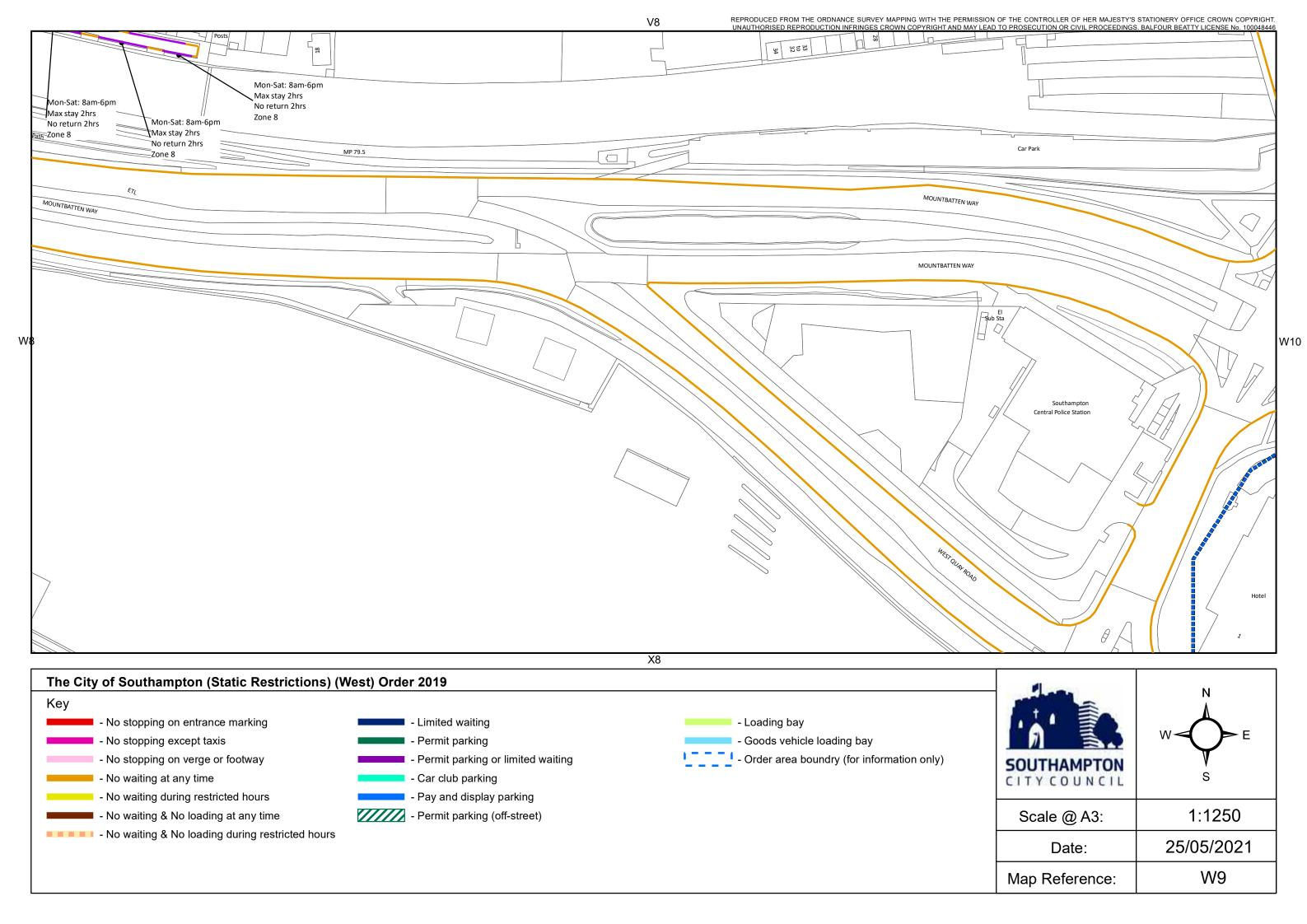


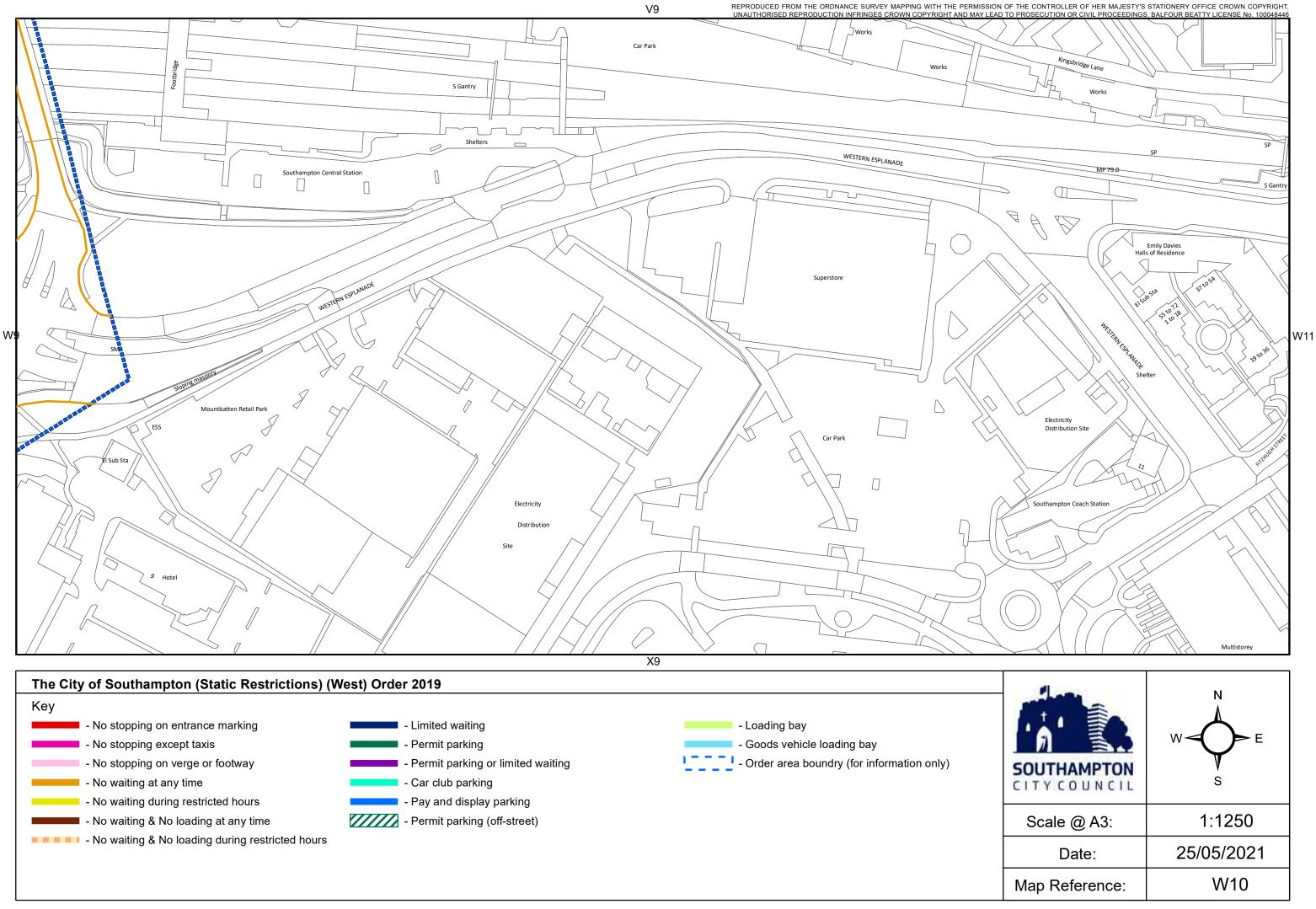


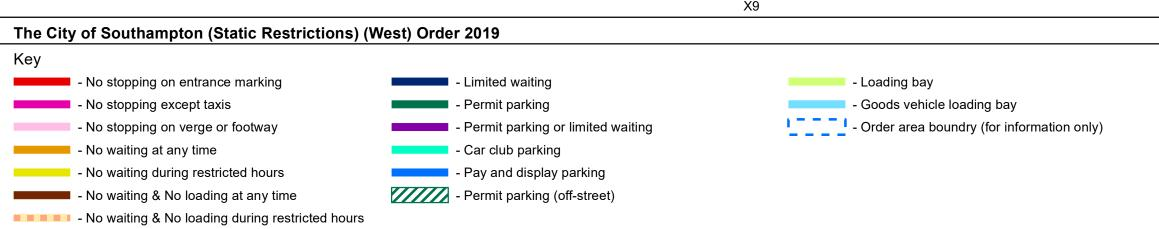











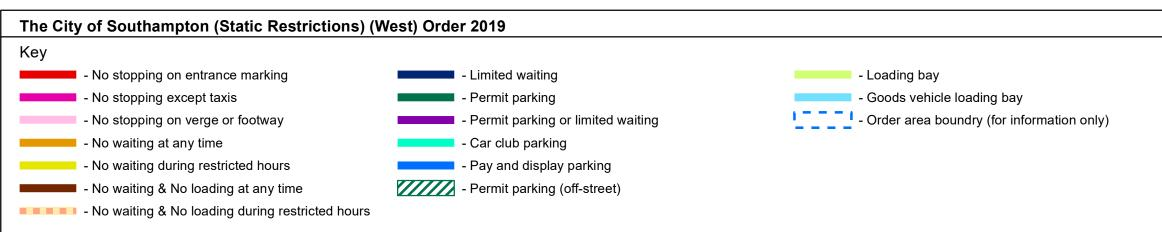


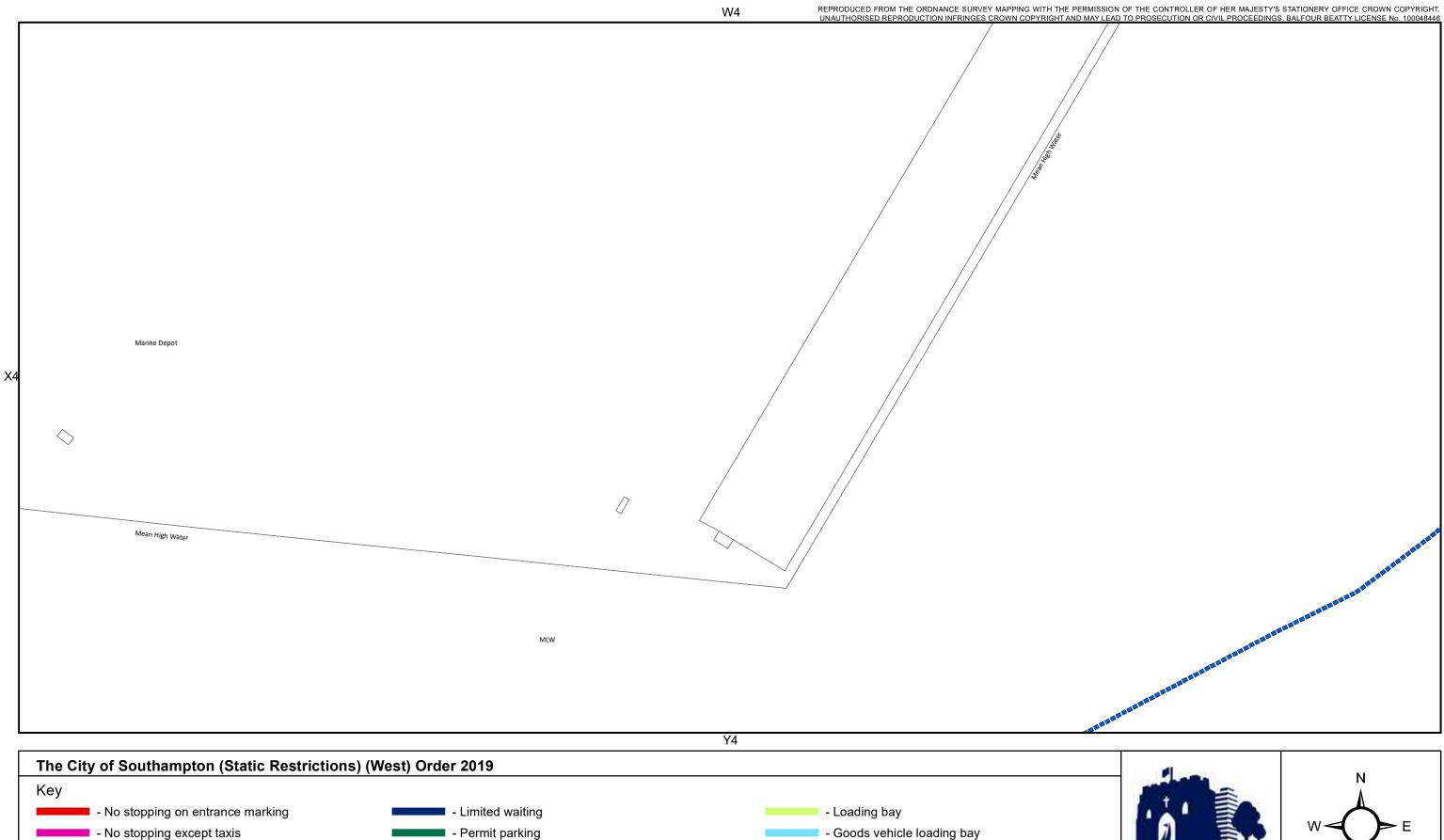


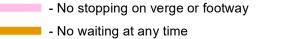




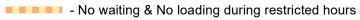


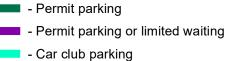




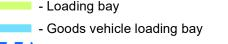


- No waiting during restricted hours
- No waiting & No loading at any time

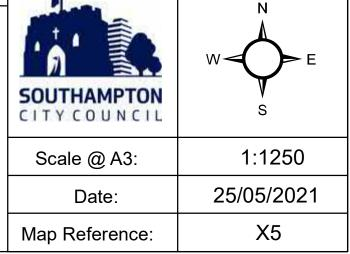




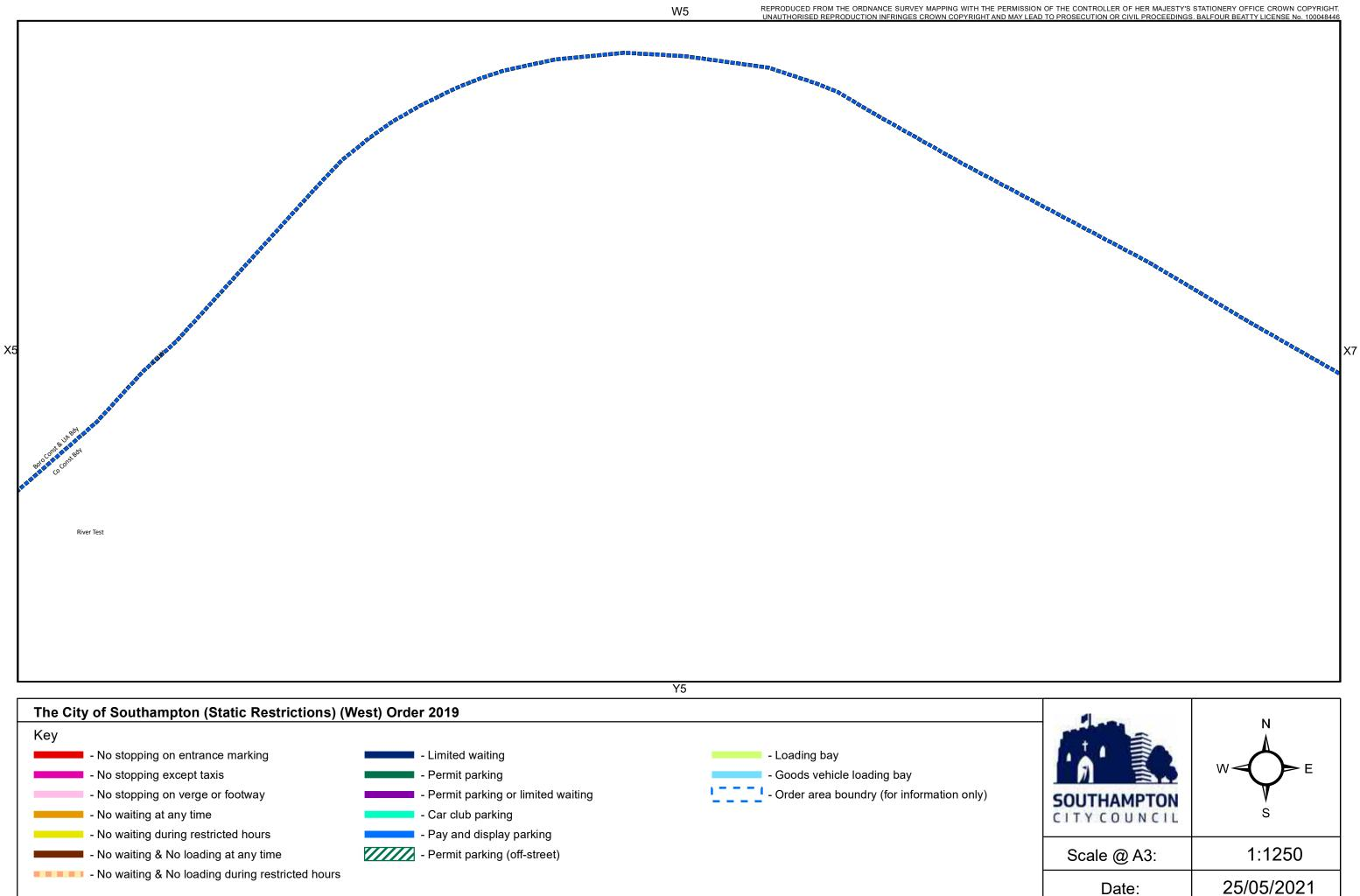
- Pay and display parking
- Permit parking (off-street)



- Order area boundry (for information only)



X6



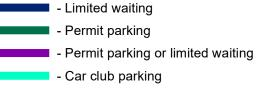
Map Reference:

X6



The City of Southampton (Static Restrictions) (West) Order 2019

- Key - No stopping on entrance marking - No stopping except taxis - No stopping on verge or footway - No waiting at any time - No waiting during restricted hours
 - No waiting & No loading at any time
- No waiting & No loading during restricted hours




- Pay and display parking
- Permit parking (off-street)

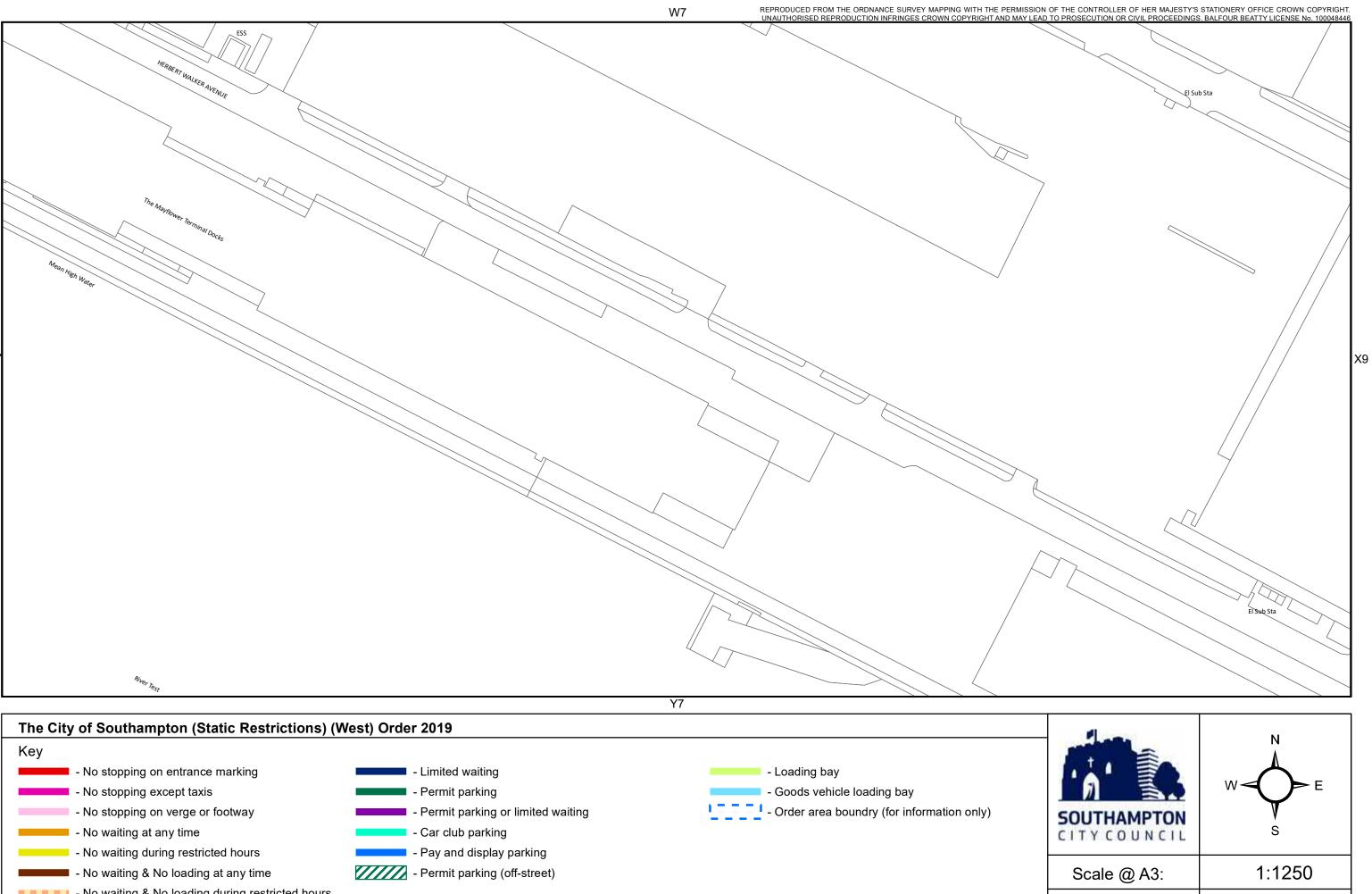
- Loading bay



- Goods vehicle loading bay



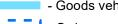




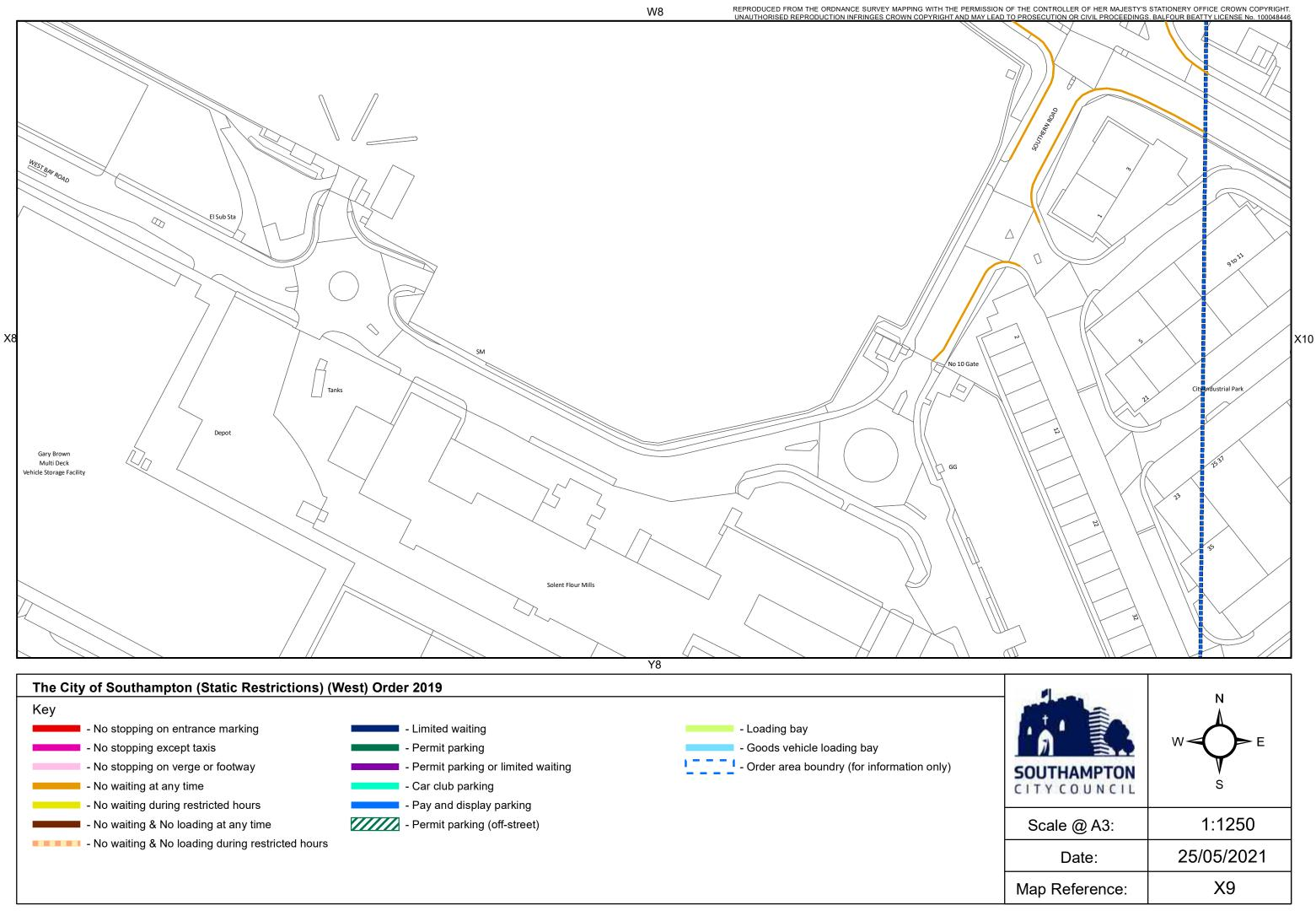
X7

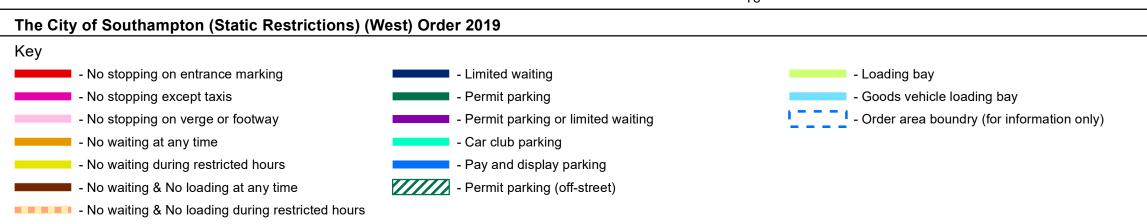
- No waiting & No loading during restricted hours

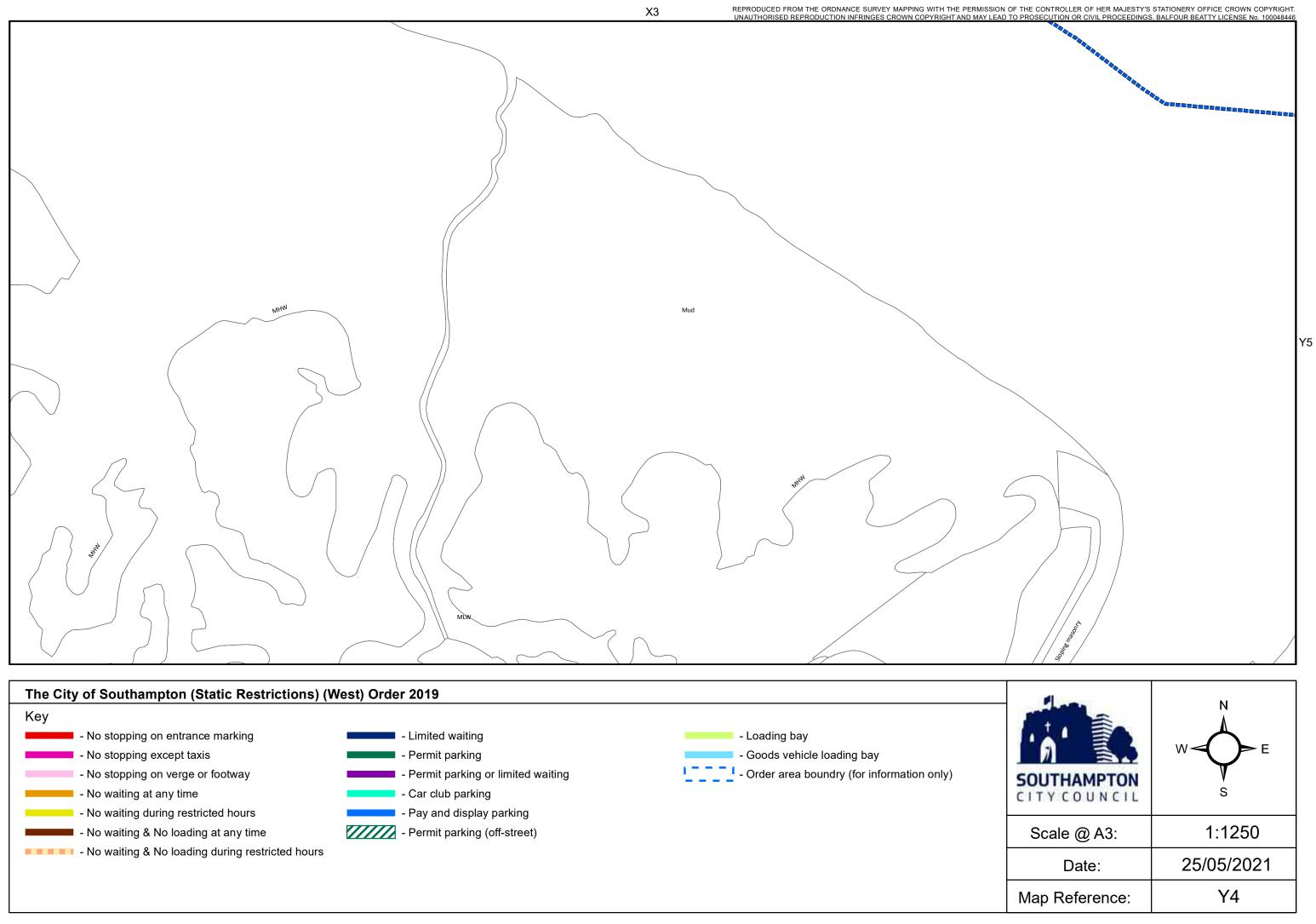




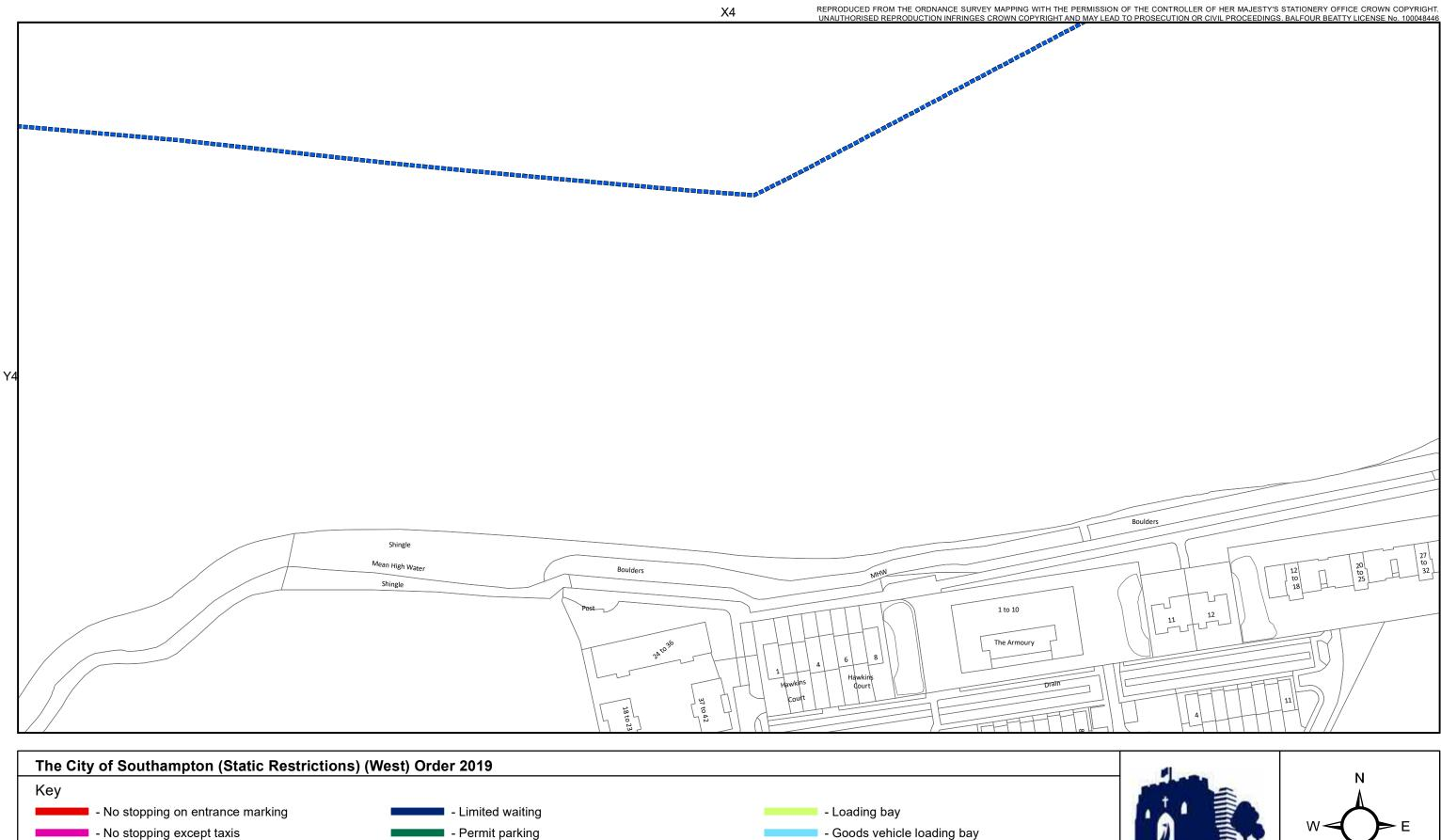
Date: Map Reference: 25/05/2021 X8







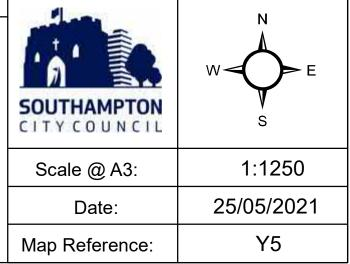





- No stopping on verge or footway
- No waiting at any time
 - No waiting during restricted hours
- No waiting & No loading at any time
- No waiting & No loading during restricted hours



- Permit parking or limited waiting
- Car club parking
- Pay and display parking
- Permit parking (off-street)





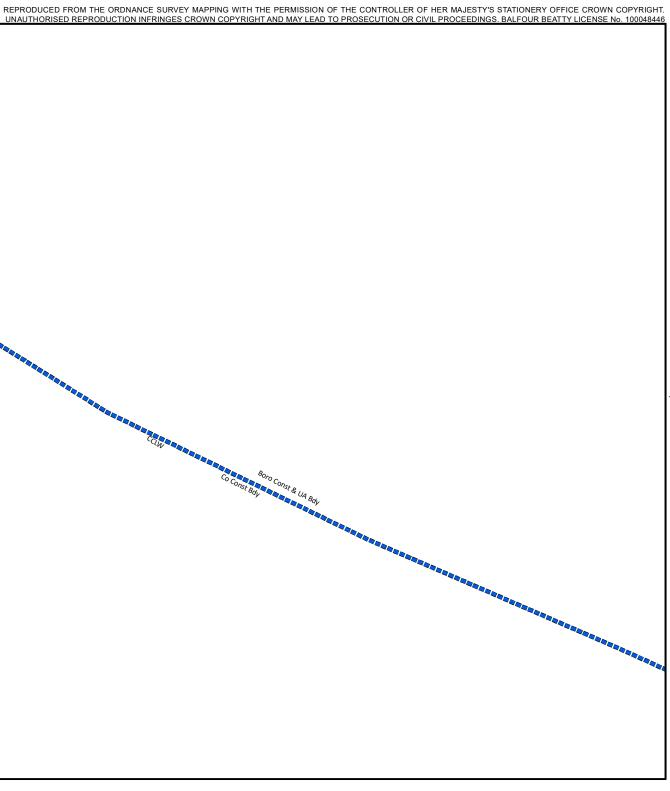
- No waiting at any time
- No waiting during restricted hours
- No waiting & No loading at any time
- No waiting & No loading during restricted hours

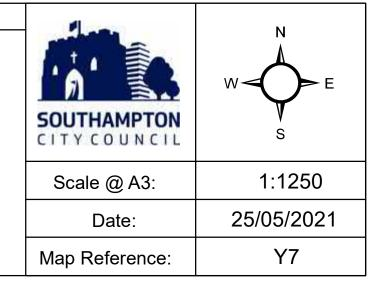


- Loading bay



- Goods vehicle loading bay





Y8

 The City of Southampton (Static Restrictions) (West) Order 2019

 Key

 - No stopping on entrance marking


 - No stopping except taxis

- No stopping on verge or footway
- No waiting at any time
 - No waiting during restricted hours
- No waiting & No loading at any time
- No waiting & No loading during restricted hours

iver Test




- Permit parking (off-street)





- Goods vehicle loading bay

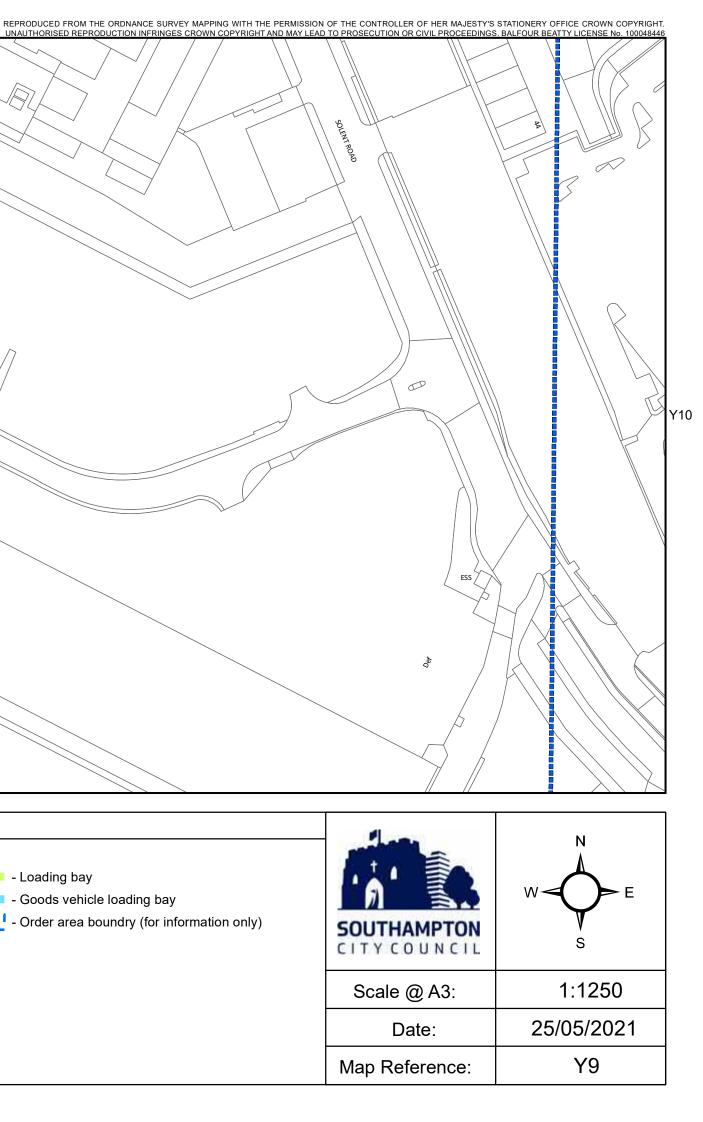


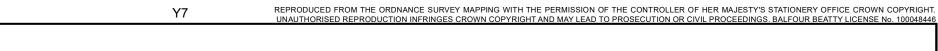
Y8


The City of Southampton (Static Restrictions) (West) Order 2019

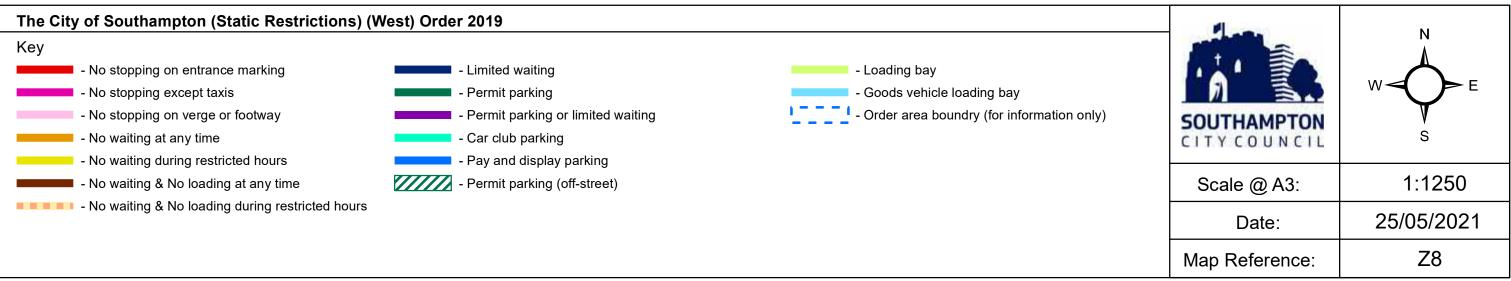



Z8








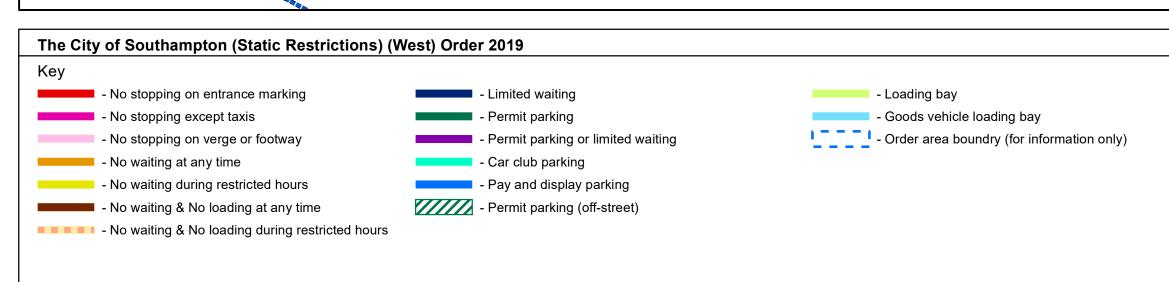


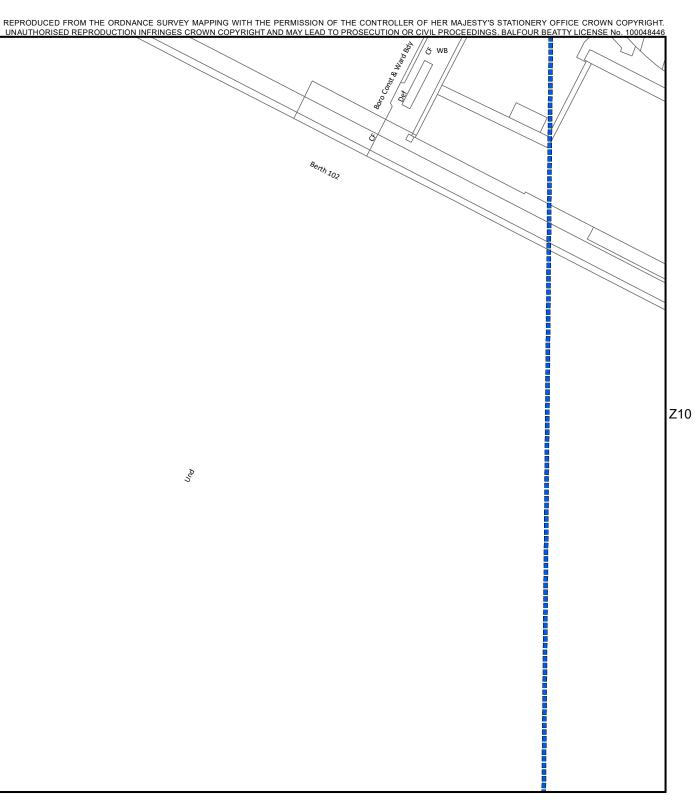


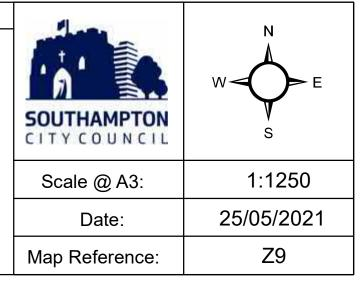
Z9

 ρu_{η}



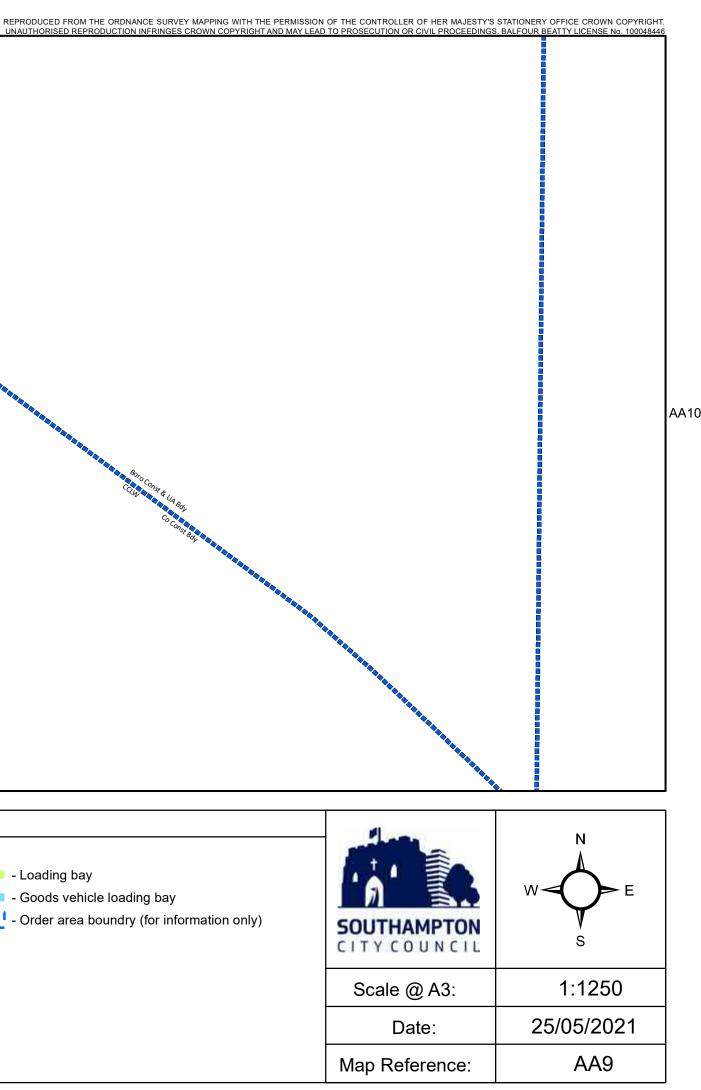





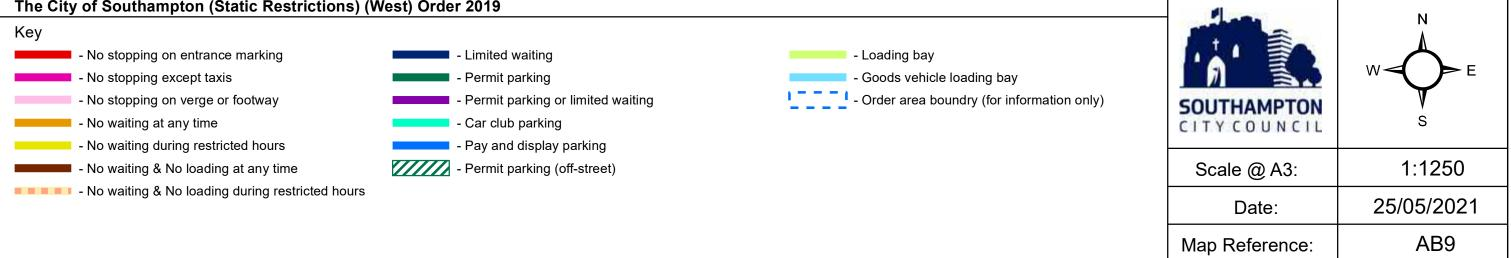


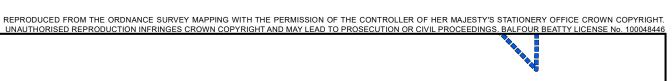
Z8











AB10

Schedule 2 - Pay and Display Tariffs

Tariff	Length of stay				
	Up to 1 hour	Up to 2 hours	Up to 3 hours	Up to 4 hours	
Yellow	£2.00	£3.00	£4.00	£4.80	

Schedule 3 – Parking Permits

Column1	Column 2	Column 3	Column 4	Column 5
Parking Permit	Charge	Valid for	Eligibility	Conditions of use
Residents Permit		1 year	 The applicant must reside in a property specified in the Permit Entitlement Register as being eligible for a Residents Permit. 	 Only valid for use in the v Only valid for use in the z
			 The applicant must reside in a property that the Council considers is within the zone to which the Residents Permit will apply. 	
	£30		• The applicant must be the owner of the vehicle to which the Residents Permit will apply or must use it with the permission of the owner on a regular basis during the course of their employment.	
			The vehicle to which the Residents Permit will apply must be registered and insured in the UK.	
			• The vehicle to which the Residents Permit will apply must not exceed 5m in length, 3.5 t in weight or seat more than 8 passengers.	
			 Maximum of 1 Residents Permit per person. The maximum per property shall be as specified in the Permit Entitlement Register. 	
Temporary Residents Permit	£15	3 months	The applicant must reside in a property specified in the Permit Entitlement Register as being eligible for a Residents Permit.	 Only valid for use in the v Only valid for use in the z
			 The applicant must reside in a property that the Council considers is within the zone to which the Temporary Residents Permit will apply. 	
			• The applicant must be the owner of the vehicle to which the Temporary Residents Permit will apply or must use it with the permission of the owner on a regular basis during the course of their employment.	
			 The vehicle to which the Temporary Residents Permit will apply must not exceed 5m in length, 3.5 t in weight or seat more than 8 passengers. 	
			 Maximum of 1 Temporary Residents Permit per property, whilst the applicant is obtaining the documents required for a Residents Permit. If the vehicle is not registered or insured in the UK no more than two consecutive Temporary Residents Permits may be issued (i.e. for 6 months maximum). 	
	£6 for booklet of 10 visitors permits	oklet of visitors 1 day	• The applicant must reside in a property specified in the Permit Entitlement Register as being eligible for Visitors Permits.	 Only valid for use by a vis issued.
Visitors Permit			• The applicant must reside in a property that the Council considers is within the zone to which the Visitors Permits will apply.	Only valid for use within 1 issued.
			The maximum number of Visitors Permits per property shall be as specified in the Permit Entitlement Register.	 Only valid when validated Only valid for vehicles not
				Only valid for use in the z
	£30	1 year	The applicant must reside in a property specified in the Permit Entitlement Register as being eligible for Visitors Permits.	 Only valid for use by a vis was issued.
Annual Visitors Permit			 The applicant must reside in a property that the Council considers is within the zone to which the Annual Visitors Permit will apply. 	 Only valid for use within 1 was issued.
			Maximum of 1 Annual Visitors Permit per property.	 Only valid for vehicles not
Business Permit	£115	4 calendar months	 The applicant must regularly carry out business at one or more property specified in the Permit Entitlement Register as being eligible for a Business Permit. 	Only valid for use in the z
	£306	1 year	 The applicant must regularly carry out business at one or more property that the Council considers is within the zone to which the Business Permit will apply. 	
Temporary Business Permit	£14	14 2 weeks	 Maximum of 1 Business Permit per property. The applicant must be temporarily carrying out work to repair, maintain or improve a property which 	- Only wolld for you in the -
			Council considers is within the zone to which the Temporary Business Permit will apply.	Only valid for use in the z
			 The Vehicle to which the Temporary Business Permit will apply must be required to conduct the above work and not solely be to enable convenient travel to or from the premises. 	
Medical Permit	No charge	1 year	The applicant must be a medical professional who provides a service to patients in their homes, e.g. Midwives, Twilight Nurses, Mobile Dentists and Physlotherapists.	Only valid for use when vi at normal place of work, for
Landlord Permit	£50 per zone	- EVERT	 The applicant must be a landlord of one or more properties which are normally rented or leased to a tenant, and the Council considers are within the zone to which the Landlord Permit will apply. 	 Only valid for use in connrental of the property.
				 Only valid for use within 1
				Only valid for vehicles not
		L		 Only valid for use in the z

vehicie	in respect	of which it	was issued.
zone in	respect of	which it w	as issued.

vehicle in respect of which it was issued. zone in respect of which it was issued.

visitor to the property to which the Visitors Permit was

100m of the property to which the Visitors Permit was

ted in accordance with the instructions shown on the permit. not exceeding 5m in length.

zone in respect of which it was issued.

visitor to the property to which the Annual Visitors Permit

100m of the property to which the Annual Visitors Permit

not exceeding 5m in length.

zone in respect of which it was issued.

zone in respect of which it was issued.

visiting patients in their homes, must not be used to park , for example surgery or hospital.

nnection with maintenance or other matters related to the

n 100m of the properties for which the permit was issued. not exceeding 3.5t in weight. e zone in respect of which it was issued.

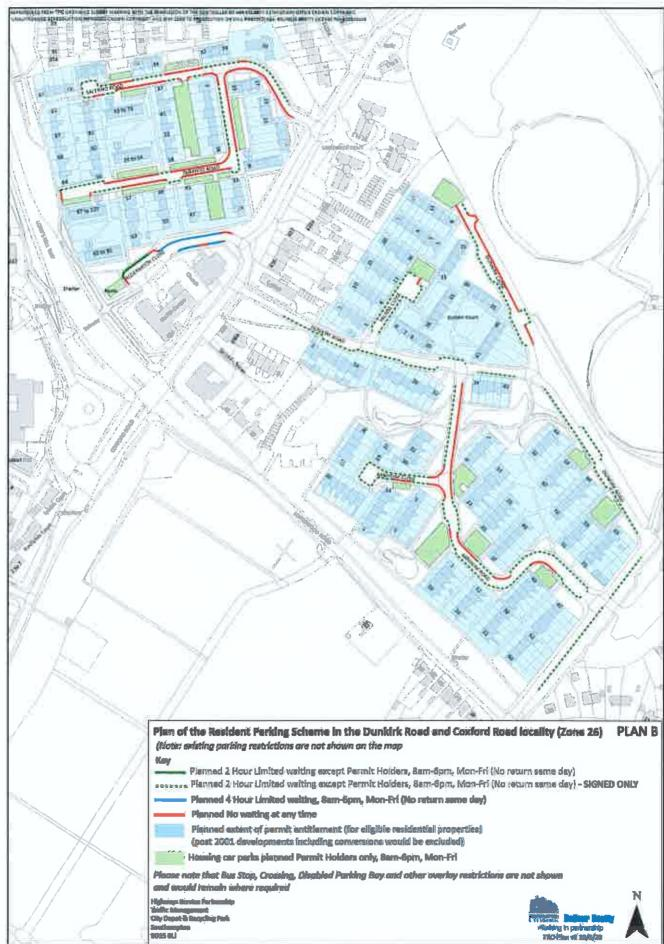
Community Support Permit	No charge	1 year	 The applicant must be a charity (registered with the Charity Commission) or voluntary organisation (registered with the National Council for Voluntary Organisations) which the Council believes makes a positive contribution to the local community. The applicant must operate within the zone to which the Community Support Permit will apply. 	 Only valid for use in connorganisation to which the Only valid for use by an involuntary organisation to
Hollybrook Cemetery Permit	No charge	1 year	• The applicant must be a person or company who regularly undertakes work in connection with the operation or maintenance of Hollybrook Cemetery (including the construction or maintenance of graves and memorials).	Only valid for use in zone

nnection with the activities of the charity or voluntary he permit was issued. In individual authorised to use the permit by the charity or to which the permit was issued.

ne 24

Schedule 4 - Plan of order area





Schedule 5 – Provisions coming into operation from 1st July 2021

