## THE BOROUGH OF EASTLEIGH (NEWTOWN ROAD AREA) (RESIDENTS PARKING PLACES AND PROHIBITION AND RESTRICTION OF WAITING) (DISABLED PERSONS PARKING PLACES) (FIRST ZONE) (CONTROLLED ZONE) (AMENDMENT NO.3) ORDER 2011

The Council of the Borough of Eastleigh (hereinafter referred to as "the Council") pursuant to arrangements made under Section 19 of the Local Government Act 2000 with the Hampshire County Council in exercise of the powers of the said County Council under Sections 1, 2 and 4 of the Road Traffic Regulation Act 1984 ("the Act") and Part IV of Schedule 9 to the Act and of all other enabling powers, and after consultation with the Chief Officer of Police in accordance with Part III of Schedule 9 to the Act hereby makes the following Order:-

### Commencement and Citation

 This Order shall come into operation on 14 March 2011 and may be cited as "The Borough of Eastleigh (Newtown Road Area) (Residents Parking Places and Prohibition and Restriction of Waiting) (Disabled Persons Parking Places) (First Zone) (Controlled Zone) (Amendment No.3) Order 2011"

#### Prohibition and Restriction of Waiting

- In this Order the Principal Order means The Borough of Eastleigh (Newtown Road Area) (Residents Parking Places and Prohibition and Restriction of Waiting) (Disabled Persons Parking Places) (First Zone) (Controlled Zone) Order 2004
- 3. The Principal Order is hereby amended as follows:
  - (a) In the Second Schedule (Areas on Highway Designated as Parking Places with Permits) item number 2 (relating to Archers Road) shall be revoked and replaced with:

2.	Archers Road	West	From the southern boundary wall of No. 49 Archers Road northwards to a point 0.5 metres south of the southern boundary wall of No.59 Archers Road.
2A.	Archers Road	West	From a point 6 metres north of the southern boundary wall of No.59 Archers Road northwards to a point 7.8 metres south of the northern property wall of No. 135 Archers Road.

(b) In the Second Schedule (Areas on Highway Designated as Parking Places with Permits) item number 20 (relating to Mill Street) shall be revoked and replaced with:

- 20. Mill Street North From a point 1 metre west of the western boundary wall of No.25 Mill Street eastwards to a point 1.5 metres east of the western boundary wall of No.18 Mill Street.
  - (c) In the Second Schedule (Areas on Highway Designated as Parking Places with Permits) item number 25 (relating to Newtown Road) shall be revoked and replaced with:
- 25. Newtown Road West From a point 6 metres north of the southern boundary wall of No. 47 Newtown Road northwards to the southern boundary wall of No. 65 Newtown Road.
  - (d) In the Second Schedule (Areas on Highway Designated as Parking Places with Permits) item number 26 (relating to Newtown Road) shall be revoked;
  - (e) In the Second Schedule (Areas on Highway Designated as Parking Places with Permits) item number 29 (relating to Newtown Road) shall be revoked and replaced with:
- 29. Newtown Road East From a point 1 metre north of the southern boundary wall of No. 16 Newtown Road northwards for a distance of 6 metres.
- 29A. Newtown Road East From a point 6.2 metres north of the southern boundary wall of No.22 Newtown Road northwards to a point 6.6 metres south of the northern boundary wall of No.48 Newtown Road.
- 29B. Newtown Road East From the northern boundary wall of No.48 Newtown Road northwards to the northern boundary wall of No.66 Newtown Road.
  - (f) In the Second Schedule (Areas on Highway Designated as Parking Places with Permits) items numbered 38, 38A, 39 and 40 (relating to The Crescent) shall be revoked and replaced with:

38.	The Crescent	Southwest	From the southeastern boundary wall of No.59 the Crescent southeastwards to a point 15 metres northwest of the junction with Yonge Close.
39.	The Crescent	Northeast	From a point 0.5 metres southeast of the eastern boundary wall of No.106 The Crescent southeastwards for a distance of 6 metres.
40.	The Crescent	Northeast	From a point 0.5 metres northwest of the southeastern boundary wall of No.100 The Crescent southeastwards to the southeastern boundary wall of No.88 The Crescent.

- (g) In the Second Schedule (Areas on Highway Designated as Parking Places with Permits) item number 43 (relating to The Crescent) shall be revoked and replaced with:
- 43. The Crescent Southwest From the southeastern boundary wall of No.89 The Crescent southeastwards to the southeastern boundary wall of No.65 The Crescent.
  - (h) In the Sixth Schedule (Areas on the Highway Designated as Disabled Persons Parking Places) after item number 1A (relating to Archers Road) there shall be inserted:

	Archers Road	West	From a point 0.5 metres south of the southern boundary wall of No.59 Archers Road northwards for a distance of 6.6 metres.	Within the bay marked by white lines	Disabled persons vehicles	All Days	All Hours
--	-----------------	------	---	--	---------------------------------	----------	--------------

(i) In the Sixth Schedule (Areas on the Highway Designated as Disabled Persons Parking Places) after item number 2A (relating to Mill Street) there shall be inserted:

2B.	Mill Street	North	From a point 1.5 metres east of the western boundary wall of No.18 Mill Street eastwards for a distance of 6.0 metres	Within the bay marked by white lines	Disabled persons vehicles	All Days	All Hours
			6.0 metres.				

(j) In the Sixth Schedule (Areas on the Highway Designated as Disabled Persons Parking Places) after item number 3 (relating to Newtown Road) there shall be inserted:

3A.	Newtown Road	East	From a point 7 metres north of the southern boundary wall of No.16 Newtown Road northwards for a distance of 6.8 metres.	Within the bay marked by white lines	Disabled persons vehicles	All Days	All Hours
3B.	Newtown Road	East	From the southern boundary wall of No.22 Newtown Road northwards for a distance of 6.2 metres.	Within the bay marked by white lines	Disabled persons vehicles	All Days	All Hours
3C.	Newtown Road	East	From the northern boundary wall of No.48 Newtown Road southwards	Within the bay marked by white lines	Disabled persons vehicles	All Days	All Hours

(k) In the Sixth Schedule (Areas on the Highway Designated as Disabled Persons Parking Places) item number 4 (relating to Newtown Road) shall be revoked and replaced with:

for a distance of 6.6 metres

4.	Newtown Road	West	From the southern boundary wall of No.47 Newtown Road northwards for a distance of 6 metres.	Within the bay marked by white lines	Disabled persons vehicles	All Days	All Hours
----	-----------------	------	--	--	---------------------------------	----------	--------------

 In the Sixth Schedule (Areas on the Highway Designated as Disabled Persons Parking Places) item number 6 (relating to The Crescent) shall be revoked and replaced with:

6.	The Crescent	Northeast	From a point 0.5 metres northwest of the southeastern boundary wall of No.100 The Crescent north- westwards for a distance of 6.8 metres.	Within the bay marked by white lines	Disabled persons vehicles	All Days	All Hours
----	-----------------	-----------	--	--	---------------------------------	----------	--------------

(m) In the Sixth Schedule (Areas on the Highway Designated as Disabled Persons Parking Places) items numbered 6A and 6B (relating to The Crescent) shall be revoked.

)

Dated this day of

2011

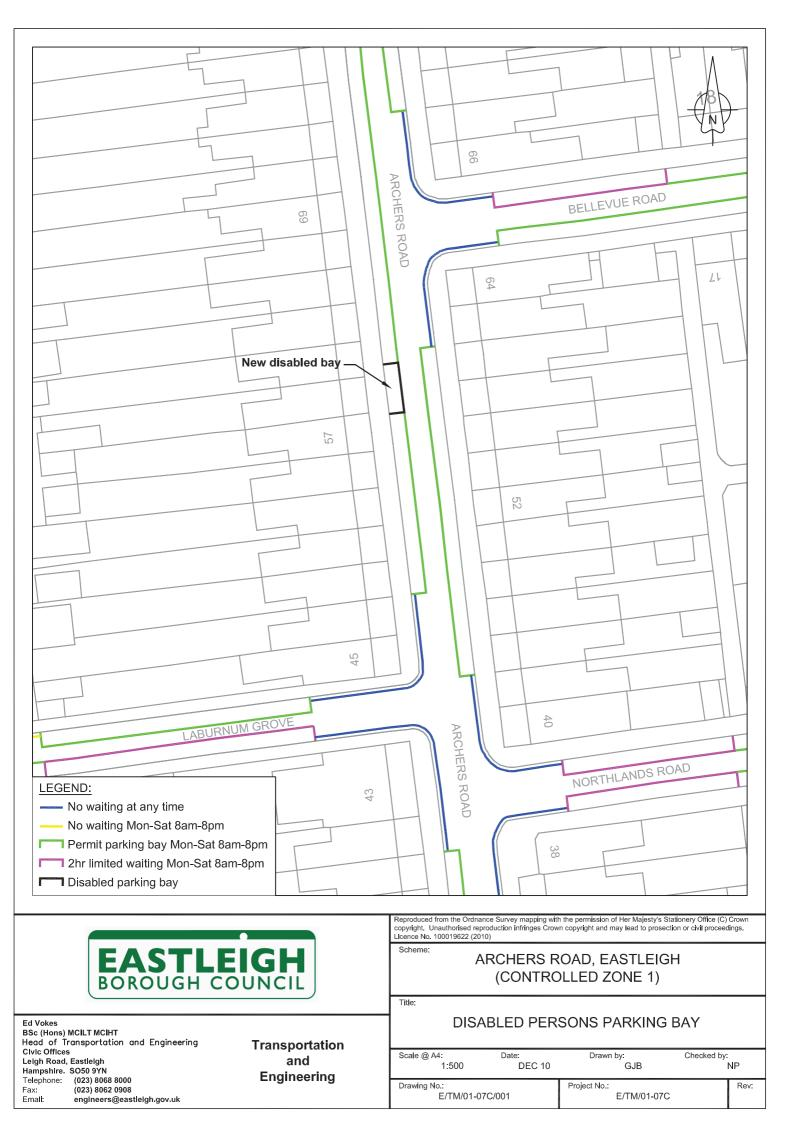
THE COMMON SEAL of EASTLEIGH ) BOROUGH COUNCIL was hereunto ) affixed in the presence of:-

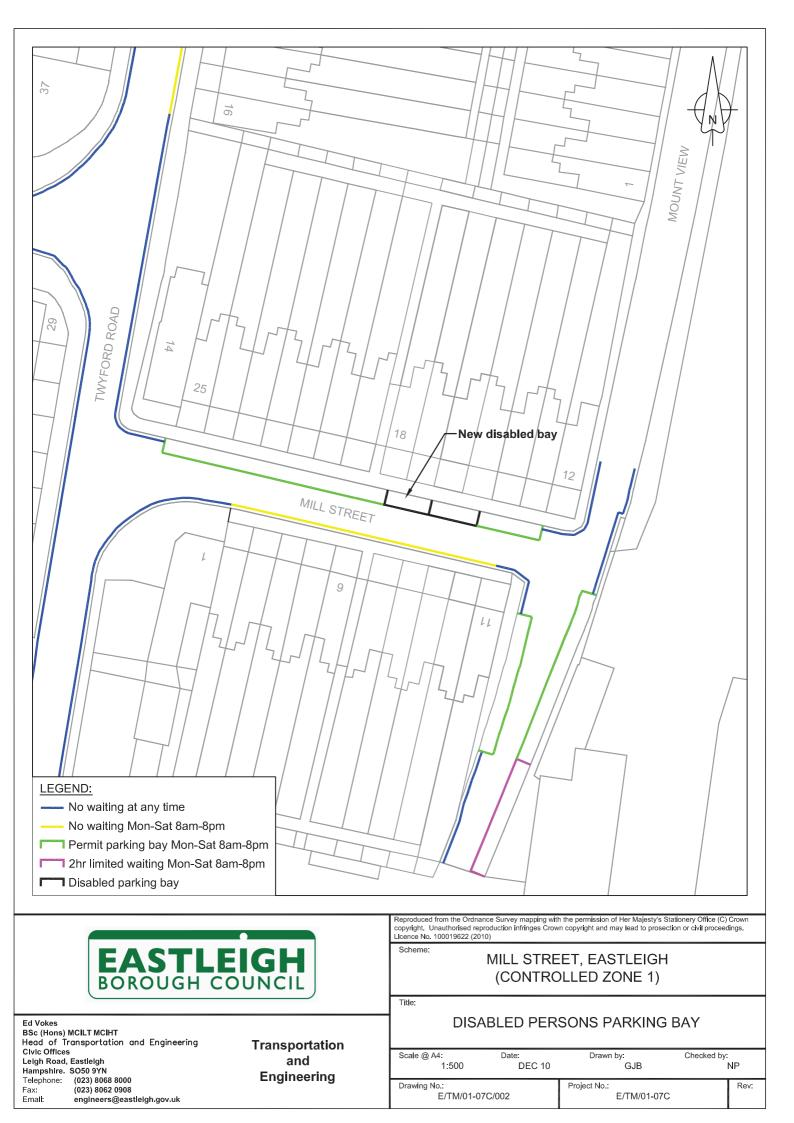
Head of Legal & Democratic Services

# BOROUGH OF EASTLEIGH

THE BOROUGH OF EASTLEIGH (NEWTOWN ROAD AREA) (RESIDENTS PARKING PLACES AND PROHIBITION AND RESTRICTION OF WAITING) (DISABLED PERSONS PARKING PLACES) (FIRST ZONE) (CONTROLLED ZONE) (AMENDMENT NO.3) ORDER 2011

A R Ward Head of Legal & Democratic Services Eastleigh Borough Council Civic Offices Leigh Road Eastleigh Hampshire SO50 9YN U:Legal & Democratic Services\Democratic Services\COMADMINITRAFORDS\DECRIMICONTROLLED ZONES\NEWTOWN ZONE 1\AMENDMENTS\AMENDNO\3 DPPB REVIEW 2010\DPPB REVIEW 2010 21 ORDER.DOC





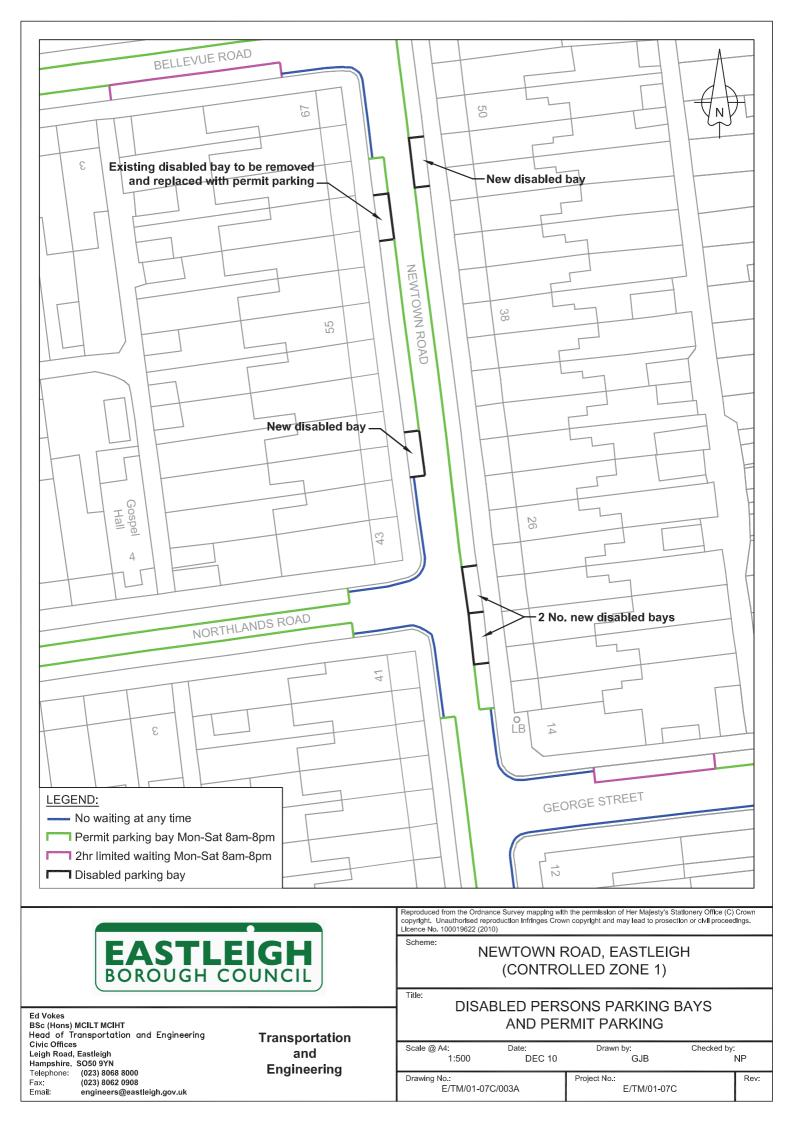


Image: Non-Sat 8am-8pm         Image: Non-Sat 8am-8	El Sub Sta New disabled bay Existing disabled bay and replaced with per 94 88 RESCENT Ing EL 49	rtoberemoved mit/parking 84 84 84 84 84 84 84 84 84 84 84 84 84
	copyright. Unauthorised reproduction infringes Crow	n the permission of Her Majesty's Stationery Office (C) Crown n copyright and may lead to prosection or civil proceedings.
EASTLEIGH BOROUGH COUNCIL	(CONTRC	ENT, EASTLEIGH DLLED ZONE 1)
Ed Vokes BSc (Hons) MCILT MCIHT Head of Transportation and Engineering Civic Offices <b>Transportation</b>	AND PEF	SONS PARKING BAY RMIT PARKING
Leigh Road, Eastleigh and Hampshire. SO50 9YN Engineering Telephone: (023) 8068 8000 Engineering Fax: (023) 8062 0908 Email: engineers@eastleigh.gov.uk	Scale @ A4:         Date:           1:500         DEC 10           Drawing No.:         E/TM/01-07C/004	Drawn by: Checked by: GJB NP Project No.: E/TM/01-07C Rev.



Scheme:

Title:



Reproduced from the Ordnance Survey mapping with the permission of Her Majesty's Stationery Office (C) Crown copyright. Unauthorised reproduction infringes Crown copyright and may lead to prosection or civil proceedings. Licence No. 100019622 (2010)

### THE CRESCENT, EASTLEIGH (CONTROLLED ZONE 1)

### REVOCATION OF DISABLED PERSONS PARKING BAY FOR PERMIT PARKING

Rev:

Ed Vokes BSc (Hons) MCILT MCIHT Head of Transportation and Engineering Clvic Offices Leigh Road, Eastleigh Hampshire. SO50 9YN Telephone: (023) 8068 8000 Fax: (023) 8062 0908 Email: engineers@eastleigh.gov.uk

Transportation and Engineering

 Scale @ A4:
 Date:
 Drawn by:
 Checked by:

 1:500
 DEC 10
 GJB
 NP

 Drawing No.:
 Froject No.:
 E/TM/01-07C/005
 R