THE CORNWALL COUNCIL in exercise of its powers under Sections 1, 32, 35, 45, 46 and 49 of (and Part IV of Schedule 9 to) the Road Traffic Regulation Act 1984 (hereinafter referred to as "the Act of 1984") and of all other enabling powers, and after consultation with the Chief Officer of Police in accordance with Part III of Schedule 9 to the Act of 1984, hereby makes the following Order:-

1. The Order shall come into force on the 8th day of November 2024 and may be cited as "The County of Cornwall (Newquay) (Various Streets) (Restrictions on Waiting) (Amendment) Order 2023".

2. In this Order, except where the context otherwise requires, the following expressions have the meanings hereby respectively assigned to them:

"enactment" means any enactment whether public, general or local, and includes any order, byelaw, rule, regulation, scheme or other instrument having effect by virtue of an enactment;

**"Map Schedules"** means the plans, including their keys, annexed to The County of Cornwall (East Central Cornwall) (On-Street Parking Places and Restrictions on Waiting) (Consolidation) Order 2024; and

"Map Tiles" means the plans, including their keys, contained in the Schedule to this Order.

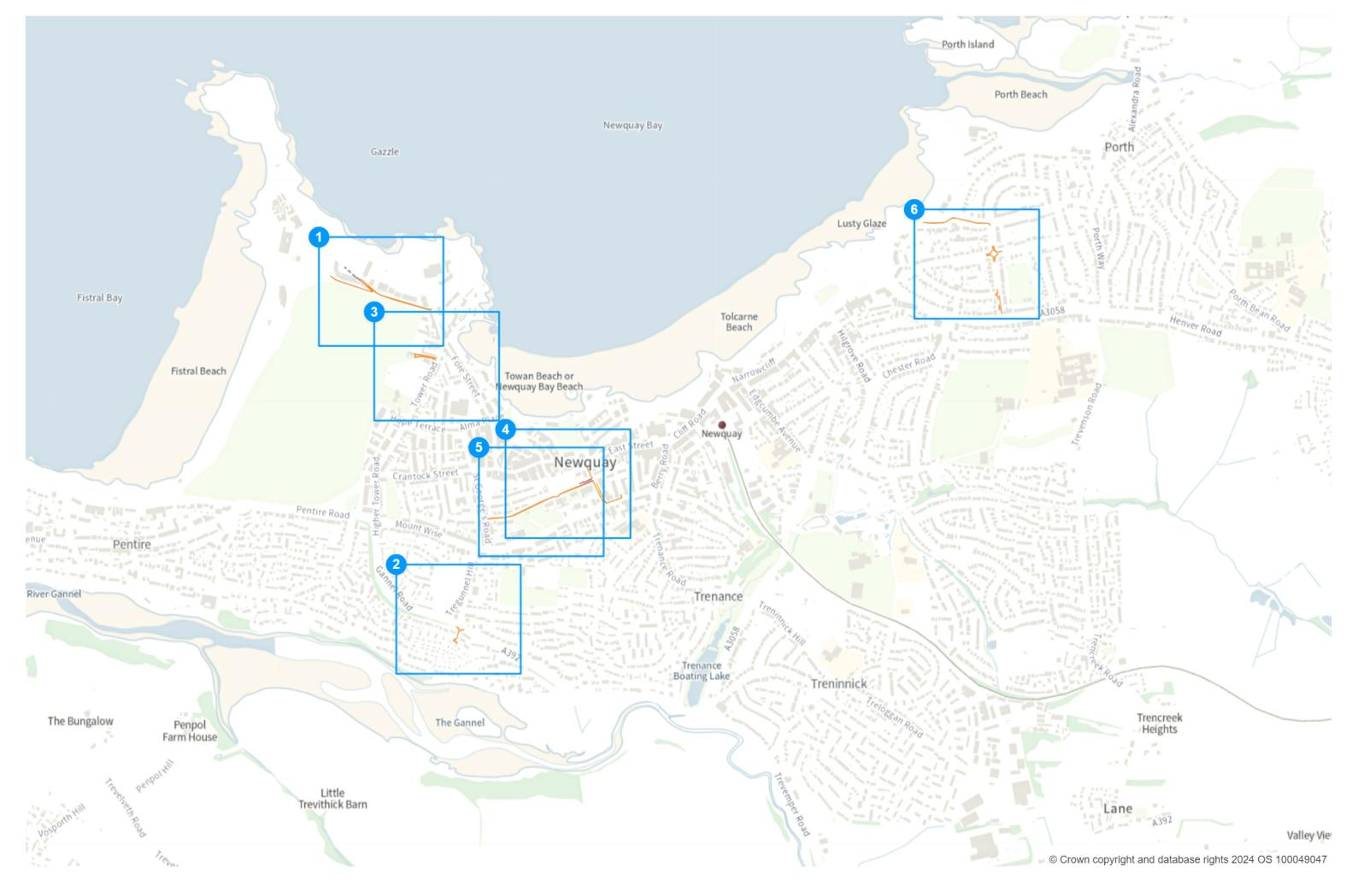
3. Unless expressly stated to the contrary, any reference in this Order to any enactment shall be construed as a reference to that enactment as amended, applied, consolidated or reenacted by, or as having effect by virtue of, any subsequent enactment.

4. Save as provided in Article 5, the Map Schedules are hereby varied by the extents shown on the Map Tiles.

5. Any existing prohibitions, restrictions or designations applying to any lengths of road or sides of any lengths of road prior to this Order coming into force, which are not referenced on the Map Tiles, shall be deemed to be excluded from the aforementioned variation.

Given under the Common Seal of the Cornwall Council this 31st day of October 2024.

SCHEDULE Map Tiles (6 No.)



# **Static Order Guide**

### Map page indicator

Shows current map number against total and indicates if the legend is split over multiple pages eg. 2a, 2b, 2c

### Change type

Indicates whether restrictions have been Added, Modified or Removed

# **Coloured spots**

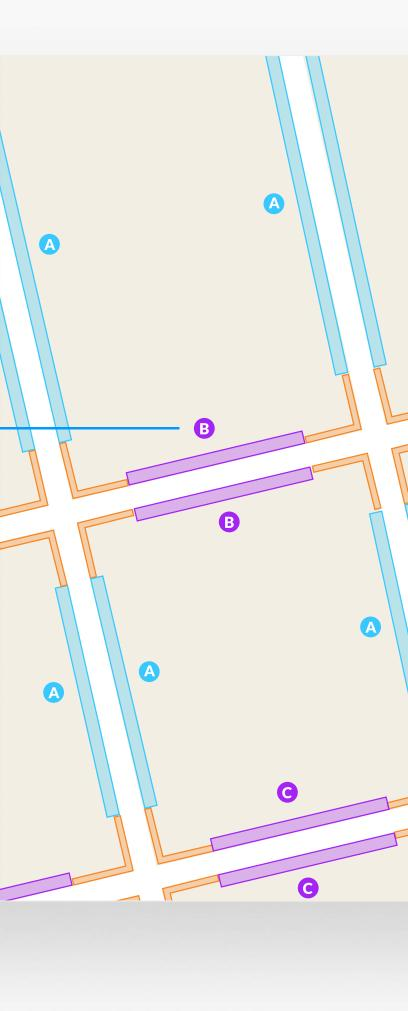
Restrictions with different attributes are marked with a lettered spot

### **Restriction icons**

✤ Min sta	У	<ul> <li>Max stay</li> </ul>	$\Diamond$	No return	()	Tariff hours
▶ Up to	卧	Fuel surcharg	ge	E Event da	ıy (	i) Emissions pricing

# **Restriction durations**

Where no months or days are specified, restrictions apply all year and all week





🕒 Map 1 of 6

MODIFIED

No waiting at any time

A At all times

REMOVED

No waiting at any time

B At all times



NW 180209.154, 62455.574 SE 180637.08, 62049.515

🛕 Scale: 1:1250

© Crown copyright and database rights 2024 Ordnance Survey. You are not permitted to copy, sub-license, distribute or sell any of this data to third parties in any form. Licence number 100049047

20

40

60m

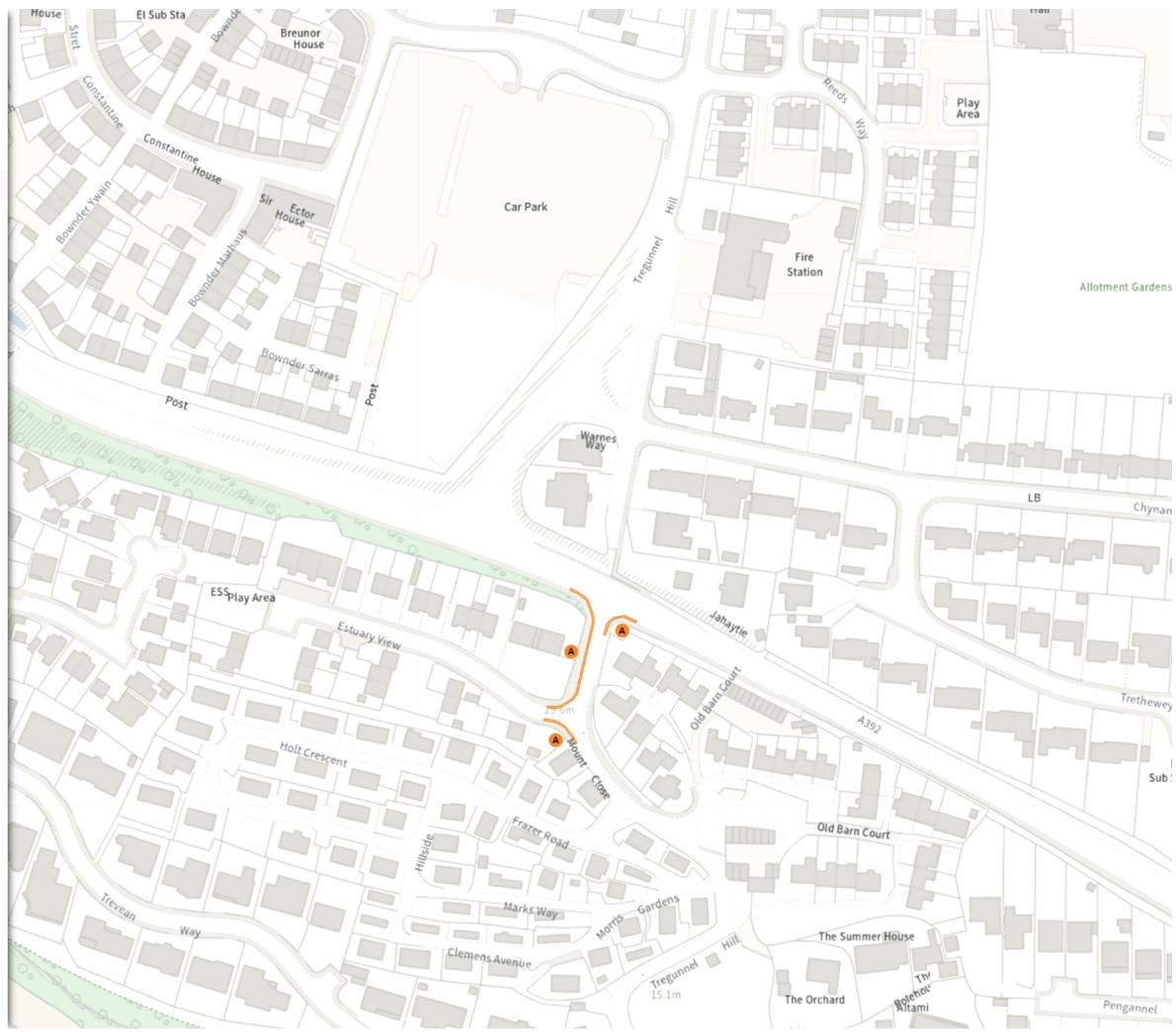


🕒 Map 2 of 6

ADDED

No waiting at any time

At all times



20 40 60m A Scale: 1:1250 0

#### NW 180433.967, 61291.684 SE 180862.009, 60885.563



20

0

NW 180394.416, 62184.464 SE 180822.378, 61778.402 © Crown copyright and database rights 2024 Ordnance Survey.

data to third parties in any form. Licence number 100049047

A Scale: 1:1250

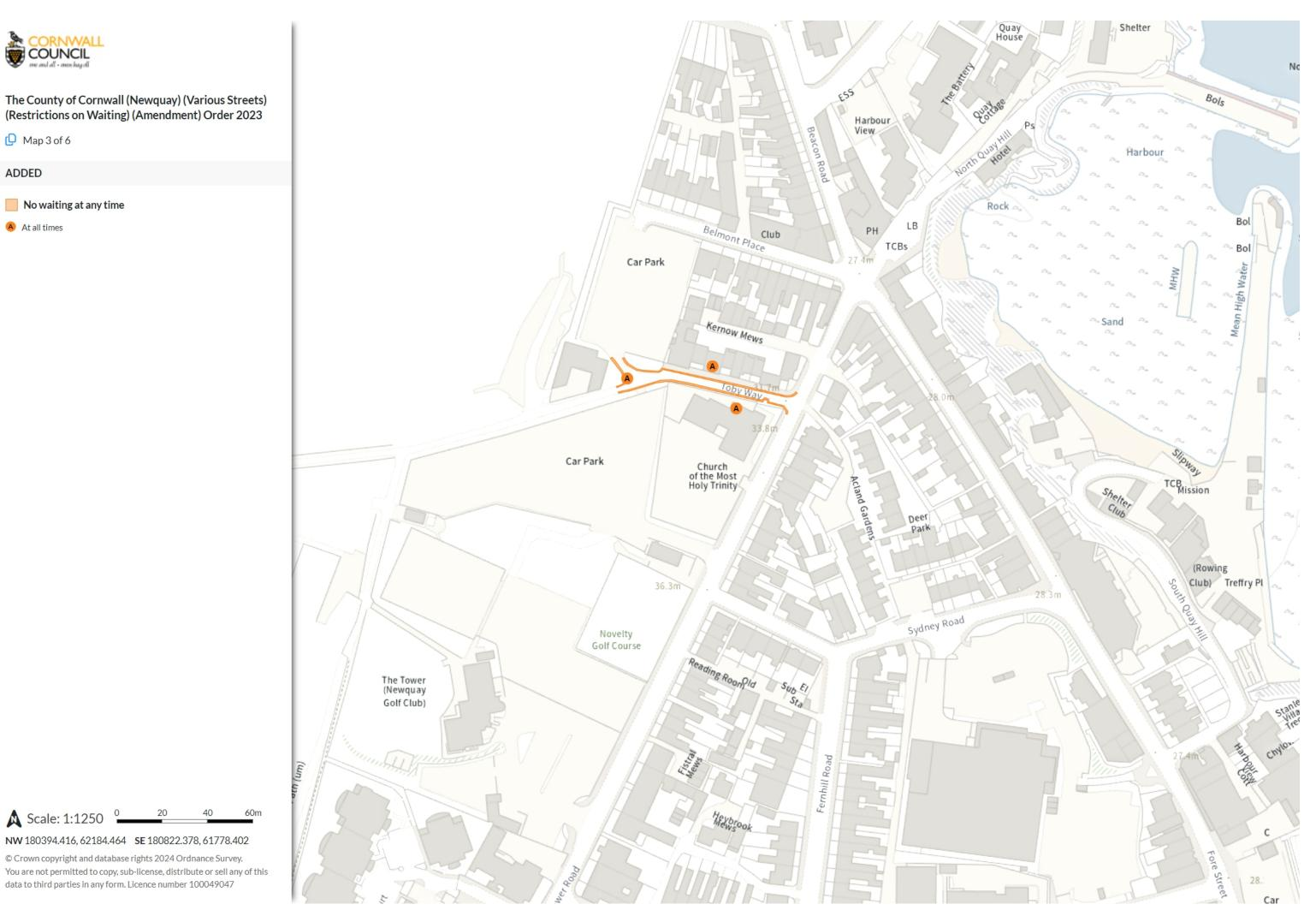
40

60m

🕒 Map 3 of 6

ADDED

- No waiting at any time
- At all times





🕒 Map 4 of 6

ADDED

No waiting at any time

A At all times

Shared

B No waiting at any time

At all times

B No loading at any time

At all times

MODIFIED

#### No waiting

C May-Sep 00:00-00:00

No waiting at any time

At all times

Shared

B No waiting at any time

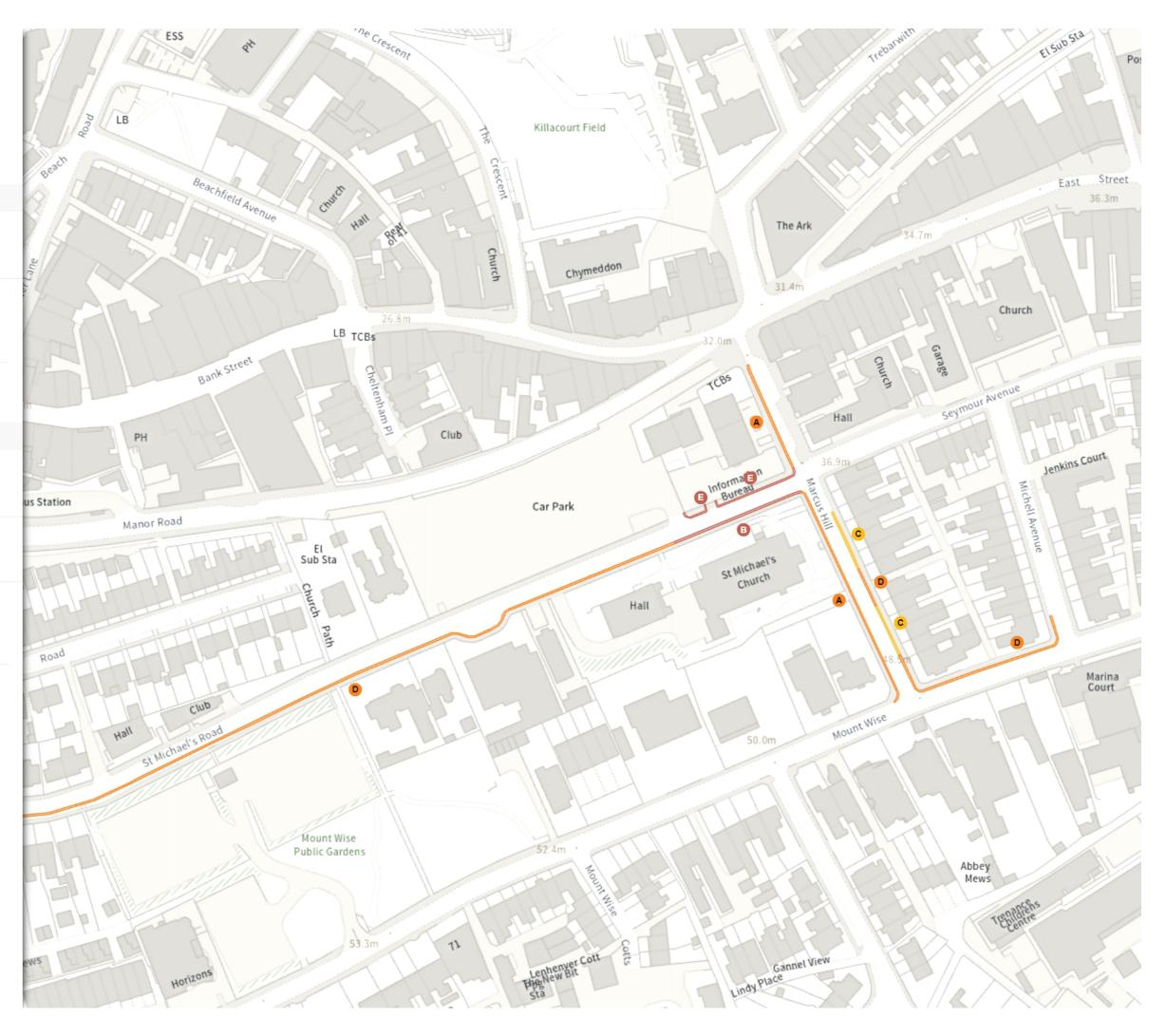
At all times

B No loading at any time

At all times



NW 180840.737, 61751.755 SE 181268.769, 61345.701





🕒 Map 5 of 6

ADDED

No waiting at any time

At all times

Shared

B No waiting at any time

At all times

B No loading at any time

At all times

MODIFIED

No waiting

C May-Sep 00:00-00:00

No waiting at any time

At all times

Shared

In the second second

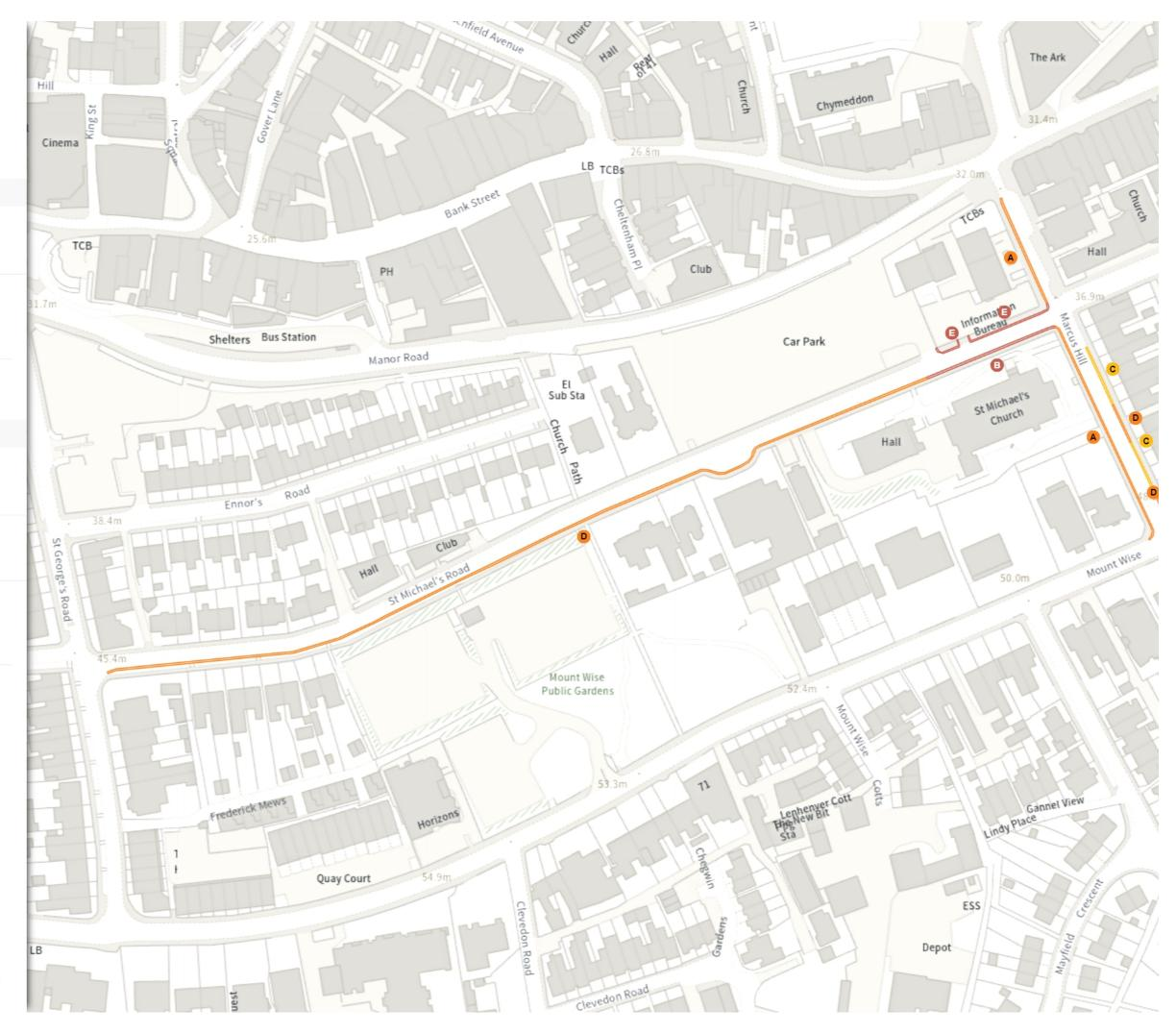
At all times

B No loading at any time

At all times



#### NW 180743.775, 61691.834 SE 181171.805, 61285.767





🕒 Map 6 of 6

ADDED

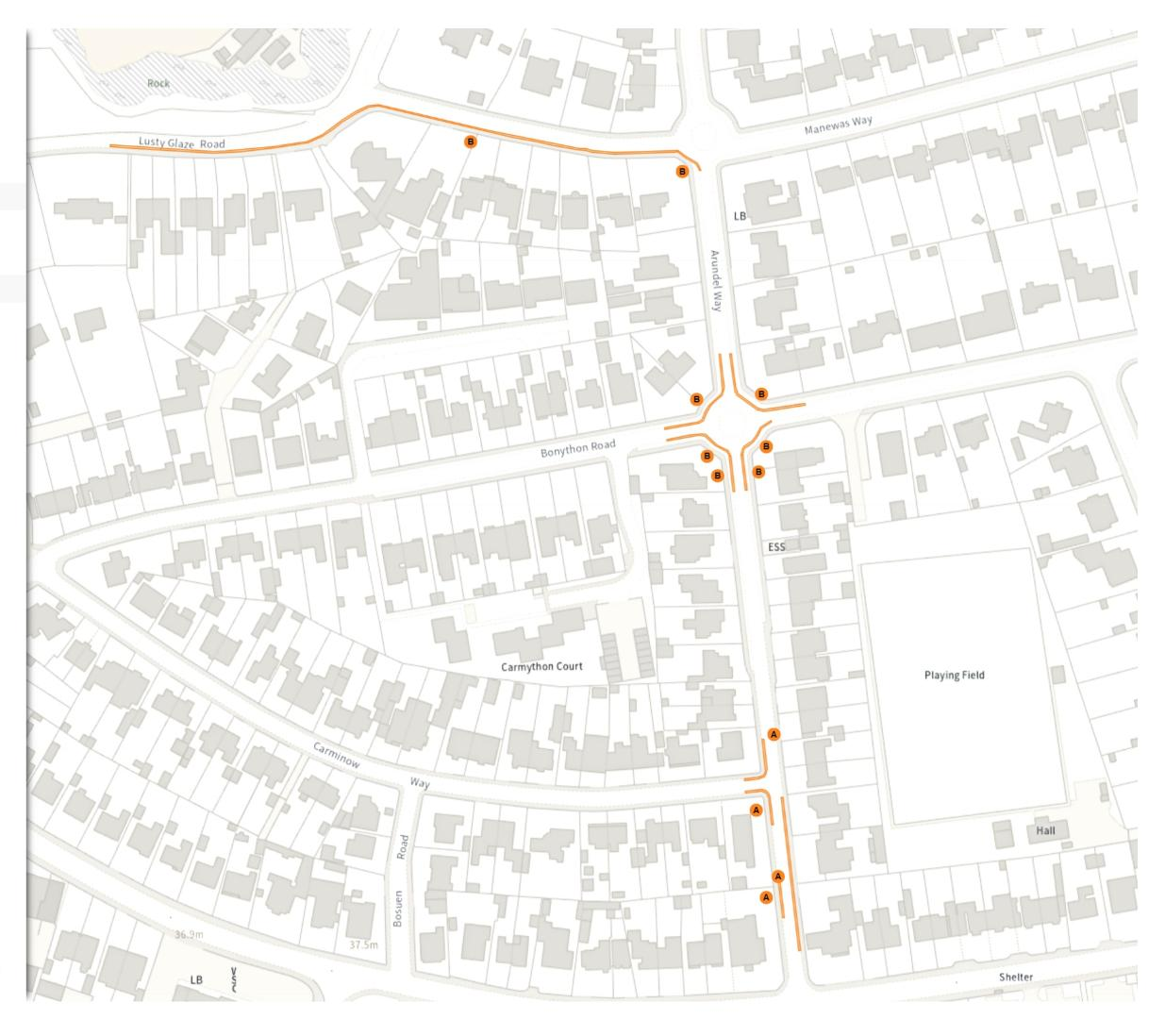
No waiting at any time

🔺 At all times

MODIFIED

No waiting at any time

B At all times





#### NW 182314.314, 62464.725 SE 182742.389, 62058.849

.

The Common Seal of THE CORNWALL COUNCIL was hereunto affixed in the presence of:

Authorised Officer

KAREN TAMBLING



Certified to be a true copy Holley King

#### **ROAD TRAFFIC REGULATION ACT 1984**

### THE COUNTY OF CORNWALL (NEWQUAY) (VARIOUS STREETS) (RESTRICTIONS ON WAITING) (AMENDMENT) ORDER 2023

**INFRA22-184**