THE CORNWALL COUNCIL in exercise of its powers under Sections 1, 32, 35, 45, 46 and 49 of (and Part IV of Schedule 9 to) the Road Traffic Regulation Act 1984 (hereinafter referred to as 'the Act of 1984') and of all other enabling powers, and after consultation with the Chief Officer of Police in accordance with Part III of Schedule 9 to the Act of 1984, hereby makes the following Order:-

1. This Order shall come into force on the 7th day of May 2025 and may be cited as "The County of Cornwall (Infra24-194) (Newquay) (Various Roads) (On-Street Parking Places and Restrictions on Waiting) (Amendment) Order 2024".

2. In this Order, except where the context otherwise requires, the following expressions have the meanings hereby respectively assigned to them:

"enactment" means any enactment whether public, general or local, and includes any order, byelaw, rule, regulation, scheme or other instrument having effect by virtue of an enactment;

"Map Schedules" means the plans, including their keys, annexed to The County of Cornwall (East Central Cornwall) (On-Street Parking Places and Restrictions on Waiting) (Consolidation) Order 2024; and

"Map Tiles" means the plans, including their keys, contained in the Schedule to this Order.

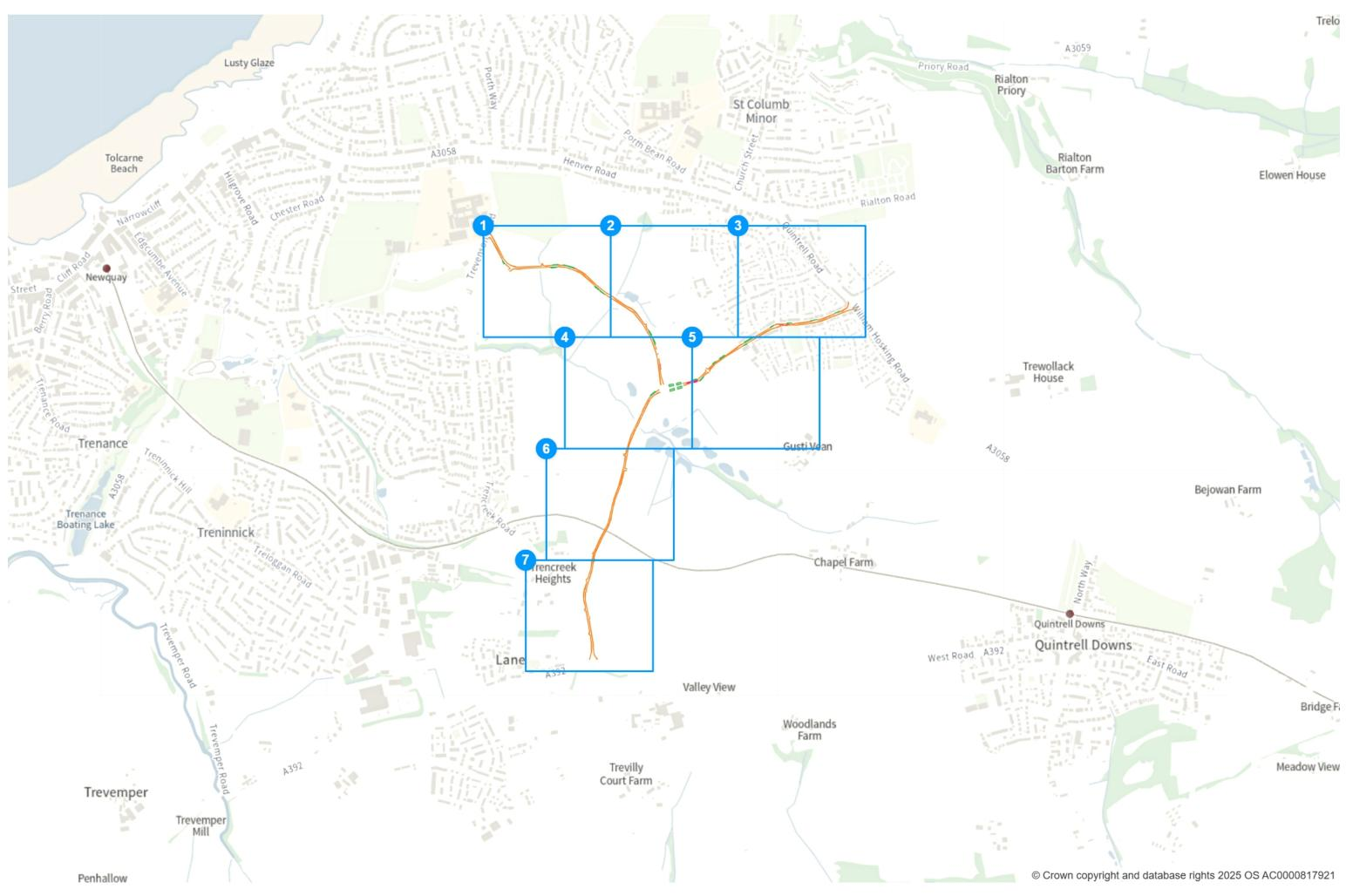
3. Unless expressly stated to the contrary, any reference in this Order to any enactment shall be construed as a reference to that enactment as amended, applied, consolidated or reenacted by, or as having effect by virtue of, any subsequent enactment.

4. Save as provided in Article 5, the Map Schedules are hereby varied to the extent shown on the Map Tiles.

5. Any existing prohibitions, restrictions or designations applying to any lengths of road or sides of any lengths of road prior to this Order coming into force, which are not referenced on the Map Tiles, shall be deemed to be excluded from the aforementioned variation.

Given under the Common Seal of the Cornwall Council this 24th day of May 2025.

SCHEDULE Map Tiles (7 No.)



7 Maps

Static Order Guide

Map page indicator

Shows current map number against total and indicates if the legend is split over multiple pages eg. 2a, 2b, 2c

Change type

Indicates whether restrictions have been Added, Modified or Removed

Coloured spots

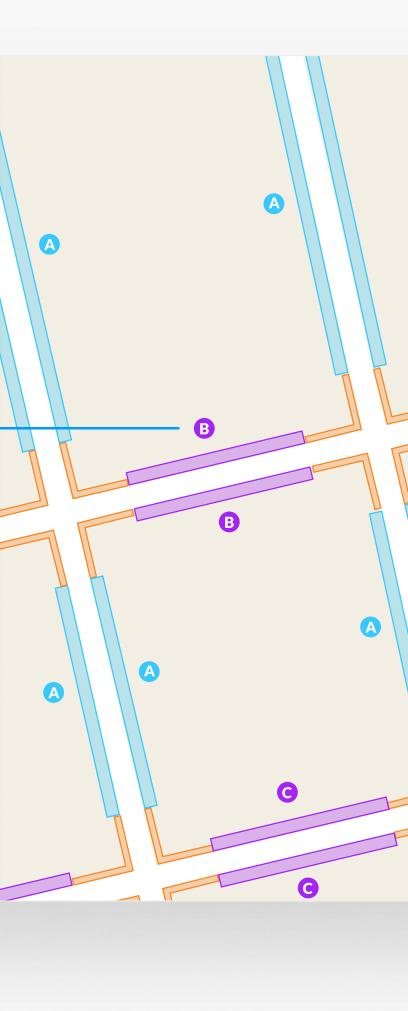
Restrictions with different attributes are marked with a lettered spot

Restriction icons

✤ Min sta	У	 Max stay 	\Diamond	No return	()	Tariff hours
▶ Up to	卧	Fuel surcharg	ge	E Event da	ıy (i) Emissions pricing

Restriction durations

Where no months or days are specified, restrictions apply all year and all week





🕒 Map 1 of 7

 ADDED

 Free parking place

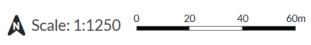
 ▲ 08:00-18:00
 ④ 2h ○ 4h

Loading place

B At all times

No waiting at any time

C At all times



NW 182913.603, 61827.988 SE 183341.775, 61422.118





🜔 Map 2 of 7

ADDED

Free parking place

A 08:00-18:00

No waiting at any time

🛕 Scale: 1:1250

20

NW 183354.078, 61809.875 SE 183782.283, 61404.042 © Crown copyright and database rights 2025 Ordnance Survey.

data to third parties in any form. Licence number AC0000817921

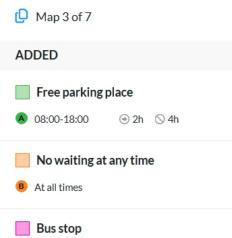
40

60m

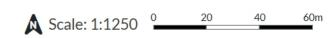
B At all times



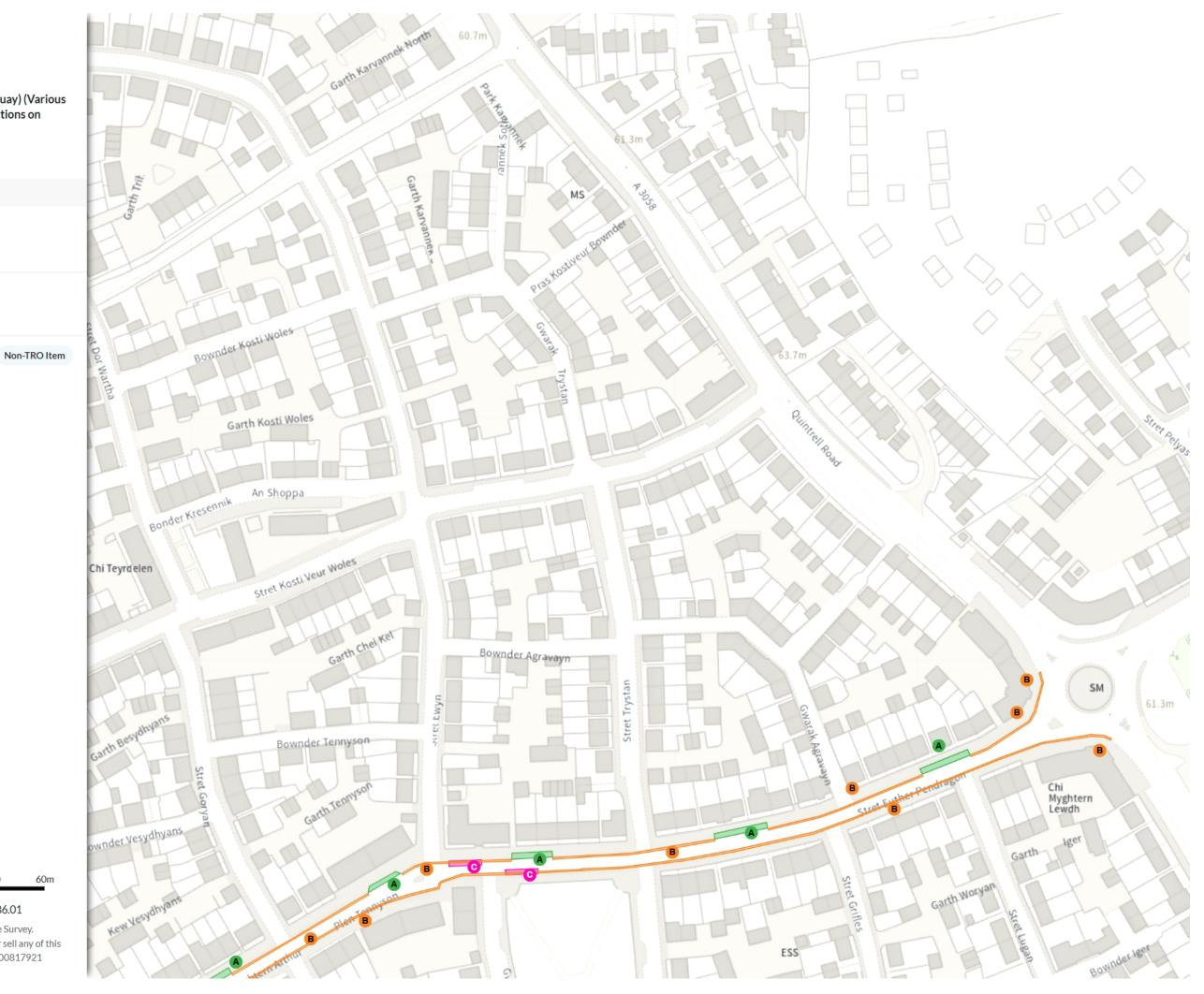




C At all times



NW 183794.362, 61791.806 SE 184222.6, 61386.01





🕒 Map 4 of 7

ADDED

Free parking place		Free parking place
--------------------	--	--------------------

- ▲ 08:00-18:00 ④ 1h 4h
- 08:00-18:00 ④ 2h 🛇 4h

Loading place

- C At all times
- No waiting at any time
- At all times

Bus stop

Non-TRO Item

6 At all times

Scale: 1:1250 0 20 40 60m











🕒 Map 7 of 7

ADDED

No waiting at any time

At all times





NW 183013.271, 60669.29 SE 183441.55, 60263.347

The Common Seal of THE CORNWALL COUNCIL was hereunto affixed in the presence of:

KINGSLEY KEAT



Authorised Officer

Certified to be a true copy

Ed Maguire

ROAD TRAFFIC REGULATION ACT 1984

<u>THE COUNTY OF CORNWALL</u> (INFRA24-194) (NEWQUAY) (VARIOUS ROADS) (ON-STREET PARKING PLACES AND RESTRICTIONS ON WAITING) (AMENDMENT) ORDER 2024