THE BOROUGH OF BROXBOURNE (CONTROL OF PARKING) (CONSOLIDATION) ORDER 2005

The Council of the Borough of Broxbourne (hereinafter referred to as "the Council") in accordance with Regulation 21 of the Local Authorities' Traffic Orders (Procedure) (England and Wales) Regulations 1996 and pursuant to arrangements made under Section 19 of the Local Government Act 2000 and the Local Government (Arrangements for Discharge of Functions) (England) Regulations 2000 with Hertfordshire County Council and in exercise of the powers conferred by Sections 1(1) 2(1) – (3), 3, 4, 32, 35, 45, 46, 47, 49,and 53 and Part IV of Schedule 9 of the Road Traffic Regulation Act 1984 ("the 1984 Act") (as amended by the Road Traffic Regulation (Parking) Act 1986) and section 43 and Schedule 3 of the Road Traffic Act 1991 ("the 1991 Act") and of all other enabling powers and after consultation with the Chief Officer of Police in accordance with Part III of Schedule 9 to the 1984 Act hereby makes the following Order, the purpose of which is to incorporate all of the on-street parking place and prohibition and restriction of waiting Orders referred to in Schedule 1 hereto into one Order.

PARTI

GENERAL

Commencement Citation and Revocations

- 1. (1) This Order shall come into operation on 9 May 2005 and may be cited as the "Borough of Broxbourne (Control of Parking) (Consolidation) Order 2005" (hereinafter referred to as "this Order").
 - (2) The Borough of Broxbourne Control of Parking Consolidation Order Plans ("the On-Street Plans") and the Schedules to this Order are incorporated into this Order.
- 2. This Order revokes the Orders or parts of Orders as listed in Schedule 1 to this Order insofar as they relate to on-street parking places and prohibition and restriction of waiting within the Borough of Broxbourne.

Interpretation

- 3. (1) Save as otherwise defined within this Order, each and every expression shall have the meaning assigned to it by the Traffic Signs Regulations and General Directions 2002 SI 3113.
 - "Disabled Persons Badge" and "Parking Disc" have the same meaning as in the Local Authorities Traffic Orders (Exemption for Disabled Persons) (England) Regulations 2000;
 - "Driver" means the person driving or having control or charge of the Vehicle at any given time and in particular in relation to a Vehicle waiting in a Parking Place the person driving at the time it was left in that Parking Place;

"General Prohibition" means the prohibition as set out in Article 4 of this Order;

"Goods Vehicle" means a Vehicle which is constructed or adapted for use for the carriage of goods or burden of any description, or a trailer so constructed or adapted;

"Heavy Commercial Vehicle" means any Goods Vehicle the gross laden weight of which exceeds 5 tonnes:

"Key" means the Key attached to the On-Street Plans to be read in conjunction with the On-Street Plans;

"Local Service" has the meaning assigned to it by s.2 of the Transport Act 1985:

"Motor Car" has the same meaning as in Section 136 (2) of the Road Traffic Regulation Act 1984;

"No Return" means no return to a Parking Place within the same named Road within a specified period;

"On-Street Plans" means the Borough of Broxbourne Control of Parking Consolidation Order Plans including the Key which are incorporated in to this Order pursuant to Article 1(2) hereof;

"Owner" has the meaning assigned to it by s.82 (2) and (3) of the Road Traffic Act 1991;

"Parking Attendant" has same meaning as in s.63A of the 1984 Act;

"Parking Bay" means an area contained within a Parking Place delineated by white markings to indicate the position in which a Vehicle may be parked;

"Parking Place" means any place where Vehicles, or Vehicles of any class, may wait as set out in s.32(4)(b) of the 1984 Act and as shown in the Key and On-Street Plans:

"Passenger Vehicle" means a motor vehicle constructed solely for the carriage of passengers and their effects and adapted to carry not more than sixteen passengers exclusive of the Driver, and not drawing a trailer;

"Public Service Vehicle" has the same meaning as assigned to it by s.1 of the Public Passenger Vehicles Act 1981;

"Relevant Position" has the same meaning as in Regulation 4 of The Local Authorities Traffic Orders (Exemption for Disabled Persons) (England) Regulations 2000;

"Road" means any length of highway or of any other road to which the public has access, and includes bridges over which a road passes as set out in

s.142(1) of the 1984 Act;

"Traffic Sign" means a device or object as prescribed or authorised under, or having effect as though prescribed or authorised under section 64 of the 1984 Act;

"Universal Service Provider" and "Universal Postal Service" have the same meanings as that assigned to them in Section 4(3) of the Postal Services Act 2000;

"Vehicle" has the same meaning as that assigned to "motor vehicle" in s.136(1)] of the 1984 Act;

(2) Any reference in this Order to any enactment shall be construed as a reference to that enactment as amended by any subsequent enactment.

PART II

PROVISIONS APPLYING BOTH TO PARKING PLACES AND TO PROHIBITIONS AND RESTRICTIONS ON WAITING

General Prohibition on Stopping or Waiting of Vehicles

4. Save as provided in Article 6 of this Order no person shall cause or permit any Vehicle to stop or wait on areas of Road or sides of the Road as shown on the On-Street Plans where stopping or waiting is not allowed as identified and defined in the Key to the On-Street Plans.

Contravention of the General Prohibition

5. Where a person contravenes the General Prohibition set out in Article 4 of this Order, and does not fall into any one of the exemptions contained within Article 6 of this Order, the Owner of the Vehicle in question shall incur a penalty charge as stipulated in Schedule 2 to this Order but only if the contravention falls into one of the categories contained within the Contravention Codes as set out in Schedule 3 to this Order.

Exemptions to the General Prohibition

- 6.(1) The following Vehicles are exempt from the General Prohibition as set out in Article 4:-
 - (a) a Vehicle waiting for no longer than may be necessary and which is required for use in connection with any of the following namely:-
 - (i) the removal of any obstruction to traffic,
 - the laying, erection, alteration or repair in or near the Road, the side or length of the Road, of any sewer, main, pipe or apparatus for the supply of gas, water or electricity or of any telecommunications apparatus as defined in paragraph 1(1) of the Telecommunications Code contained in Schedule 2 to the Telecommunications Act 1984

- (iii) any building operation or demolition work provided that the Vehicle cannot conveniently be used in any other Road;
- (b) to enable a Vehicle (which for the purposes of this sub-clause shall be deemed not to include a Motor Car) in the service of the Council or any other local authority if it cannot conveniently be used for such purpose in any other Road, which is necessarily required for use in connection with:-
 - (i) highway works, highways and parking enforcement, waste collection or street cleansing activities;
 - (ii) the maintenance, improvement or reconstruction on the areas of Road or sides of Road;
- (c) a Vehicle which is:
 - (i) required by law to stop; or
 - (ii) obliged to stop so as to prevent an accident; or
 - (iii) prevented from proceeding by circumstances outside his control; or
 - (iv) caused or permitted to stop or wait upon the direction or with the permission of a police constable in uniform;
- (d) a Public Service Vehicle whilst waiting at an authorised stopping place;
- (e) a marked vehicle whilst being used by a Universal Service Provider in the course of the provision of a Universal Postal Service which is stationary only for so long as may be reasonably necessary for the delivery/collection of postal packets;
- (e) a Vehicle being used for fire brigade, ambulance or police purposes;
- (f) a Vehicle on which is displayed in the Relevant Position a valid Disabled Persons Badge in the circumstances prescribed in regulations 7, 8 or 9 of the Local Authorities' Traffic Orders (Exemptions for Disabled Persons) (England) Regulations 2000 SI 683 but subject to the limitations set out in Regulation 6(3) of those Regulations;
- (g) a Vehicle that is waiting only for so long as to enable goods to be loaded on or unloaded from the Vehicle save on the areas of Road or sides of the Road where loading or unloading are specifically regulated as identified and defined and for the periods stipulated in the Key to the On-Street Plans;
- (h) a Vehicle that is waiting only for so long as is necessary to enable a person to board or alight from that Vehicle save for the areas of Road and sides of the Road as identified and defined as no stopping, waiting, loading or unloading in the Key to the On-Street Plans;
- (i) to enable the Vehicle to be used in connection with a valid street trading consent issued by the Council pursuant to Schedule 4 Local Government (Miscellaneous Provisions) Act 1982.

- 6. (2) If and insofar as a Vehicle described in Articles 6(1)(f) (g) and (h) is parked in a Parking Bay, that Vehicle must be wholly parked within that Parking Bay.
- If and insofar as a Vehicle referred to in Article 6(f) above is parked in the circumstances described in Regulation 8(4) of the Local Authorities' Traffic Orders (Exemptions for Disabled Persons) (England) Regulations 2000 there is also displayed on the Vehicle in the Relevant Position a Parking Disc in accordance with the said Regulation 8(4).

IN WITNESS whereof the Common Seal of the Council of the Borough of Broxbourne was hereunto affixed this 19th day of April 2005

The Common Seal of **THE COUNCIL OF THE BOROUGH OF BROXBOURNE**Was hereunto affixed in the presence of:

Chief Executive Officer

SCHEDULE 1

The Hertfordshire (Brocket Road, Hoddesdon) (Loading Bay) Order 2004.

The Hertfordshire (Brocket Road, High Street, Lord Street and Taverner's Way, Hoddesdon) (Prohibition of Waiting and Loading) Order 2004.

The Borough of Broxbourne (Various Roads, Hoddesdon, Wormley, Cheshunt, Goffs Oak and Waltham Cross) (Prohibition and Restriction of Waiting) Order 2004

The Borough of Broxbourne (Various Roads) (Disabled Persons Parking Places) Order 2004

The Borough of Broxbourne (Various Roads) (Disabled persons Parking Places) Order 2004/2

The Hertfordshire (Downfield Road, Cheshunt) (Prohibition of Waiting and Stopping) Order 2003.

The Borough of Broxbourne (Various Roads) (Disabled Persons Parking Places) Order No 2 2003

The Borough of Broxbourne (Various Roads) (Disabled Persons Parking Places) Order 2003

The Hertfordshire (Various Roads, Cheshunt) (Prohibition and Restriction of Waiting) Order 2003.

The Borough of Broxbourne (Various Roads, Hoddesdon, Broxbourne and Cheshunt) (Prohibition and Restriction of Waiting) Order 2002.

The Borough of Broxbourne (Various Roads, Cheshunt and Waltham Cross) (Prohibition and Restriction of Waiting) Order 2002.

The Borough of Broxbourne (Various Roads) (Disabled Persons Parking Places) Order No 2 2002.

The Borough of Broxbourne (Various Roads) (Disabled Persons Parking Places) Order 2002

The Hertfordshire (Longlands Close Montayne Road and Theobald's Lane Waltham Cross)(Prohibition of Waiting and Stopping) Order 2001.

The Borough of Broxbourne (Various Roads) (Disabled Persons Parking Places) Order No 2 2001.

The Borough of Broxbourne (Various Roads) (Disabled Persons Parking Places) Order 2001.

The Hertfordshire (Benford Road, Hoddesdon) (Prohibition of Stopping) Order 2000.

The Borough of Broxbourne (Montayne Road and Theobald's Lane Cheshunt) (Prohibition of Heavy Commercial Vehicles) Order 2000.

The Borough of Broxbourne (Various Roads) (Disabled Persons Parking Places) Order 2000.

The Borough of Broxbourne (Various Roads) (Disabled Persons Parking Places) Order No 2 2000

The Borough of Broxbourne (Various Roads) (Disabled Persons Parking Places) Order 1999.

The Borough of Broxbourne (Various Roads) (Disabled Persons Parking Places) Order No.2 1999.

The Borough of Broxbourne (Various Roads) (Disabled Persons Parking Places) Order No.3 1999.

The Borough of Broxbourne (Various Roads, Hoddesdon Broxbourne and Wormley) (Prohibition and Restriction of Waiting) Order 1999.

The Borough of Broxbourne (Various Roads, Cheshunt and Waltham Cross) (Prohibition and Restriction of Waiting) Order 1999.

The Borough of Broxbourne (Eleanor Cross Road, Waltham Cross) (Prohibition of Waiting) Order 1999.

The Borough of Broxbourne (Various Roads) (Disabled Persons Parking Places) Order 1998.

The Borough of Broxbourne (Various Roads) (Disabled Persons Parking Places) No.2 Order 1998.

The Borough of Broxbourne (Various Roads, Broxbourne) (Prohibition and Restriction of Waiting) Order 1998.

The Borough of Broxbourne (Various Roads) (Disabled Persons Parking Places) Order 1997.

The Borough of Broxbourne (Various Roads) (Disabled Persons Parking Places) No.2 Order 1997.

The Borough of Broxbourne (Various Roads, Hoddesdon and Broxbourne) (Prohibition and Restriction of Waiting) Order 1997.

The Borough of Broxbourne (B1197 Hertford Road, Westfield Road and Norris Lane, Hoddesdon) (Prohibition of Waiting) Order 1997.

The Hertfordshire (Crossbrook Street, Cheshunt) (Waiting Restrictions) Order 1997.

The Borough of Broxbourne (Various Roads, Cheshunt and Waltham Cross) (Prohibition and Restriction of Waiting) Order 1997.

The Hertfordshire (Crossbrook Street, Cheshunt) (Prohibition of Waiting, Loading and Unloading Restrictions) Order 1997.

The Hertfordshire (Turners Hill, Cheshunt) (Prohibition of Waiting, Loading and Unloading Restrictions) Order 1997.

The Hertfordshire (Turners Hill, Cheshunt) (Parking Places) Order 1997.

The Borough of Broxbourne (Various Roads, Goffs Oak) (Prohibition and Restriction of Waiting) Order 1997.

The Borough of Broxbourne (Hoddesdon Town Centre) (Traffic Regulation) Order 1997 Articles 4 and 5 only.

The Borough of Broxbourne (Various Roads) (Disabled Persons Parking Places) Order 1996.

The Borough of Broxbourne (Various Roads) (Disabled Persons Parking Places) No.2 Order 1996.

The Borough of Broxbourne (High Street, Brewery Road and Conduit Lane, Hoddesdon) (Prohibition and Restriction of Waiting) Order 1996.

The Borough of Broxbourne (Various Roads, Hoddesdon and Broxbourne) (Prohibition and Restriction of Waiting) Order 1996.

The Borough of Broxbourne (Various Roads, Cheshunt and Waltham Cross) (Prohibition and Restriction of Waiting) Order 1996.

Borough of Broxbourne (Waltham Cross West Neighbourhood Areas) Traffic Regulation Order 1996 Articles 3 and 4 only

The Borough of Broxbourne (Various Roads) (Disabled Persons Parking Places) Order 1995.

The Borough of Broxbourne (Various Roads) (Disabled Persons Parking Places) Order No 2 1995.

The Hertfordshire (St. Margarets Road, Hoddesdon) (Goods Vehicles in excess of 5 tonnes gross weight) (Prohibition of Waiting) Order 1995

The Borough of Broxbourne (Various Roads) (Disabled Persons Parking Places) Order 1994.

The Borough of Broxbourne (Various Roads) (Disabled Persons Parking Places) Order No.2 1994.

The Borough of Broxbourne (Various Roads, Hoddesdon) (Prohibition and Restriction of Waiting) Order 1994.

The Borough of Broxbourne (Various Roads) (Prohibition and Restriction of Waiting) Order 1994.

The Borough of Broxbourne (Various Roads, Laybys and Parking Places, Cheshunt) (Restriction of Waiting) Order 1993.

The Borough of Broxbourne (Various Roads) (Disabled Persons Parking Places) Order 1993.

The Borough of Broxbourne (Various Roads, Cheshunt) (Prohibition of Waiting) Order 1993.

The Borough of Broxbourne (Hoddesdon Town Centre) (Traffic Regulation) Order 1993.

The Hertfordshire (Borough of Broxbourne) (Prohibition of Waiting, Loading and Unloading at Marked Bus Stops) Order 1992.

Hertfordshire (Borough of Broxbourne) (Bus Stop Clearway) Order 1992.

The Borough of Broxbourne (Pindar Road and Section 1 of the North East Hoddesdon Industrial Road Hoddesdon) (Prohibition and Restriction of Waiting) Order 1992.

The Borough of Broxbourne (Cock Lane, Hoddesdon) (Prohibition of Waiting) Order 1992.

The Borough of Broxbourne (Amwell Street, Hoddesdon) (Restriction of Waiting) Order 1992.

The Borough of Broxbourne (Goffs Lane and Dark Lane, Cheshunt) (Restriction of Waiting) Order 1992.

The Borough of Broxbourne (Various Roads) (Disabled Persons Parking Places) Order 1992.

The Borough of Broxbourne (Various Roads) (Disabled Persons Parking Places) Order No 2 1992.

The Borough of Broxbourne (Various Roads) (Disabled Persons Parking Places) Order 1991.

The Borough of Broxbourne (Taverner's Way, Hoddesdon) (Restriction of Waiting) Order 1991.

The Borough of Broxbourne (Cadmore Lane, Delamare Road and Side Roads, Cheshunt) (Restriction of Waiting) Order 1991.

The Borough of Broxbourne (Windmill Lane, Cheshunt) (Restriction of Waiting) Order 1991.

The Borough of Broxbourne (Britannia Road, Waltham Cross) (Restriction of Waiting) Order 1991.

Borough of Broxbourne (Rushleigh Avenue, Cheshunt) Prohibition of Through Traffic and Restriction of Waiting) Order 1991 Articles 3 and 4 only

The Borough of Broxbourne (Parking of Goods and Commercial Vehicles) Order 1990.

The Borough of Broxbourne (Taverner's Way Hoddesdon) (Restriction of Waiting) Order 1990.

The Borough of Broxbourne (Windmill Lane and Percival Court Cheshunt) (Restriction of Waiting) Order 1990.

The Borough of Broxbourne (Various Roads Cheshunt) (Restriction of Waiting) Order 1990.

The Borough of Broxbourne (Park Lane Waltham Cross) (Restriction of Waiting) Order 1990.

The Borough of Broxbourne (Girton Court, Russells Ride and Steward Close, Cheshunt) (Restriction of Waiting) Order 1989.

The Hertfordshire (Restriction and Prohibition of Waiting) (Exemptions for Local Public Service Vehicles) (Consolidation Variation) Order 1989

The Borough of Broxbourne (Various Roads) (Disabled Persons Parking Places) Order 1989.

The Hertfordshire (Restriction and Prohibition of Waiting) (Pelican Crossings) (Consolidation Variation) Order 1988.

The Borough of Broxbourne (Bourne Close, Broxbourne) (Restriction of Waiting) Order 1988.

The Borough of Broxbourne (Various Roads Cheshunt) (Restriction of Waiting) Order 1988.

The Borough of Broxbourne (Windmill Lane Cheshunt) (Restriction of Waiting) Order 1988.

The Borough of Broxbourne (Albury Ride, Cheshunt) (Restriction of Waiting) Order 1988

The Hertfordshire (A1170 High Road, Broxbourne) (Variation of Waiting Restrictions) Order 1987.

The Hertfordshire (A1170 High Road, Broxbourne) (Prohibition of Waiting) (Amendment) Order 1987.

The Borough of Broxbourne (Longcroft Drive and Queens Way Waltham Cross) (Prohibition of Waiting) Order 1987.

The Borough of Broxbourne (Various Roads Cheshunt) (Prohibition of Waiting) Order 1987.

The Borough of Broxbourne (Pauls Lane Hoddesdon) (Restriction of Waiting) Order 1986.

The Borough of Broxbourne (Restriction of Waiting for Heavy Commercial Vehicles) Order 1986.

The Borough of Broxbourne (Windmill Lane Cheshunt) (Restriction of Waiting) Order 1986.

The Borough of Broxbourne (Park Lane and Salway Crescent Broxbourne) (Prohibition of Waiting) Order 1985.

The Borough of Broxbourne (St. Joseph's Road and Swanfield Road Waltham Cross) (Prohibition of Waiting) Order 1985.

The Borough of Broxbourne (Various Roads Cheshunt) (Restriction of Waiting) Order 1984.

The Hertfordshire (A1170 High Road, Broxbourne) (Restriction of Waiting) Order 1983.

The Borough of Broxbourne (Mill Lane Broxbourne) (Restriction of Waiting) Order 1983.

The Hertfordshire (A1170 High Road, Broxbourne) (Bus Stops) (Clearway) Order 1983.

The Hertfordshire (A1170 High Road, Broxbourne) (Restriction of Waiting) Order 1983

The Hertfordshire (Extension of Waiting restrictions) (A1170 High Street Hoddesdon) Order 1983

The Borough of Broxbourne (Restriction of Waiting for Heavy Commercial Vehicles) (Andrews Lane Cheshunt) Order 1983.

The Borough of Broxbourne (Various Roads Cheshunt) (Restriction of Waiting) Order 1983.

The Borough of Broxbourne (Parking of Heavy Commercial Vehicles) Order 1982.

The Borough of Broxbourne (Restriction of Waiting for Heavy Commercial Vehicles) Order 1982.

The Borough of Broxbourne (Burford Street Hoddesdon) (Prohibition of Waiting) Order 1982.

The Hertfordshire (Various Roads, Waltham Cross) (Prohibition of Waiting) Order 1982.

The Borough of Broxbourne (Longlands Close, Waltham Cross) (Restriction of Waiting) Order 1981.

The County of Hertford (Various Roads, Waltham Cross) (Prohibition of Waiting) Order 1981.

The County of Hertford (Station Approach, Waltham Cross) (Taxi Rank) Order 1981

The Borough of Broxbourne (Taxi Rank, Clock Tower Hoddesdon) (Prohibition of Waiting) Order 1980.

The Borough of Broxbourne (Roman Street Hoddesdon) (Prohibition of Waiting) Order 1980.

The Borough of Broxbourne (Access Road to Car Park rear of No. 40 (Bishop and Cain) High Street Cheshunt) (Prohibition of Waiting) Order 1980.

The County of Hertford (A1170 High Road, Wormley) (Extension of Prohibition of Waiting) Order 1980.

The Borough of Broxbourne (Delamare Road Cheshunt) (Restriction of Waiting) Order 1978.

The Borough of Broxbourne (Windmill Lane Cheshunt) (Restriction of Waiting) Order 1978.

The County of Hertford (High Street, Hoddesdon) (Restriction of Waiting) Order 1977.

The Hertfordshire County Council (Restriction and Prohibition of Waiting) (Exemptions for Disabled Persons Consolidated Variation) Order 1977

The Borough of Broxbourne (Church Lane/Churchgate Road Cheshunt Junction) (Restriction of Waiting) Order 1977.

The Borough of Broxbourne (Clarendon Parade Cheshunt) (Restriction of Waiting Loading and Unloading) Order 1977.

The Borough of Broxbourne (Windmill Lane/Russells Ride Cheshunt) (Restriction of Waiting) Order 1977.

The Borough of Broxbourne (High Street (West) Service Road Waltham Cross) (Restriction of Waiting) Order 1977.

The County of Hertford (High Street Hoddesdon) (Restriction of Waiting) Order 1977.

The County of Hertford (Ware Road, Hoddesdon)) (Service Road) (Weight Restriction) Order 1977.

The County of Hertford (A121 Eleanor Cross Road, Waltham Cross) (Bus Stops) (Clearway) Order 1977.

The Borough of Broxbourne (Park Road Hoddesdon) (Restriction on Waiting) Order 1976.

The Borough of Broxbourne (Various Roads) (Prohibition and Restriction of Waiting) Order 1975.

The Borough of Broxbourne (Wharf Road Wormley) (Restriction of Waiting) Order 1975.

The Urban District of Hoddesdon (Beech Walk Hoddesdon) (Restriction of Waiting) (No. 2) Order 1972/73.

The Urban District of Hoddesdon (Beech Walk Hoddesdon) (Restriction of Waiting) Order 1972.

The Urban District of Hoddesdon (Park View, Park Road and Rose Vale Hoddesdon) (Restriction of Waiting) Order 1972.

The Urban District of Hoddesdon (Bell Lane Hoddesdon) (Restriction of Waiting) Order 1972.

The Urban District of Hoddesdon (Lord Street Hoddesdon) (Restriction of Waiting) Order 1972.

The Urban District of Hoddesdon (St David's Drive Broxbourne) (Restriction of Waiting) Order 1972.

The Urban District of Cheshunt (Various Roads) (Prohibition and Restriction of Waiting) Order 1972.

The Trunk Road (High Road, Broxbourne and High Street, Hoddesdon) (Prohibition of Waiting) Order 1971.

The Urban District of Hoddesdon (West Lea Road, Fairfield Drive, Macers Lane and Church Lane) (Prohibition and Restriction of Waiting) Order 1971.

The Trunk Road (High Road, Wormley) (Prohibition of Waiting) Order 1971.

The Urban District of Hoddesdon (Plumpton Road Hoddesdon) (Restriction of Waiting) Order 1971.

The Urban District of Hoddesdon (Essex Road and Belcher Road) (Prohibition and Restriction of Waiting) Order 1970.

The Urban District of Hoddesdon (Brewery Road Hoddesdon) (Restriction of Waiting) Order 1970.

The Trunk Road (Various Roads, Hoddesdon) (Restriction of Waiting) Order 1969.

The County of Hertford (Town Centre Roads, Hoddesdon) (Prohibition of Waiting) Order 1969.

The Trunk Road (Prohibition of Waiting) (High Road, Broxbourne) (No.2) Order 1968.

The County of Hertford (The new link road, Hoddesdon) (Prohibition of Waiting) Order 1968

The London Traffic (Prohibition of Waiting) (Broxbourne, Hertfordshire) Regulations 1965.

SCHEDULE 2

List of Charges

Penalty Charge: £60 to be paid within 28 days of the date of issue of a Penalty

Charge Notice reduced to £30 if paid within 14 days of the

date of issue of the Penalty Charge Notice.

SCHEDULE 3 <u>List of Standard PCN Codes – On-Street</u>

Code Suffix(es) Description Notes

- 01 eoyz Parked in a restricted street during prescribed hours Suffixes y & z for obh only
- 02 aejo Parked or loading/unloading in a restricted street where waiting and loading/unloading restrictions are in force
- 04 cs Parked in a meter bay when penalty time is indicated
- 05 cpsv Parked after the expiry of paid for time at a pay & display** bay
- 06 cipsv Parked without clearly displaying a valid pay & display ticket**
- 07 cmpsv Parked with payment made to extend the stay beyond initial time ('meter feeding')
- 08 c Parked at an out-of-order meter during controlled hours Electronic meters only
- 09 ps Parked displaying multiple pay & display tickets where prohibited
- 15 twxyz Parked in a residents' parking space without clearly displaying a valid residents' parking permit
- 16 bdhqstwxyz Parked in a permit space without displaying a valid permit
- 20 Parked in a loading gap marked by a yellow line
- 21 bcdfhjlmprqsv Parked in a suspended bay/space or part of bay/space
- 22 cflmopsv Re-parked in the same parking place within one hour* of leaving
- 23 bcdfghjklprsv Parked in a parking place or area not designated for that class of

- vehicle
- 24 bcdfhmpgrsv Not parked correctly within the markings of the bay or space
- 25 Parked in a loading place during restricted hours without loading On-street loading bays
- 30 fo Parked for longer than permitted
- 35 Parked in a disc parking place without clearly displaying a valid disc
- 36 Parked in a disc parking place for longer than permitted
- 40 Parked in a designated disabled person's parking place without clearly displaying a valid disabled person's badge.
- 41 j Parked in a parking place designated for diplomatic vehicles
- 42 j Parked in a parking place designated for police vehicles
- 45 Parked on a taxi rank
- 46 Parked on a clearway where stopping is prohibited
- 47 j Parked on a restricted bus stop/stand
- 48 j Stopped in a restricted area outside a school***
- 49 j Parked wholly or partly on a cycle track
- 55 A commercial vehicle parked in a restricted street in contravention of the Overnight Waiting Ban
- 56 Parked in contravention of a commercial vehicle waiting restriction Non- overnight waiting restriction
- 57 Parked in contravention of a coach ban Non- overnight waiting restriction
- 61 124cg A heavy commercial vehicle wholly or partly parked on a footway, verge or land between two carriageways
- 63 c Parked with engine running where prohibited This offence occurs in certain coach bays.

General suffixes:—

- (a) temporary traffic order (b) business bay (c) coach parking bay
- (d) doctor's bay (e) double parked/obstruction (f) free parking bay
- (g) motor cycle bay (h) hospital bay (i) wrong type of voucher
- (j) camera enforcement (k) ambulance bay (l) loading place
- (m) parking meter (o) orange badge holder (p) pay & display bay
- (q) market traders' bay (r) residents' bay (s) shared use bay
- (t) voucher/P&D ticket used in permit bay (v) voucher bay
- (w) wrong parking zone (x) incorrect VRM (y) obscured/illegible permit
- (z) out of date permit
- (0) local buses / trams only

Footway parking only:—

- (1) One wheel on footway (2) Partly on footway (4) All wheels on footway
- (c) on vehicle crossover (g) on grass verge
- * = Or other specified time ** = or "voucher" *** = optionally add "during term time".

Broxbourne Broxes Br

Plan No: BRX0092 Broxbourne



Hertfordshire County Council, County Hall, Pegs Lane, Hertford SG13 8DQ

Free Parking

Disabled Parking

Loading Unloading

No Waiting at Any Time

Restricted Waiting

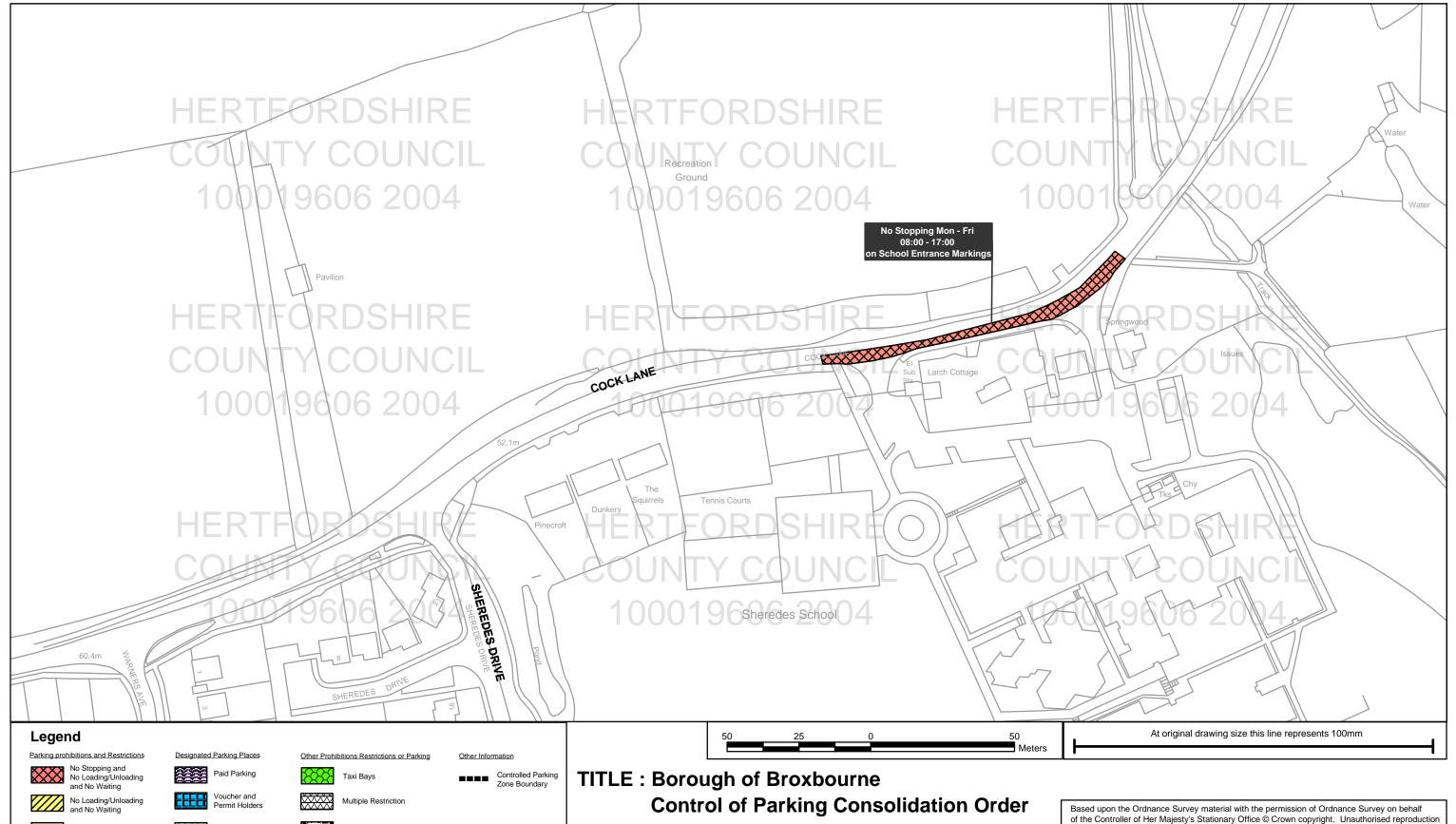
Other Restrictions

Total Restriction Zone (Can Occur in Conjunction



Borough Of Broxbourne, Borough Offices, Bishops' College Churchgate Cheshunt Hertfordshire EN8 9XB

Sheet Revision Number:1 Sheet Active From: 09/05/2005



SCALE: 1:1,250

infringes Crown copyright and may lead to prosecution or civil proceedings.

Hertfordshire County Council 100019606, 2005

All areas over which the provisions of the orders apply are defined by the shaded areas as shown on the following plans plus a contiguous area not indicated on the plans of verge and/or footway between the carriageway edge and the highway boundary. At all times current legislation applies to all areas. The plans in this schedule are basedupon grid references of the Ordnance Survey

Plan No: BRX0093 Broxbourne



Restricted Waiting

Disabled Parking

Loading Unloading

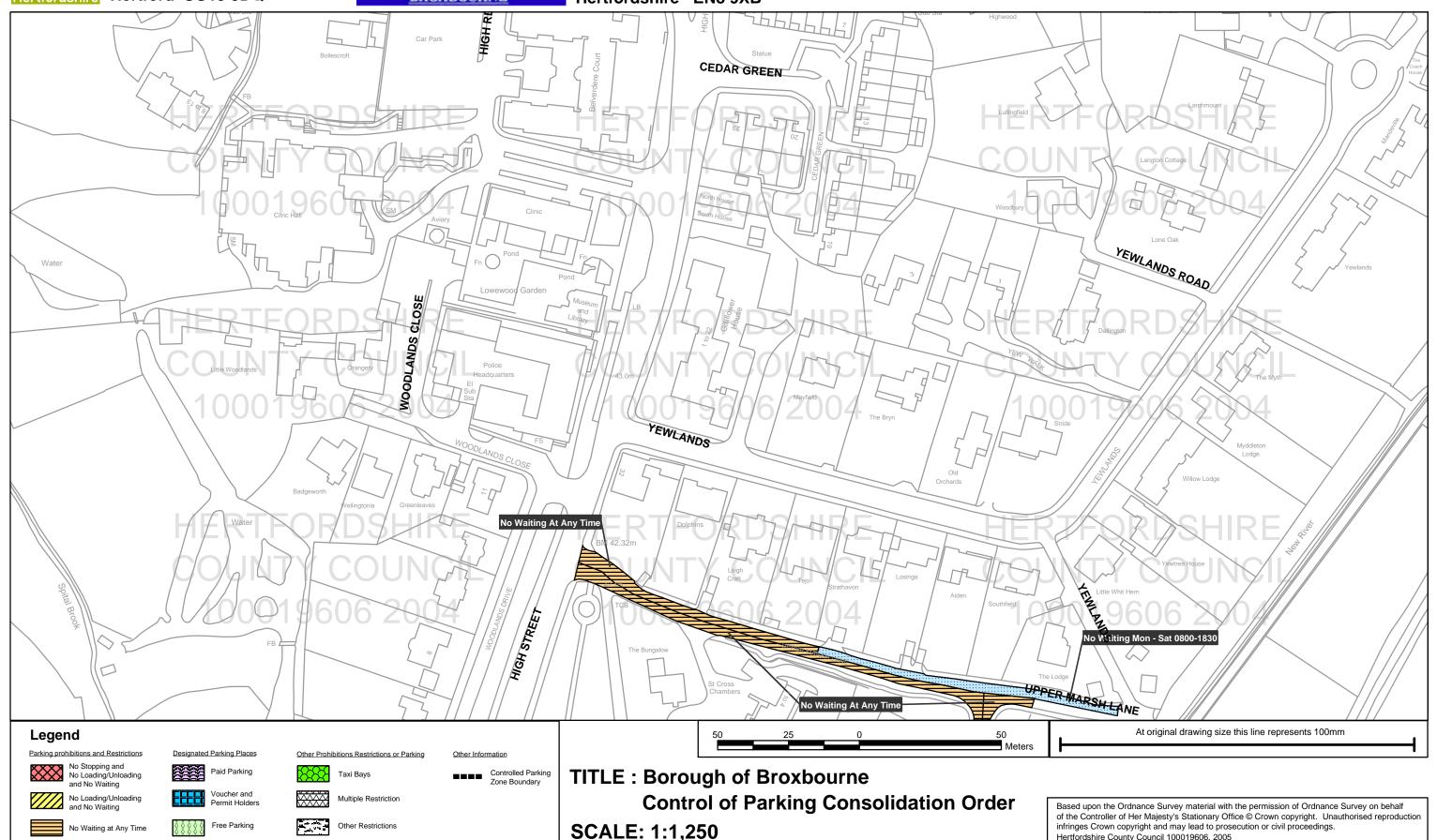
Hertfordshire County Council, County Hall, Pegs Lane, Hertford SG13 8DQ



Total Restriction Zone (Can Occur in Conjunction

Borough Of Broxbourne, **Borough Offices, Bishops' College Churchgate Cheshunt** Hertfordshire EN8 9XB

Sheet Revision Number:1 Sheet Active From: 09/05/2005



All areas over which the provisions of the orders apply are defined by the shaded areas as shown on the following plans plus a contiguous area not indicated on the plans of verge and/or footway between the carriageway edge and the highway boundary. At all times current legislation applies to all areas. The plans in this schedule are basedupon grid references of the Ordnance Survey National Grid defined by the OSGB36 triangulation.

Hertfordshire County Council 100019606, 2005

Plan No: BRX0101 Broxbourne



Hertfordshire County Council, County Hall, Pegs Lane, Hertford SG13 8DQ

Loading Unloading

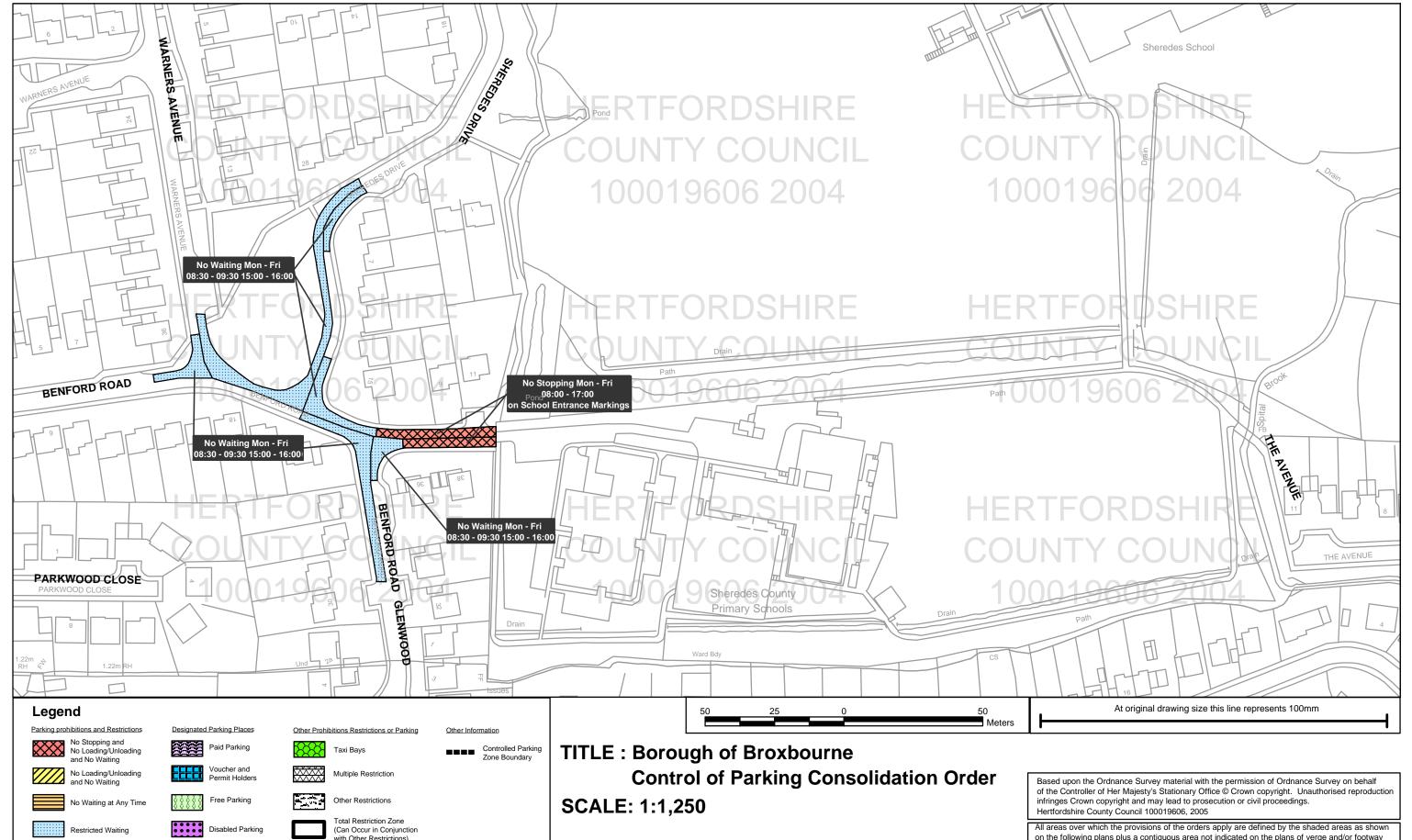


Borough Of Broxbourne, Borough Offices, Bishops' College Churchgate Cheshunt Hertfordshire EN8 9XB

Sheet Revision Number:1 Sheet Active From: 09/05/2005

between the carriageway edge and the highway boundary. At all times current legislation applies to

all areas. The plans in this schedule are basedupon grid references of the Ordnance Survey



Plan No: BRX0102 Broxbourne



Hertfordshire County Council, County Hall, Pegs Lane, Hertford SG13 8DQ

Loading Unloading

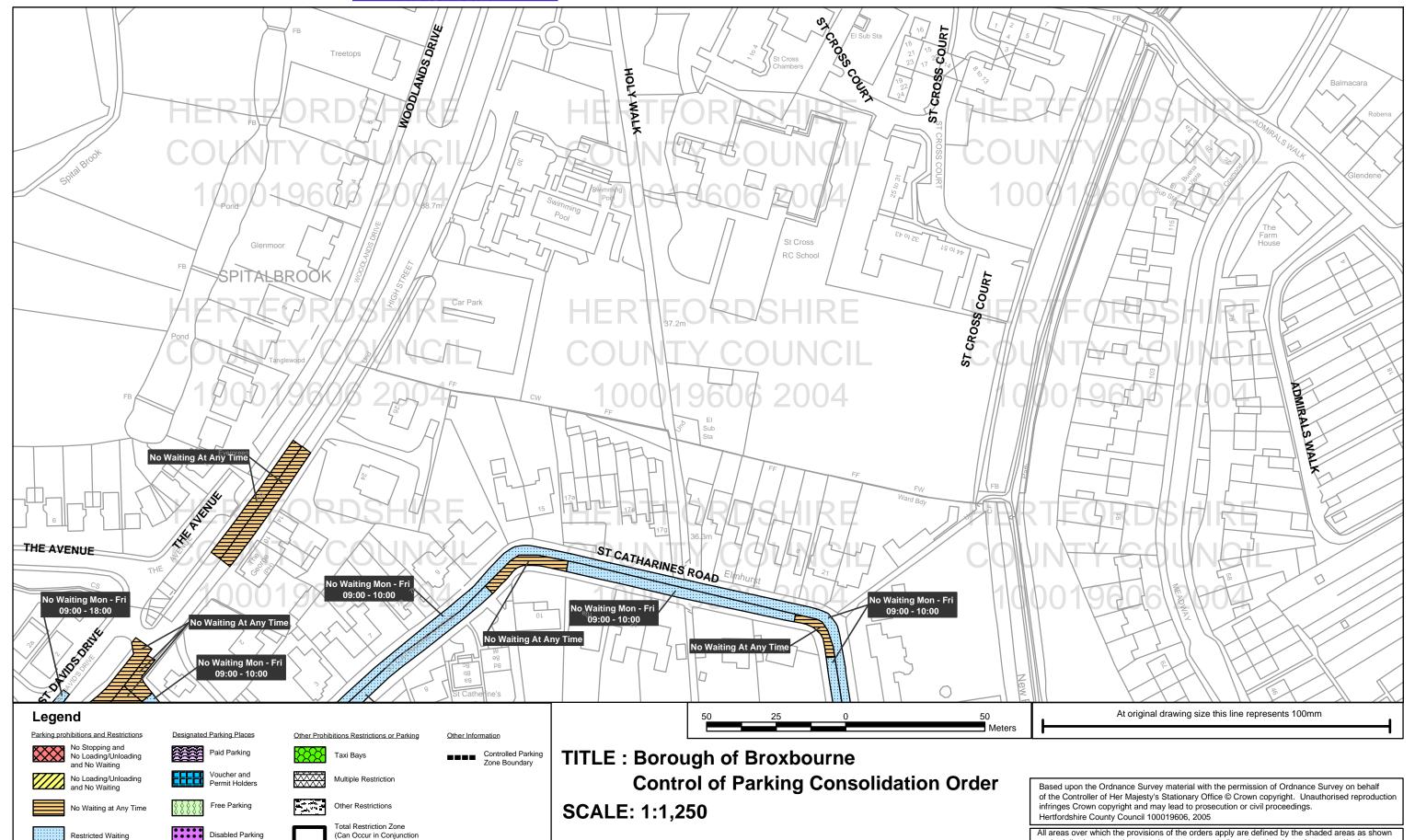


Borough Of Broxbourne, Borough Offices, Bishops' College Churchgate Cheshunt Hertfordshire EN8 9XB

Sheet Revision Number:1 Sheet Active From: 09/05/2005

on the following plans plus a contiguous area not indicated on the plans of verge and/or footway between the carriageway edge and the highway boundary. At all times current legislation applies to

all areas. The plans in this schedule are basedupon grid references of the Ordnance Survey



Plan No: BRX0109 Broxbourne



Hertfordshire County Council, County Hall, Pegs Lane, Hertford SG13 8DQ

Loading Unloading



Borough Of Broxbourne, Borough Offices, Bishops' College Churchgate Cheshunt Hertfordshire EN8 9XB

Sheet Revision Number:1 Sheet Active From: 09/05/2005



All areas over which the provisions of the orders apply are defined by the shaded areas as shown on the following plans plus a contiguous area not indicated on the plans of verge and/or footway between the carriageway edge and the highway boundary. At all times current legislation applies to all areas. The plans in this schedule are basedupon grid references of the Ordnance Survey National Grid defined by the OSGB36 triangulation.

Plan No: BRX0110 Broxbourne



Restricted Waiting

Disabled Parking

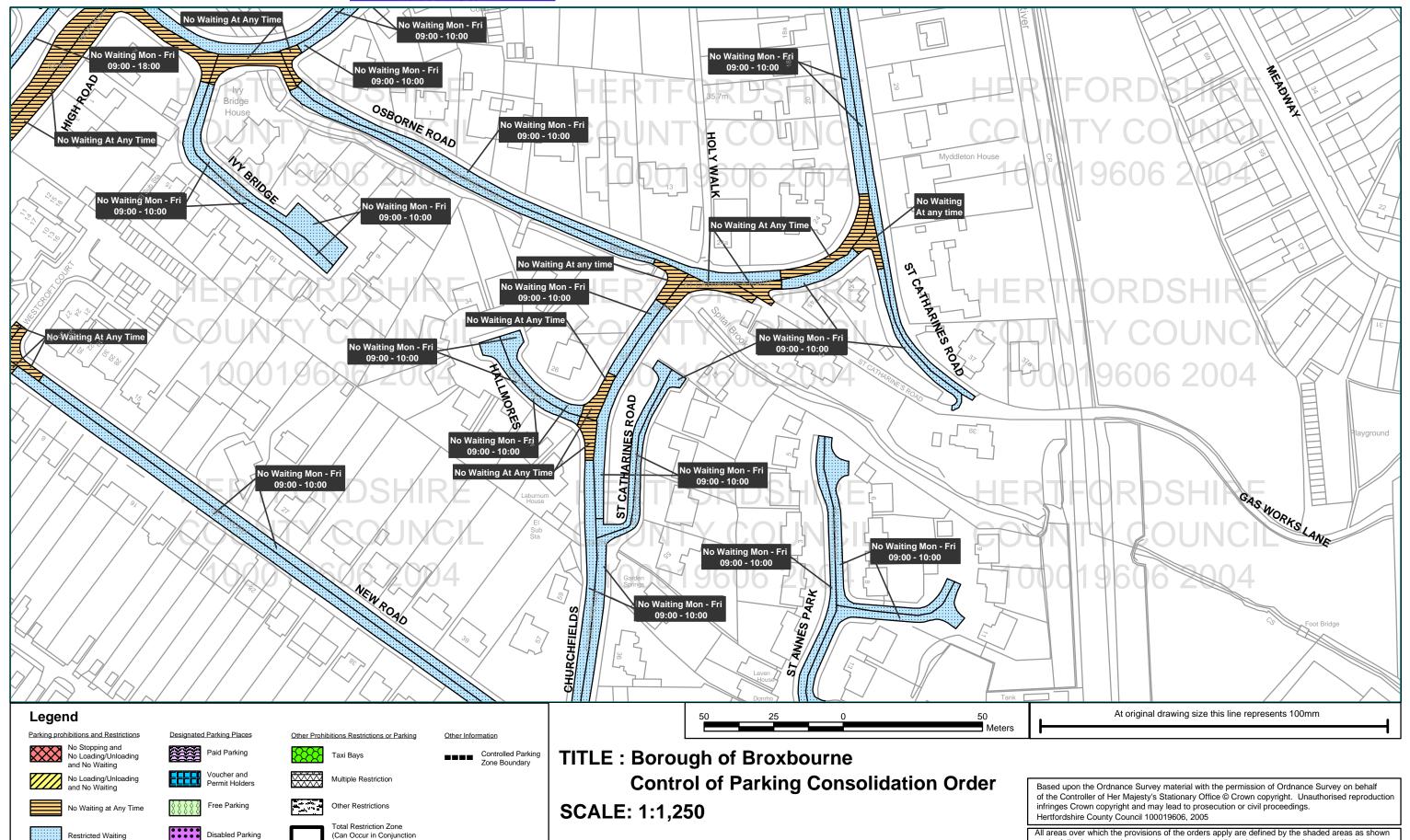
Loading Unloading

Hertfordshire County Council, County Hall, Pegs Lane, Hertford SG13 8DQ



Borough Of Broxbourne, Borough Offices, Bishops' College Churchgate Cheshunt Hertfordshire EN8 9XB

Sheet Revision Number:1 Sheet Active From: 09/05/2005



All areas over which the provisions of the orders apply are defined by the shaded areas as shown on the following plans plus a contiguous area not indicated on the plans of verge and/or footwav between the carriageway edge and the highway boundary. At all times current legislation applies to all areas. The plans in this schedule are basedupon grid references of the Ordnance Survey National Grid defined by the OSGB36 triangulation.

Plan No: BRX0117 Broxbourne



Hertfordshire County Council, County Hall, Pegs Lane, Hertford SG13 8DQ

Loading Unloading

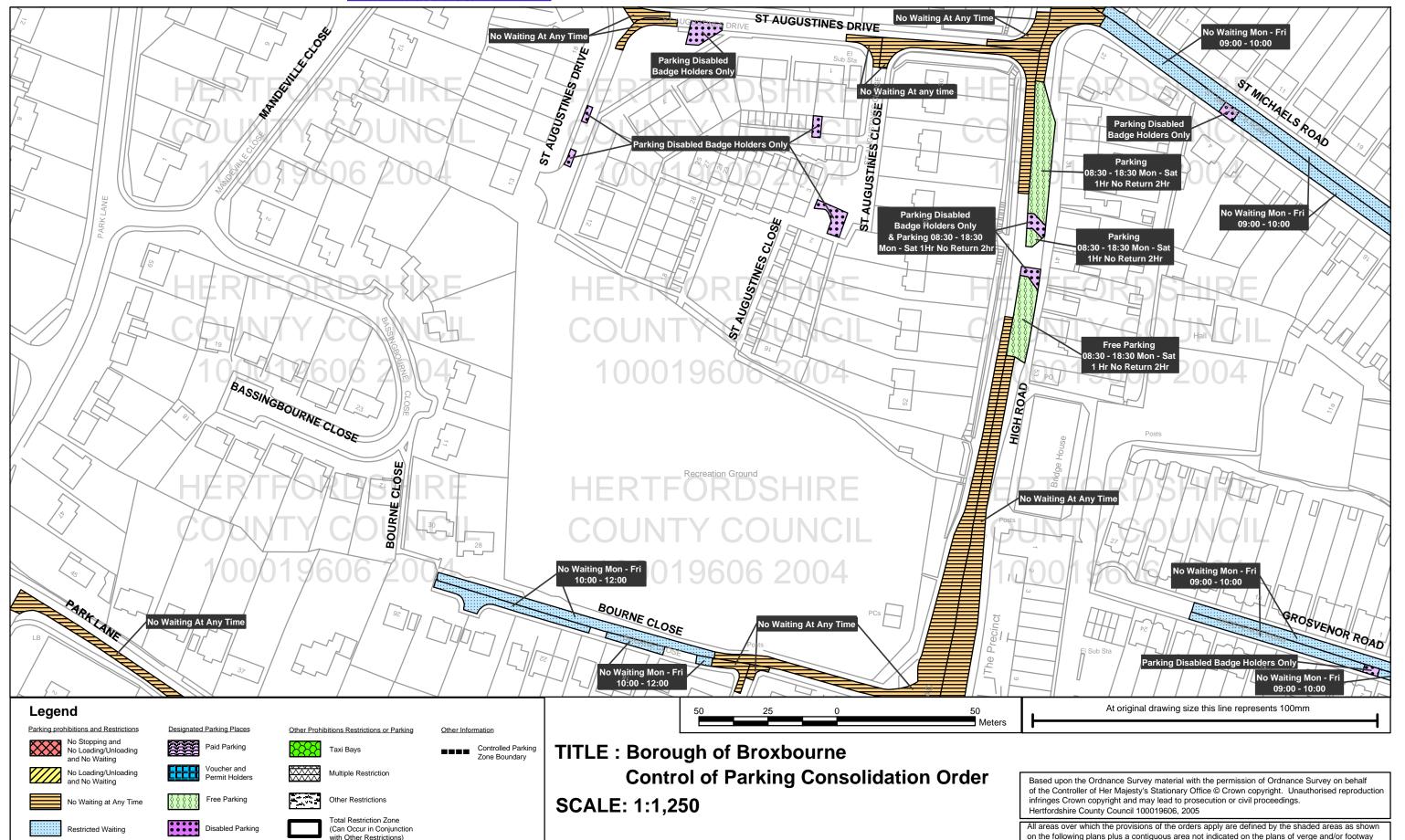


Borough Of Broxbourne, Borough Offices, Bishops' College Churchgate Cheshunt Hertfordshire EN8 9XB

Sheet Revision Number:1 Sheet Active From: 09/05/2005

between the carriageway edge and the highway boundary. At all times current legislation applies to

all areas. The plans in this schedule are basedupon grid references of the Ordnance Survey



Plan No: BRX0118 Broxbourne



Restricted Waiting

Disabled Parking

Loading Unloading

Hertfordshire County Council, County Hall, Pegs Lane, Hertford SG13 8DQ

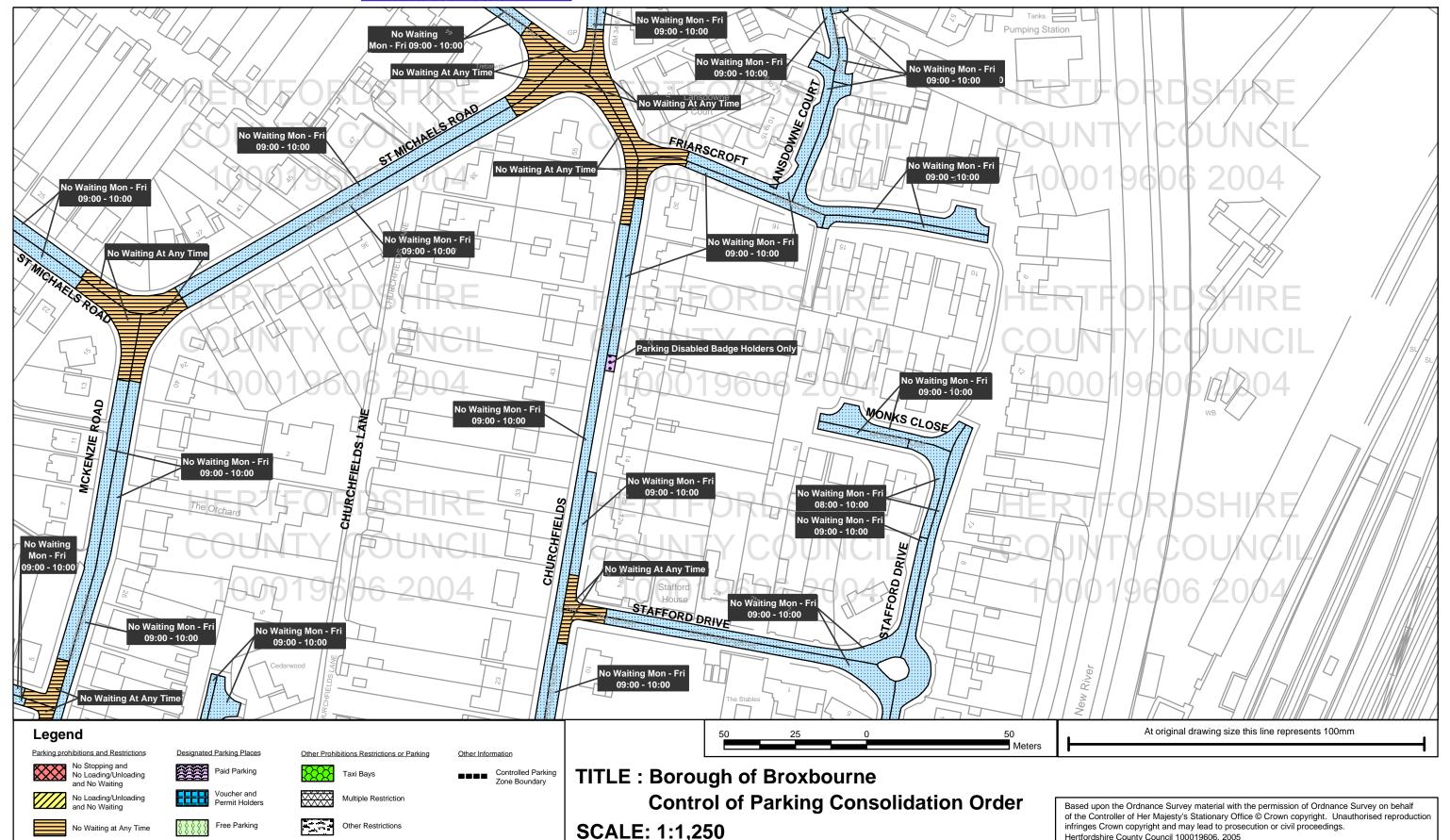


Total Restriction Zone

(Can Occur in Conjunction

Borough Of Broxbourne, **Borough Offices, Bishops' College Churchgate Cheshunt** Hertfordshire EN8 9XB

Sheet Revision Number:1 Sheet Active From: 09/05/2005



infringes Crown copyright and may lead to prosecution or civil proceedings Hertfordshire County Council 100019606, 2005 All areas over which the provisions of the orders apply are defined by the shaded areas as shown

on the following plans plus a contiguous area not indicated on the plans of verge and/or footwav between the carriageway edge and the highway boundary. At all times current legislation applies to all areas. The plans in this schedule are basedupon grid references of the Ordnance Survey National Grid defined by the OSGB36 triangulation.

Plan No: BRX0124 Broxbourne



Restricted Waiting

Disabled Parking

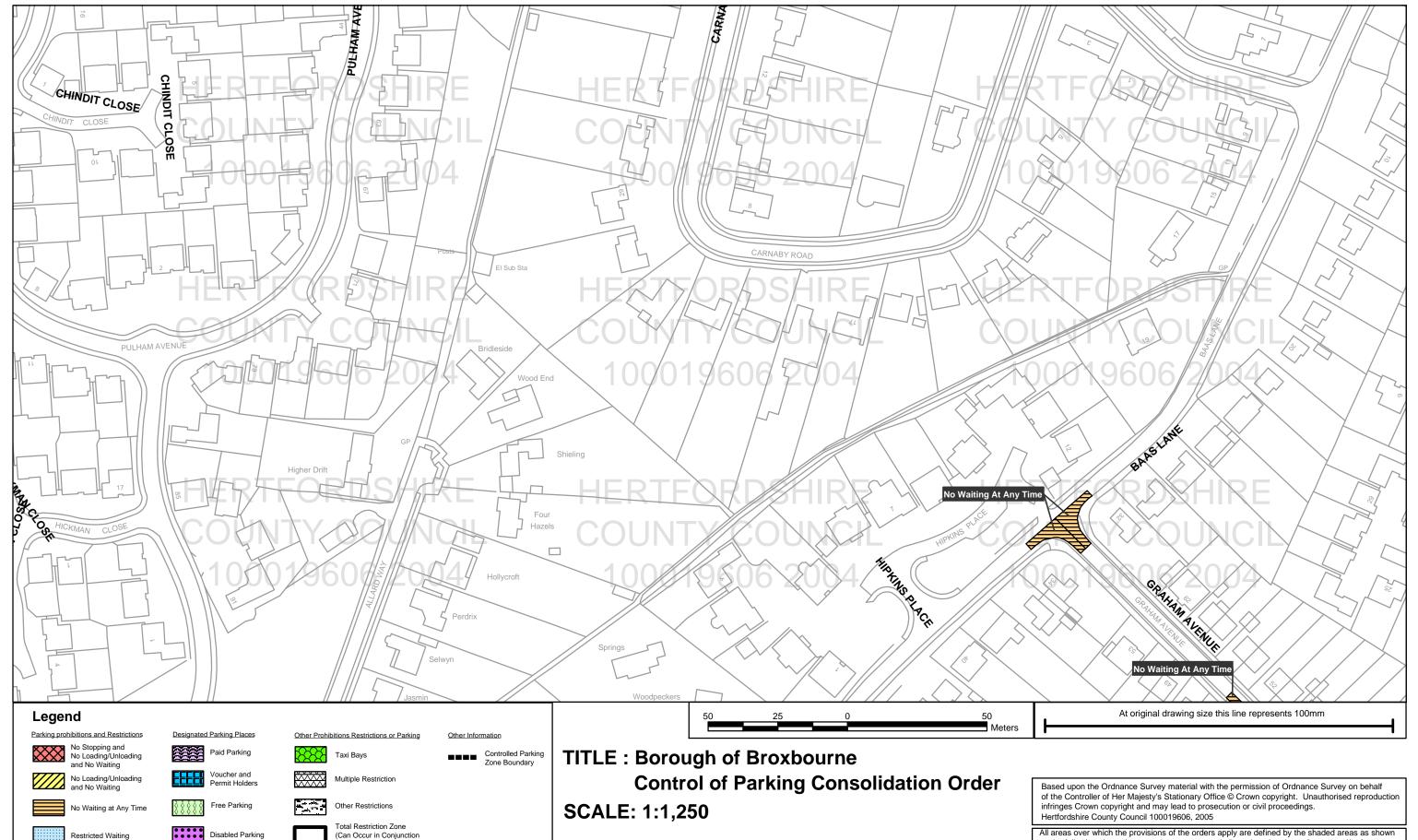
Loading Unloading

Hertfordshire County Council, County Hall, Pegs Lane, Hertford SG13 8DQ



Borough Of Broxbourne, **Borough Offices, Bishops' College Churchgate Cheshunt** Hertfordshire EN8 9XB

Sheet Revision Number:1 Sheet Active From: 09/05/2005



All areas over which the provisions of the orders apply are defined by the shaded areas as shown on the following plans plus a contiguous area not indicated on the plans of verge and/or footway between the carriageway edge and the highway boundary. At all times current legislation applies to all areas. The plans in this schedule are basedupon grid references of the Ordnance Survey National Grid defined by the OSGB36 triangulation.

Plan No: BRX0125 Broxbourne



Restricted Waiting

Disabled Parking

Loading Unloading

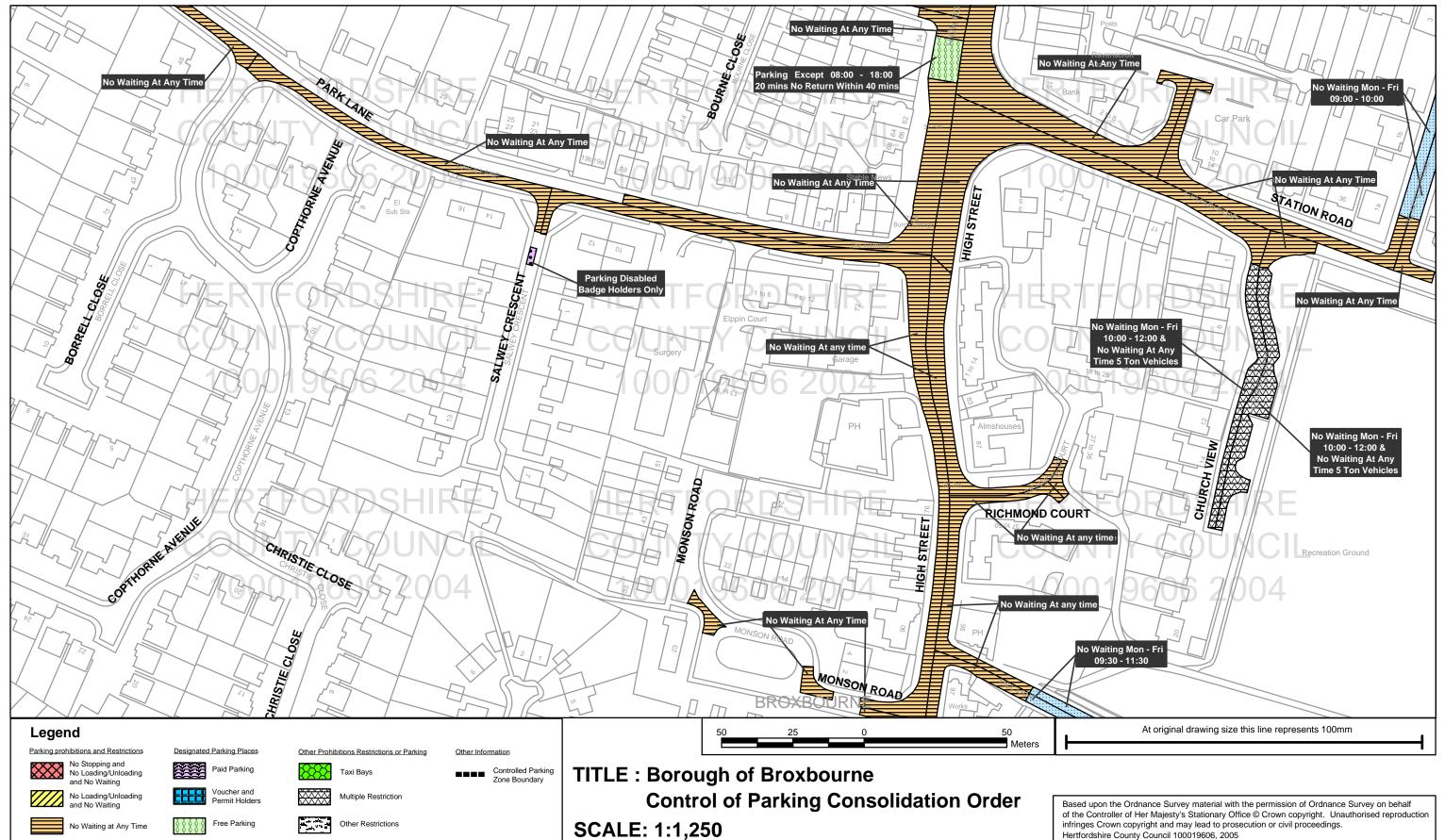
Hertfordshire County Council, County Hall, Pegs Lane, Hertford SG13 8DQ



Total Restriction Zone (Can Occur in Conjunction

Borough Of Broxbourne, Borough Offices, Bishops' College Churchgate Cheshunt Hertfordshire EN8 9XB

Sheet Revision Number:1 Sheet Active From: 09/05/2005



All areas over which the provisions of the orders apply are defined by the shaded areas as shown on the following plans plus a contiguous area not indicated on the plans of verge and/or footway between the carriageway edge and the highway boundary. At all times current legislation applies to all areas. The plans in this schedule are basedupon grid references of the Ordnance Survey National Grid defined by the OSGB36 triangulation.

Plan No: BRX0126 Broxbourne



Hertfordshire County Council, County Hall, Pegs Lane, Hertford SG13 8DQ

Loading Unloading

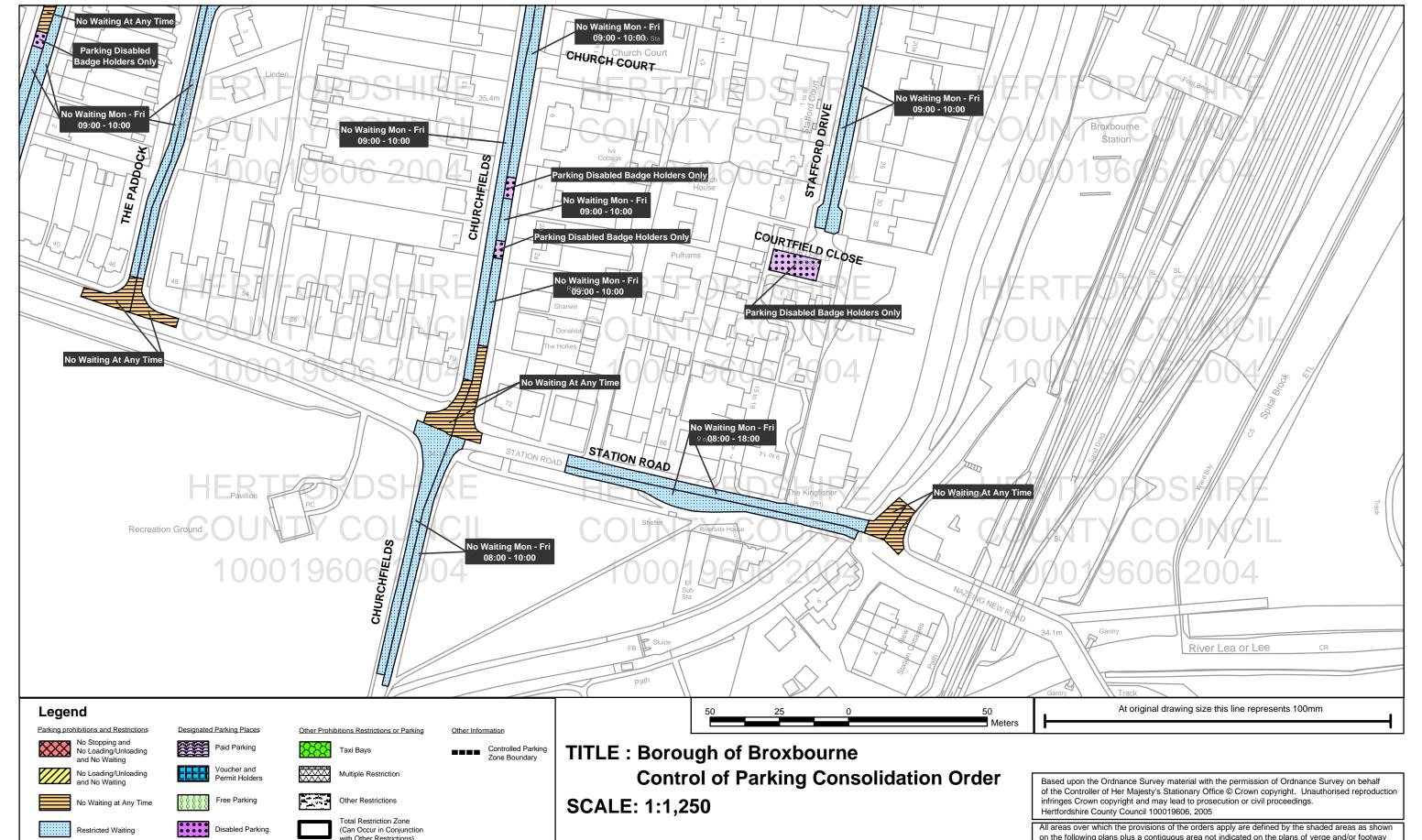


Borough Of Broxbourne, Borough Offices, Bishops' College Churchgate Cheshunt Hertfordshire EN8 9XB

Sheet Revision Number:1 Sheet Active From: 09/05/2005

between the carriageway edge and the highway boundary. At all times current legislation applies to

all areas. The plans in this schedule are basedupon grid references of the Ordnance Survey



Plan No: BRX0132 Broxbourne



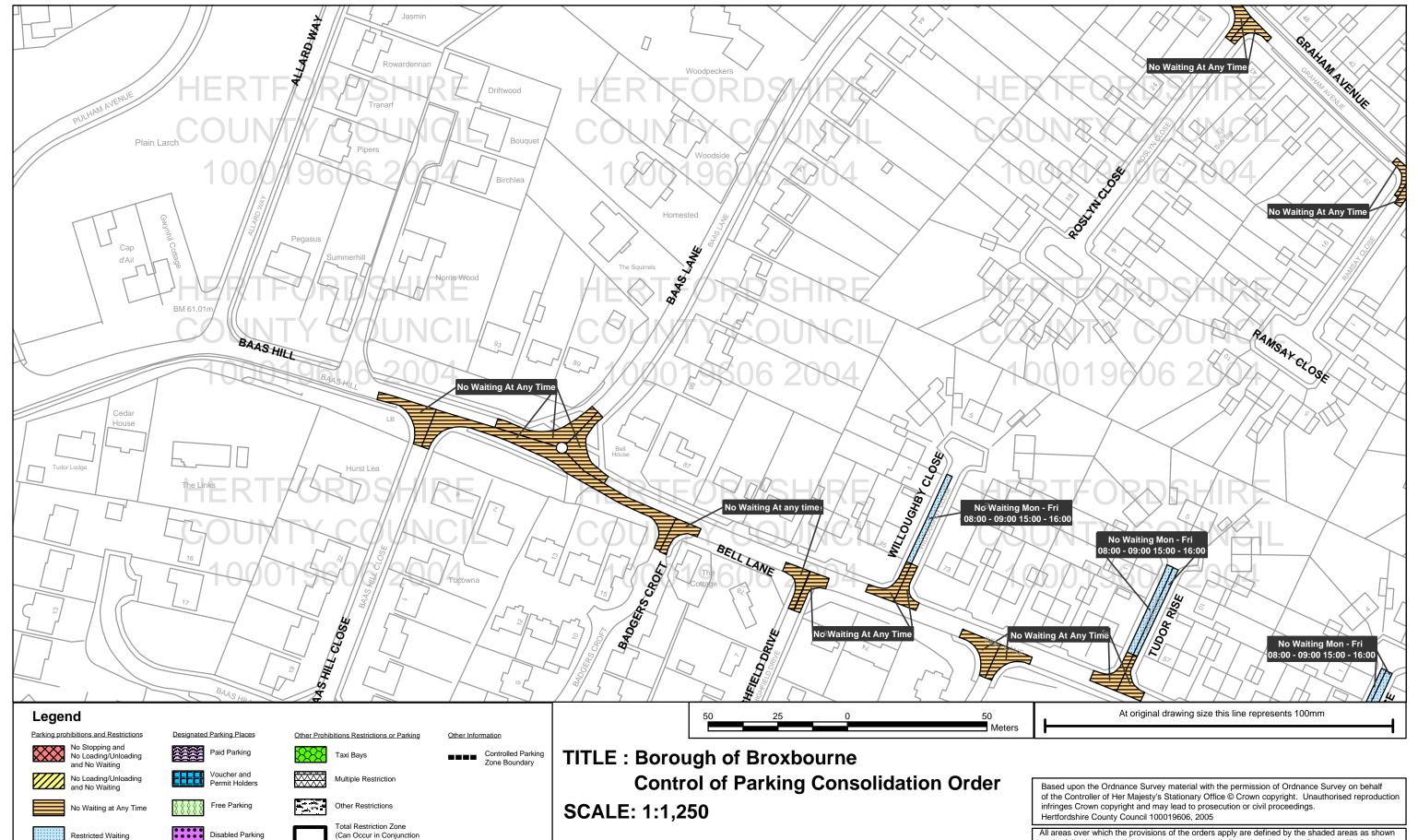
Hertfordshire County Council, County Hall, Pegs Lane, Hertford SG13 8DQ

Loading Unloading



Borough Of Broxbourne, **Borough Offices, Bishops' College Churchgate Cheshunt** Hertfordshire EN8 9XB

Sheet Revision Number:1 Sheet Active From: 09/05/2005



All areas over which the provisions of the orders apply are defined by the shaded areas as shown

on the following plans plus a contiguous area not indicated on the plans of verge and/or footway between the carriageway edge and the highway boundary. At all times current legislation applies to all areas. The plans in this schedule are basedupon grid references of the Ordnance Survey National Grid defined by the OSGB36 triangulation.

Plan No: BRX0133 Broxbourne



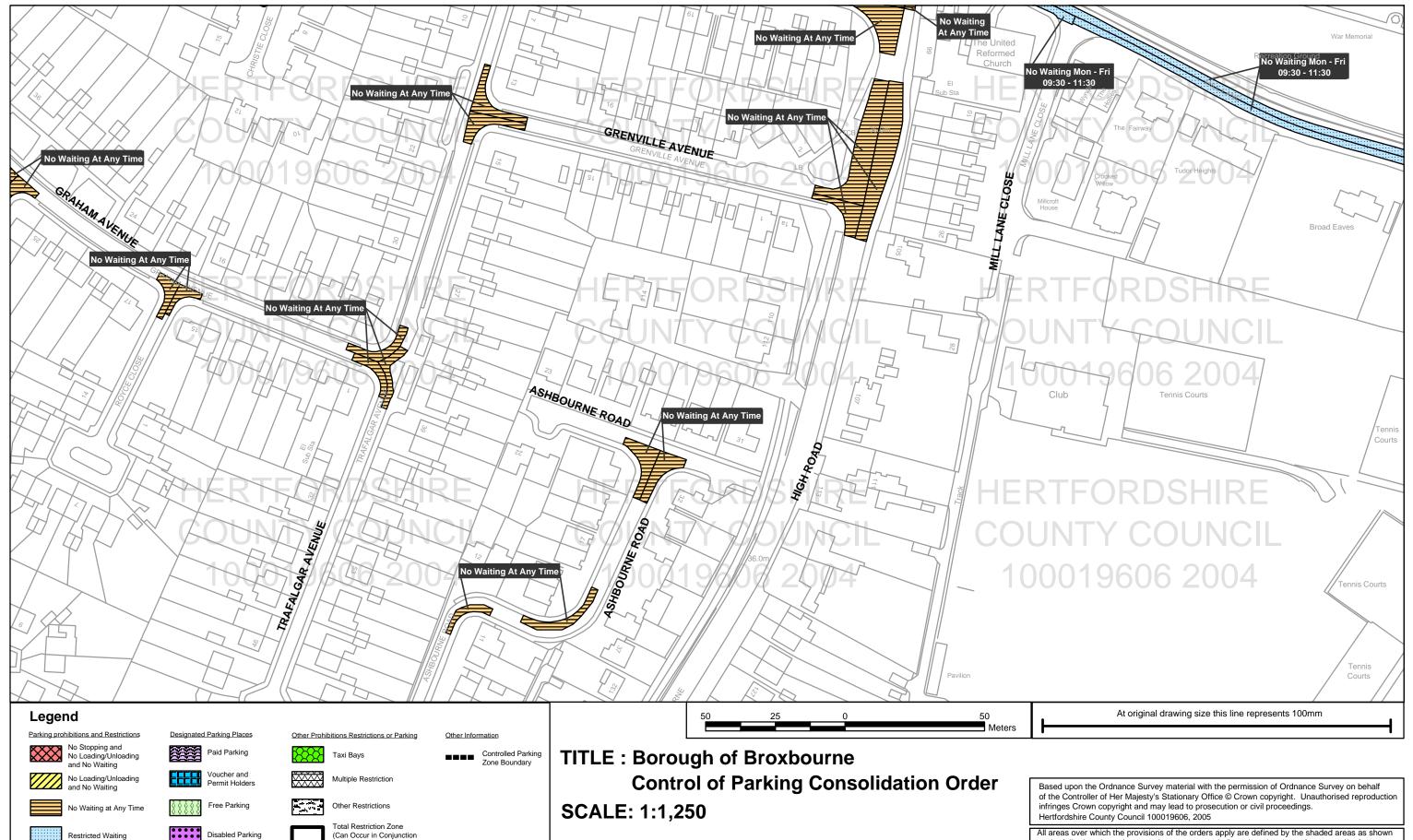
Hertfordshire County Council, County Hall, Pegs Lane, Hertford SG13 8DQ

Loading Unloading



Borough Of Broxbourne, Borough Offices, Bishops' College Churchgate Cheshunt Hertfordshire EN8 9XB

Sheet Revision Number:1 Sheet Active From: 09/05/2005



All areas over which the provisions of the orders apply are defined by the shaded areas as shown

on the following plans plus a contiguous area not indicated on the plans of verge and/or footway between the carriageway edge and the highway boundary. At all times current legislation applies to all areas. The plans in this schedule are basedupon grid references of the Ordnance Survey National Grid defined by the OSGB36 triangulation.

Plan No: BRX0134 Broxbourne



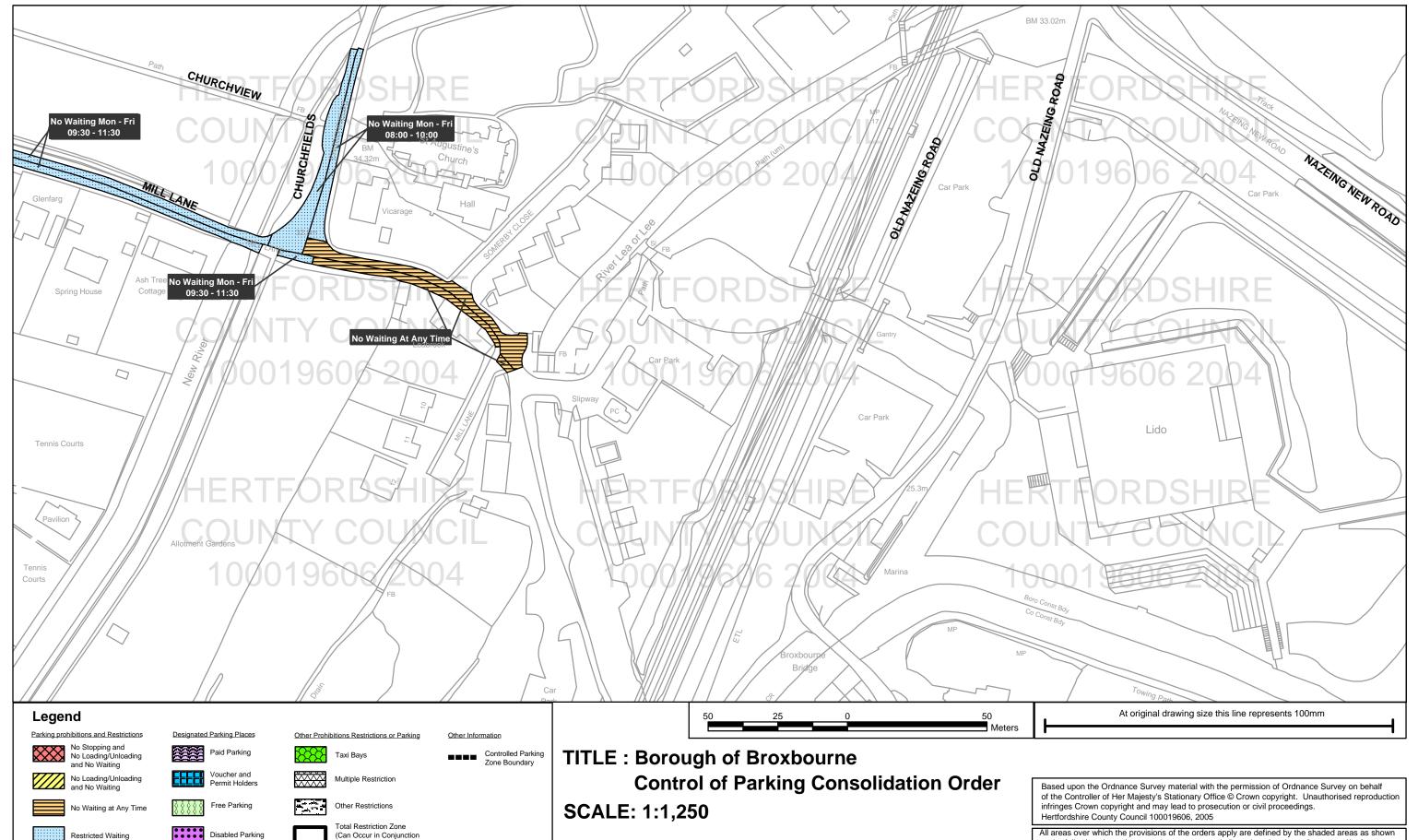
Hertfordshire County Council, County Hall, Pegs Lane, Hertford SG13 8DQ

Loading Unloading



Borough Of Broxbourne, **Borough Offices, Bishops' College Churchgate Cheshunt** Hertfordshire EN8 9XB

Sheet Revision Number:1 Sheet Active From: 09/05/2005



All areas over which the provisions of the orders apply are defined by the shaded areas as shown

on the following plans plus a contiguous area not indicated on the plans of verge and/or footway between the carriageway edge and the highway boundary. At all times current legislation applies to all areas. The plans in this schedule are basedupon grid references of the Ordnance Survey National Grid defined by the OSGB36 triangulation.

Plan No: BRX0141 Broxbourne



No Waiting at Any Time

Restricted Waiting

Disabled Parking

Loading Unloading

Hertfordshire County Council, County Hall, Pegs Lane, Hertford SG13 8DQ

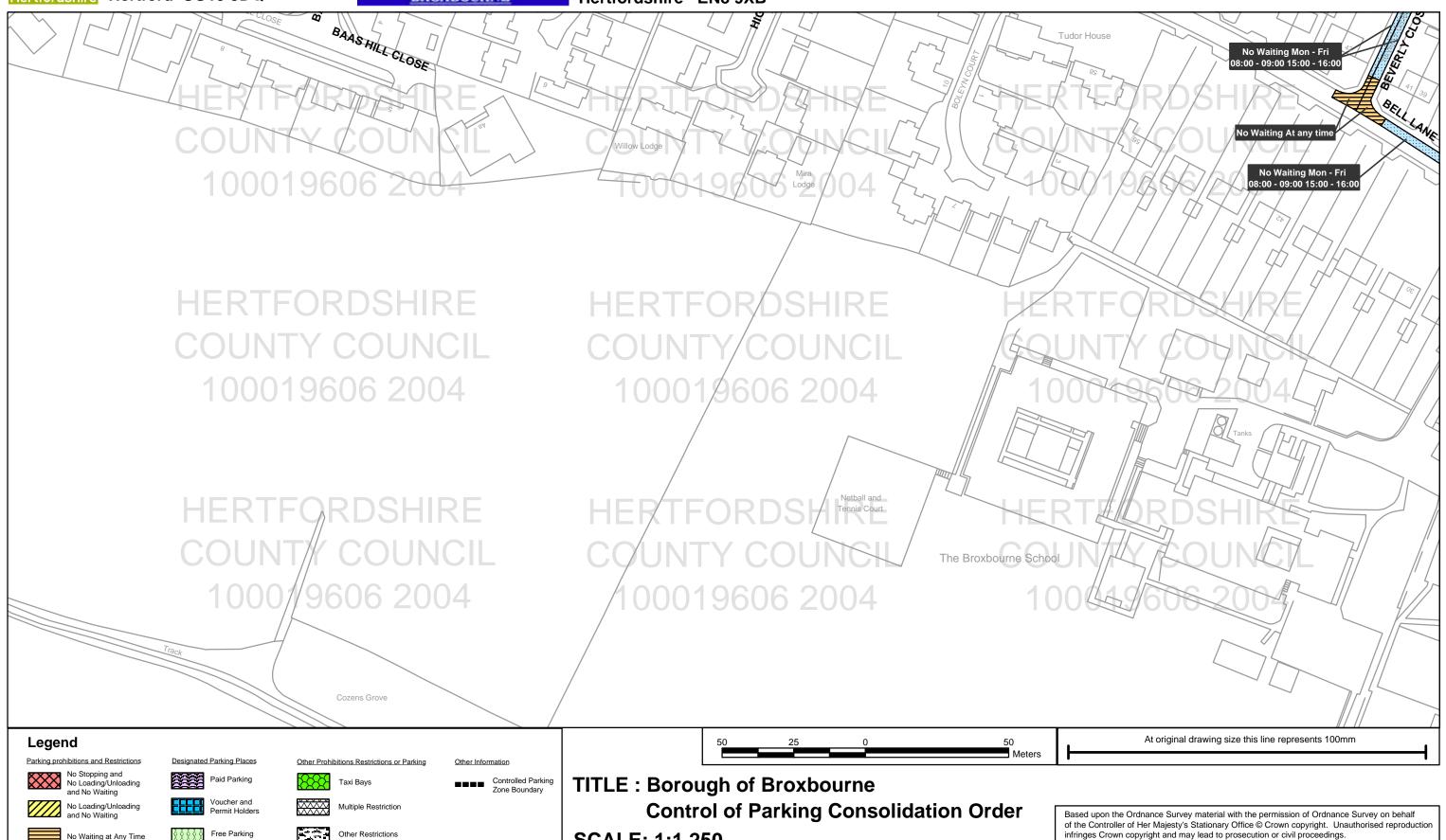


Other Restrictions

Total Restriction Zone (Can Occur in Conjunction

Borough Of Broxbourne, Borough Offices, Bishops' College Churchgate Cheshunt Hertfordshire EN8 9XB

Sheet Revision Number:1 Sheet Active From: 09/05/2005



SCALE: 1:1,250

All areas over which the provisions of the orders apply are defined by the shaded areas as shown on the following plans plus a contiguous area not indicated on the plans of verge and/or footwav between the carriageway edge and the highway boundary. At all times current legislation applies to all areas. The plans in this schedule are basedupon grid references of the Ordnance Survey National Grid defined by the OSGB36 triangulation.

infringes Crown copyright and may lead to prosecution or civil proceedings

Hertfordshire County Council 100019606, 2005

Plan No: BRX0142 Broxbourne



Hertfordshire County Council, County Hall, Pegs Lane, Hertford SG13 8DQ

Loading Unloading

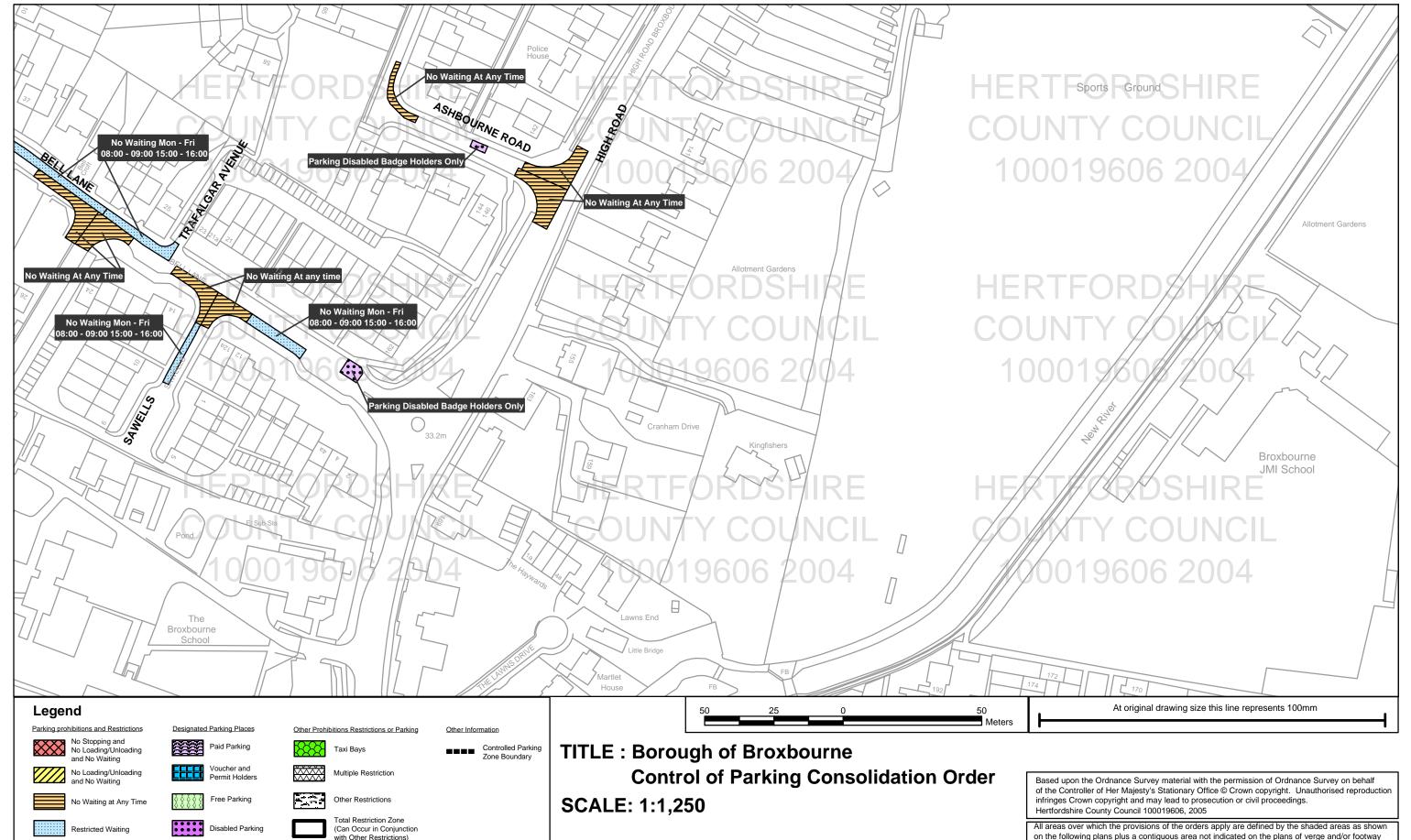


Borough Of Broxbourne, Borough Offices, Bishops' College Churchgate Cheshunt Hertfordshire EN8 9XB

Sheet Revision Number:1 Sheet Active From: 09/05/2005

between the carriageway edge and the highway boundary. At all times current legislation applies to

all areas. The plans in this schedule are basedupon grid references of the Ordnance Survey



Cheshunt

BRX0225	- Вихигло	BRX0227	BRX0228	BRX0229	BRX0230	BRX0231	BRX0232	RRX0233	BRX0234	BRX0235	BRX0236
BRX0240	BRX0241	BRX0242	BRX0843	2 BRX COM	BRX0245	BRX0246	BRX0247	BRX0248	BRX0249	BRX0250	BRX0251
BRX0255	BRX0256	BRX0257	BRX0258	BRXOZO	CAN S	B/X0261	BRX0262	BRX0263	6	BRX0265	BRX0266
BRX0270	BRX0271	BRX0272	BRX0273	BRX0274	BRX0275	15 Total	BRX0277	BRX0278	BRX0279	BAX 280	BRX0281
BRX0264	BRX0285	BRX0286	BRX0267	DRX0288	у Сеозохиа	A DRX0290	Dex0291	BRX0292	BRX0293	BRX0294	BRX0295
BRX0298	BRX0299	BRX0300	BRX0301	BRX0302	BRX0303	BRX0304	D XXXXX		вяхолож.	HOEXCHOP	BRX0309
BRX0312	BRX0313	BRX0314	BRX0315	BRX0316	BRX0317	BRX0318 1	BRX0319	BAXONO Q	/ BRX0321	BRXQ122	BRX0323
BRX0326	BRX0327	BRX0328	BRX0329	BRX0330	BRX0331	BRX0332	BRX0333	BFX0334	B (0335	BRX0836	BRX0337
BRX0340	BRX0341	BRX0342	BRX0343	BRX0344	BRX0345	BRX0346	BRX0347	6RX0348	A (10340)	BR30330	BRX0351
BRX0354	BRX0355	BRX0356	BRX0357	BHX0358	BRX0359	BRX0360	внхозе	BRX0362		внхова	BRX0365
BRX0367	BRX0368	BRX0369	BRX0370	BRX0371	BRX0372	oo GRXeerol	BRX0374	BRX0075	The state of the s	ВПХОЗТ/	BRX0378
BRX0381	BRX0382	BRX0383	BRX0384	BRX0385	BRX0386	BRX03e	BRX 1388	BRX0389	ARX0390	Ell X (39)	BRX0392
BRX0395	BRX0396	BRX0397	BRX0398	BRX0399	BRX0400	BRX0401	BRX0402	BRX0403	BRX0404	- Pri (0405	BRX0406
BRX0409	BRX0410	BRX0411	BRX0412	BRX0413	BRX0414	BRX0415	BRX0416	BRX0417	BRX0418	BHX0419	BRX0420
BRX0422	BRX0423	BRX0424	BRX0425	BRX0426	BRX0427	BRX0428	BRX0429	BRX0430	B240431	BRX0432	BRX0433
BRX0435	BRX0436	BRX0437	BRX0438	BFIX0439	BRX0440	BRX0441	BRX0442	BRX0443	gnx0444	BRX0445	BRX0446

Plan No: BRX0226 Cheshunt



Hertfordshire County Council, County Hall, Pegs Lane, Hertford SG13 8DQ



Total Restriction Zone

with Other Restrictions)

(Can Occur in Conjunction

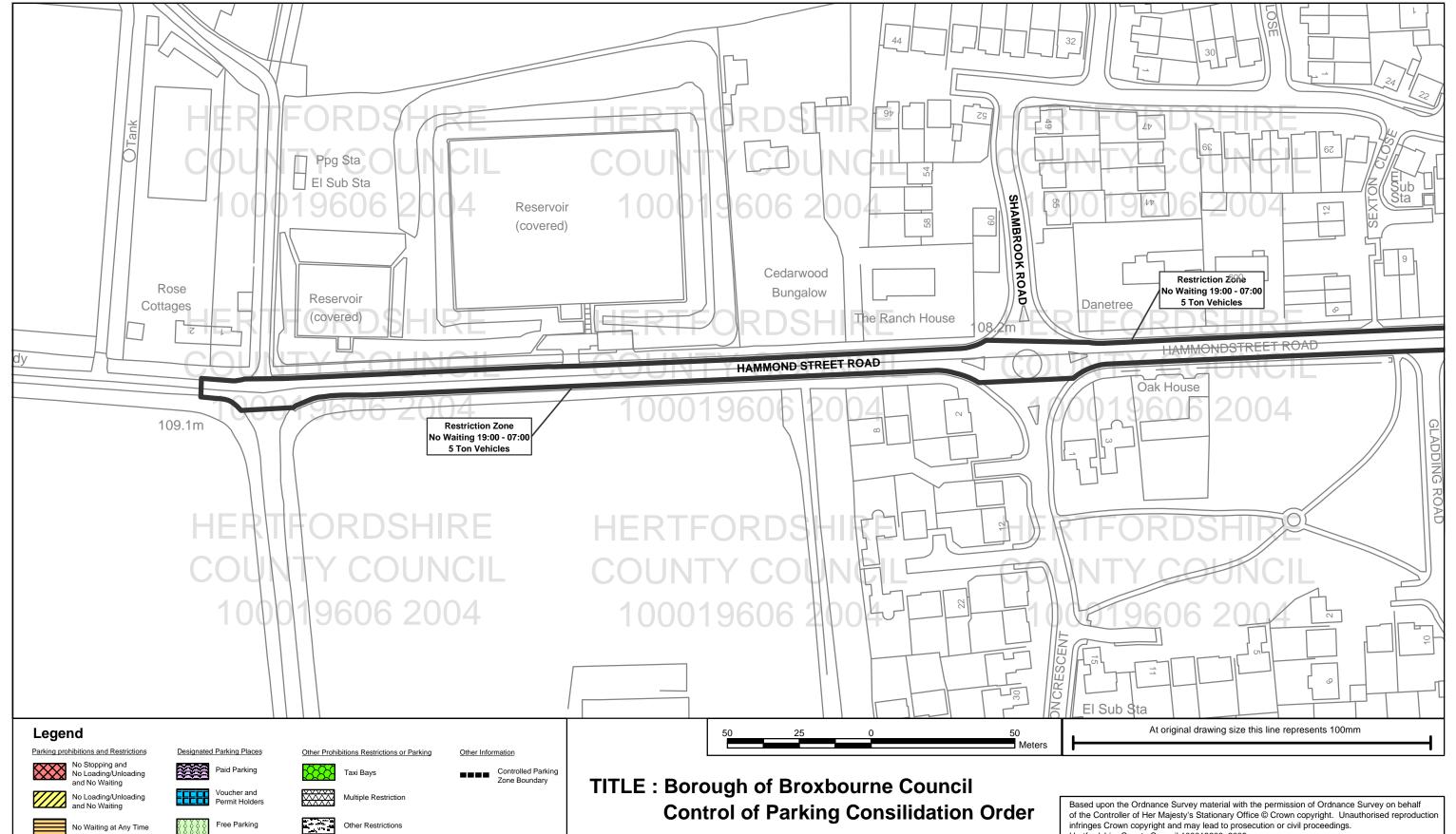
Disabled Parking

Loading Unloading

Restricted Waiting

Borough Of Broxbourne, **Borough Offices, Bishops' College Churchgate Cheshunt** Hertfordshire EN8 9XB

Sheet Revision Number:1 Sheet Active From: 09/05/2005



SCALE: 1:1,250

infringes Crown copyright and may lead to prosecution or civil proceedings. Hertfordshire County Council 100019606, 2005

All areas over which the provisions of the orders apply are defined by the shaded areas as shown on the following plans plus a contiguous area not indicated on the plans of verge and/or footway between the carriageway edge and the highway boundary. At all times current legislation applies to all areas. The plans in this schedule are basedupon grid references of the Ordnance Survey National Grid defined by the OSGB36 triangulation.

Plan No: BRX0227 Cheshunt



Hertfordshire County Council, County Hall, Pegs Lane, Hertford SG13 8DQ



Borough Of Broxbourne, **Borough Offices, Bishops' College Churchgate Cheshunt** Hertfordshire EN8 9XB

Sheet Revision Number:1 Sheet Active From: 09/05/2005



and No Waiting

No Loading/Unloading

No Waiting at Any Time

Restricted Waiting

Voucher and

Other Restrictions

Total Restriction Zone

with Other Restrictions)

(Can Occur in Conjunction

Free Parking

Disabled Parking

Loading Unloading

SCALE: 1:1,250

TITLE: Borough of Broxbourne Council **Control of Parking Consilidation Order**

Based upon the Ordnance Survey material with the permission of Ordnance Survey on behalf of the Controller of Her Majesty's Stationary Office © Crown copyright. Unauthorised reproduction infringes Crown copyright and may lead to prosecution or civil proceedings. Hertfordshire County Council 100019606, 2005

All areas over which the provisions of the orders apply are defined by the shaded areas as shown on the following plans plus a contiguous area not indicated on the plans of verge and/or footway between the carriageway edge and the highway boundary. At all times current legislation applies to all areas. The plans in this schedule are basedupon grid references of the Ordnance Survey National Grid defined by the OSGB36 triangulation.

Plan No: BRX0228 Cheshunt



No Waiting at Any Time

estricted Waiting

Disabled Parking

Loading Unloading

Hertfordshire County Council, County Hall, Pegs Lane, Hertford SG13 8DQ



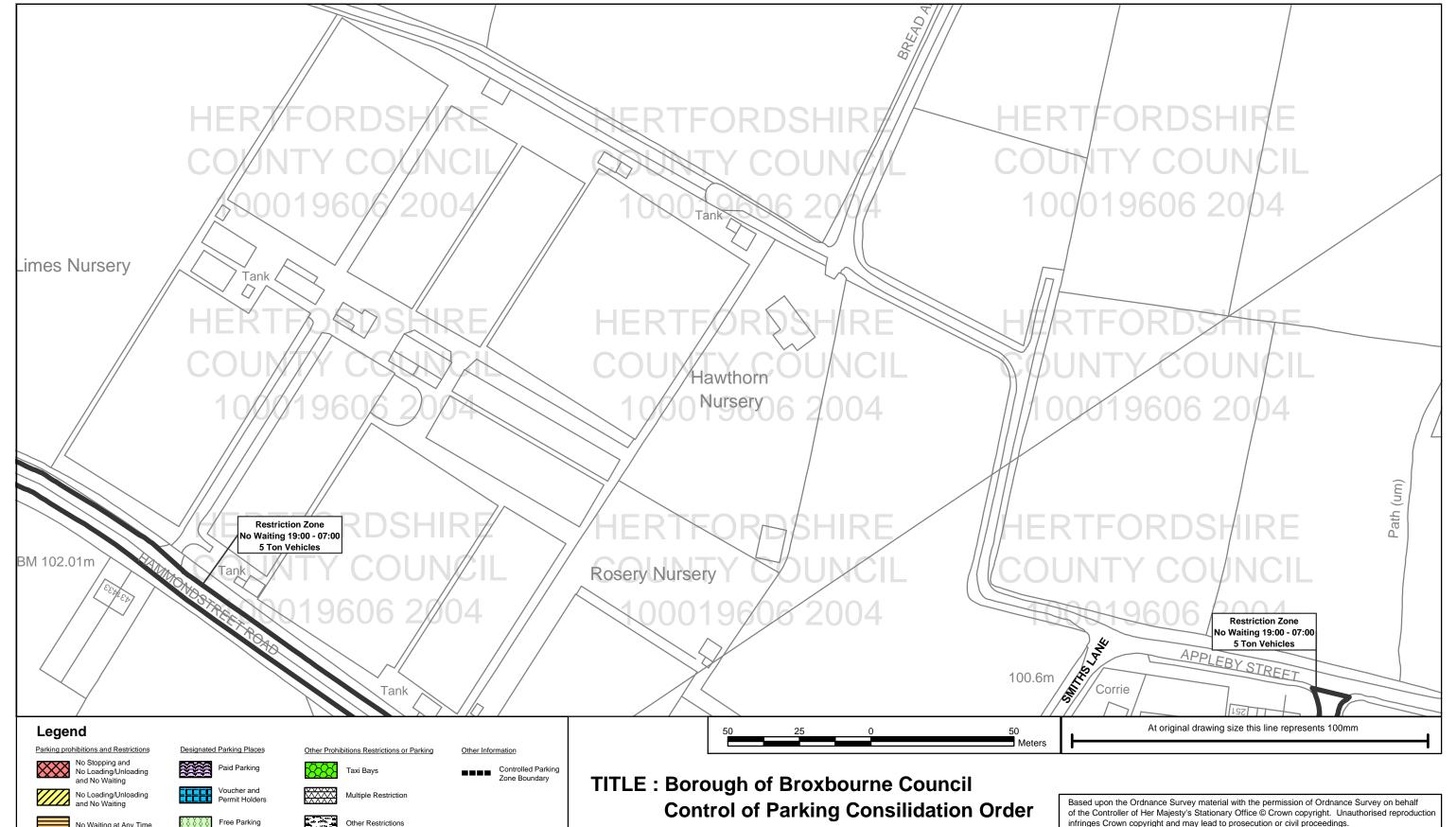
Other Restrictions

Total Restriction Zone

(Can Occur in Conjunction

Borough Of Broxbourne, **Borough Offices, Bishops' College Churchgate Cheshunt** Hertfordshire EN8 9XB

Sheet Revision Number:1 Sheet Active From: 09/05/2005



SCALE: 1:1,250

infringes Crown copyright and may lead to prosecution or civil proceedings. Hertfordshire County Council 100019606, 2005 All areas over which the provisions of the orders apply are defined by the shaded areas as shown on the following plans plus a contiguous area not indicated on the plans of verge and/or footway between the carriageway edge and the highway boundary. At all times current legislation applies to all areas. The plans in this schedule are basedupon grid references of the Ordnance Survey

Plan No: BRX0243 Cheshunt

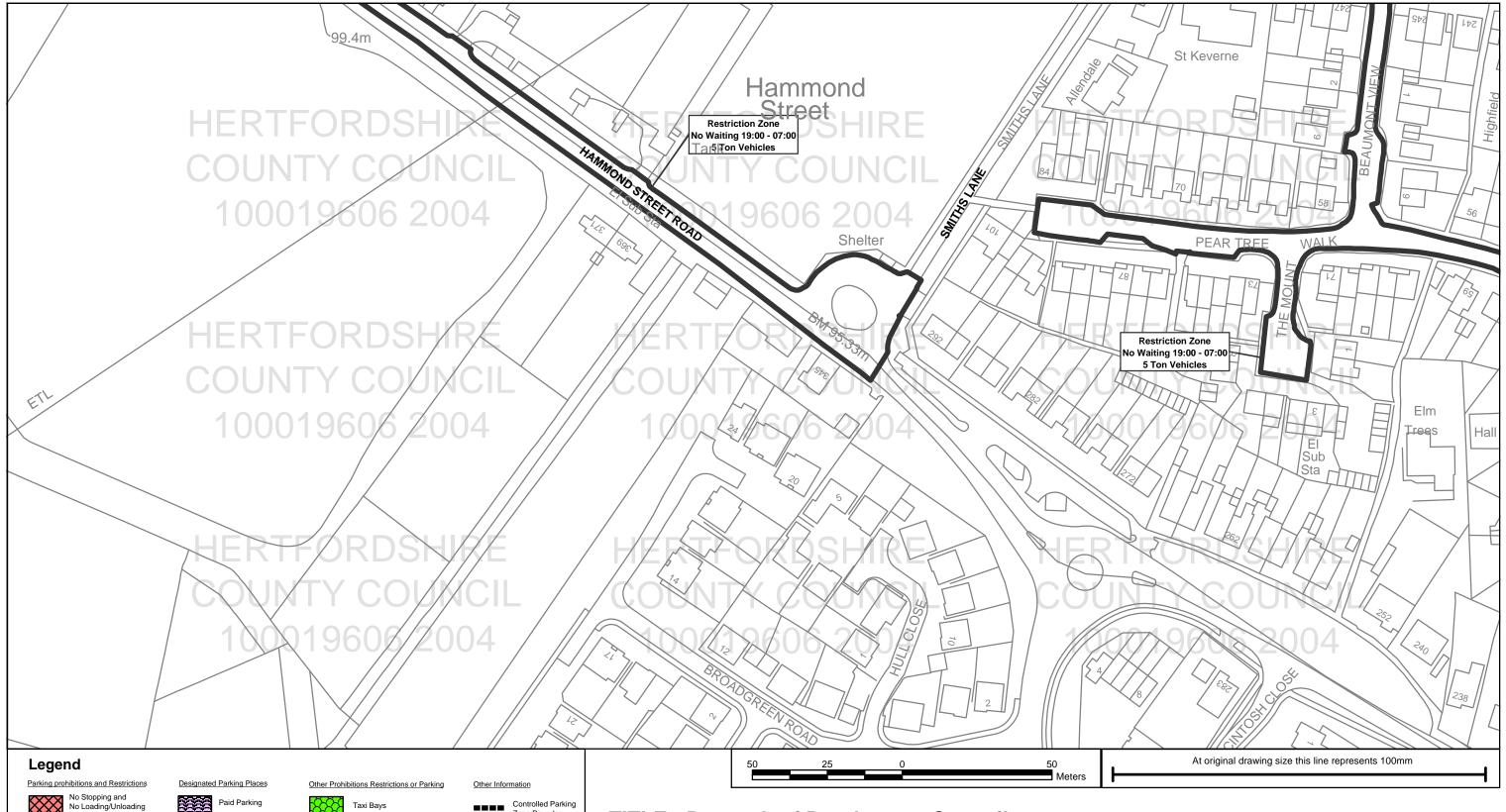


Hertfordshire County Council, County Hall, Pegs Lane, Hertford SG13 8DQ



Borough Of Broxbourne, **Borough Offices, Bishops' College Churchgate Cheshunt** Hertfordshire EN8 9XB

Sheet Revision Number:1 Sheet Active From: 09/05/2005





No Loading/Unloading



No Waiting at Any Time





Voucher and Permit Holders Free Parking





Disabled Parking



Other Restrictions

(Can Occur in Conjunction

TITLE: Borough of Broxbourne Council **Control of Parking Consilidation Order**

SCALE: 1:1,250

Based upon the Ordnance Survey material with the permission of Ordnance Survey on behalf of the Controller of Her Majesty's Stationary Office © Crown copyright. Unauthorised reproduction infringes Crown copyright and may lead to prosecution or civil proceedings. Hertfordshire County Council 100019606, 2005

All areas over which the provisions of the orders apply are defined by the shaded areas as shown on the following plans plus a contiguous area not indicated on the plans of verge and/or footway between the carriageway edge and the highway boundary. At all times current legislation applies to all areas. The plans in this schedule are basedupon grid references of the Ordnance Survey National Grid defined by the OSGB36 triangulation.

Plan No: BRX0244 Cheshunt

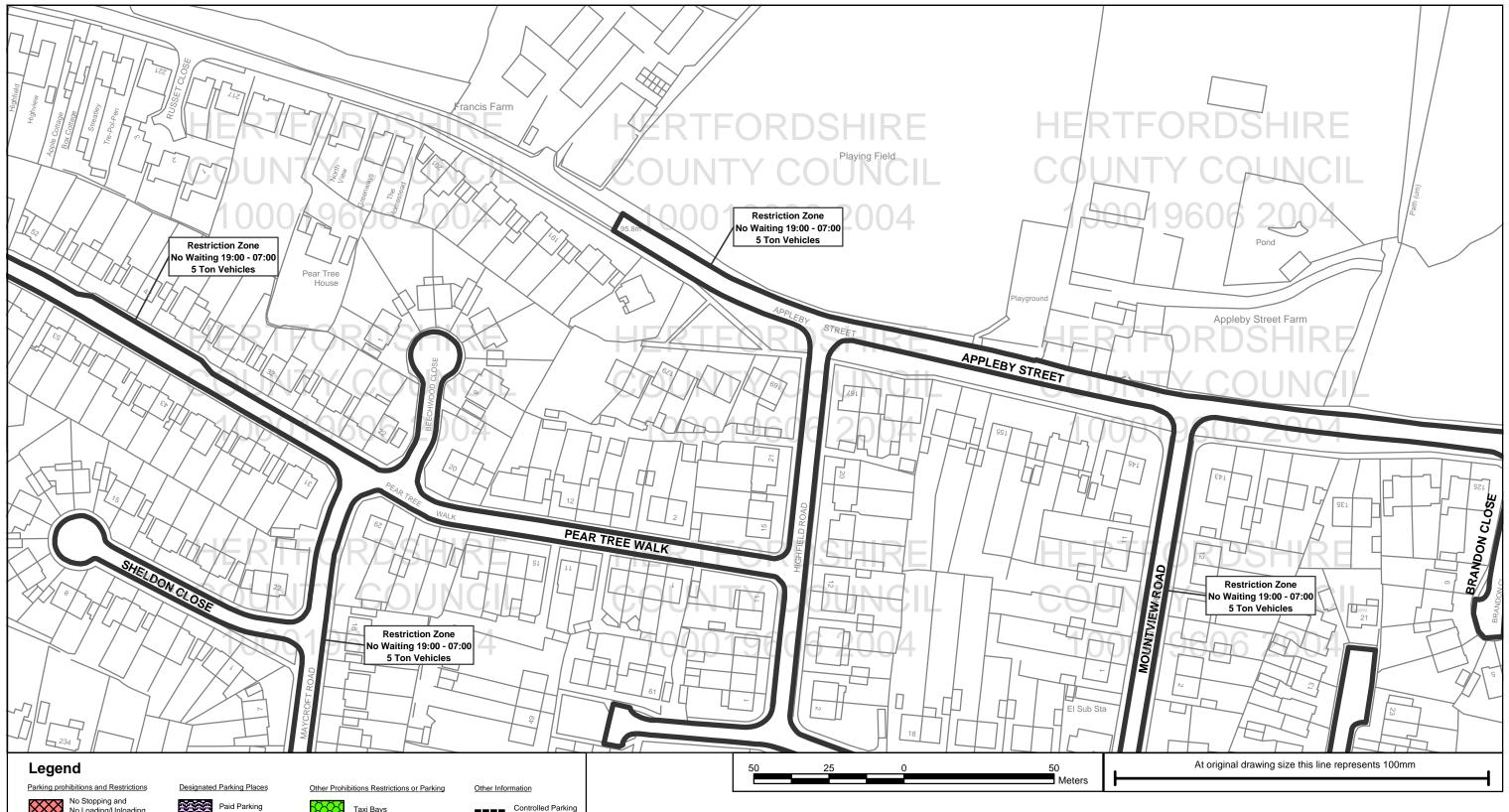


Hertfordshire County Council, County Hall, Pegs Lane, Hertford SG13 8DQ



Borough Of Broxbourne, **Borough Offices, Bishops' College Churchgate Cheshunt** Hertfordshire EN8 9XB

Sheet Revision Number:1 Sheet Active From: 09/05/2005



No Loading/Unloading

No Waiting at Any Time

Restricted Waiting

Paid Parking

Voucher and

Free Parking

Disabled Parking

Loading Unloading

Total Restriction Zone with Other Restrictions)

Other Restrictions

(Can Occur in Conjunction

TITLE: Borough of Broxbourne Council **Control of Parking Consilidation Order**

SCALE: 1:1,250

Based upon the Ordnance Survey material with the permission of Ordnance Survey on behalf of the Controller of Her Majesty's Stationary Office © Crown copyright. Unauthorised reproduction infringes Crown copyright and may lead to prosecution or civil proceedings. Hertfordshire County Council 100019606, 2005

Plan No: BRX0245 Cheshunt



Hertfordshire County Council, County Hall, Pegs Lane, Hertford SG13 8DQ



Total Restriction Zone

(Can Occur in Conjunction

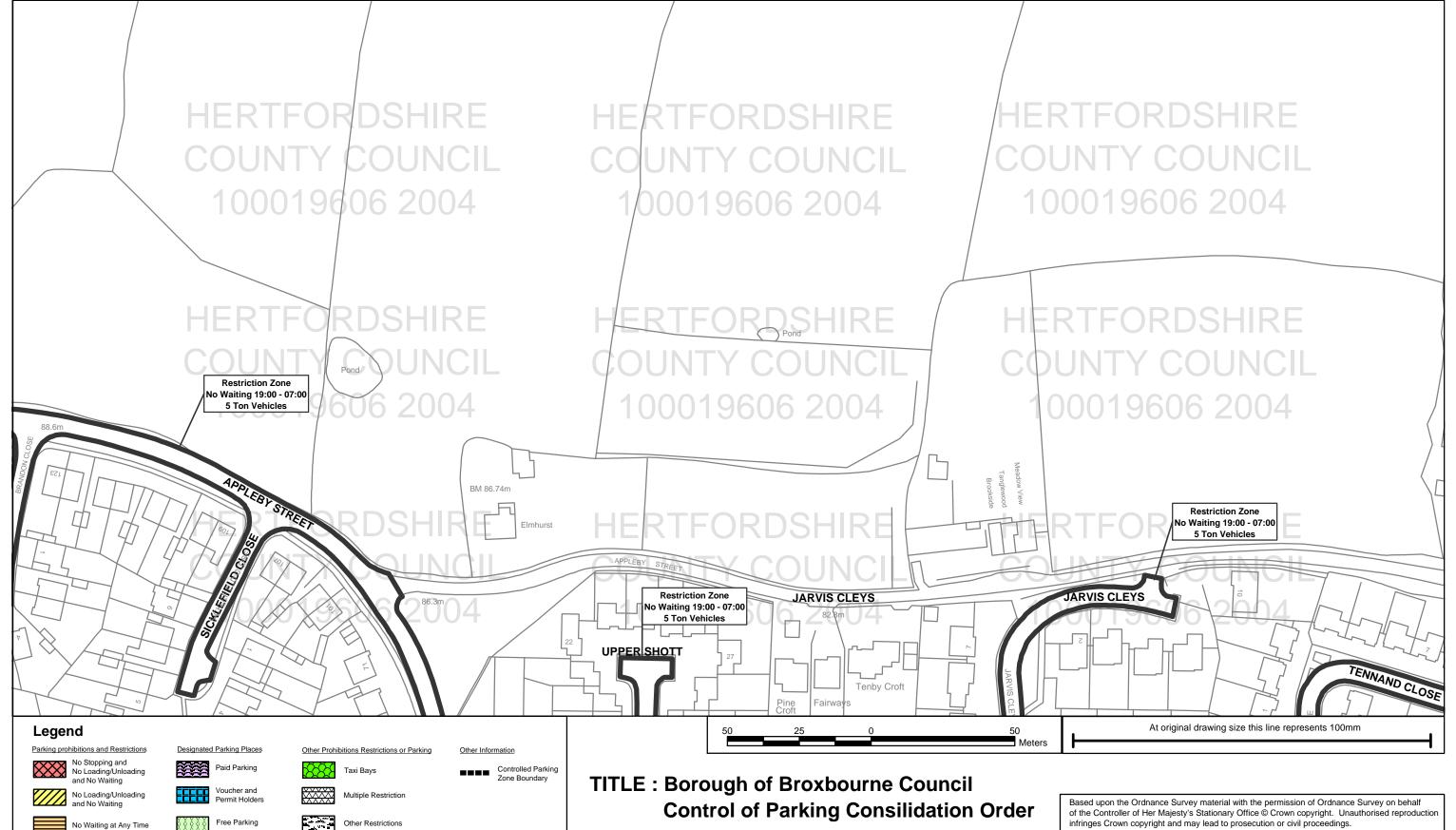
Disabled Parking

Loading Unloading

Restricted Waiting

Borough Of Broxbourne, **Borough Offices, Bishops' College Churchgate Cheshunt** Hertfordshire EN8 9XB

Sheet Revision Number:1 Sheet Active From: 09/05/2005



SCALE: 1:1,250

infringes Crown copyright and may lead to prosecution or civil proceedings. Hertfordshire County Council 100019606, 2005

Plan No: BRX0246 Cheshunt



Hertfordshire County Council, County Hall, Pegs Lane, Hertford SG13 8DQ

Free Parking

Disabled Parking

Loading Unloading

No Waiting at Any Time

Restricted Waiting

Other Restrictions

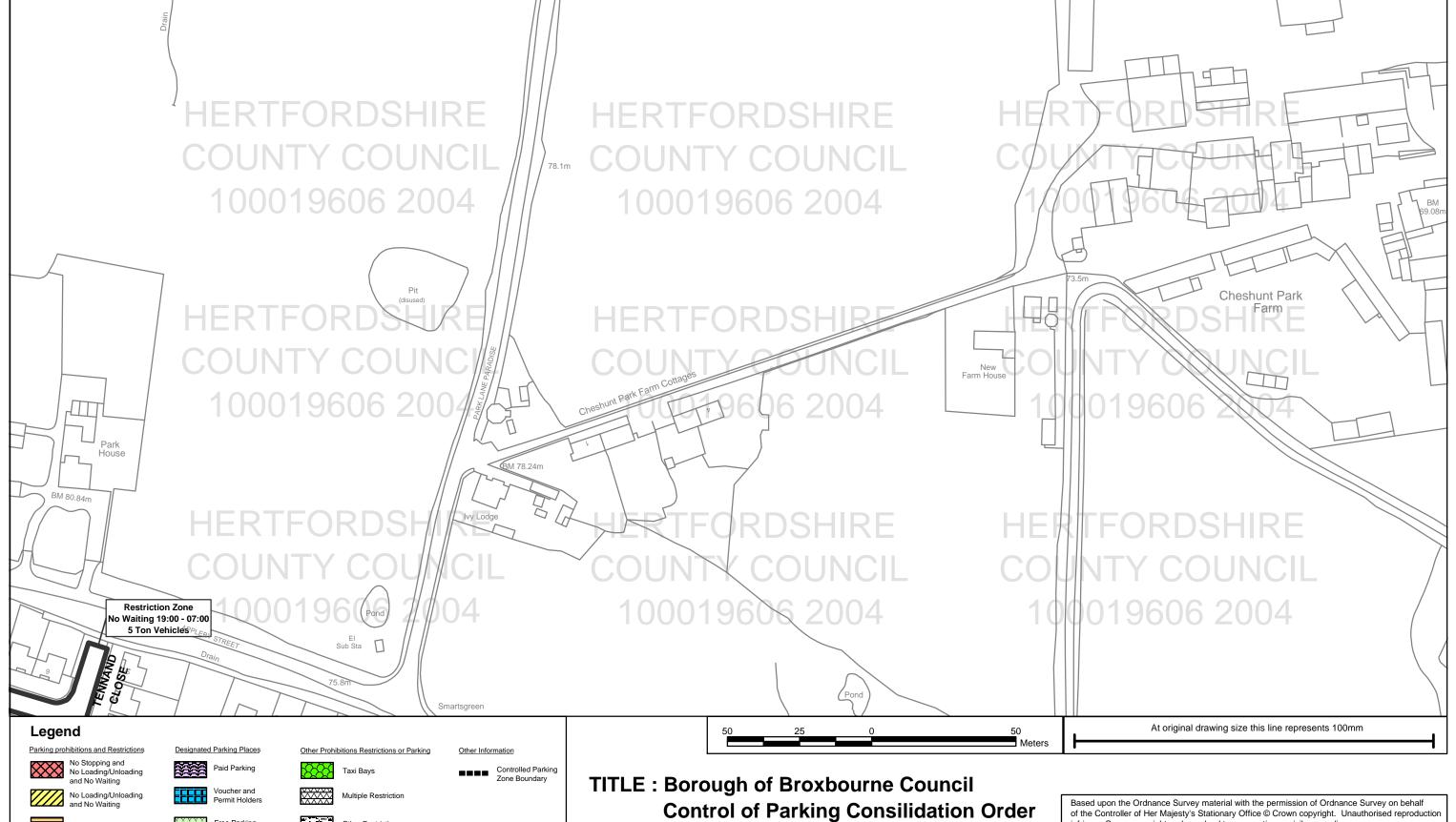
Total Restriction Zone

(Can Occur in Conjunction



Borough Of Broxbourne, **Borough Offices, Bishops' College Churchgate Cheshunt** Hertfordshire EN8 9XB

Sheet Revision Number:1 Sheet Active From: 09/05/2005



SCALE: 1:1,250

Based upon the Ordnance Survey material with the permission of Ordnance Survey on behalf of the Controller of Her Majesty's Stationary Office © Crown copyright. Unauthorised reproduction infringes Crown copyright and may lead to prosecution or civil proceedings. Hertfordshire County Council 100019606, 2005

Plan No: BRX0259 Cheshunt

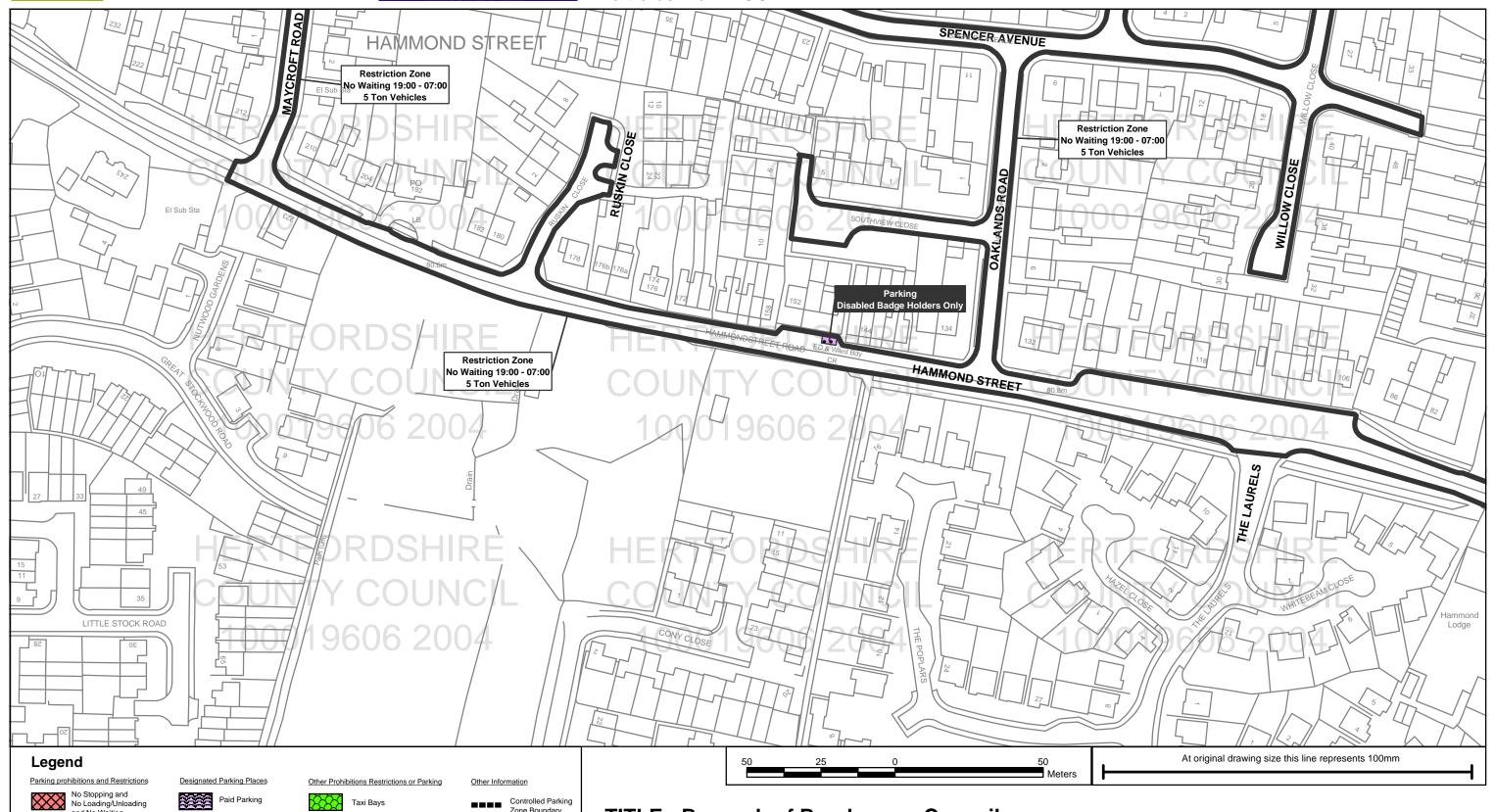


Hertfordshire County Council, County Hall, Pegs Lane, Hertford SG13 8DQ



Borough Of Broxbourne, **Borough Offices, Bishops' College Churchgate Cheshunt** Hertfordshire EN8 9XB

Sheet Revision Number:1 Sheet Active From: 09/05/2005



No Loading/Unloading



No Waiting at Any Time









Loading Unloading





Total Restriction Zone (Can Occur in Conjunction

Other Restrictions

TITLE: Borough of Broxbourne Council **Control of Parking Consilidation Order**

SCALE: 1:1,250

Based upon the Ordnance Survey material with the permission of Ordnance Survey on behalf of the Controller of Her Majesty's Stationary Office © Crown copyright. Unauthorised reproduction infringes Crown copyright and may lead to prosecution or civil proceedings. Hertfordshire County Council 100019606, 2005

Plan No: BRX0260 Cheshunt

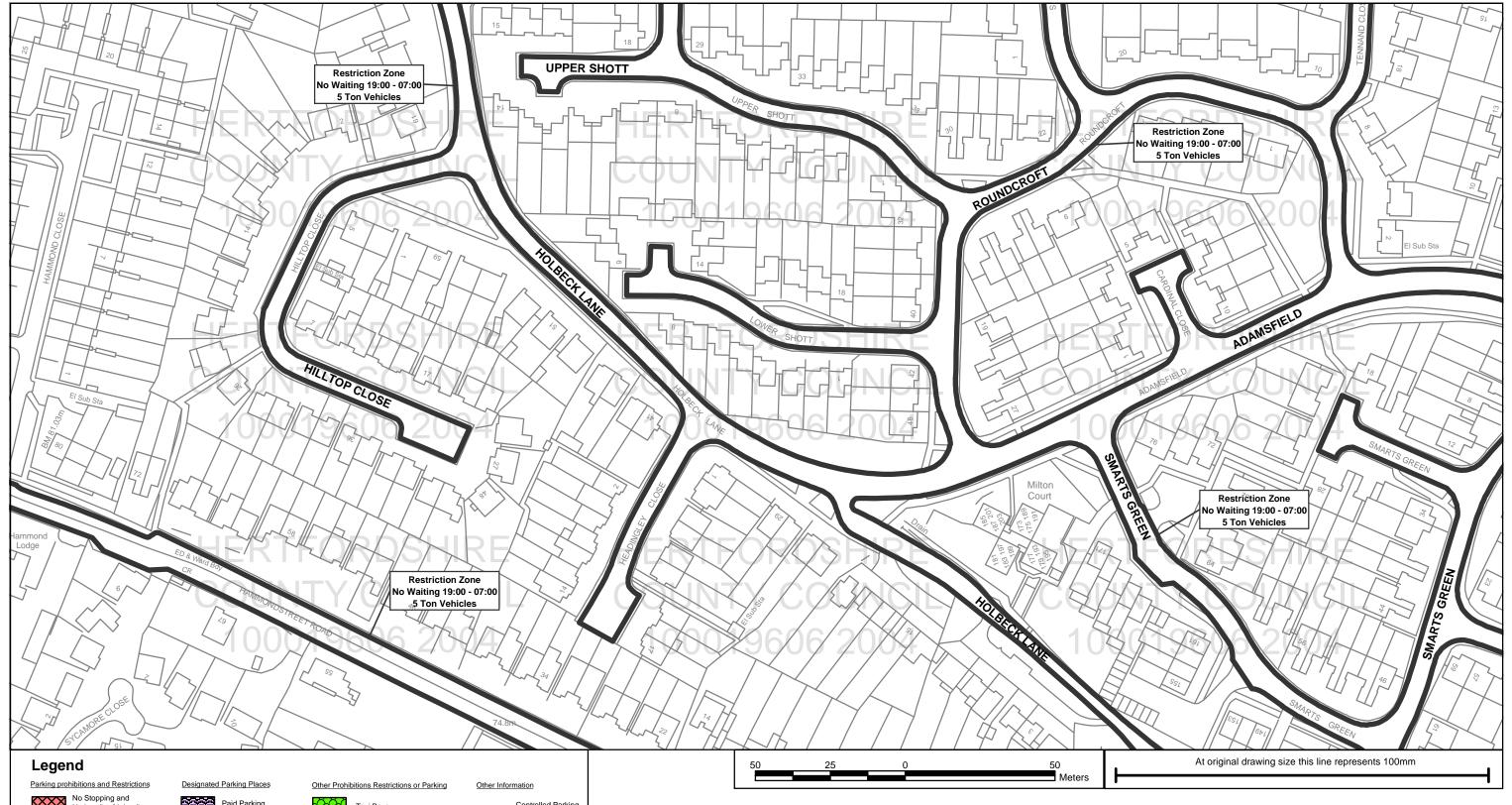


Hertfordshire County Council, County Hall, Pegs Lane, Hertford SG13 8DQ



Borough Of Broxbourne, Borough Offices, Bishops' College Churchgate Cheshunt Hertfordshire EN8 9XB

Sheet Revision Number:1 Sheet Active From: 09/05/2005



No Loadi and No V

No Loading/Unloading and No Waiting

No Waiting at Any Time

Restricted Waiting

Paid Parking

Voucher and Permit Holders

Free Parking

Disabled Parking

Loading Unloading

Controlled Pa

Multiple Restriction

Other Restrictions

Total Restriction Zone
(Can Occur in Conjunction
with Other Restrictions)

SCALE: 1:1,250

TITLE : Borough of Broxbourne Council
Control of Parking Consilidation Order

Based upon the Ordnance Survey material with the permission of Ordnance Survey on behalf of the Controller of Her Majesty's Stationary Office © Crown copyright. Unauthorised reproduction infringes Crown copyright and may lead to prosecution or civil proceedings. Hertfordshire County Council 100019606, 2005

Plan No: BRX0261 Cheshunt



Hertfordshire County Council, County Hall, Pegs Lane, Hertford SG13 8DQ

Free Parking

Disabled Parking

Loading Unloading

No Waiting at Any Time

Restricted Waiting

Other Restrictions

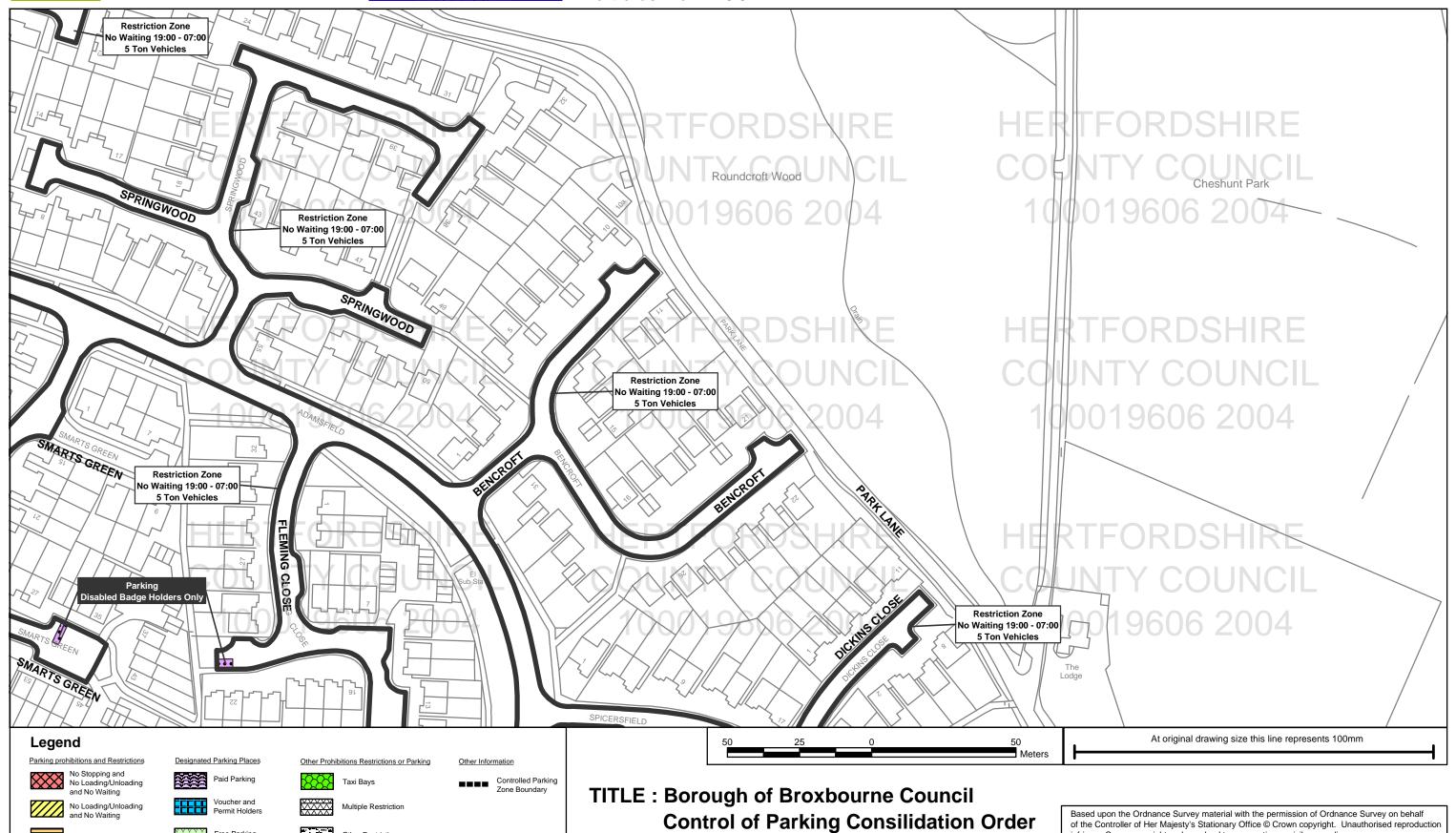
Total Restriction Zone

(Can Occur in Conjunction



Borough Of Broxbourne, **Borough Offices, Bishops' College Churchgate Cheshunt** Hertfordshire EN8 9XB

Sheet Revision Number:1 Sheet Active From: 09/05/2005



SCALE: 1:1,250

All areas over which the provisions of the orders apply are defined by the shaded areas as shown on the following plans plus a contiguous area not indicated on the plans of verge and/or footway between the carriageway edge and the highway boundary. At all times current legislation applies to all areas. The plans in this schedule are basedupon grid references of the Ordnance Survey National Grid defined by the OSGB36 triangulation.

of the Controller of Her Majesty's Stationary Office © Crown copyright. Unauthorised reproduction

infringes Crown copyright and may lead to prosecution or civil proceedings. Hertfordshire County Council 100019606, 2005

Plan No: BRX0264 Cheshunt



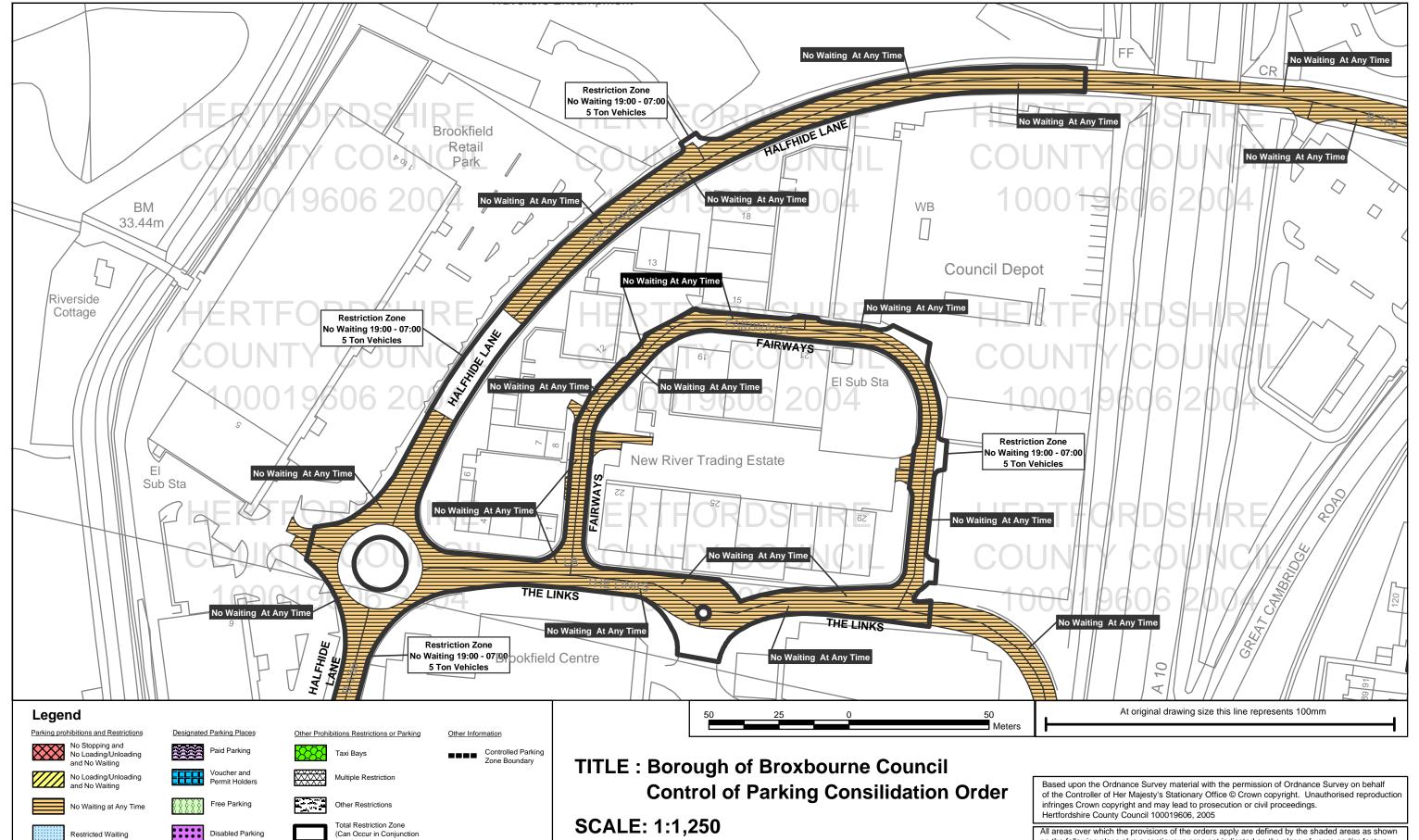
Hertfordshire County Council, County Hall, Pegs Lane, Hertford SG13 8DQ

Loading Unloading



Borough Of Broxbourne, Borough Offices, Bishops' College Churchgate Cheshunt Hertfordshire EN8 9XB

Sheet Revision Number:1 Sheet Active From: 09/05/2005



All areas over which the provisions of the orders apply are defined by the shaded areas as shown on the following plans plus a contiguous area not indicated on the plans of verge and/or footway between the carriageway edge and the highway boundary. At all times current legislation applies to all areas. The plans in this schedule are basedupon grid references of the Ordnance Survey

National Grid defined by the OSGB36 triangulation.

Plan No: BRX0265 Cheshunt



Hertfordshire County Council, County Hall, Pegs Lane, Hertford SG13 8DQ



Borough Of Broxbourne, **Borough Offices, Bishops' College Churchgate Cheshunt** Hertfordshire EN8 9XB

Sheet Revision Number:1 Sheet Active From: 09/05/2005



No Loading/Unloading

No Waiting at Any Time

Restricted Waiting

Paid Parking Voucher and

Loading Unloading





Other Restrictions



(Can Occur in Conjunction

SCALE: 1:1,250

TITLE: Borough of Broxbourne Council **Control of Parking Consilidation Order**

Based upon the Ordnance Survey material with the permission of Ordnance Survey on behalf of the Controller of Her Majesty's Stationary Office © Crown copyright. Unauthorised reproduction infringes Crown copyright and may lead to prosecution or civil proceedings. Hertfordshire County Council 100019606, 2005

Plan No: BRX0275 Cheshunt

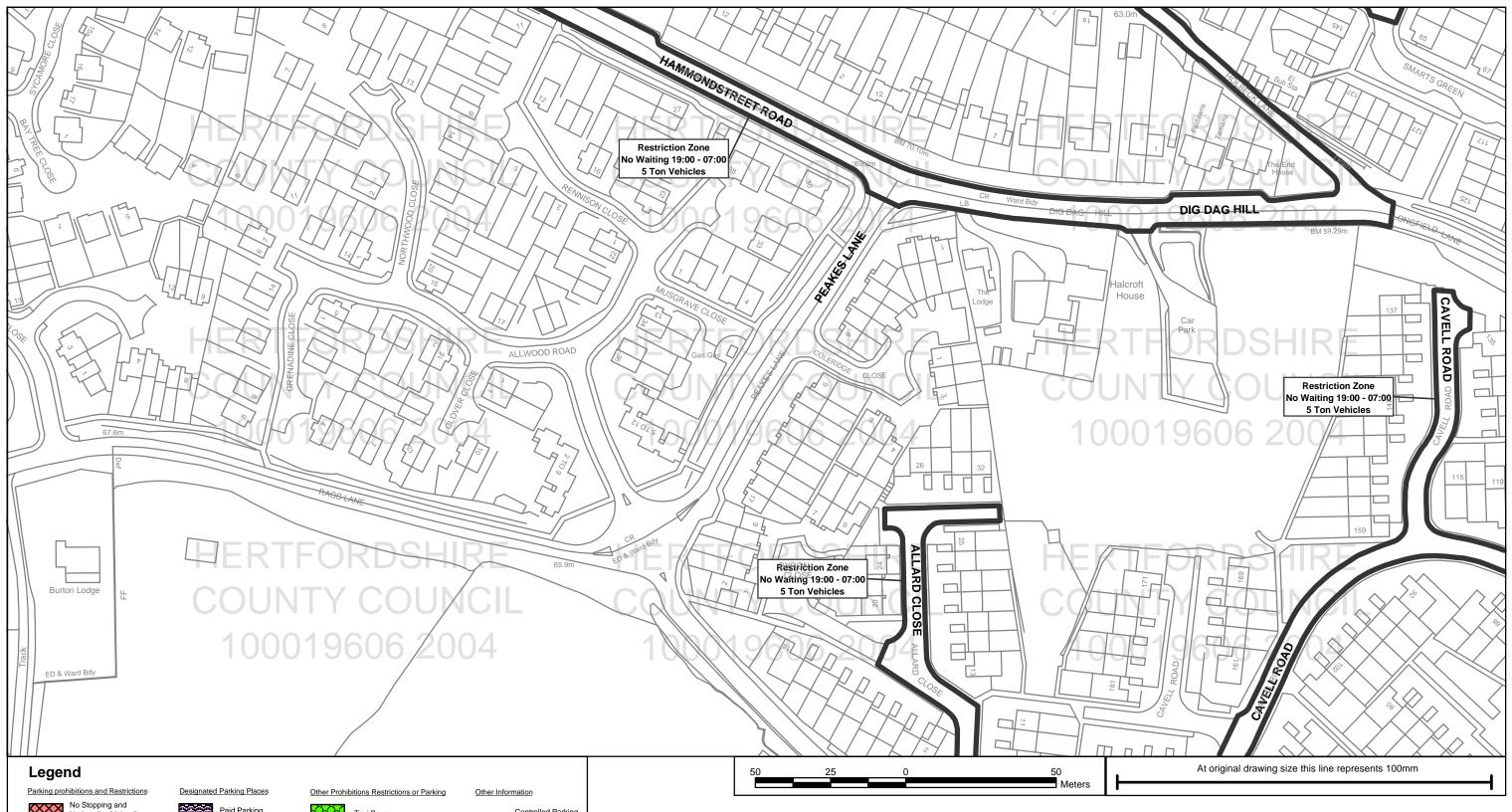


Hertfordshire County Council, County Hall, Pegs Lane, Hertford SG13 8DQ



Borough Of Broxbourne, Borough Offices, Bishops' College Churchgate Cheshunt Hertfordshire EN8 9XB

Sheet Revision Number:1 Sheet Active From: 09/05/2005



No Stopping and No Loading/Unload and No Waiting

No Loading/Unloading and No Waiting

No Waiting at Any Time

Restricted Waiting

Paid Parking

Voucher and Permit Holders

Free Parking

Disabled Parking

Loading Unloading

xi Bays

I. B. arkara

Multiple

Other Restrictions

Tota (Ca

Total Restriction Zone
(Can Occur in Conjunction
with Other Restrictions)

TITLE : Borough of Broxbourne Council
Control of Parking Consilidation Order

SCALE: 1:1,250

Based upon the Ordnance Survey material with the permission of Ordnance Survey on behalf of the Controller of Her Majesty's Stationary Office © Crown copyright. Unauthorised reproduction infringes Crown copyright and may lead to prosecution or civil proceedings. Hertfordshire County Council 100019606, 2005

Plan No: BRX0276 Cheshunt

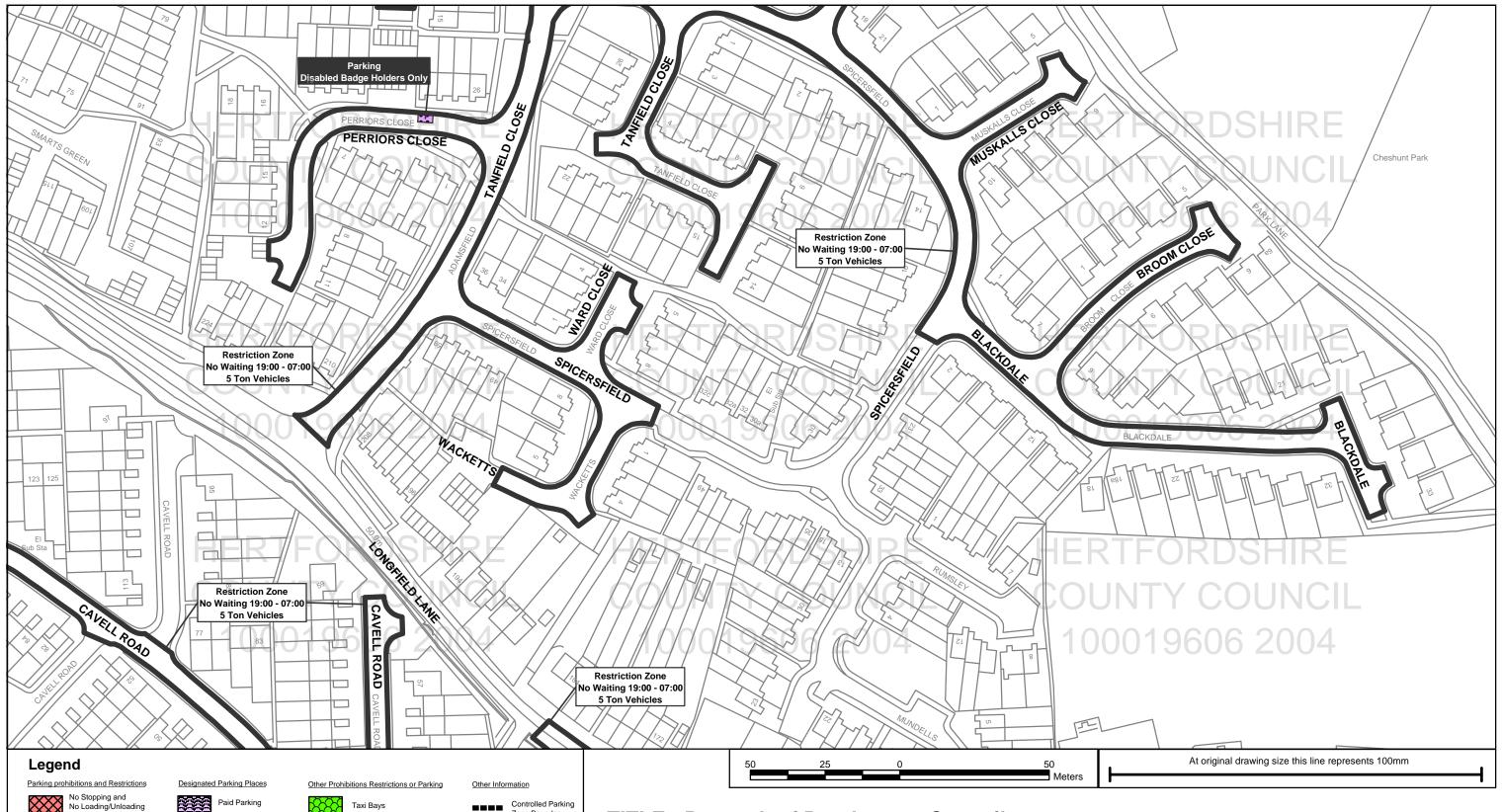


Hertfordshire County Council, County Hall, Pegs Lane, Hertford SG13 8DQ



Borough Of Broxbourne, **Borough Offices, Bishops' College Churchgate Cheshunt** Hertfordshire EN8 9XB

Sheet Revision Number:1 Sheet Active From: 09/05/2005



No Loading/Unloading

No Waiting at Any Time Restricted Waiting

Voucher and Permit Holders

Free Parking

Disabled Parking

Loading Unloading

Other Restrictions Total Restriction Zone

(Can Occur in Conjunction

TITLE: Borough of Broxbourne Council **Control of Parking Consilidation Order**

SCALE: 1:1,250

Based upon the Ordnance Survey material with the permission of Ordnance Survey on behalf of the Controller of Her Majesty's Stationary Office © Crown copyright. Unauthorised reproduction infringes Crown copyright and may lead to prosecution or civil proceedings. Hertfordshire County Council 100019606, 2005

Plan No: BRX0279 Cheshunt

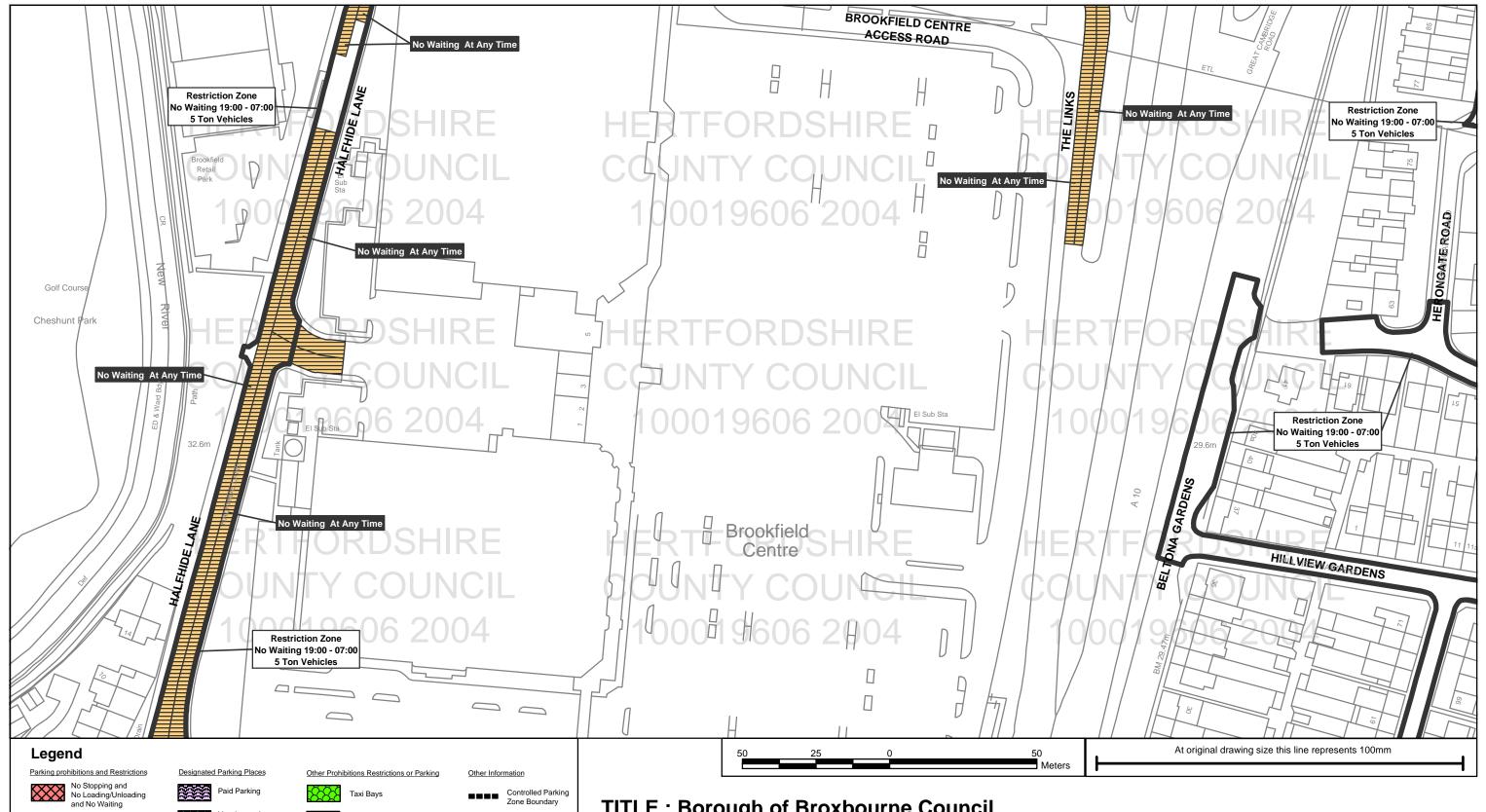


Hertfordshire County Council, County Hall, Pegs Lane, Hertford SG13 8DQ



Borough Of Broxbourne, **Borough Offices, Bishops' College Churchgate Cheshunt** Hertfordshire EN8 9XB

Sheet Revision Number:1 Sheet Active From: 09/05/2005



No Waiting at Any Time

Restricted Waiting

No Loading/Unloading

Voucher and

Free Parking

Disabled Parking

Loading Unloading

Total Restriction Zone (Can Occur in Conjunction

Other Restrictions

TITLE: Borough of Broxbourne Council **Control of Parking Consilidation Order**

SCALE: 1:1,250

Based upon the Ordnance Survey material with the permission of Ordnance Survey on behalf of the Controller of Her Majesty's Stationary Office © Crown copyright. Unauthorised reproduction infringes Crown copyright and may lead to prosecution or civil proceedings. Hertfordshire County Council 100019606, 2005

Plan No: BRX0280 Cheshunt

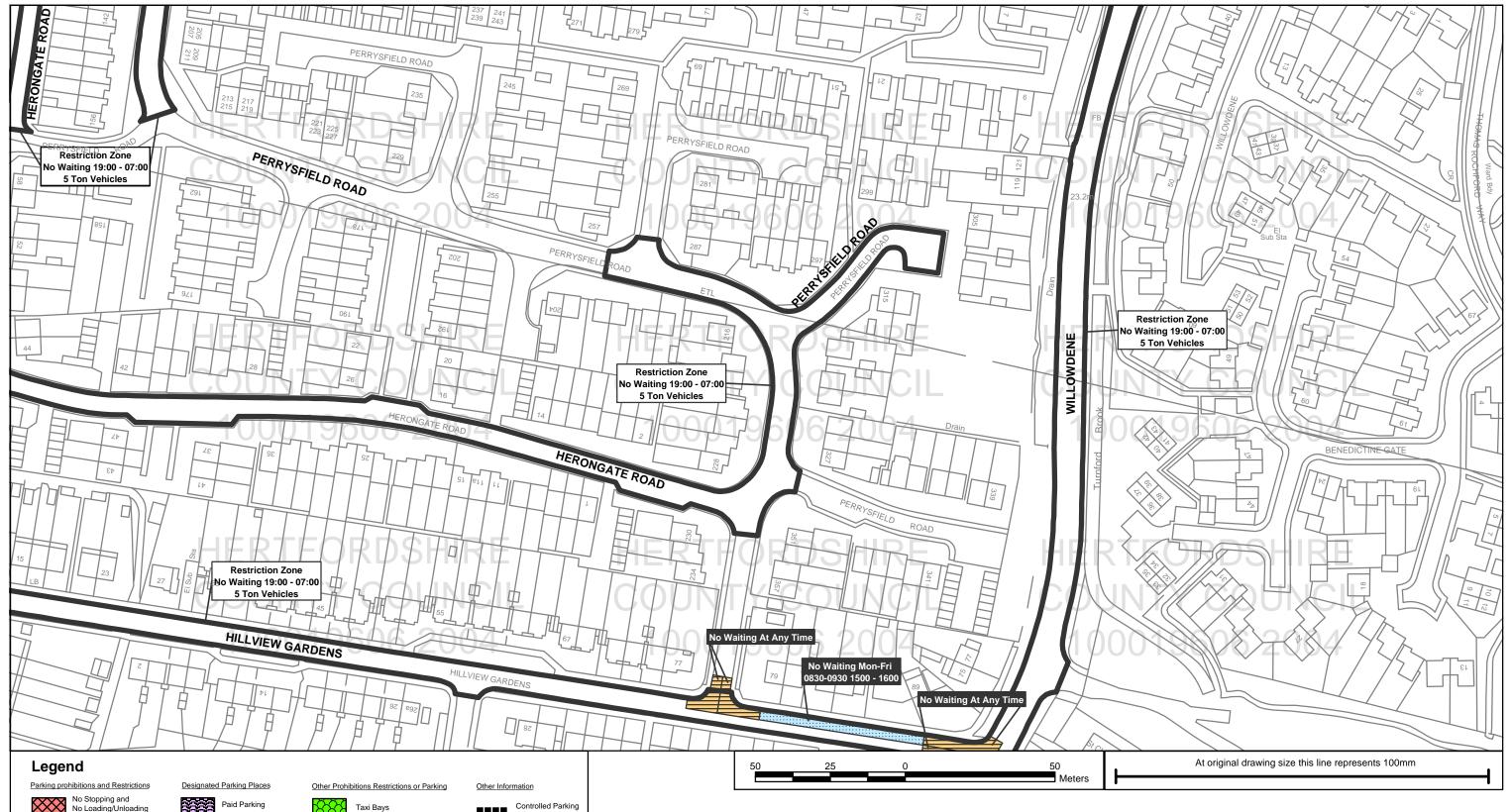


Hertfordshire County Council, County Hall, Pegs Lane, Hertford SG13 8DQ



Borough Of Broxbourne, **Borough Offices, Bishops' College Churchgate Cheshunt** Hertfordshire EN8 9XB

Sheet Revision Number:1 Sheet Active From: 09/05/2005



No Loading/Unloading

No Waiting at Any Time

Restricted Waiting

Voucher and

Other Restrictions

Free Parking

Disabled Parking

Loading Unloading

Total Restriction Zone (Can Occur in Conjunction with Other Restrictions)

SCALE: 1:1,250

TITLE: Borough of Broxbourne Council **Control of Parking Consilidation Order**

Based upon the Ordnance Survey material with the permission of Ordnance Survey on behalf of the Controller of Her Majesty's Stationary Office © Crown copyright. Unauthorised reproduction infringes Crown copyright and may lead to prosecution or civil proceedings. Hertfordshire County Council 100019606, 2005

Plan No: BRX0289 Cheshunt

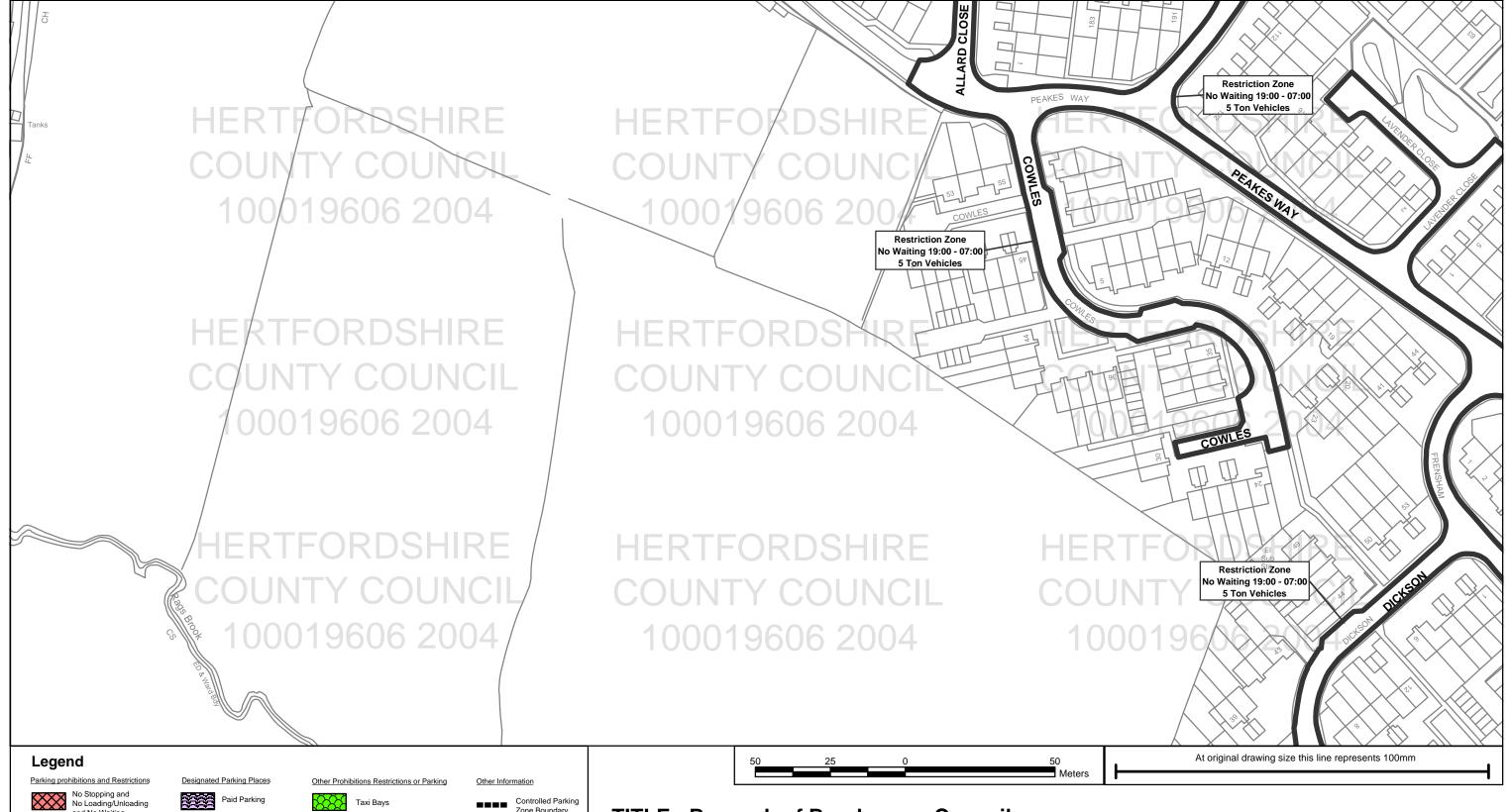


Hertfordshire County Council, County Hall, Pegs Lane, Hertford SG13 8DQ



Borough Of Broxbourne, **Borough Offices, Bishops' College Churchgate Cheshunt** Hertfordshire EN8 9XB

Sheet Revision Number:1 Sheet Active From: 09/05/2005



No Loading/Unloading

lo Waiting at Any Time

Restricted Waiting

Voucher and Permit Holders

Free Parking

Disabled Parking

Loading Unloading

Total Restriction Zone

Other Restrictions (Can Occur in Conjunction **TITLE:** Borough of Broxbourne Council **Control of Parking Consilidation Order**

SCALE: 1:1,250

Based upon the Ordnance Survey material with the permission of Ordnance Survey on behalf of the Controller of Her Majesty's Stationary Office © Crown copyright. Unauthorised reproduction infringes Crown copyright and may lead to prosecution or civil proceedings. Hertfordshire County Council 100019606, 2005

Plan No: BRX0290 Cheshunt



Hertfordshire County Council, County Hall, Pegs Lane, Hertford SG13 8DQ



Total Restriction Zone

with Other Restrictions)

(Can Occur in Conjunction

Disabled Parking

Loading Unloading

Restricted Waiting

Borough Of Broxbourne, Borough Offices, Bishops' College Churchgate Cheshunt Hertfordshire EN8 9XB

Sheet Revision Number:1 Sheet Active From: 09/05/2005

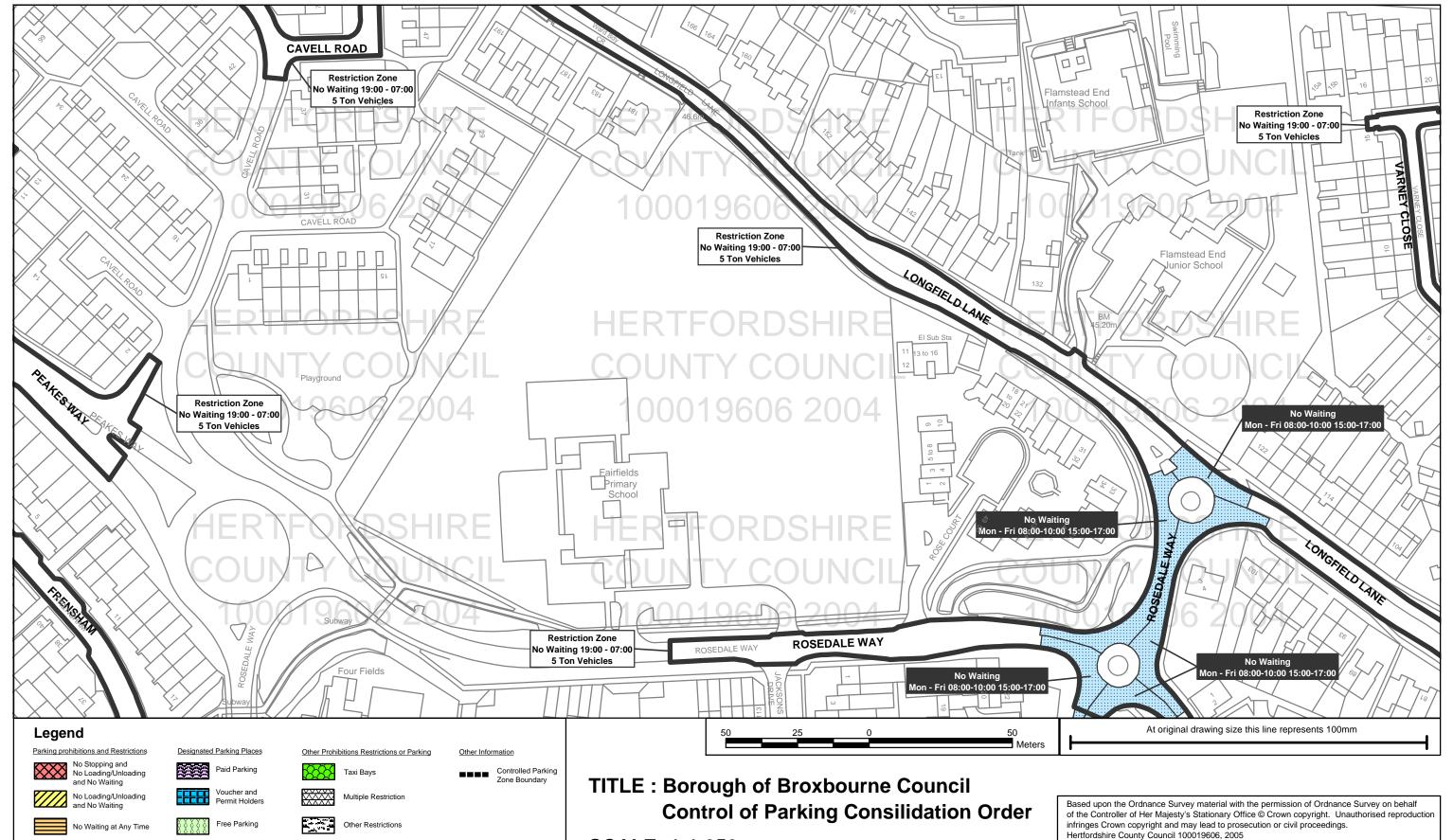
All areas over which the provisions of the orders apply are defined by the shaded areas as shown

on the following plans plus a contiguous area not indicated on the plans of verge and/or footway

all areas. The plans in this schedule are basedupon grid references of the Ordnance Survey

National Grid defined by the OSGB36 triangulation.

between the carriageway edge and the highway boundary. At all times current legislation applies to



SCALE: 1:1,250

Plan No: BRX0291 Cheshunt



Hertfordshire County Council, County Hall, Pegs Lane, Hertford SG13 8DQ

Free Parking

Disabled Parking

Loading Unloading

No Waiting at Any Time

Restricted Waiting

Other Restrictions

Total Restriction Zone

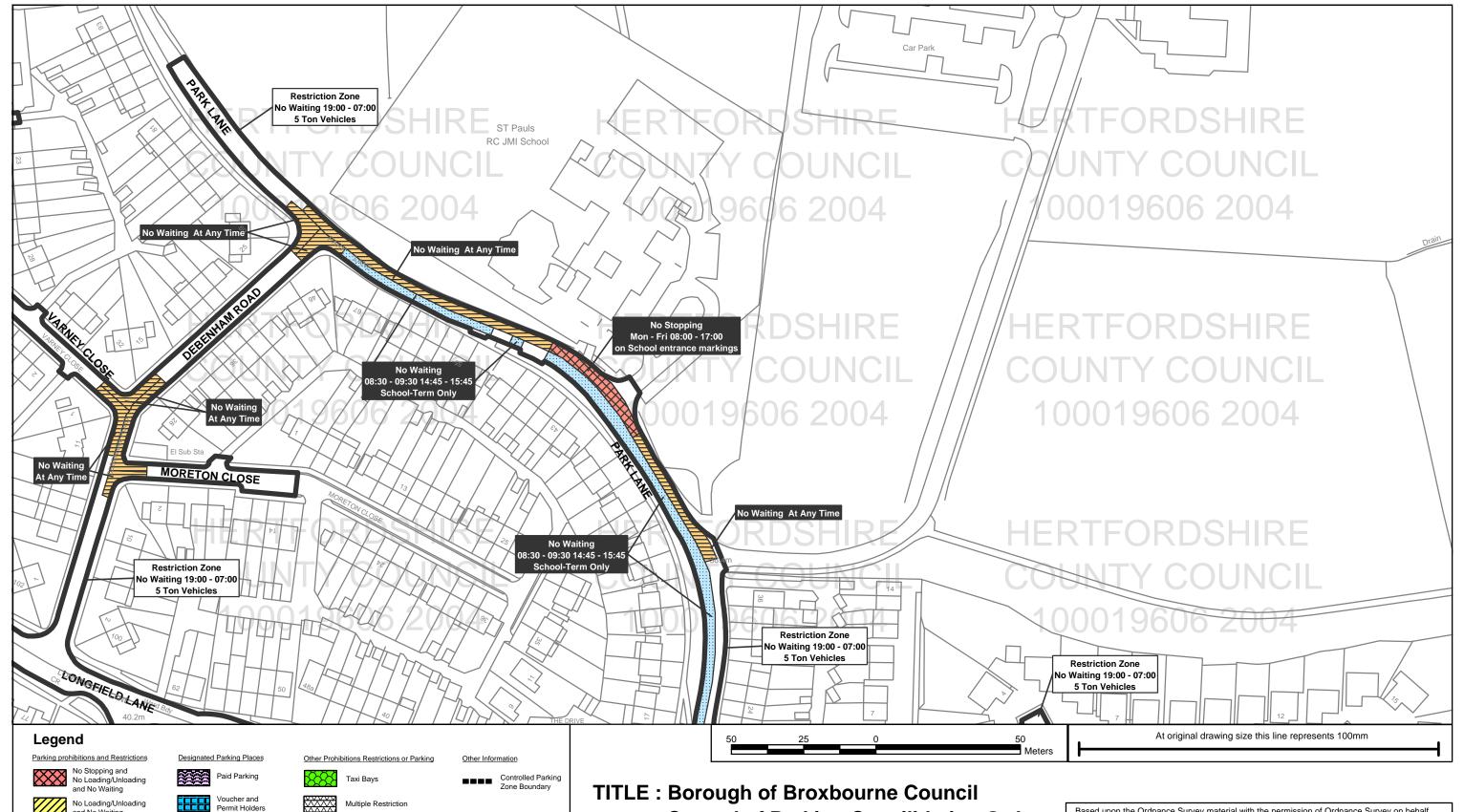
with Other Restrictions)

(Can Occur in Conjunction



Borough Of Broxbourne, Borough Offices, Bishops' College Churchgate Cheshunt Hertfordshire EN8 9XB

Sheet Revision Number:1 Sheet Active From: 09/05/2005



Control of Parking Consilidation Order

SCALE: 1:1,250

Based upon the Ordnance Survey material with the permission of Ordnance Survey on behalf of the Controller of Her Majesty's Stationary Office © Crown copyright. Unauthorised reproduction infringes Crown copyright and may lead to prosecution or civil proceedings. Hertfordshire County Council 100019606, 2005

Plan No: BRX0292 Cheshunt

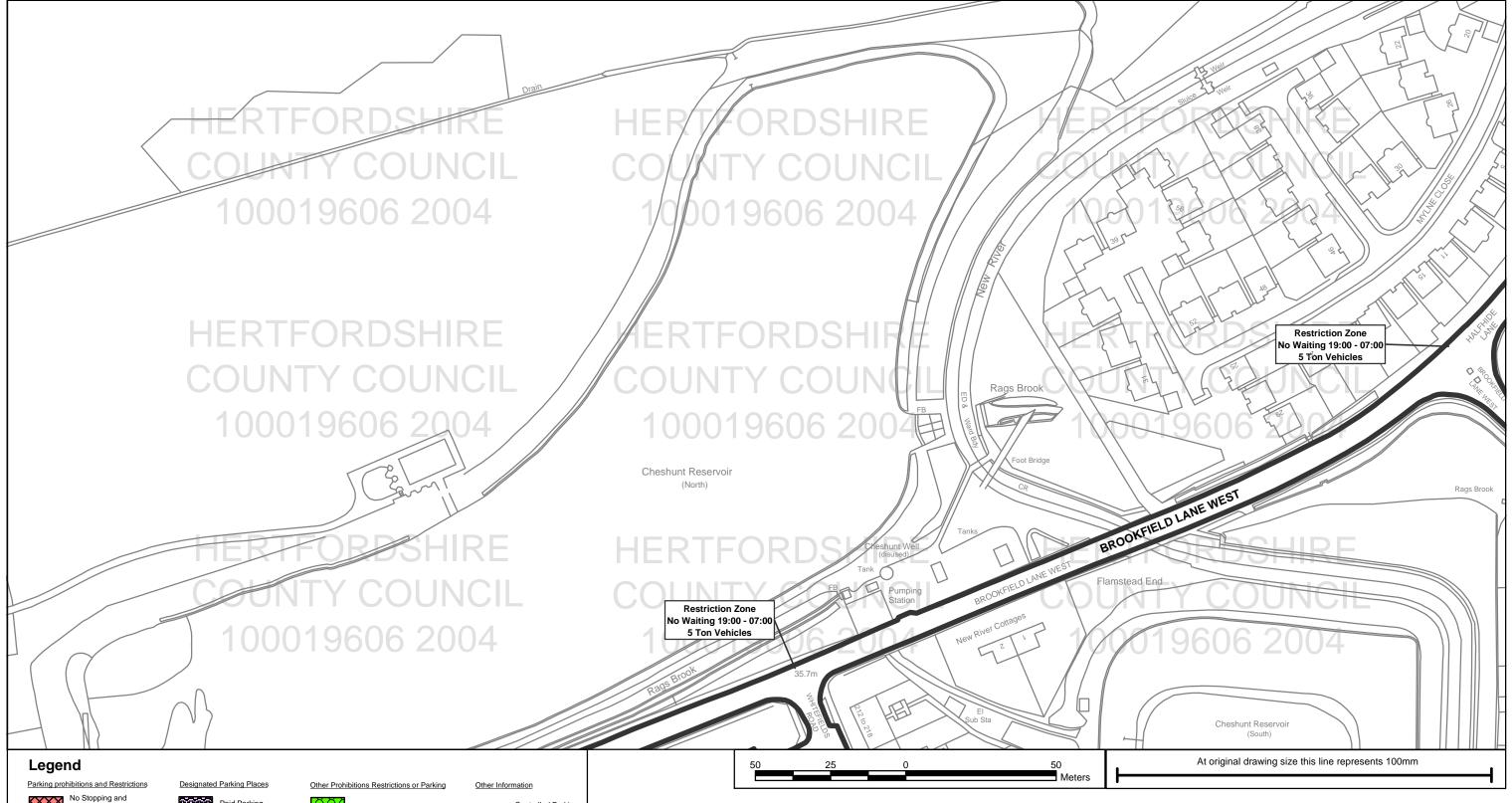


Hertfordshire County Council, County Hall, Pegs Lane, Hertford SG13 8DQ



Borough Of Broxbourne, **Borough Offices, Bishops' College Churchgate Cheshunt** Hertfordshire EN8 9XB

Sheet Revision Number:1 Sheet Active From: 09/05/2005



No Loading/Unloading

No Loading/Unloading

No Waiting at Any Time

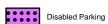
Restricted Waiting

Paid Parking

Voucher and Permit Holders



Free Parking







Total Restriction Zone (Can Occur in Conjunction

Other Restrictions

SCALE: 1:1,250

TITLE: Borough of Broxbourne Council **Control of Parking Consilidation Order**

Based upon the Ordnance Survey material with the permission of Ordnance Survey on behalf of the Controller of Her Majesty's Stationary Office © Crown copyright. Unauthorised reproduction infringes Crown copyright and may lead to prosecution or civil proceedings. Hertfordshire County Council 100019606, 2005

Plan No: BRX0293 Cheshunt

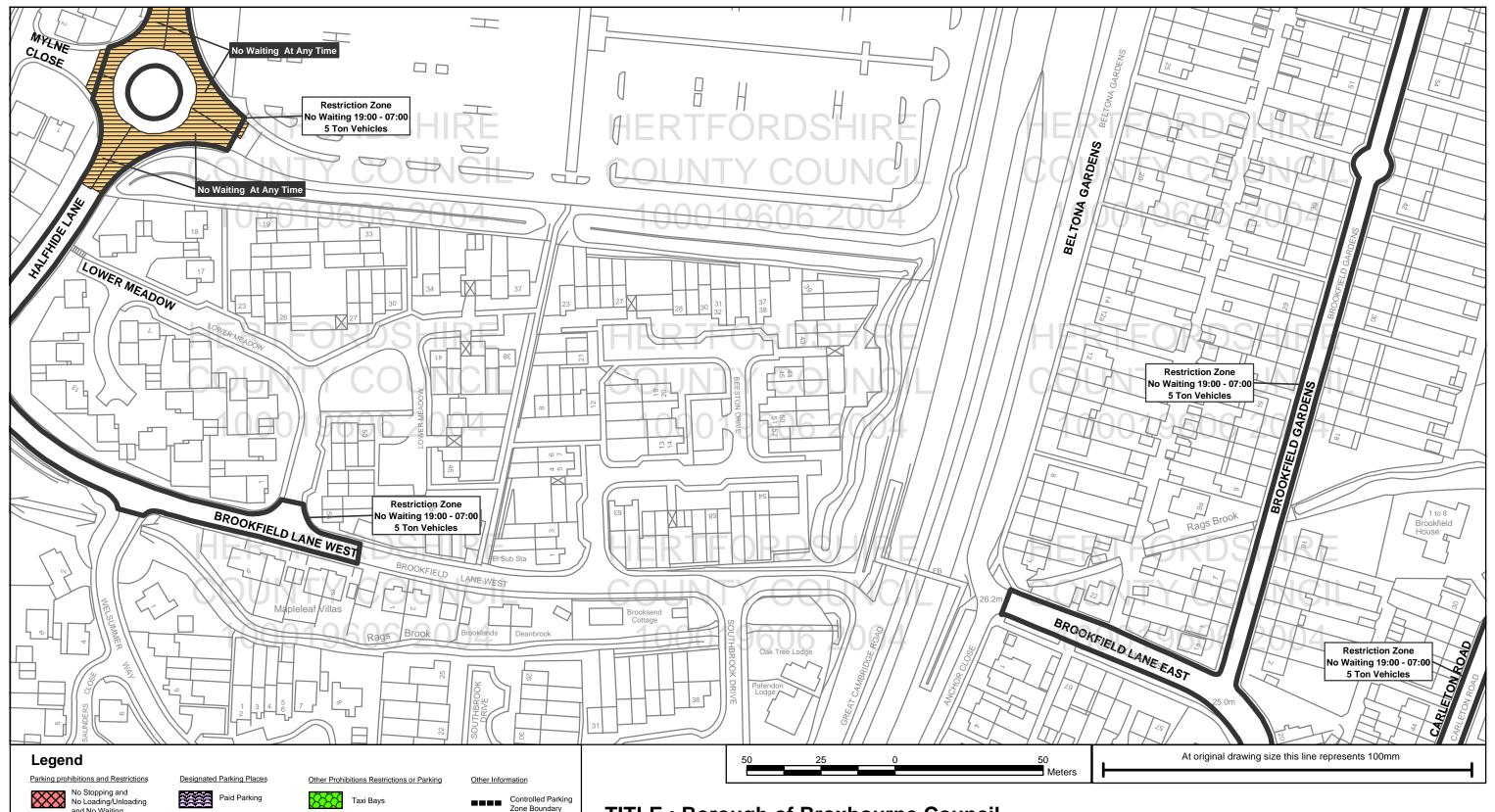


Hertfordshire County Council, County Hall, Pegs Lane, Hertford SG13 8DQ



Borough Of Broxbourne, **Borough Offices, Bishops' College Churchgate Cheshunt** Hertfordshire EN8 9XB

Sheet Revision Number:1 Sheet Active From: 09/05/2005



No Waiting at Any Time

Restricted Waiting

No Loading/Unloading

Voucher and

Total Restriction Zone

(Can Occur in Conjunction

Other Restrictions

Free Parking

Disabled Parking

Loading Unloading

TITLE: Borough of Broxbourne Council **Control of Parking Consilidation Order**

SCALE: 1:1,250

Based upon the Ordnance Survey material with the permission of Ordnance Survey on behalf of the Controller of Her Majesty's Stationary Office © Crown copyright. Unauthorised reproduction infringes Crown copyright and may lead to prosecution or civil proceedings. Hertfordshire County Council 100019606, 2005

Plan No: BRX0294 Cheshunt

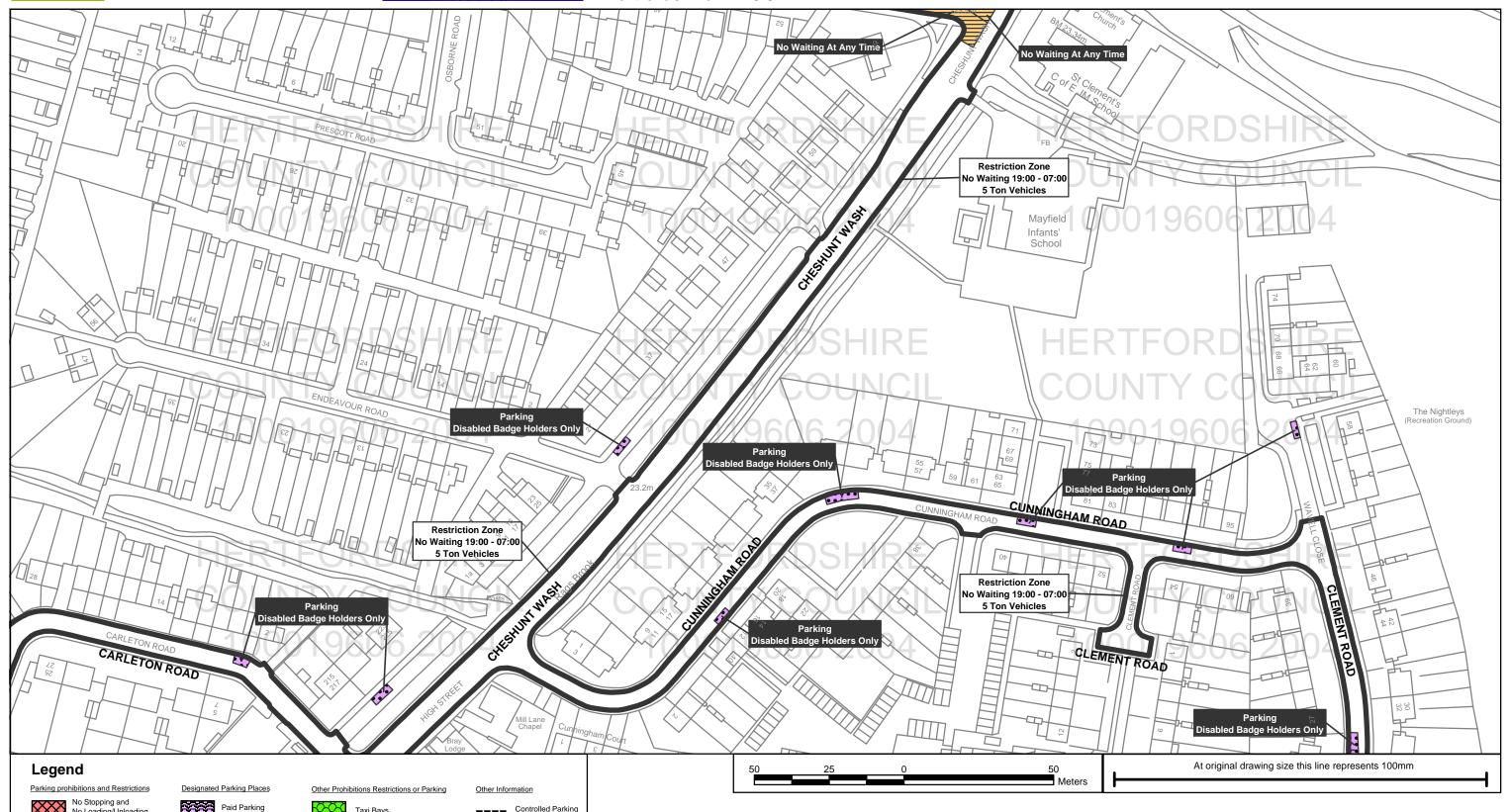


Hertfordshire County Council, County Hall, Pegs Lane, Hertford SG13 8DQ



Borough Of Broxbourne, **Borough Offices, Bishops' College Churchgate Cheshunt** Hertfordshire EN8 9XB

Sheet Revision Number:1 Sheet Active From: 09/05/2005



No Loading/Unloading

No Waiting at Any Time

Restricted Waiting

Paid Parking

Voucher and

Other Restrictions

Free Parking

Loading Unloading

Disabled Parking

(Can Occur in Conjunction

TITLE: Borough of Broxbourne Council **Control of Parking Consilidation Order**

SCALE: 1:1,250

Based upon the Ordnance Survey material with the permission of Ordnance Survey on behalf of the Controller of Her Majesty's Stationary Office © Crown copyright. Unauthorised reproduction infringes Crown copyright and may lead to prosecution or civil proceedings. Hertfordshire County Council 100019606, 2005

Plan No: BRX0303 Cheshunt

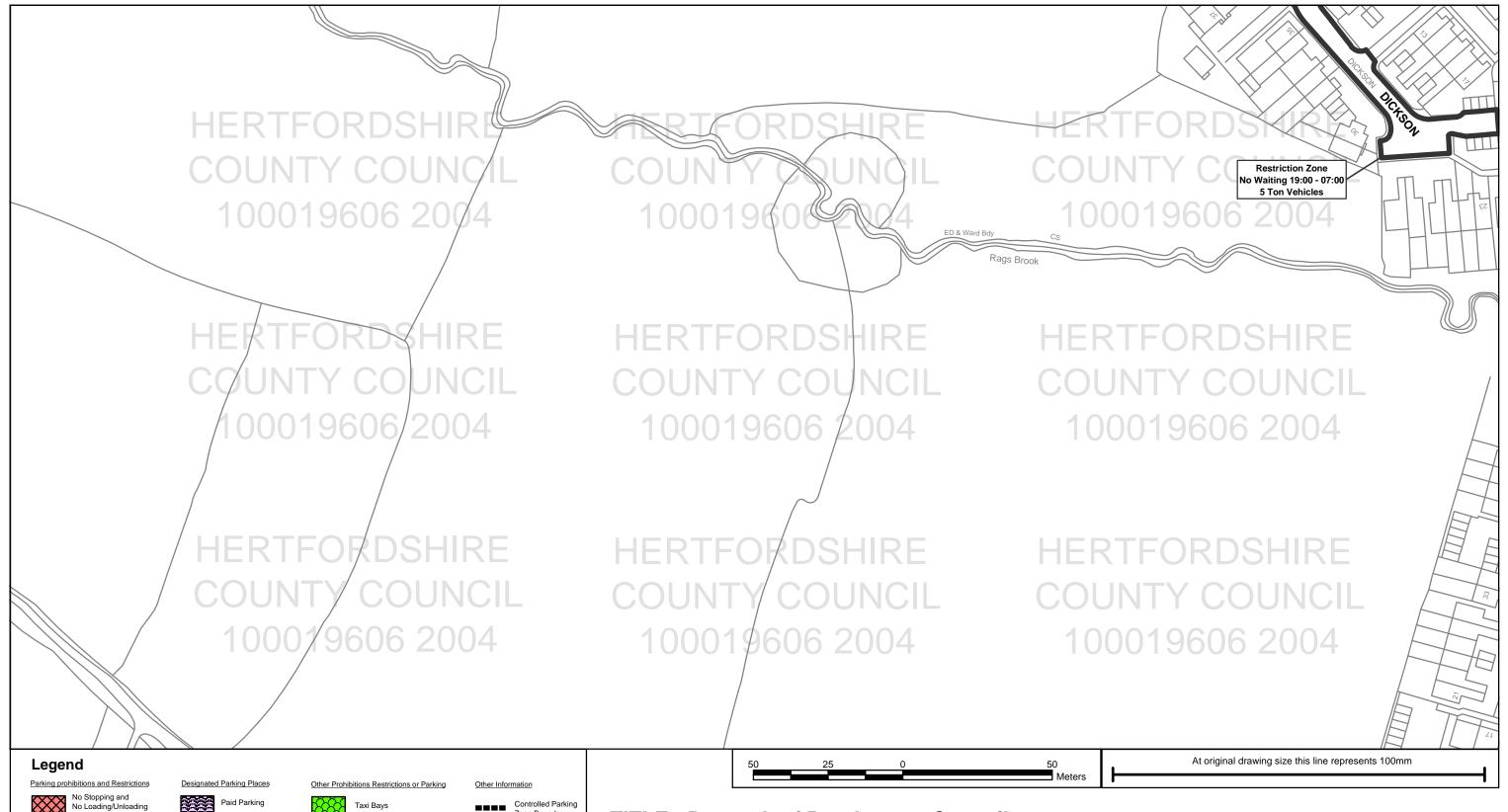


Hertfordshire County Council, County Hall, Pegs Lane, Hertford SG13 8DQ



Borough Of Broxbourne, **Borough Offices, Bishops' College Churchgate Cheshunt** Hertfordshire EN8 9XB

Sheet Revision Number:1 Sheet Active From: 09/05/2005



and No Waiting

No Loading/Unloading

No Waiting at Any Time

Restricted Waiting

Paid Parking

Loading Unloading

Multiple Restriction

Voucher and Permit Holders Free Parking

Other Restrictions

Disabled Parking

Total Restriction Zone

(Can Occur in Conjunction

TITLE: Borough of Broxbourne Council **Control of Parking Consilidation Order**

SCALE: 1:1,250

Based upon the Ordnance Survey material with the permission of Ordnance Survey on behalf of the Controller of Her Majesty's Stationary Office © Crown copyright. Unauthorised reproduction infringes Crown copyright and may lead to prosecution or civil proceedings. Hertfordshire County Council 100019606, 2005

Plan No: BRX0304 Cheshunt

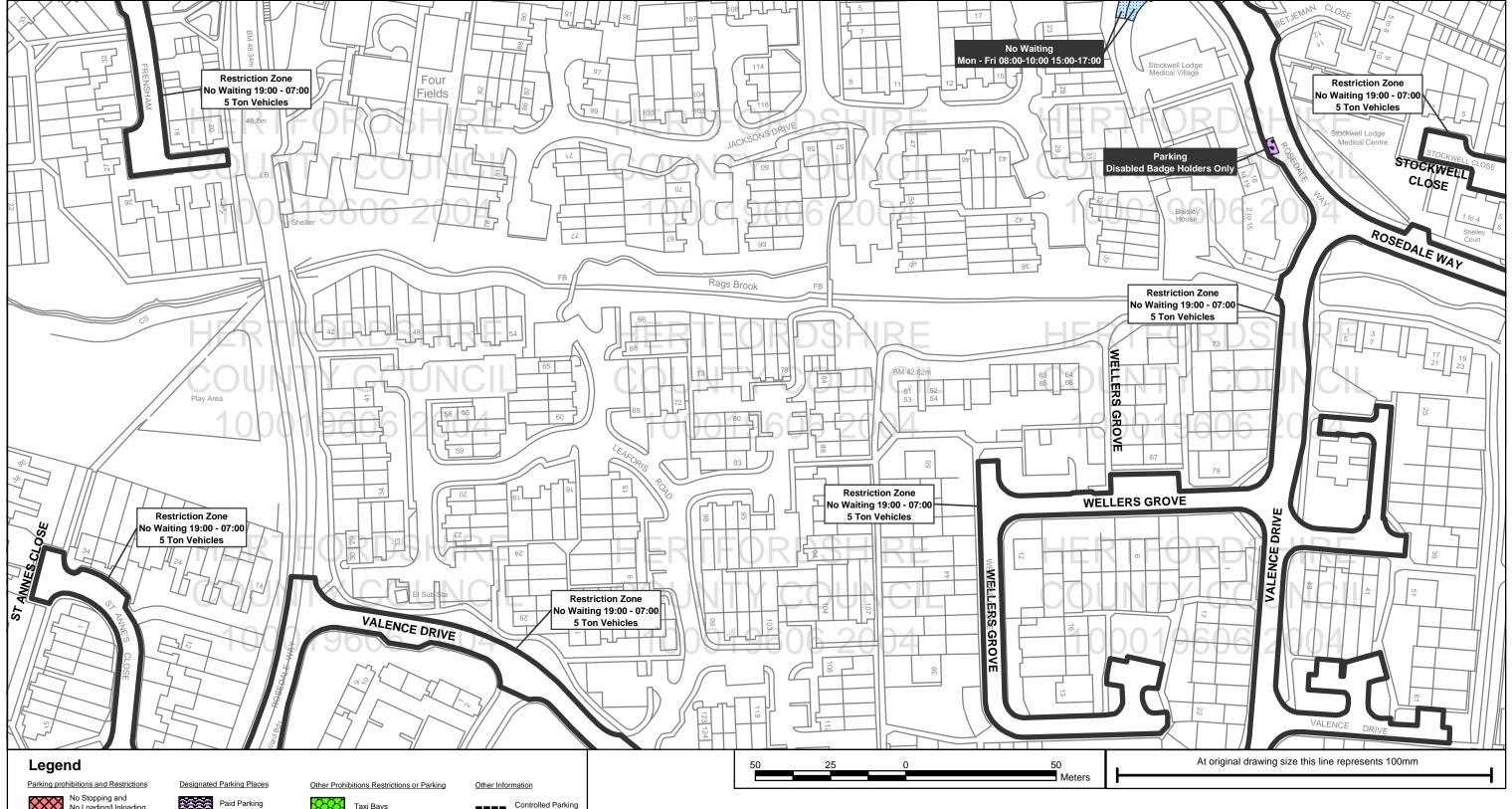


Hertfordshire County Council, County Hall, Pegs Lane, Hertford SG13 8DQ



Borough Of Broxbourne, **Borough Offices, Bishops' College Churchgate Cheshunt** Hertfordshire EN8 9XB

Sheet Revision Number:1 Sheet Active From: 09/05/2005



No Loading/Unloading

No Waiting at Any Time

Restricted Waiting

Paid Parking Voucher and

Total Restriction Zone

with Other Restrictions)

(Can Occur in Conjunction



Other Restrictions



Free Parking





TITLE: Borough of Broxbourne Council **Control of Parking Consilidation Order**

SCALE: 1:1,250

Based upon the Ordnance Survey material with the permission of Ordnance Survey on behalf of the Controller of Her Majesty's Stationary Office © Crown copyright. Unauthorised reproduction infringes Crown copyright and may lead to prosecution or civil proceedings. Hertfordshire County Council 100019606, 2005

Plan No: BRX0305 Cheshunt

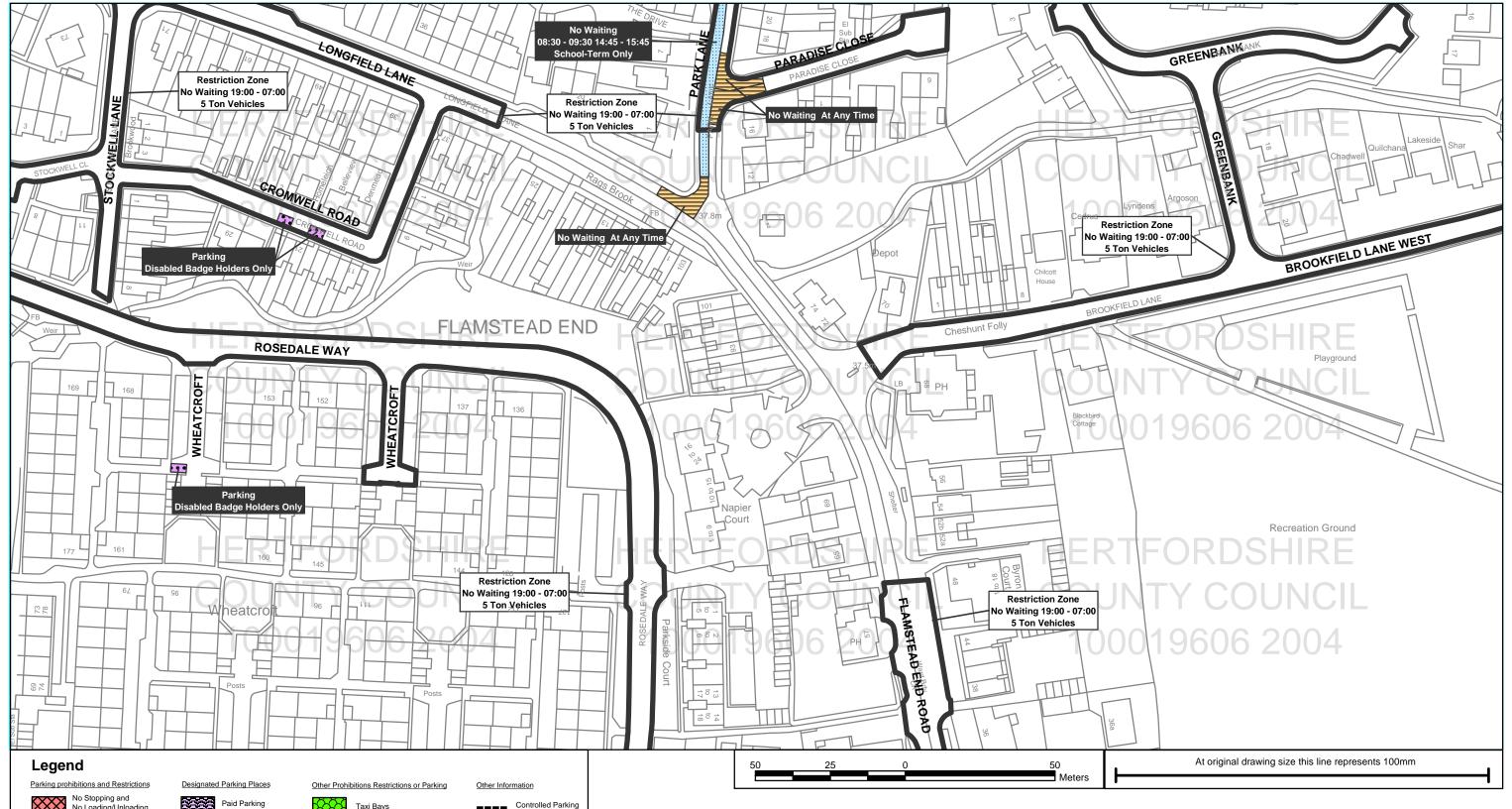


Hertfordshire County Council, County Hall, Pegs Lane, Hertford SG13 8DQ



Borough Of Broxbourne, **Borough Offices, Bishops' College Churchgate Cheshunt** Hertfordshire EN8 9XB

Sheet Revision Number:1 Sheet Active From: 09/05/2005



No Loading/Unloading and No Waiting



No Loading/Unloading



No Waiting at Any Time













Loading Unloading



Total Restriction Zone (Can Occur in Conjunction with Other Restrictions)

Other Restrictions

TITLE: Borough of Broxbourne Council **Control of Parking Consilidation Order**

SCALE: 1:1,250

Based upon the Ordnance Survey material with the permission of Ordnance Survey on behalf of the Controller of Her Majesty's Stationary Office © Crown copyright. Unauthorised reproduction infringes Crown copyright and may lead to prosecution or civil proceedings. Hertfordshire County Council 100019606, 2005

Plan No: BRX0306 Cheshunt



Hertfordshire County Council, County Hall, Pegs Lane, Hertford SG13 8DQ



Borough Of Broxbourne, **Borough Offices, Bishops' College Churchgate Cheshunt** Hertfordshire EN8 9XB

Sheet Revision Number:1 Sheet Active From: 09/05/2005



No Waiting at Any Time

No Loading/Unloading

Restricted Waiting

Voucher and

Other Restrictions

Free Parking

Loading Unloading

Disabled Parking

Total Restriction Zone with Other Restrictions)

(Can Occur in Conjunction

TITLE: Borough of Broxbourne Council **Control of Parking Consilidation Order**

SCALE: 1:1,250

Based upon the Ordnance Survey material with the permission of Ordnance Survey on behalf of the Controller of Her Majesty's Stationary Office © Crown copyright. Unauthorised reproduction infringes Crown copyright and may lead to prosecution or civil proceedings. Hertfordshire County Council 100019606, 2005

Plan No: BRX0307 Cheshunt

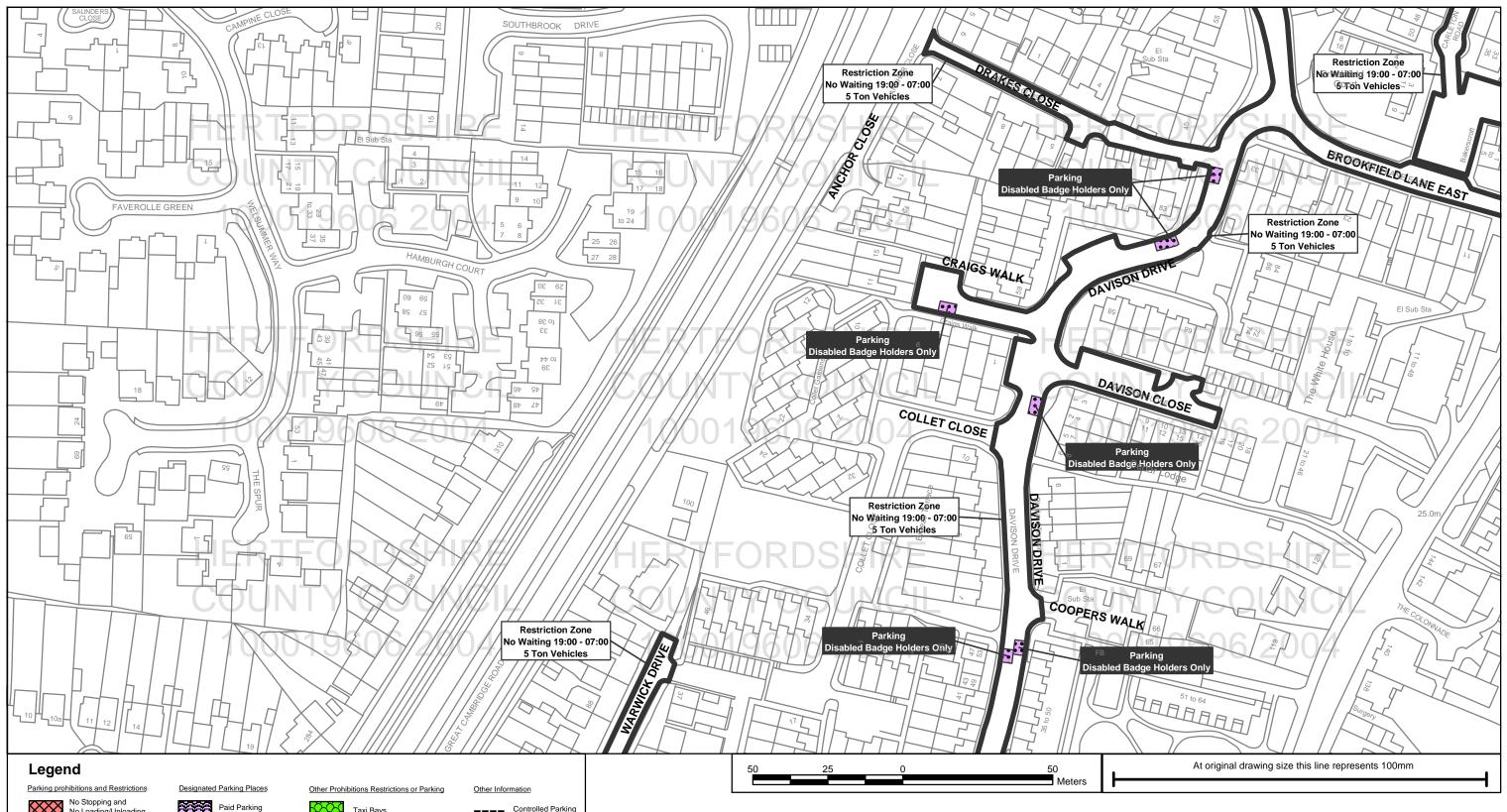


Hertfordshire County Council, County Hall, Pegs Lane, Hertford SG13 8DQ



Borough Of Broxbourne, **Borough Offices, Bishops' College Churchgate Cheshunt** Hertfordshire EN8 9XB

Sheet Revision Number:1 Sheet Active From: 09/05/2005



No Loading/Unloading

No Waiting at Any Time

Restricted Waiting

Paid Parking

Voucher and

Free Parking

Disabled Parking

Loading Unloading

Total Restriction Zone

Other Restrictions (Can Occur in Conjunction with Other Restrictions)

TITLE: Borough of Broxbourne Council **Control of Parking Consilidation Order**

SCALE: 1:1,250

Based upon the Ordnance Survey material with the permission of Ordnance Survey on behalf of the Controller of Her Majesty's Stationary Office © Crown copyright. Unauthorised reproduction infringes Crown copyright and may lead to prosecution or civil proceedings. Hertfordshire County Council 100019606, 2005

Plan No: BRX0308 Cheshunt

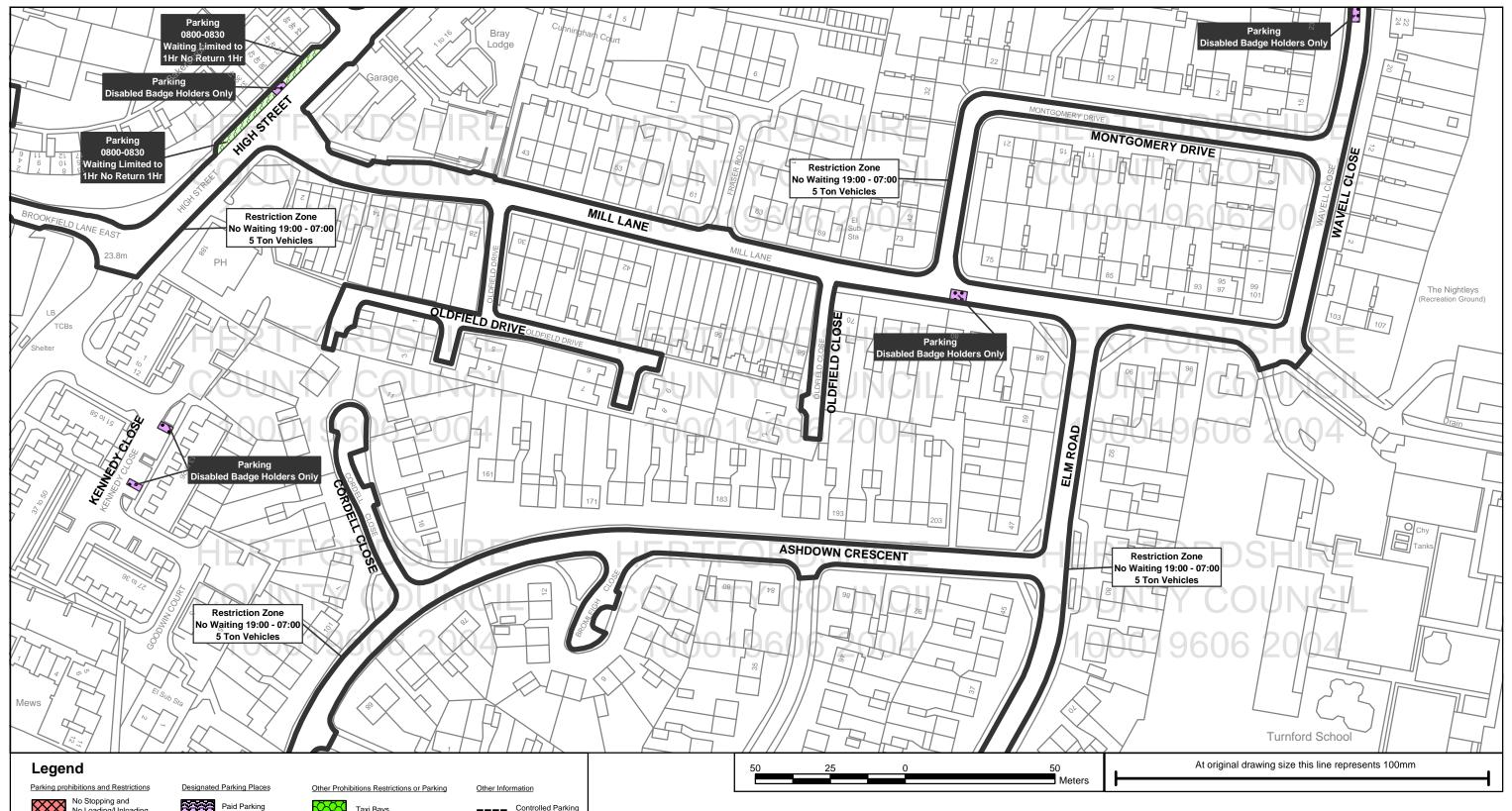


Hertfordshire County Council, County Hall, Pegs Lane, Hertford SG13 8DQ



Borough Of Broxbourne, **Borough Offices, Bishops' College Churchgate Cheshunt** Hertfordshire EN8 9XB

Sheet Revision Number:1 Sheet Active From: 09/05/2005



No Loading/Unloading

No Waiting at Any Time

Restricted Waiting

Paid Parking

Voucher and

Free Parking

Disabled Parking Loading Unloading

Total Restriction Zone

Other Restrictions

(Can Occur in Conjunction

TITLE: Borough of Broxbourne Council **Control of Parking Consilidation Order**

SCALE: 1:1,250

Based upon the Ordnance Survey material with the permission of Ordnance Survey on behalf of the Controller of Her Majesty's Stationary Office © Crown copyright. Unauthorised reproduction infringes Crown copyright and may lead to prosecution or civil proceedings. Hertfordshire County Council 100019606, 2005

Plan No: BRX0317 Cheshunt

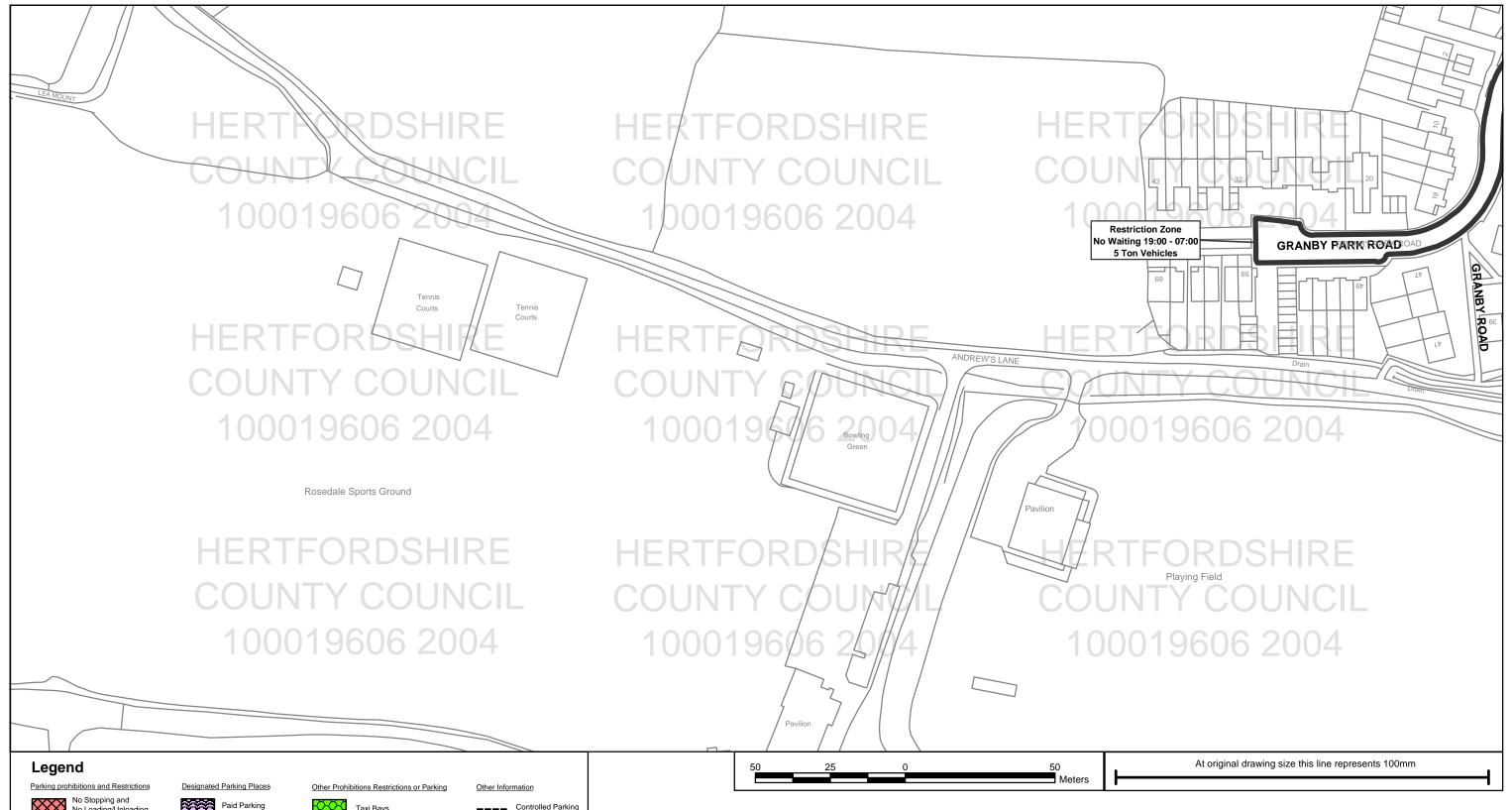


Hertfordshire County Council, County Hall, Pegs Lane, Hertford SG13 8DQ

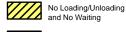


Borough Of Broxbourne, **Borough Offices, Bishops' College Churchgate Cheshunt** Hertfordshire EN8 9XB

Sheet Revision Number:1 Sheet Active From: 09/05/2005



No Loading/Unloading and No Waiting



No Waiting at Any Time









Multiple Restriction



Other Restrictions





Total Restriction Zone (Can Occur in Conjunction

TITLE: Borough of Broxbourne Council **Control of Parking Consilidation Order**

SCALE: 1:1,250

Based upon the Ordnance Survey material with the permission of Ordnance Survey on behalf of the Controller of Her Majesty's Stationary Office © Crown copyright. Unauthorised reproduction infringes Crown copyright and may lead to prosecution or civil proceedings. Hertfordshire County Council 100019606, 2005

Plan No: BRX0318 Cheshunt

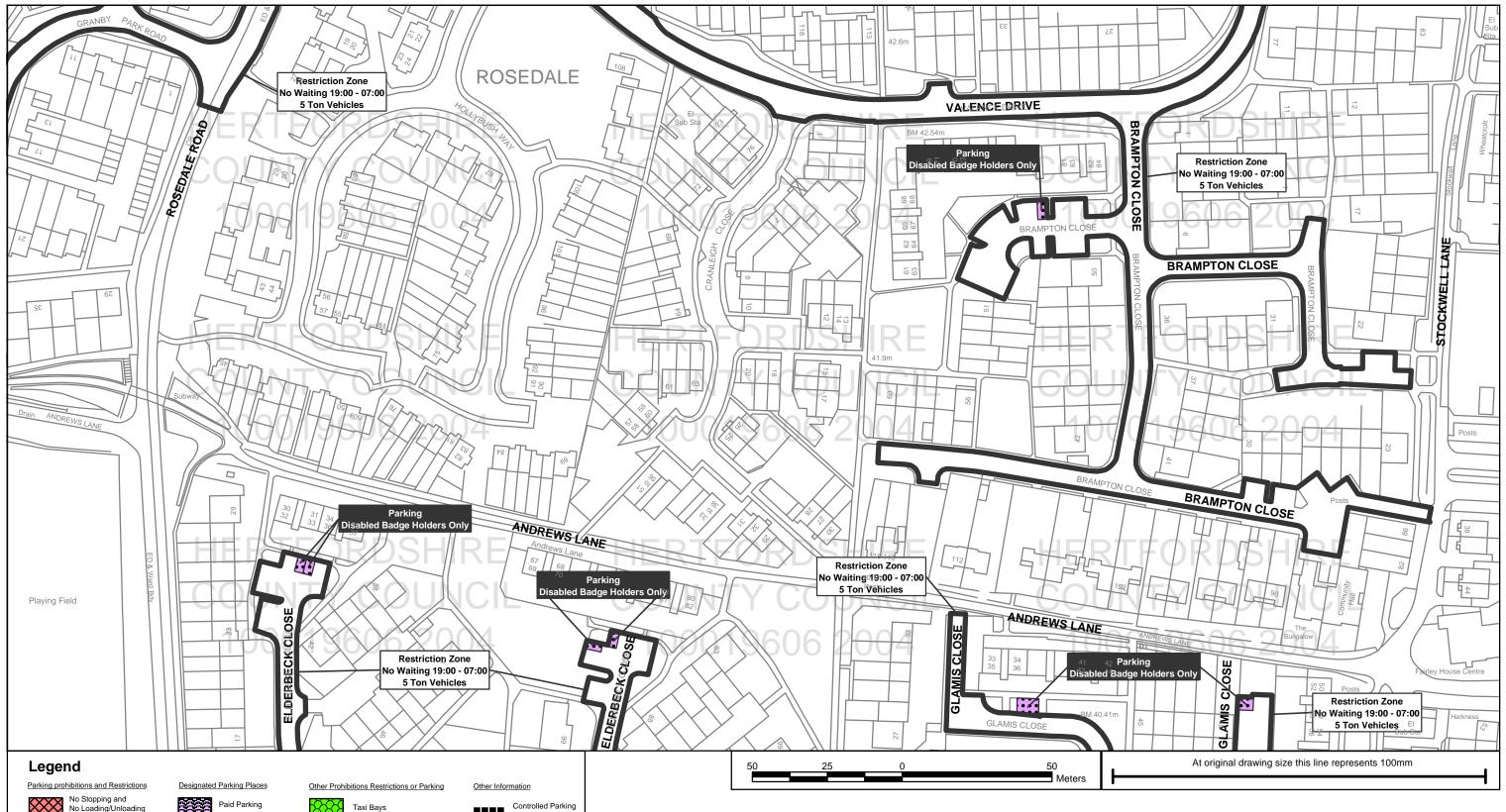


Hertfordshire County Council, County Hall, Pegs Lane, Hertford SG13 8DQ



Borough Of Broxbourne, **Borough Offices, Bishops' College Churchgate Cheshunt** Hertfordshire EN8 9XB

Sheet Revision Number:1 Sheet Active From: 09/05/2005



No Loading/Unloading

No Waiting at Any Time

Restricted Waiting

Voucher and

Disabled Parking

Loading Unloading

Free Parking

Other Restrictions

(Can Occur in Conjunction

TITLE: Borough of Broxbourne Council **Control of Parking Consilidation Order**

SCALE: 1:1,250

Based upon the Ordnance Survey material with the permission of Ordnance Survey on behalf of the Controller of Her Majesty's Stationary Office © Crown copyright. Unauthorised reproduction infringes Crown copyright and may lead to prosecution or civil proceedings. Hertfordshire County Council 100019606, 2005

Plan No: BRX0319 Cheshunt



Hertfordshire County Council, County Hall, Pegs Lane, Hertford SG13 8DQ



Total Restriction Zone

with Other Restrictions)

(Can Occur in Conjunction

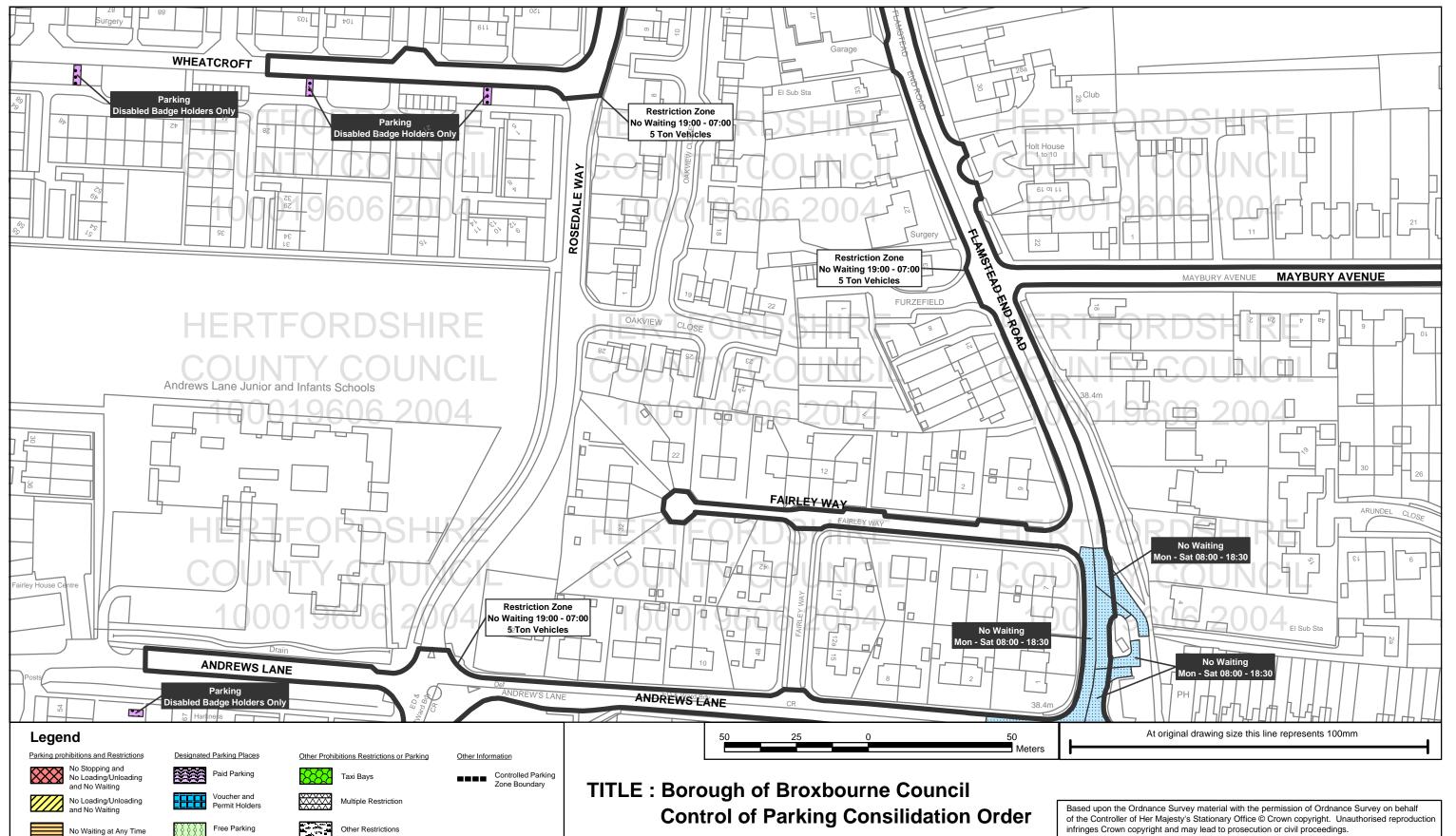
Disabled Parking

Loading Unloading

Restricted Waiting

Borough Of Broxbourne, Borough Offices, Bishops' College Churchgate Cheshunt Hertfordshire EN8 9XB

Sheet Revision Number:1 Sheet Active From: 09/05/2005



SCALE: 1:1,250

of the Controller of Her Majesty's Stationary Office © Crown copyright. Unauthorised reproduction infringes Crown copyright and may lead to prosecution or civil proceedings.

Hertfordshire County Council 100019606, 2005

All areas over which the provisions of the orders apply are defined by the shaded areas as shown

Plan No: BRX0320 Cheshunt

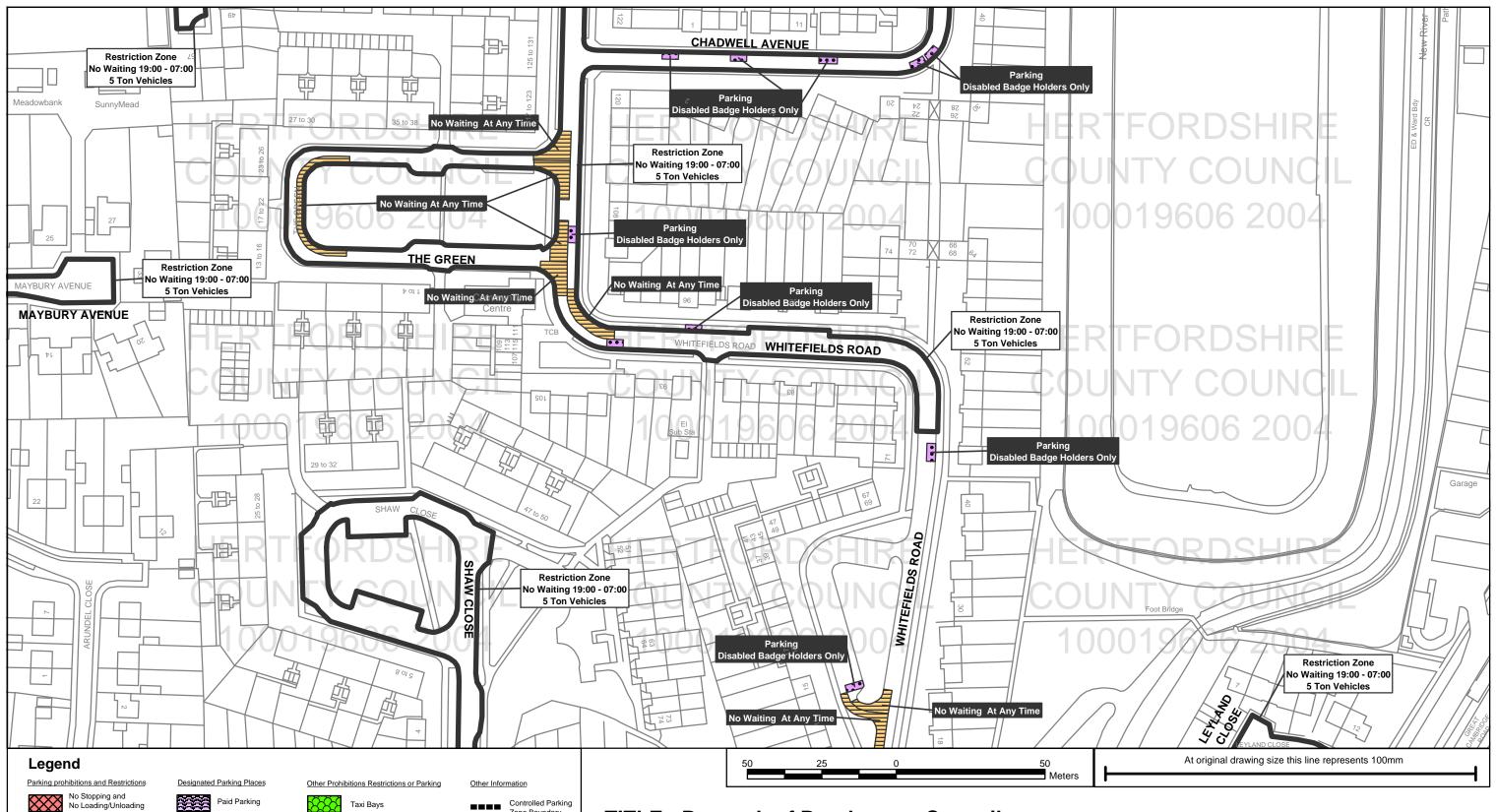


Hertfordshire County Council, County Hall, Pegs Lane, Hertford SG13 8DQ



Borough Of Broxbourne, **Borough Offices, Bishops' College Churchgate Cheshunt** Hertfordshire EN8 9XB

Sheet Revision Number:1 Sheet Active From: 09/05/2005



No Loading/Unloading

No Waiting at Any Time

Restricted Waiting

Voucher and

Free Parking

Disabled Parking

Loading Unloading

Other Restrictions

Total Restriction Zone (Can Occur in Conjunction with Other Restrictions)

TITLE: Borough of Broxbourne Council **Control of Parking Consilidation Order**

SCALE: 1:1,250

Based upon the Ordnance Survey material with the permission of Ordnance Survey on behalf of the Controller of Her Majesty's Stationary Office © Crown copyright. Unauthorised reproduction infringes Crown copyright and may lead to prosecution or civil proceedings. Hertfordshire County Council 100019606, 2005

Plan No: BRX0321 Cheshunt



No Loading/Unloading

No Waiting at Any Time

Restricted Waiting

Disabled Parking

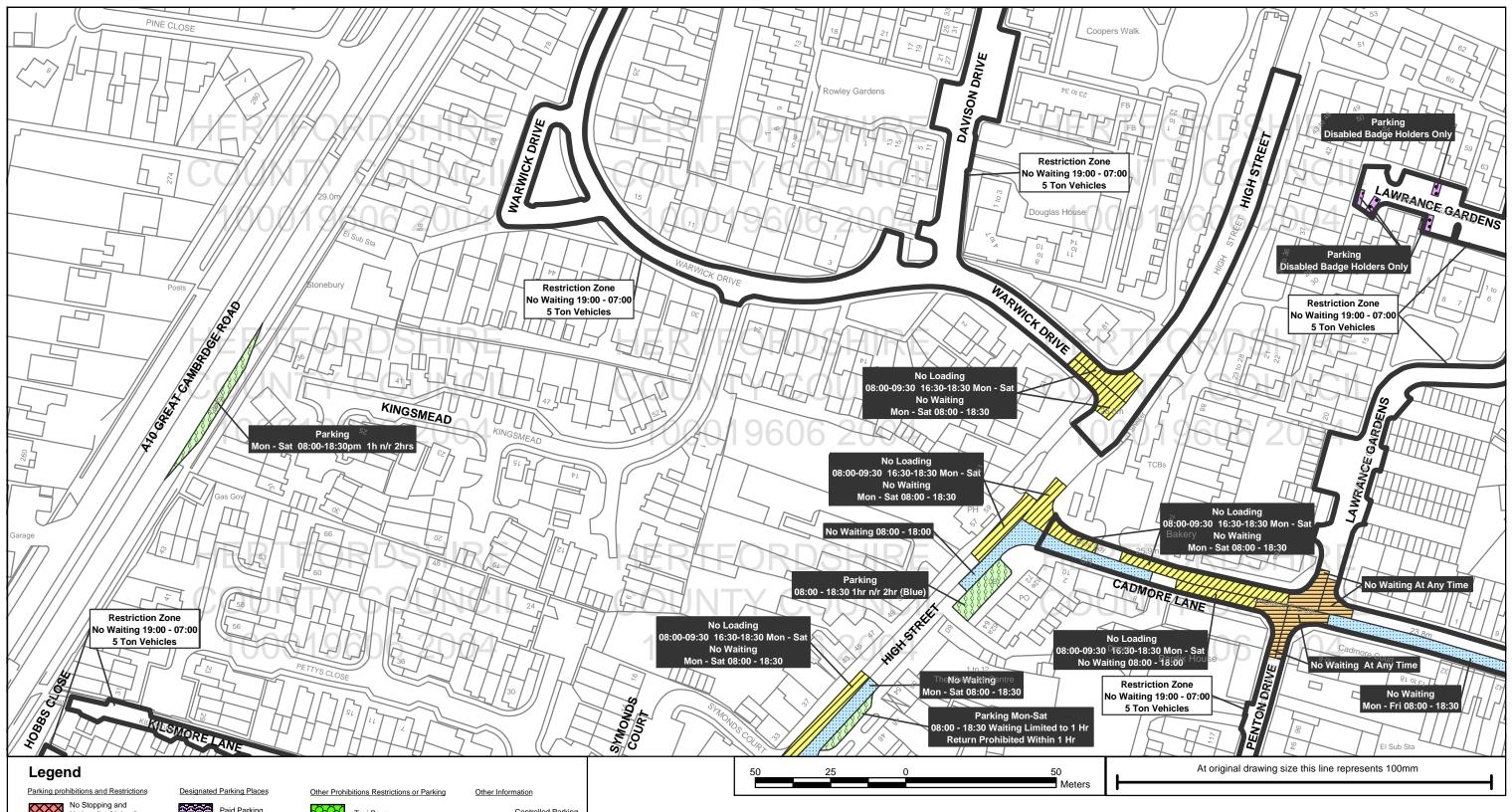
Loading Unloading

Hertfordshire County Council, County Hall, Pegs Lane, Hertford SG13 8DQ



Borough Of Broxbourne, Borough Offices, Bishops' College Churchgate Cheshunt Hertfordshire EN8 9XB

Sheet Revision Number:1 Sheet Active From: 09/05/2005



Paid Parking

Taxi Bays

Controlled Parking
Zone Boundary

Multiple Restriction

Free Parking

Other Restrictions

Total Restriction Zone

(Can Occur in Conjunction

TITLE: Borough of Broxbourne Council
Control of Parking Consilidation Order

SCALE: 1:1,250

Based upon the Ordnance Survey material with the permission of Ordnance Survey on behalf of the Controller of Her Majesty's Stationary Office © Crown copyright. Unauthorised reproduction infringes Crown copyright and may lead to prosecution or civil proceedings. Hertfordshire County Council 100019606, 2005

Plan No: BRX0322 Cheshunt



No Waiting at Any Time

Loading Unloading

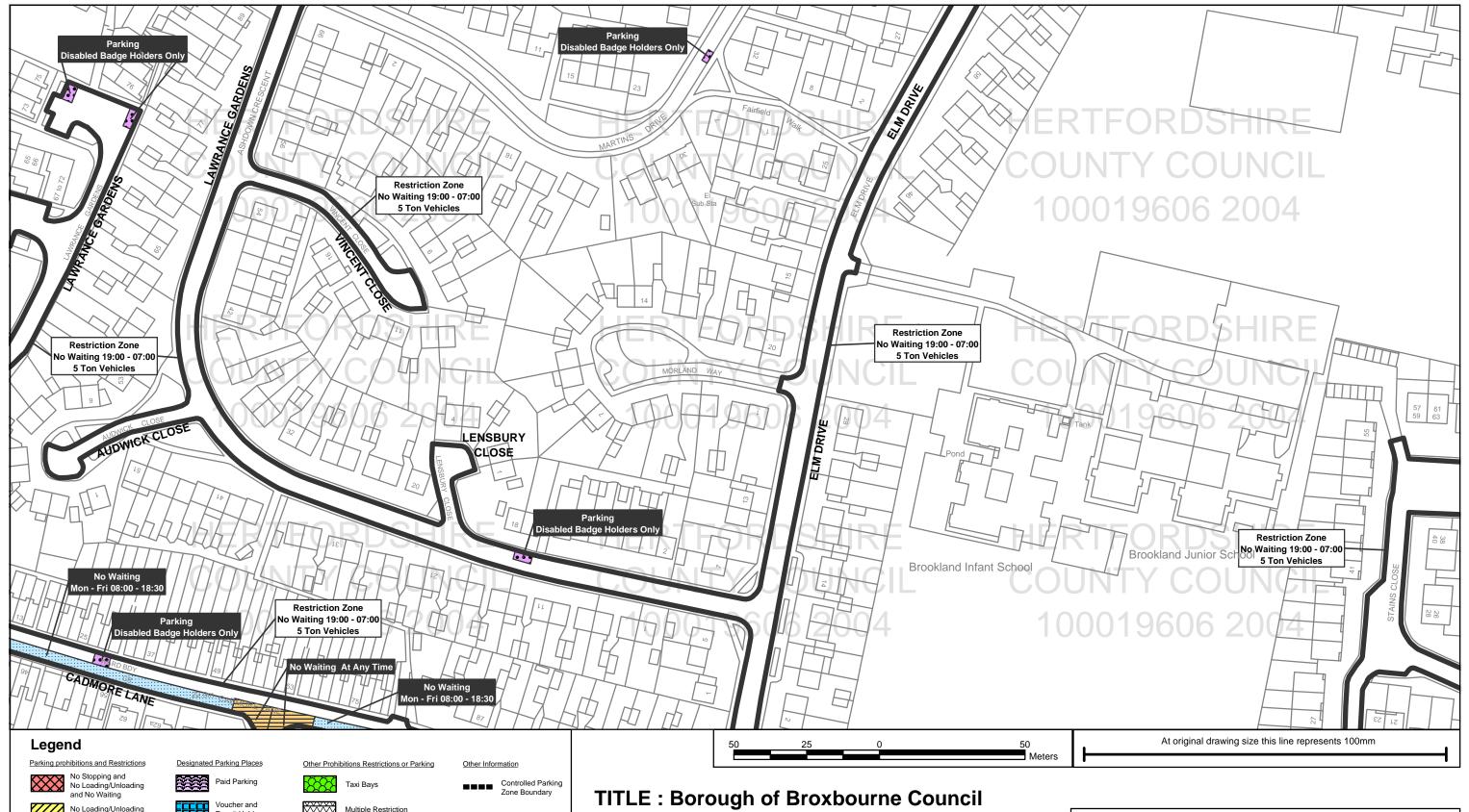
Restricted Waiting

Hertfordshire County Council, County Hall, Pegs Lane, Hertford SG13 8DQ



Borough Of Broxbourne, Borough Offices, Bishops' College Churchgate Cheshunt Hertfordshire EN8 9XB

Sheet Revision Number:1 Sheet Active From: 09/05/2005



Paid Parking

Taxi Bays

Controlled Parking Zone Boundary

Voucher and Permit Holders

Multiple Restriction

Free Parking

Other Restrictions

Total Restriction Zone (Can Occur in Conjunction

with Other Restrictions)

TITLE: Borough of Broxbourne Council

Control of Parking Consilidation Order

SCALE: 1:1,250

Based upon the Ordnance Survey material with the permission of Ordnance Survey on behalf of the Controller of Her Majesty's Stationary Office © Crown copyright. Unauthorised reproduction infringes Crown copyright and may lead to prosecution or civil proceedings. Hertfordshire County Council 100019606, 2005

Plan No: BRX0323 Cheshunt



Hertfordshire County Council, County Hall, Pegs Lane, Hertford SG13 8DQ

Free Parking

Disabled Parking

Loading Unloading

No Waiting at Any Time

Restricted Waiting

Other Restrictions

Total Restriction Zone

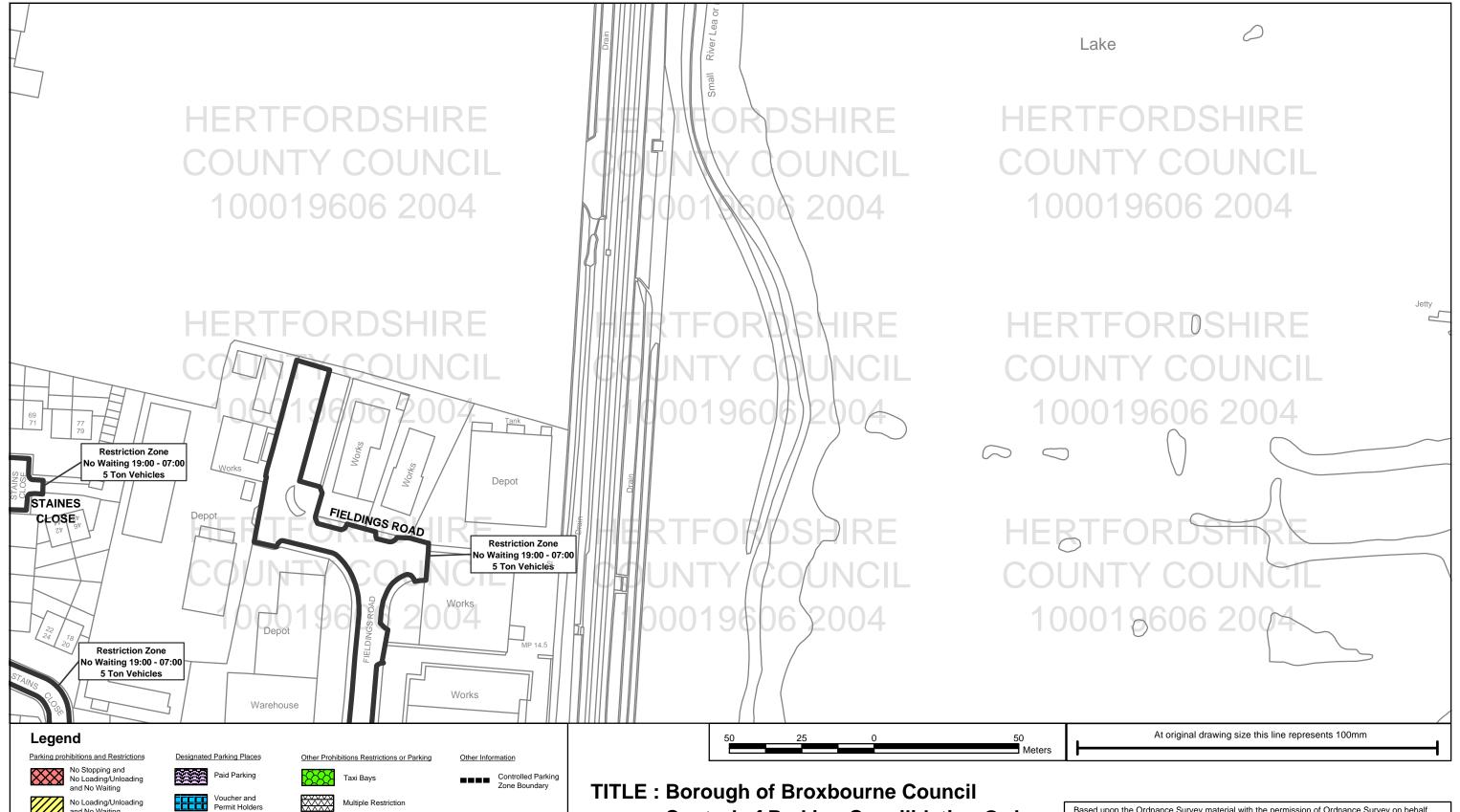
with Other Restrictions)

(Can Occur in Conjunction



Borough Of Broxbourne, Borough Offices, Bishops' College Churchgate Cheshunt Hertfordshire EN8 9XB

Sheet Revision Number:1 Sheet Active From: 09/05/2005



SCALE: 1:1,250

Control of Parking Consilidation Order

Based upon the Ordnance Survey material with the permission of Ordnance Survey on behalf of the Controller of Her Majesty's Stationary Office © Crown copyright. Unauthorised reproduction infringes Crown copyright and may lead to prosecution or civil proceedings. Hertfordshire County Council 100019606, 2005

Plan No: BRX0331 Cheshunt



Hertfordshire County Council, County Hall, Pegs Lane, Hertford SG13 8DQ

Free Parking

Disabled Parking

Loading Unloading

No Waiting at Any Time

Restricted Waiting

Other Restrictions

Total Restriction Zone

with Other Restrictions)

(Can Occur in Conjunction



Borough Of Broxbourne, **Borough Offices, Bishops' College Churchgate Cheshunt** Hertfordshire EN8 9XB

Sheet Revision Number:1 Sheet Active From: 09/05/2005

of the Controller of Her Majesty's Stationary Office © Crown copyright. Unauthorised reproduction

All areas over which the provisions of the orders apply are defined by the shaded areas as shown

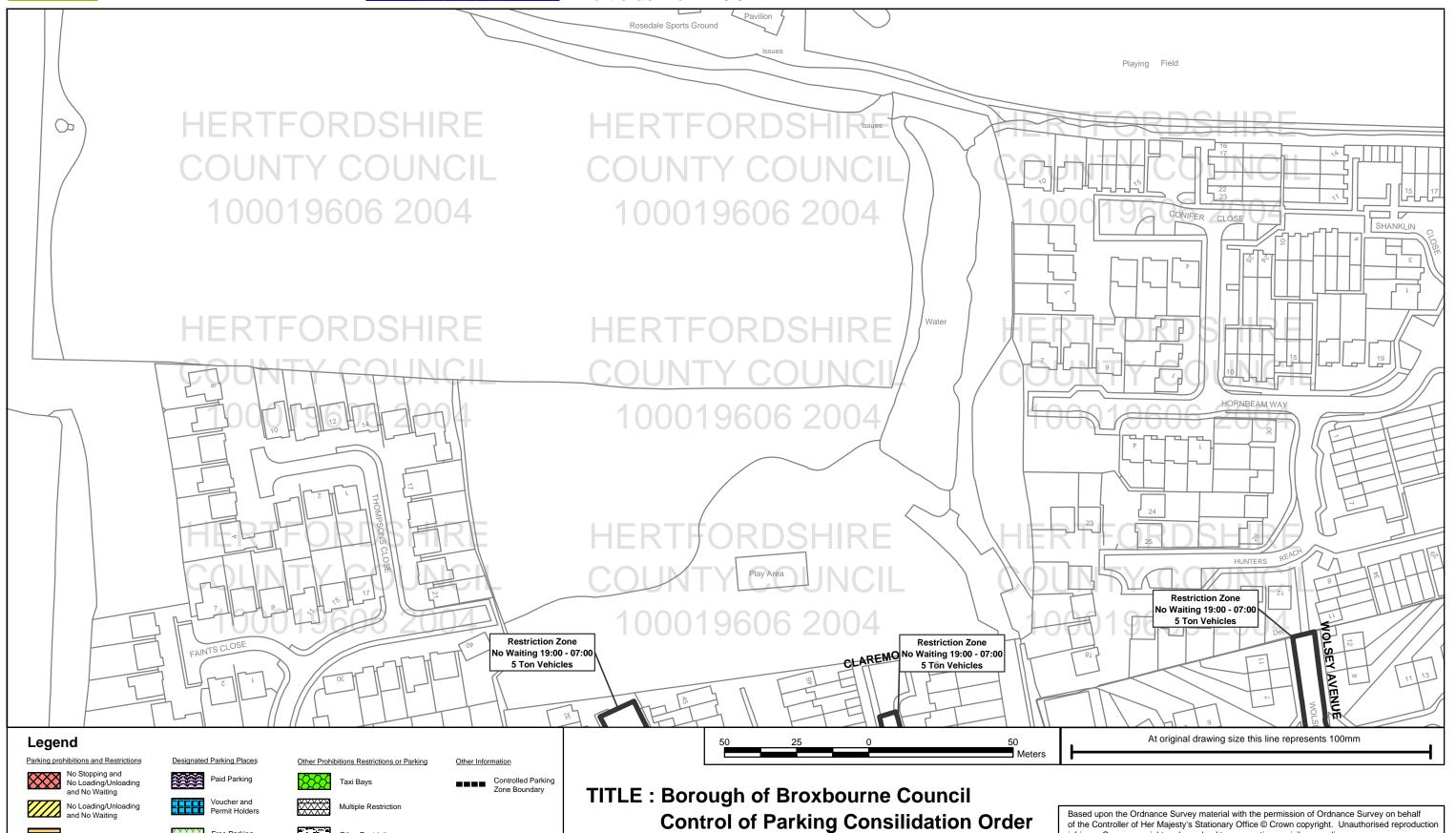
on the following plans plus a contiguous area not indicated on the plans of verge and/or footway

all areas. The plans in this schedule are basedupon grid references of the Ordnance Survey

between the carriageway edge and the highway boundary. At all times current legislation applies to

infringes Crown copyright and may lead to prosecution or civil proceedings. Hertfordshire County Council 100019606, 2005

National Grid defined by the OSGB36 triangulation.



SCALE: 1:1,250

Plan No: BRX0332 Cheshunt

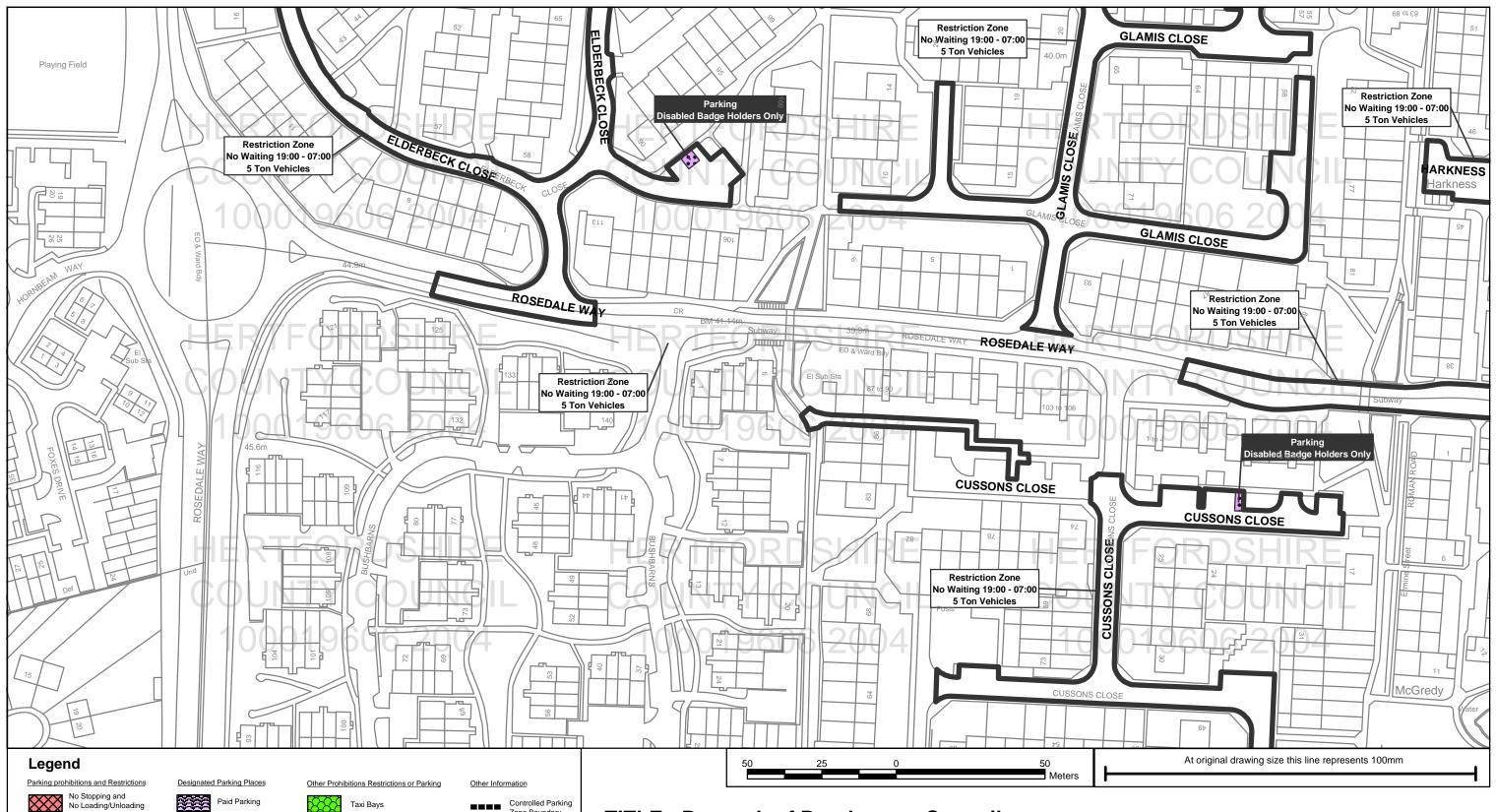


Hertfordshire County Council, County Hall, Pegs Lane, Hertford SG13 8DQ



Borough Of Broxbourne, **Borough Offices, Bishops' College Churchgate Cheshunt** Hertfordshire EN8 9XB

Sheet Revision Number:1 Sheet Active From: 09/05/2005



No Loading/Unloading

No Waiting at Any Time

Restricted Waiting

Voucher and

Free Parking

Disabled Parking

Loading Unloading

Other Restrictions

Total Restriction Zone (Can Occur in Conjunction with Other Restrictions)

TITLE: Borough of Broxbourne Council **Control of Parking Consilidation Order**

SCALE: 1:1,250

Based upon the Ordnance Survey material with the permission of Ordnance Survey on behalf of the Controller of Her Majesty's Stationary Office © Crown copyright. Unauthorised reproduction infringes Crown copyright and may lead to prosecution or civil proceedings. Hertfordshire County Council 100019606, 2005

Plan No: BRX0333 Cheshunt



Hertfordshire County Council, County Hall, Pegs Lane, Hertford SG13 8DQ



Borough Of Broxbourne, **Borough Offices, Bishops' College Churchgate Cheshunt** Hertfordshire EN8 9XB

Sheet Revision Number:1 Sheet Active From: 09/05/2005





No Loading/Unloading and No Waiting



No Waiting at Any Time













Disabled Parking







Other Restrictions



Total Restriction Zone

(Can Occur in Conjunction with Other Restrictions)

SCALE: 1:1,250

TITLE: Borough of Broxbourne Council **Control of Parking Consilidation Order**

Based upon the Ordnance Survey material with the permission of Ordnance Survey on behalf of the Controller of Her Majesty's Stationary Office © Crown copyright. Unauthorised reproduction infringes Crown copyright and may lead to prosecution or civil proceedings. Hertfordshire County Council 100019606, 2005

Plan No: BRX0334 Cheshunt

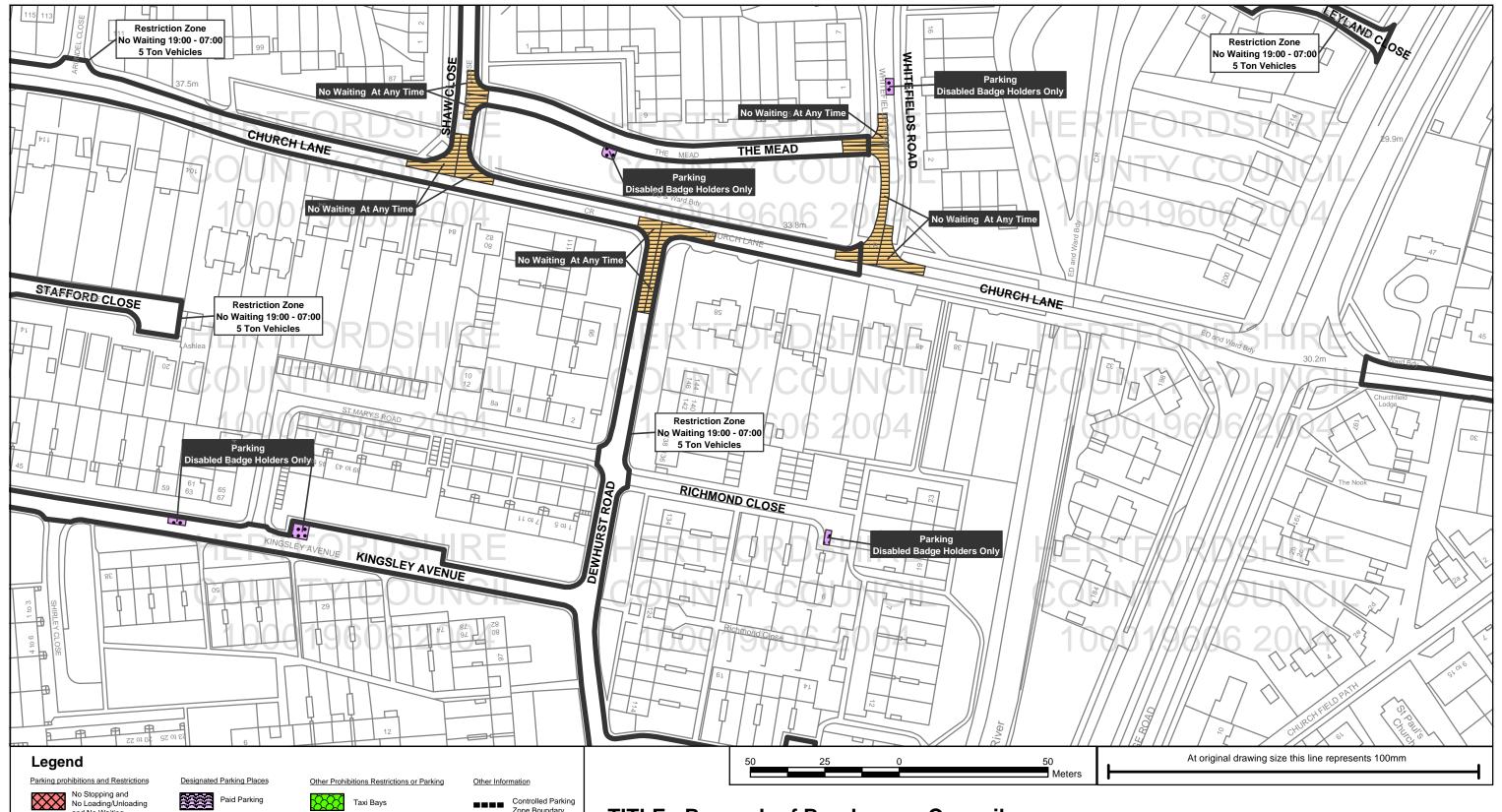


Hertfordshire County Council, **County Hall, Pegs Lane,** Hertford SG13 8DQ



Borough Of Broxbourne, **Borough Offices, Bishops' College Churchgate Cheshunt** Hertfordshire EN8 9XB

Sheet Revision Number:1 Sheet Active From: 09/05/2005



No Waiting at Any Time

Restricted Waiting

No Loading/Unloading

Voucher and

Free Parking

Loading Unloading

Disabled Parking

Total Restriction Zone (Can Occur in Conjunction with Other Restrictions)

Other Restrictions

TITLE: Borough of Broxbourne Council **Control of Parking Consilidation Order**

SCALE: 1:1,250

Based upon the Ordnance Survey material with the permission of Ordnance Survey on behalf of the Controller of Her Majesty's Stationary Office © Crown copyright. Unauthorised reproduction infringes Crown copyright and may lead to prosecution or civil proceedings. Hertfordshire County Council 100019606, 2005

Plan No: BRX0335 Cheshunt

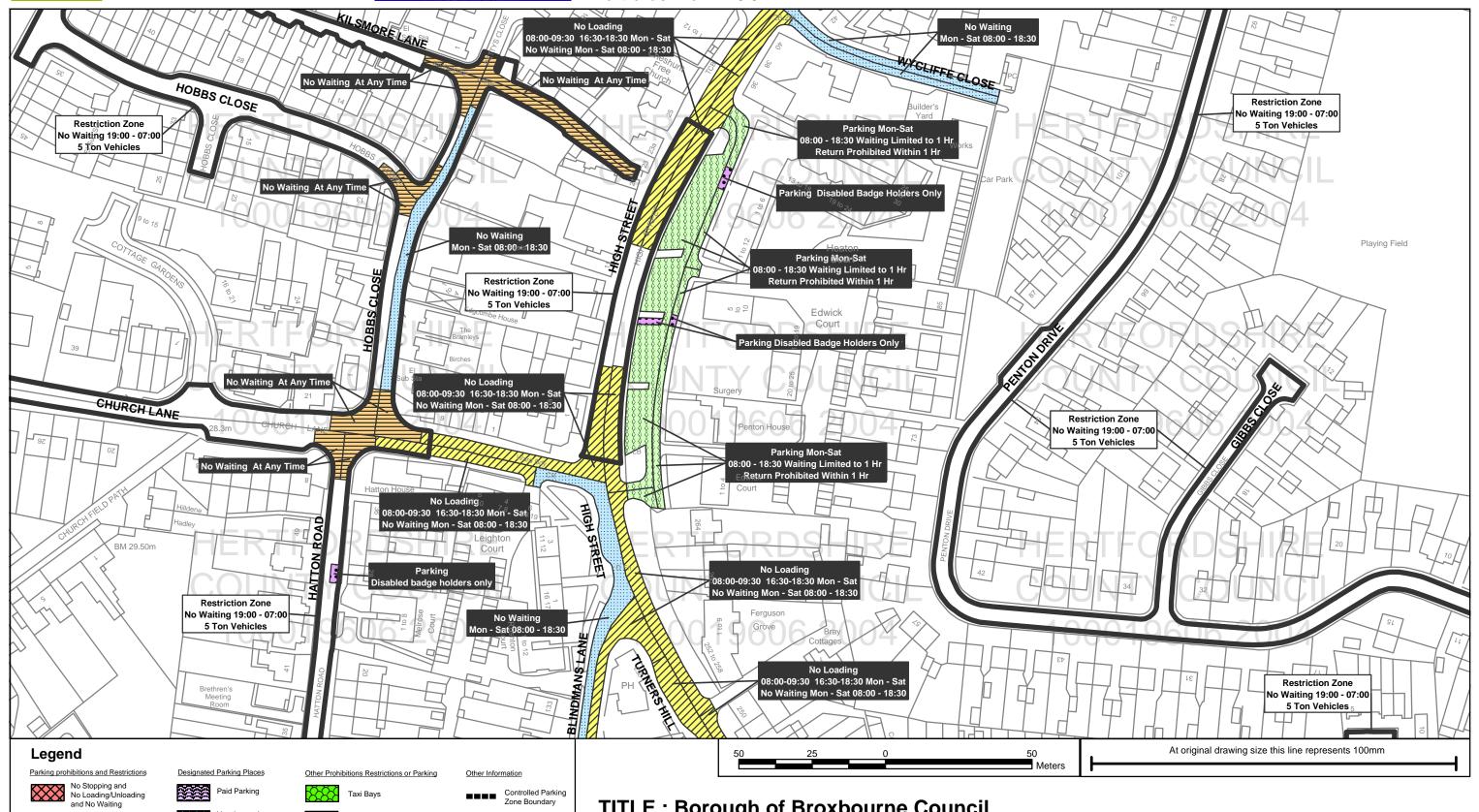


Hertfordshire County Council, County Hall, Pegs Lane, Hertford SG13 8DQ



Borough Of Broxbourne, **Borough Offices, Bishops' College Churchgate Cheshunt** Hertfordshire EN8 9XB

Sheet Revision Number:1 Sheet Active From: 09/05/2005



No Waiting at Any Time

No Loading/Unloading

Restricted Waiting

Voucher and

Free Parking

Disabled Parking

Loading Unloading

Other Restrictions Total Restriction Zone (Can Occur in Conjunction

with Other Restrictions)

SCALE: 1:1,250

TITLE: Borough of Broxbourne Council **Control of Parking Consilidation Order**

Based upon the Ordnance Survey material with the permission of Ordnance Survey on behalf of the Controller of Her Majesty's Stationary Office © Crown copyright. Unauthorised reproduction infringes Crown copyright and may lead to prosecution or civil proceedings. Hertfordshire County Council 100019606 2005

Plan No: BRX0336 Cheshunt

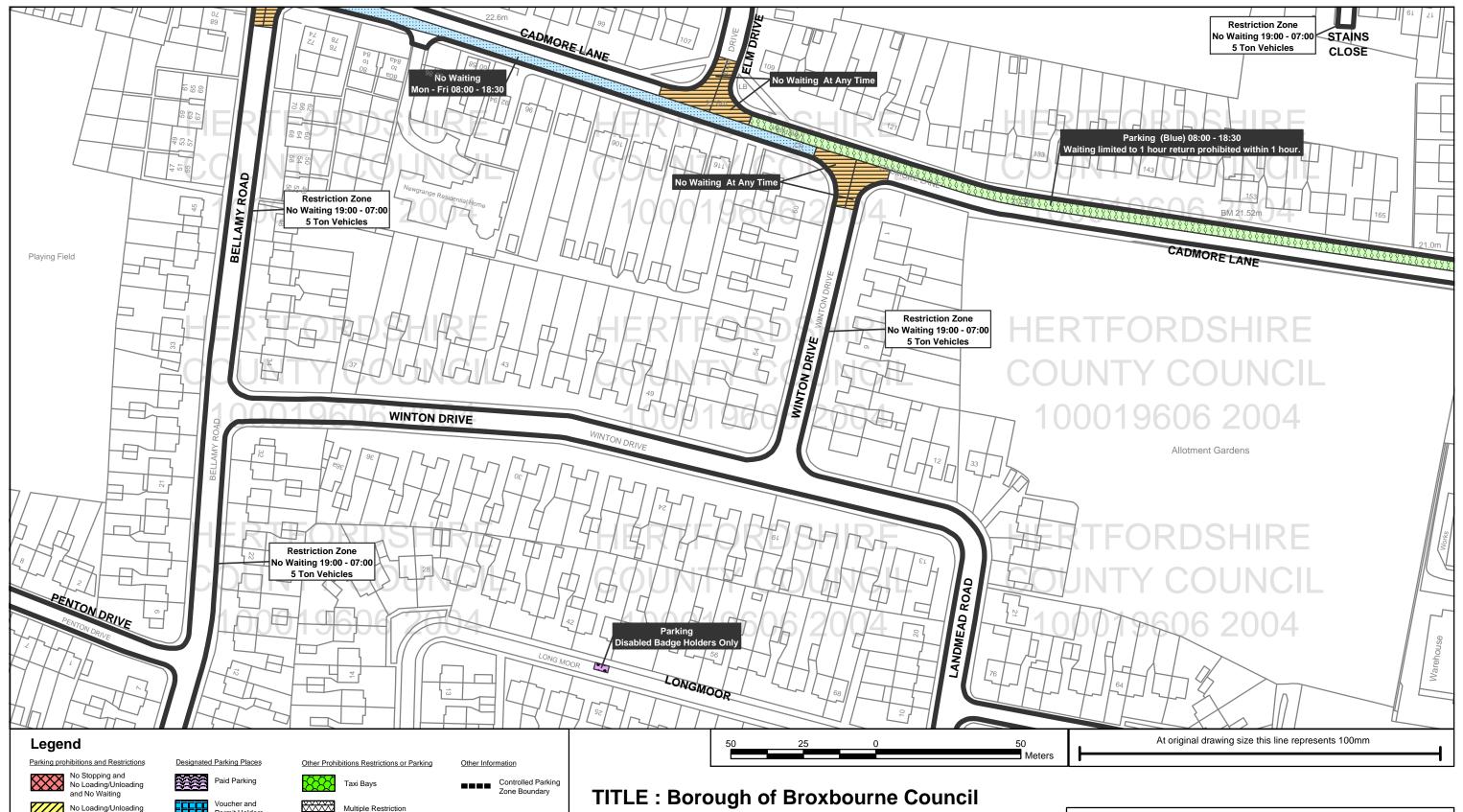


Hertfordshire County Council, County Hall, Pegs Lane, Hertford SG13 8DQ



Borough Of Broxbourne, **Borough Offices, Bishops' College Churchgate Cheshunt** Hertfordshire EN8 9XB

Sheet Revision Number:1 Sheet Active From: 09/05/2005



No Waiting at Any Time

Restricted Waiting

Voucher and Permit Holder

Free Parking

Disabled Parking Loading Unloading Other Restrictions

Total Restriction Zone (Can Occur in Conjunction **TITLE:** Borough of Broxbourne Council **Control of Parking Consilidation Order**

SCALE: 1:1,250

Based upon the Ordnance Survey material with the permission of Ordnance Survey on behalf of the Controller of Her Majesty's Stationary Office © Crown copyright. Unauthorised reproduction infringes Crown copyright and may lead to prosecution or civil proceedings. Hertfordshire County Council 100019606, 2005

Plan No: BRX0337 Cheshunt



No Loading/Unloading

No Waiting at Any Time

Restricted Waiting

Free Parking

Disabled Parking

Loading Unloading

Other Restrictions

Total Restriction Zone

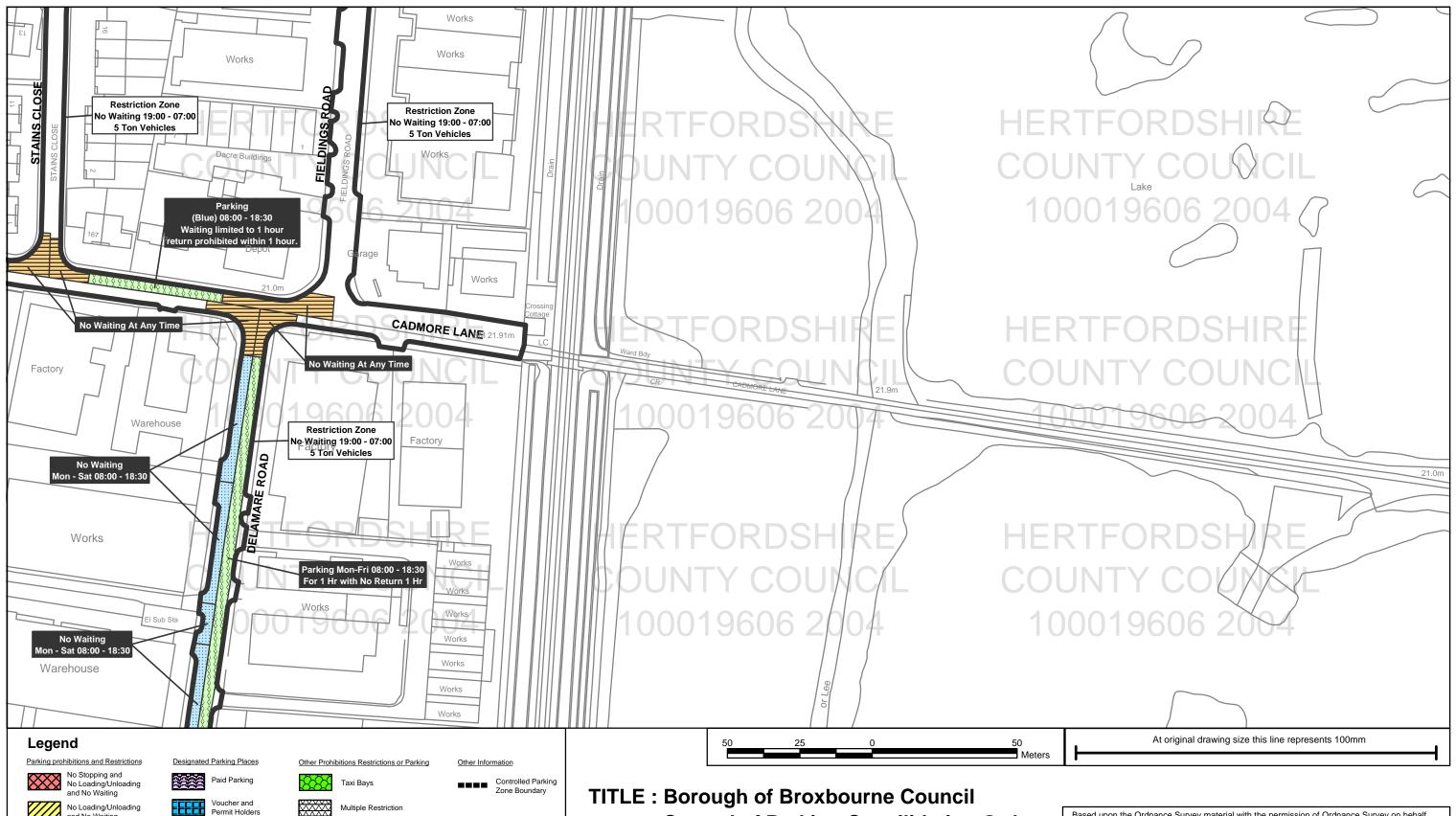
(Can Occur in Conjunction

Hertfordshire County Council, County Hall, Pegs Lane, Hertford SG13 8DQ



Borough Of Broxbourne, **Borough Offices, Bishops' College Churchgate Cheshunt** Hertfordshire EN8 9XB

Sheet Revision Number:1 Sheet Active From: 09/05/2005



TITLE: Borough of Broxbourne Council **Control of Parking Consilidation Order**

SCALE: 1:1,250

Based upon the Ordnance Survey material with the permission of Ordnance Survey on behalf of the Controller of Her Majesty's Stationary Office © Crown copyright. Unauthorised reproduction infringes Crown copyright and may lead to prosecution or civil proceedings. Hertfordshire County Council 100019606, 2005

Plan No: BRX0345 Cheshunt

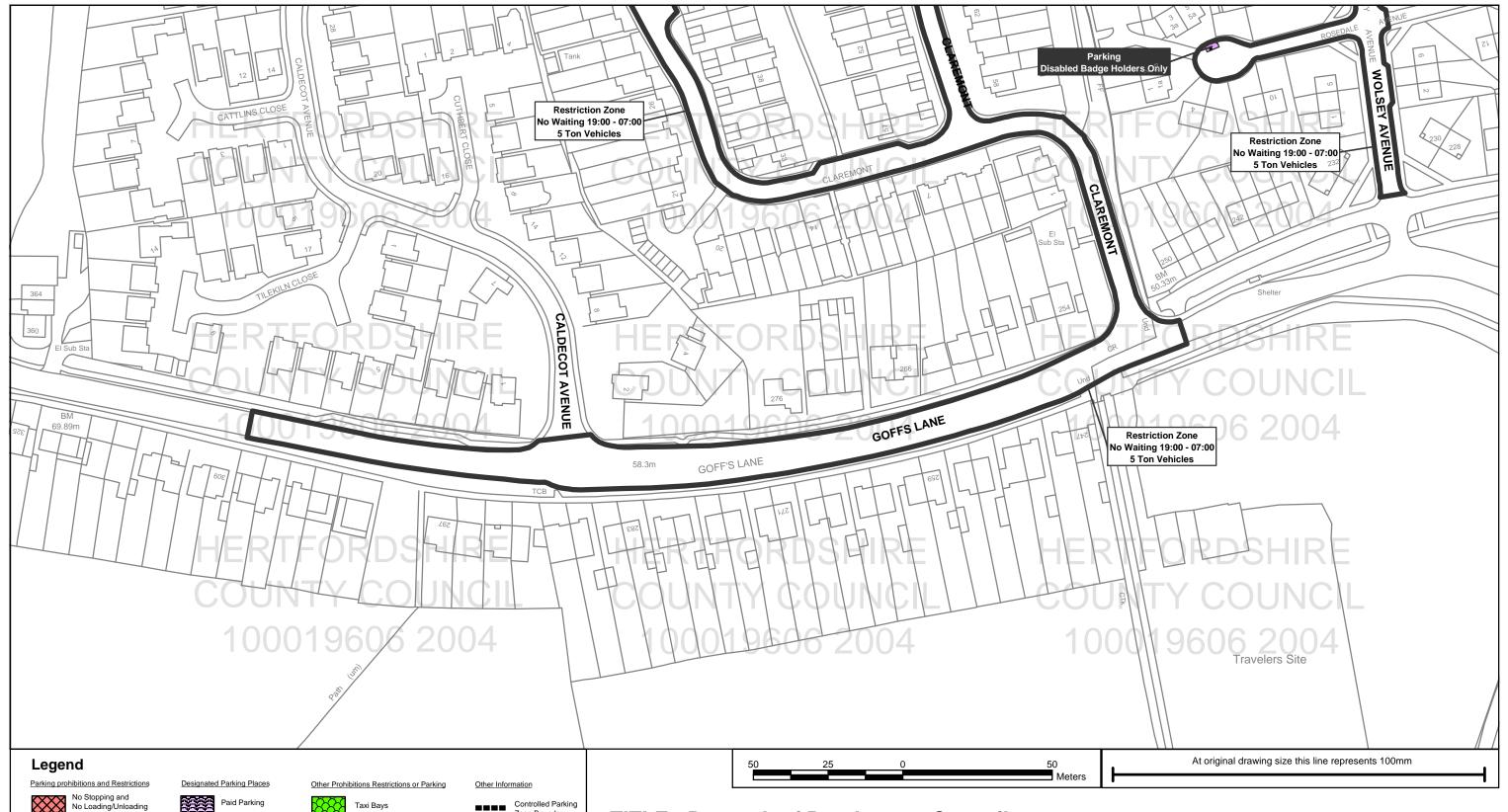


Hertfordshire County Council, County Hall, Pegs Lane, Hertford SG13 8DQ



Borough Of Broxbourne, **Borough Offices, Bishops' College Churchgate Cheshunt** Hertfordshire EN8 9XB

Sheet Revision Number:1 Sheet Active From: 09/05/2005



and No Waiting

No Loading/Unloading

No Waiting at Any Time

Restricted Waiting

Voucher and

Other Restrictions

Free Parking

Disabled Parking

Loading Unloading

Total Restriction Zone (Can Occur in Conjunction with Other Restrictions)

TITLE: Borough of Broxbourne Council **Control of Parking Consilidation Order**

SCALE: 1:1,250

Based upon the Ordnance Survey material with the permission of Ordnance Survey on behalf of the Controller of Her Majesty's Stationary Office © Crown copyright. Unauthorised reproduction infringes Crown copyright and may lead to prosecution or civil proceedings. Hertfordshire County Council 100019606, 2005

Plan No: BRX0346 Cheshunt

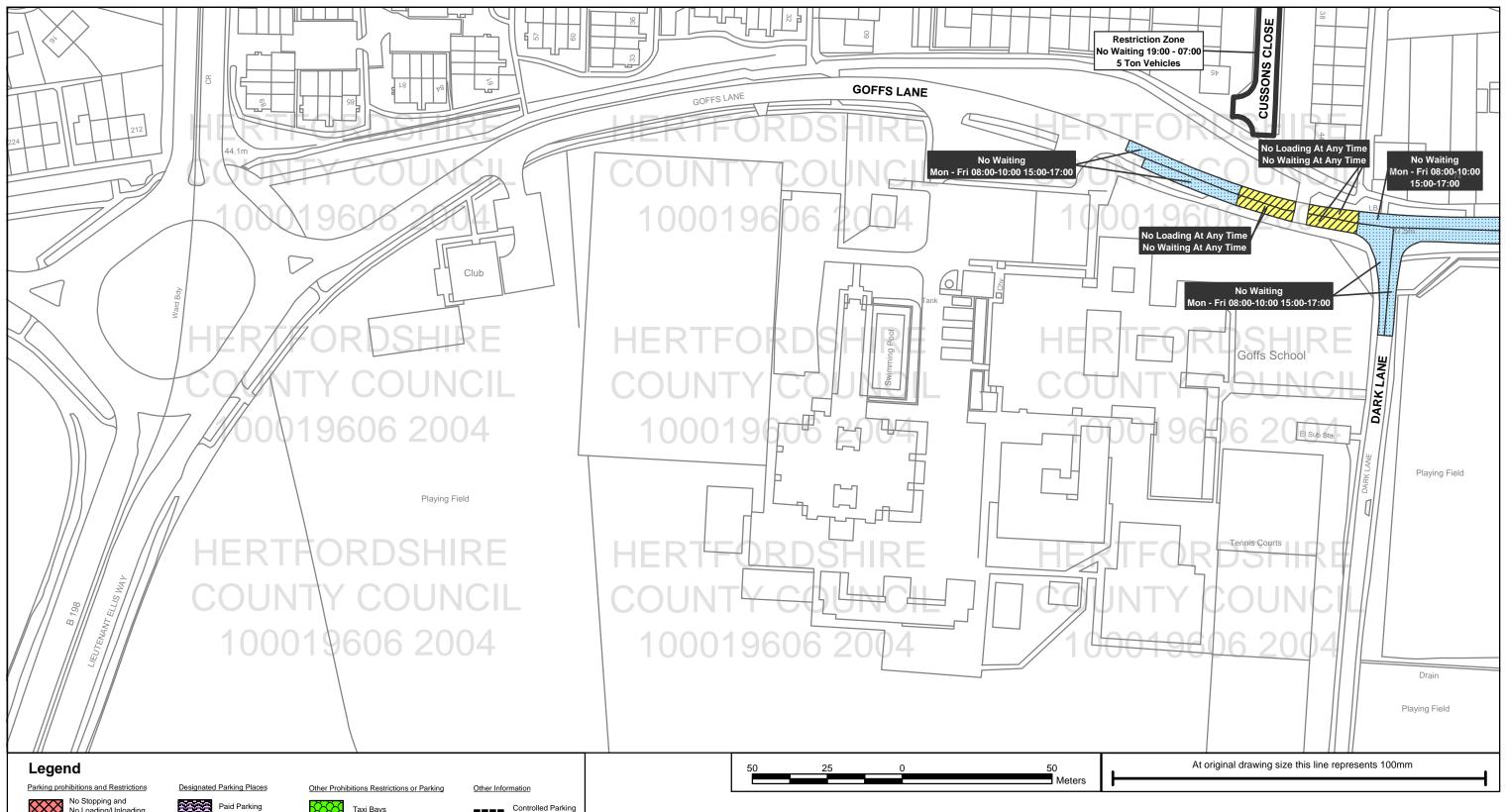


Hertfordshire County Council, County Hall, Pegs Lane, Hertford SG13 8DQ



Borough Of Broxbourne, **Borough Offices, Bishops' College Churchgate Cheshunt** Hertfordshire EN8 9XB

Sheet Revision Number:1 Sheet Active From: 09/05/2005





No Loading/Unloading No Loading/Unloading



No Waiting at Any Time





Free Parking



Disabled Parking







Total Restriction Zone



(Can Occur in Conjunction

Controlled Parking

TITLE: Borough of Broxbourne Council **Control of Parking Consilidation Order**

SCALE: 1:1,250

Based upon the Ordnance Survey material with the permission of Ordnance Survey on behalf of the Controller of Her Majesty's Stationary Office © Crown copyright. Unauthorised reproduction infringes Crown copyright and may lead to prosecution or civil proceedings. Hertfordshire County Council 100019606, 2005

Plan No: BRX0347 Cheshunt

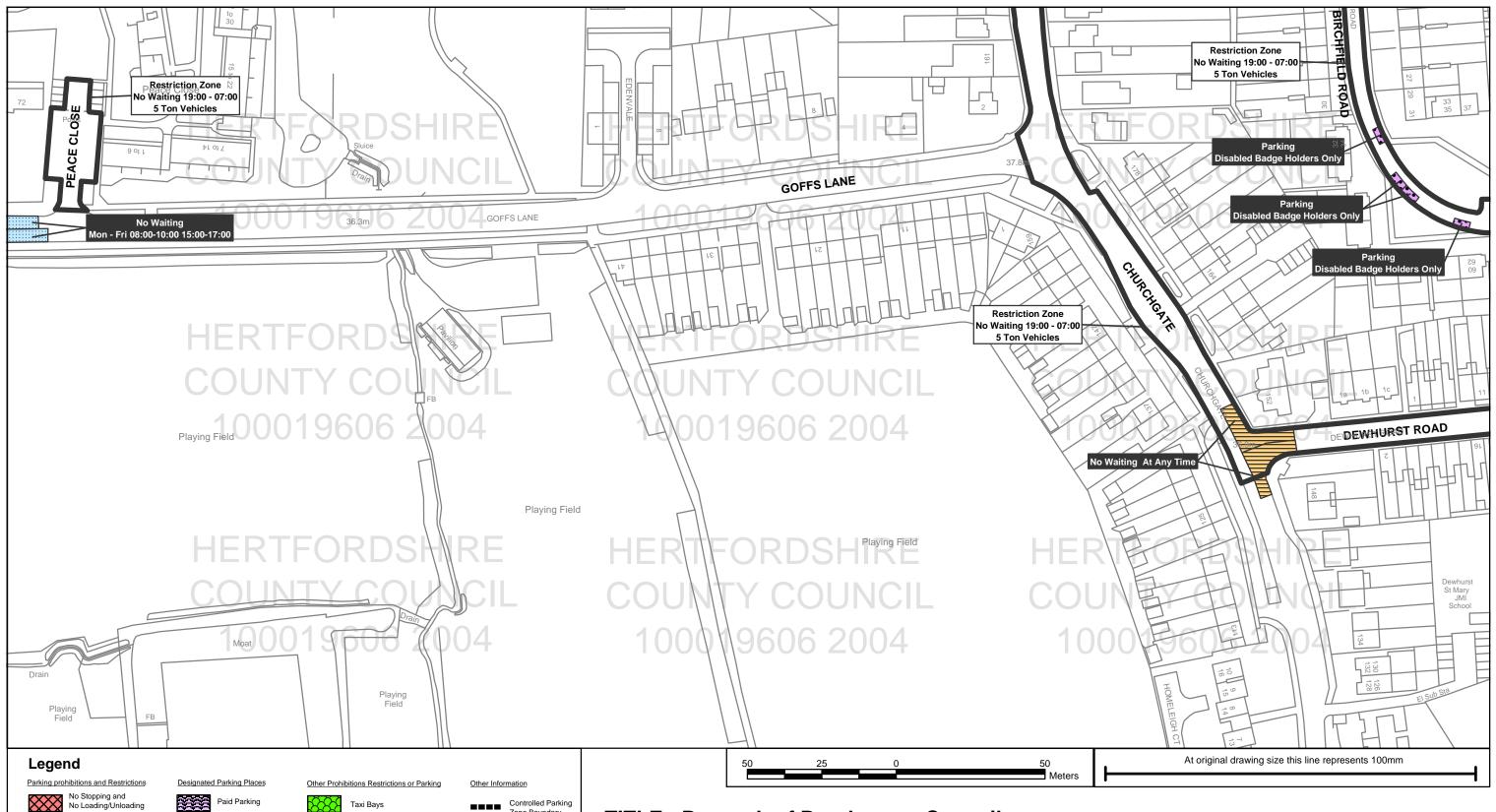


Hertfordshire County Council, County Hall, Pegs Lane, Hertford SG13 8DQ



Borough Of Broxbourne, **Borough Offices, Bishops' College Churchgate Cheshunt** Hertfordshire EN8 9XB

Sheet Revision Number:1 Sheet Active From: 09/05/2005



and No Waiting

No Loading/Unloading

No Waiting at Any Time

Restricted Waiting

Voucher and

Free Parking

Disabled Parking

Loading Unloading

Other Restrictions

Total Restriction Zone (Can Occur in Conjunction

TITLE: Borough of Broxbourne Council **Control of Parking Consilidation Order**

SCALE: 1:1,250

Based upon the Ordnance Survey material with the permission of Ordnance Survey on behalf of the Controller of Her Majesty's Stationary Office © Crown copyright. Unauthorised reproduction infringes Crown copyright and may lead to prosecution or civil proceedings. Hertfordshire County Council 100019606, 2005

Plan No: BRX0348 Cheshunt



Hertfordshire County Council, County Hall, Pegs Lane, Hertford SG13 8DQ



Total Restriction Zone

with Other Restrictions)

(Can Occur in Conjunction

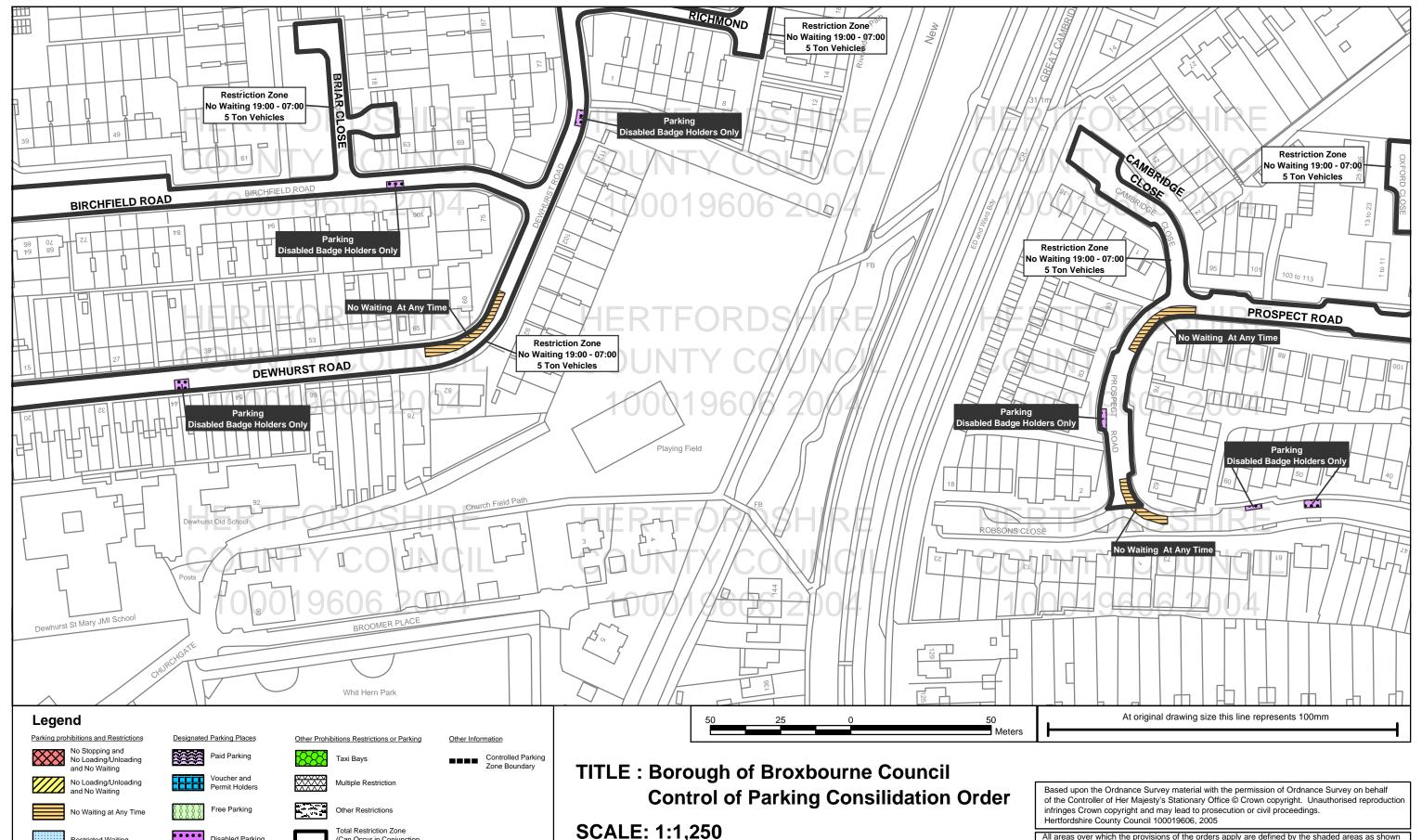
Disabled Parking

Loading Unloading

Restricted Waiting

Borough Of Broxbourne, **Borough Offices, Bishops' College Churchgate Cheshunt** Hertfordshire EN8 9XB

Sheet Revision Number:1 Sheet Active From: 09/05/2005



Plan No: BRX0349 Cheshunt



Hertfordshire County Council, County Hall, Pegs Lane, Hertford SG13 8DQ



Total Restriction Zone

with Other Restrictions)

(Can Occur in Conjunction

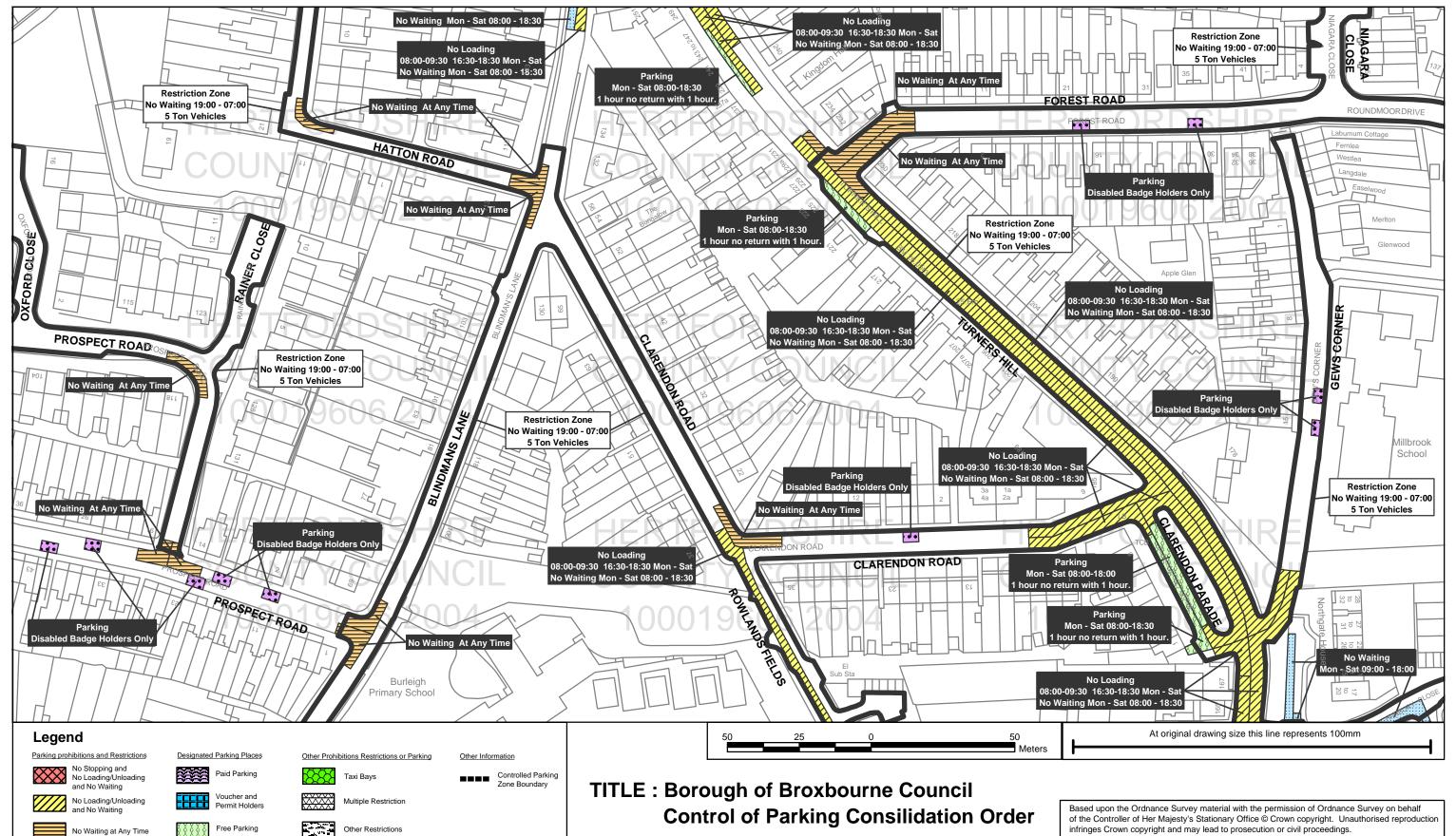
Disabled Parking

Loading Unloading

Restricted Waiting

Borough Of Broxbourne, Borough Offices, Bishops' College Churchgate Cheshunt Hertfordshire EN8 9XB

Sheet Revision Number:1 Sheet Active From: 09/05/2005



of the Controller of Her Majesty's Stationary Office © Crown copyright. Uninfringes Crown copyright and may lead to prosecution or civil proceedings. Hertfordshire County Council 100019606, 2005

All areas over which the provisions of the orders apply are defined by the st

Plan No: BRX0350 Cheshunt

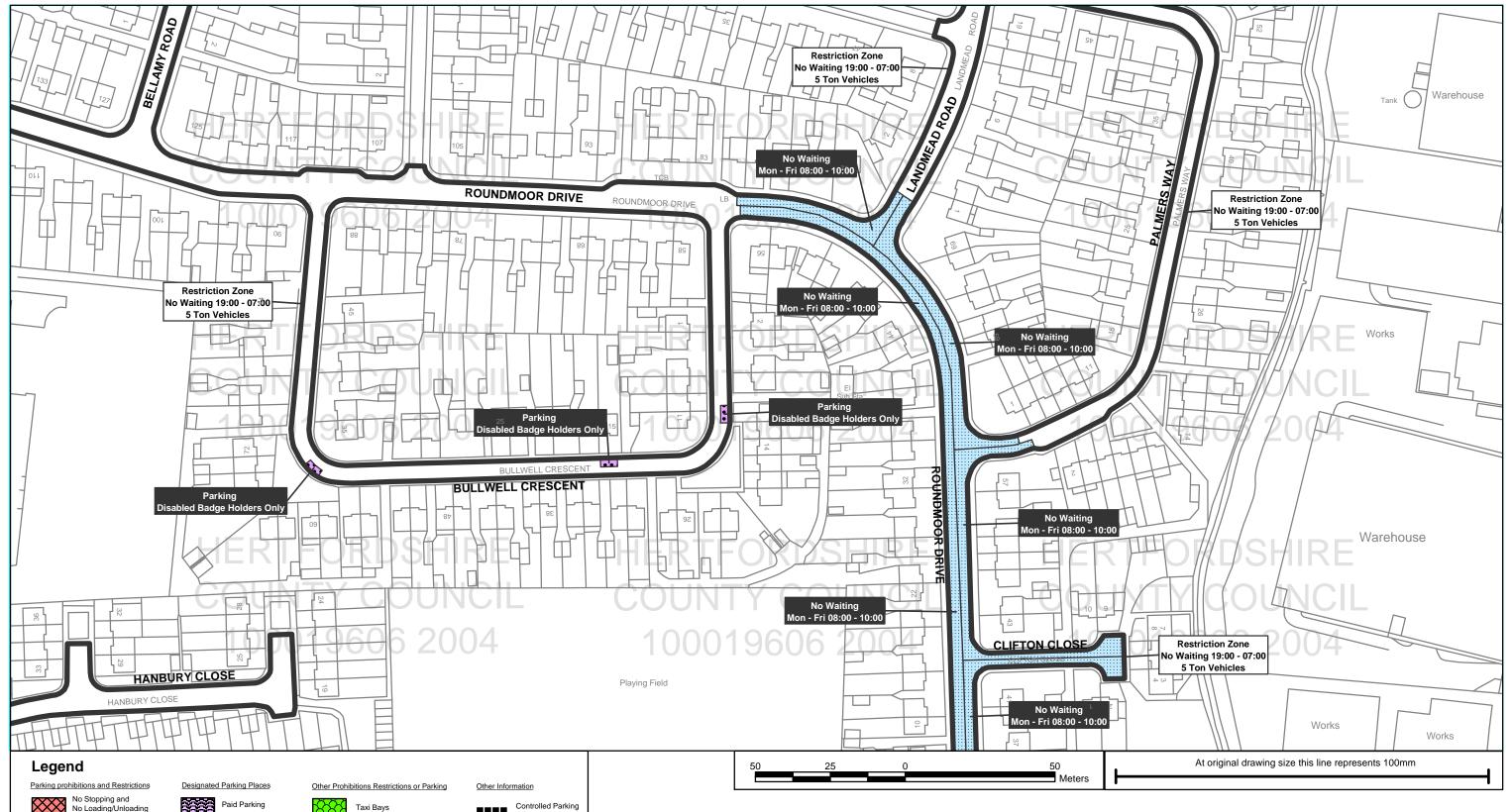


Hertfordshire County Council, County Hall, Pegs Lane, Hertford SG13 8DQ



Borough Of Broxbourne, **Borough Offices, Bishops' College Churchgate Cheshunt** Hertfordshire EN8 9XB

Sheet Revision Number:1 Sheet Active From: 09/05/2005



Voucher and Free Parking Other Restrictions

Total Restriction Zone

with Other Restrictions)

(Can Occur in Conjunction

Disabled Parking

No Loading/Unloading

No Waiting at Any Time

Restricted Waiting

Loading Unloading

TITLE: Borough of Broxbourne Council **Control of Parking Consilidation Order**

SCALE: 1:1,250

Based upon the Ordnance Survey material with the permission of Ordnance Survey on behalf of the Controller of Her Majesty's Stationary Office © Crown copyright. Unauthorised reproduction infringes Crown copyright and may lead to prosecution or civil proceedings. Hertfordshire County Council 100019606, 2005

Plan No: BRX0351 Cheshunt



No Loading/Unloading

No Waiting at Any Time

Restricted Waiting

Free Parking

Disabled Parking

Loading Unloading

Hertfordshire County Council, County Hall, Pegs Lane, Hertford SG13 8DQ



Multiple Restriction

Other Restrictions

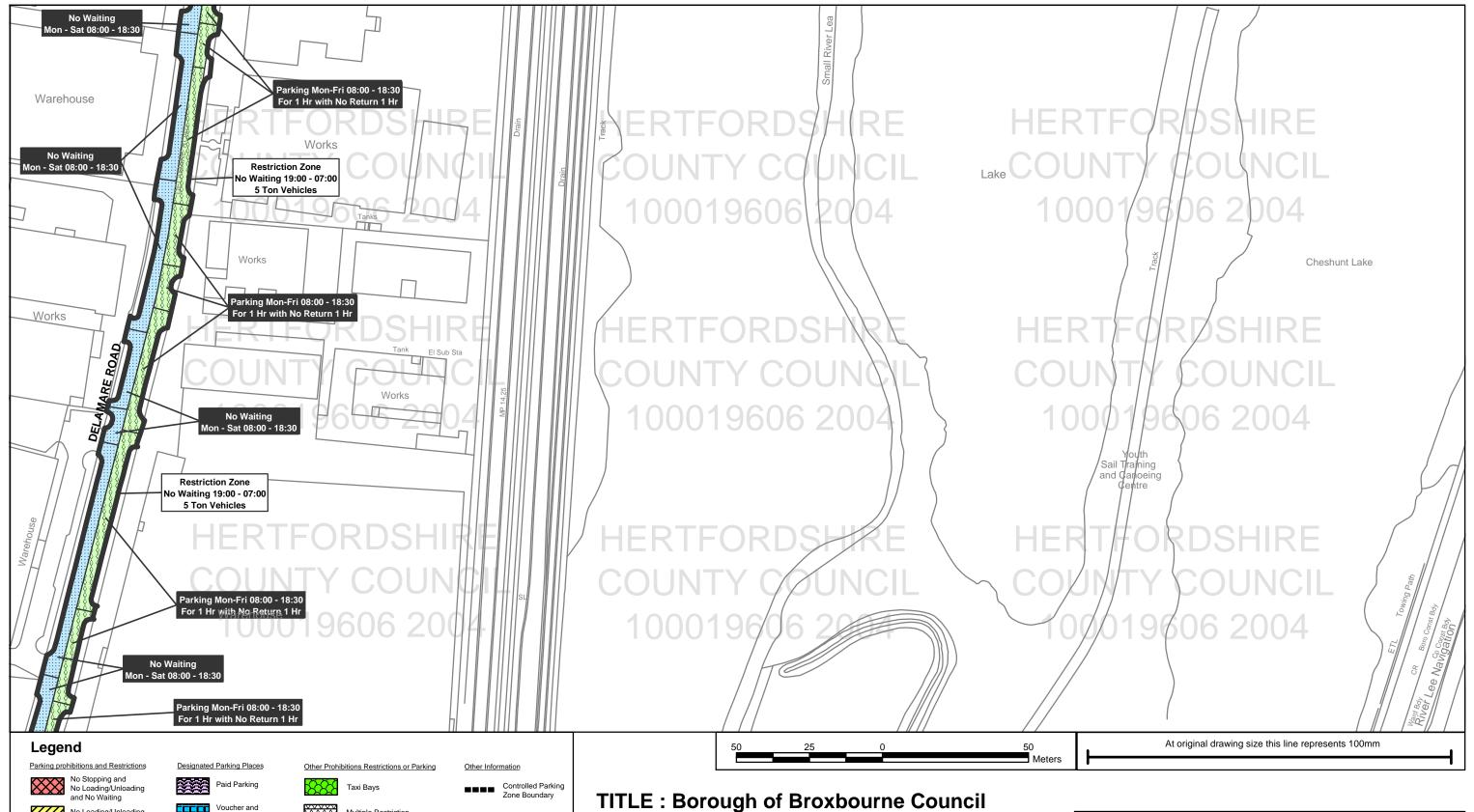
Total Restriction Zone

with Other Restrictions)

(Can Occur in Conjunction

Borough Of Broxbourne, **Borough Offices, Bishops' College Churchgate Cheshunt** Hertfordshire EN8 9XB

Sheet Revision Number:1 Sheet Active From: 09/05/2005



Control of Parking Consilidation Order

SCALE: 1:1,250

Based upon the Ordnance Survey material with the permission of Ordnance Survey on behalf of the Controller of Her Majesty's Stationary Office © Crown copyright. Unauthorised reproduction infringes Crown copyright and may lead to prosecution or civil proceedings. Hertfordshire County Council 100019606, 2005

Plan No: BRX0360 Cheshunt



No Waiting at Any Time

Restricted Waiting

Disabled Parking

Loading Unloading

Hertfordshire County Council, County Hall, Pegs Lane, Hertford SG13 8DQ



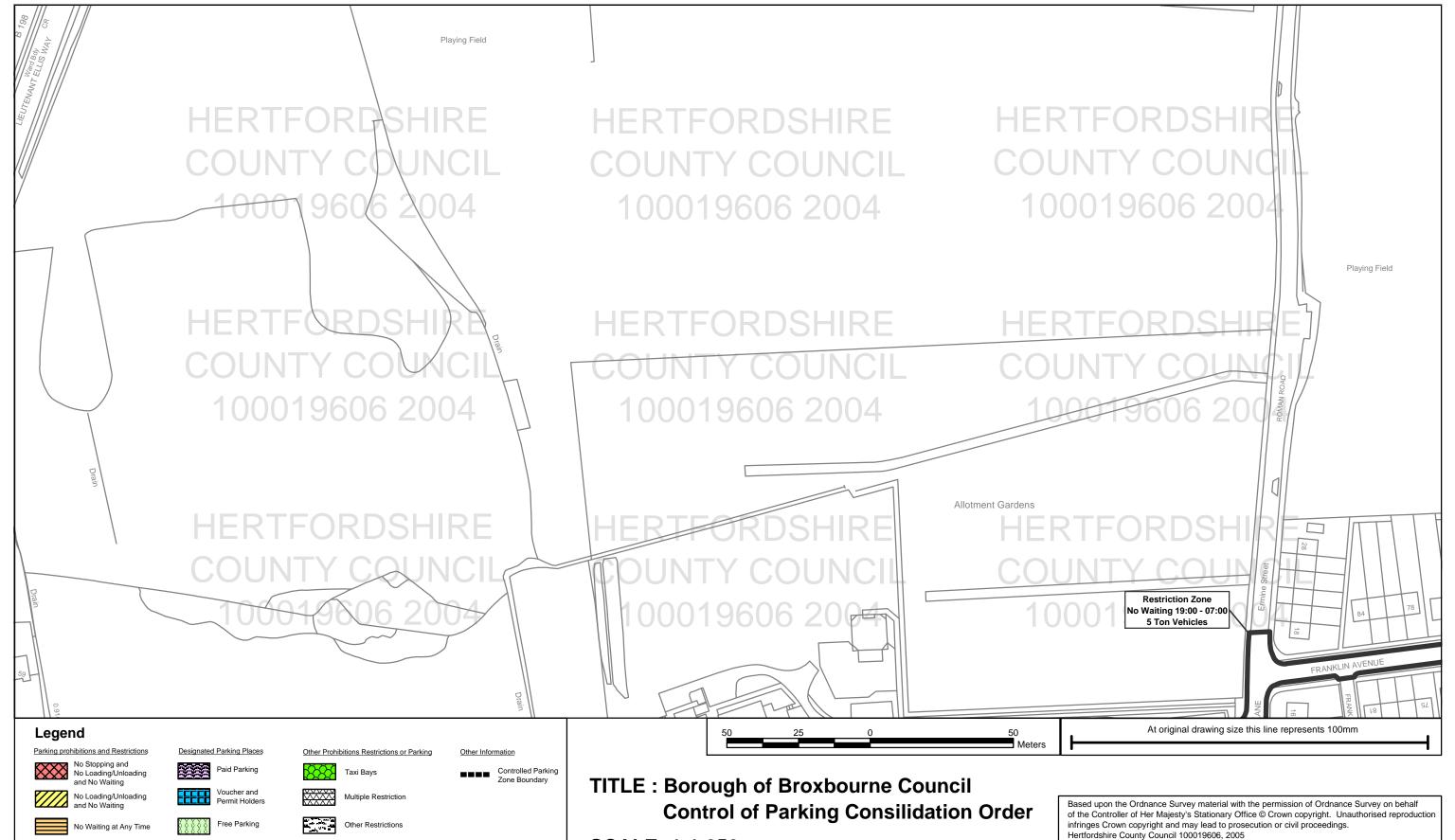
Total Restriction Zone

with Other Restrictions)

(Can Occur in Conjunction

Borough Of Broxbourne, **Borough Offices, Bishops' College Churchgate Cheshunt** Hertfordshire EN8 9XB

Sheet Revision Number:1 Sheet Active From: 09/05/2005



SCALE: 1:1,250

Plan No: BRX0361 Cheshunt



Hertfordshire County Council, County Hall, Pegs Lane, Hertford SG13 8DQ



Total Restriction Zone

with Other Restrictions)

(Can Occur in Conjunction

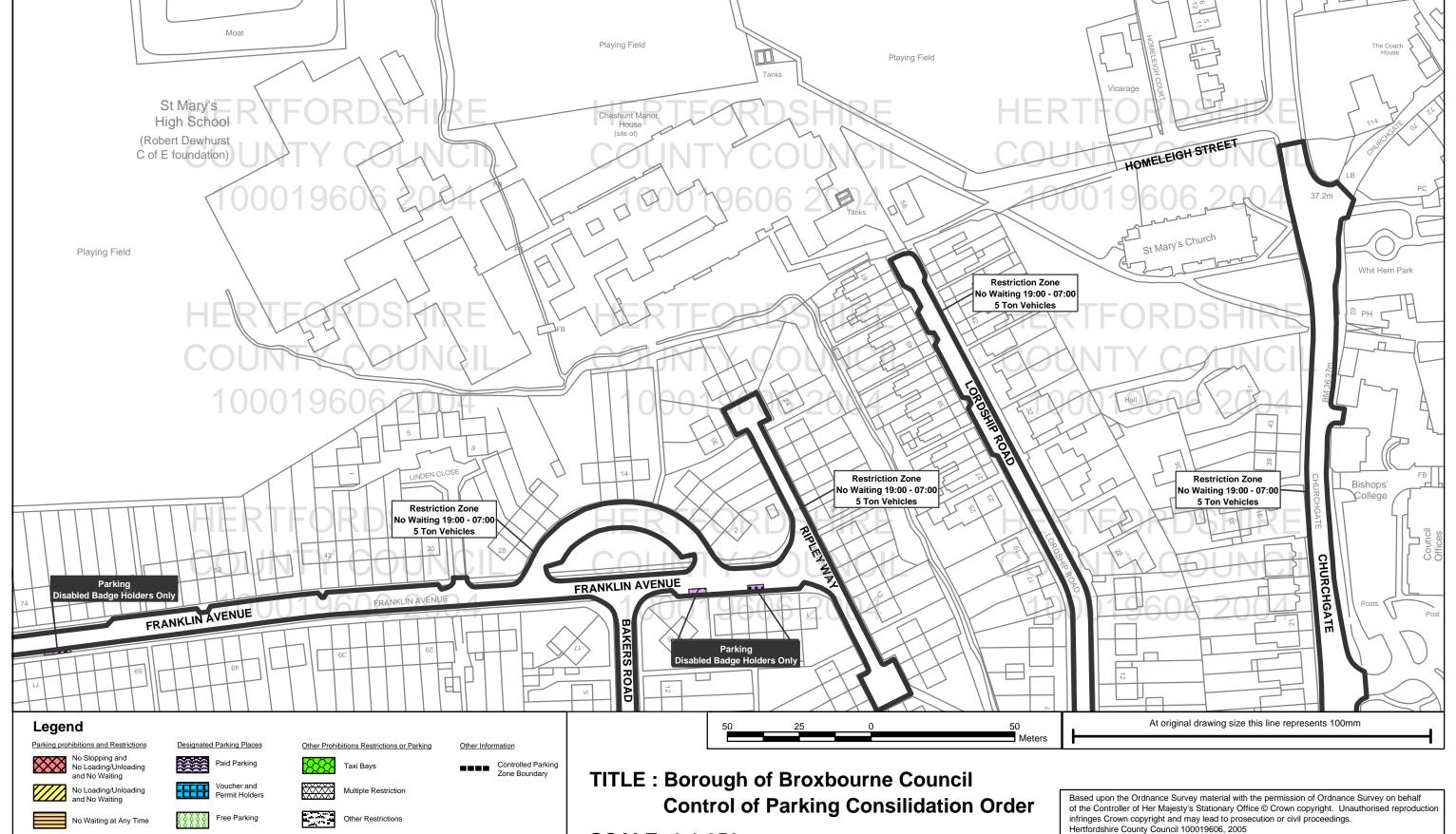
Disabled Parking

Loading Unloading

Restricted Waiting

Borough Of Broxbourne, Borough Offices, Bishops' College Churchgate Cheshunt Hertfordshire EN8 9XB

Sheet Revision Number:1 Sheet Active From: 09/05/2005



SCALE: 1:1,250

Hertfordshire County Council 100019606, 2005

All areas over which the provisions of the orders apply are defined by the shaded areas as shown on the following plans plus a contiguous area not indicated on the plans of verge and/or footway between the carriageway edge and the bighway boundary. At all times current legislation applies to

Plan No: BRX0362 Cheshunt

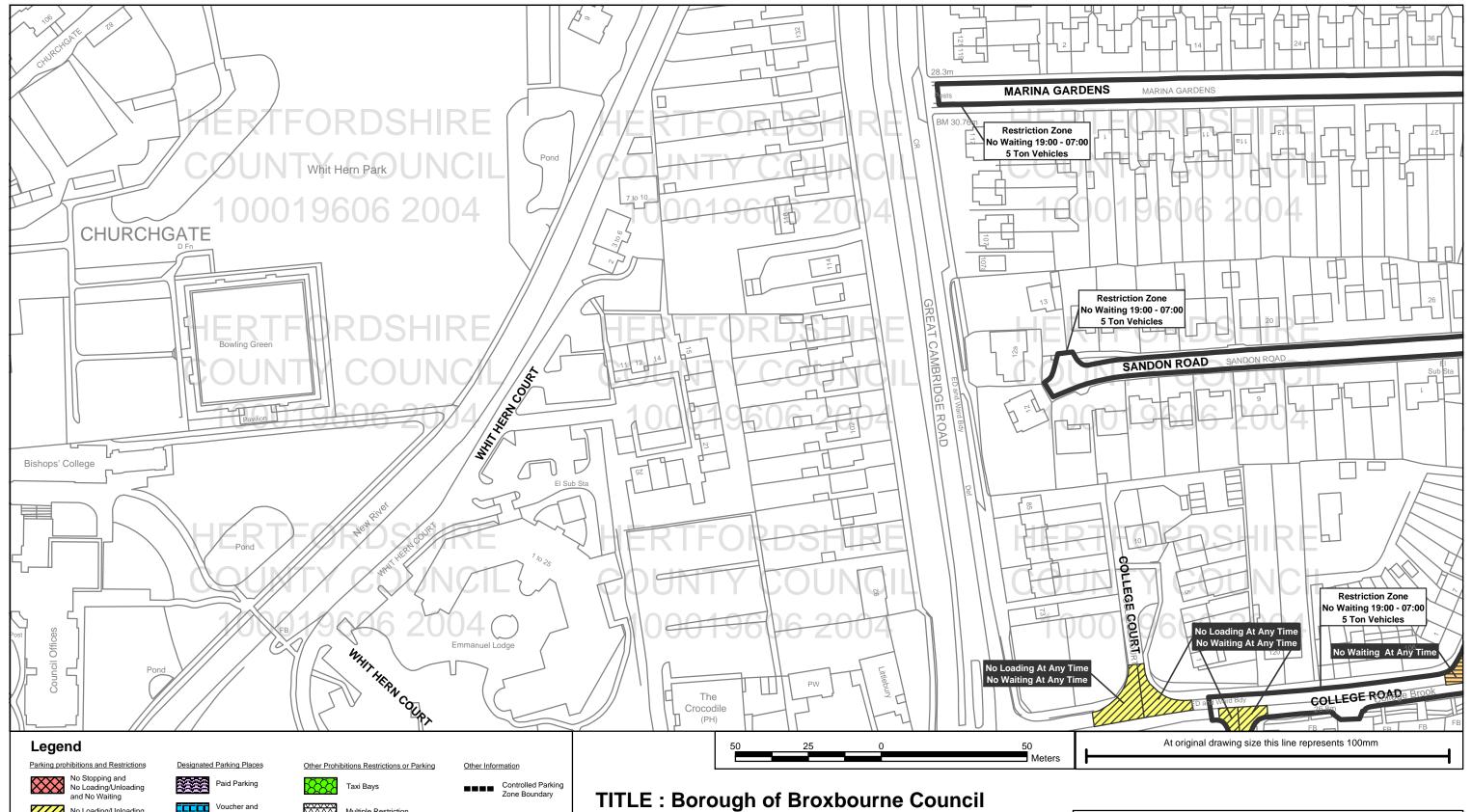


Hertfordshire County Council, County Hall, Pegs Lane, Hertford SG13 8DQ



Borough Of Broxbourne, **Borough Offices, Bishops' College Churchgate Cheshunt** Hertfordshire EN8 9XB

Sheet Revision Number:1 Sheet Active From: 09/05/2005



No Loading/Unloading

No Waiting at Any Time

Restricted Waiting

Free Parking

Disabled Parking

Loading Unloading

Total Restriction Zone (Can Occur in Conjunction

Other Restrictions

SCALE: 1:1,250

Control of Parking Consilidation Order

Based upon the Ordnance Survey material with the permission of Ordnance Survey on behalf of the Controller of Her Majesty's Stationary Office © Crown copyright. Unauthorised reproduction infringes Crown copyright and may lead to prosecution or civil proceedings. Hertfordshire County Council 100019606, 2005

Plan No: BRX0363 Cheshunt



Hertfordshire County Council, County Hall, Pegs Lane, Hertford SG13 8DQ

Free Parking

Disabled Parking

Loading Unloading

No Waiting at Any Time

Restricted Waiting

Other Restrictions

Total Restriction Zone

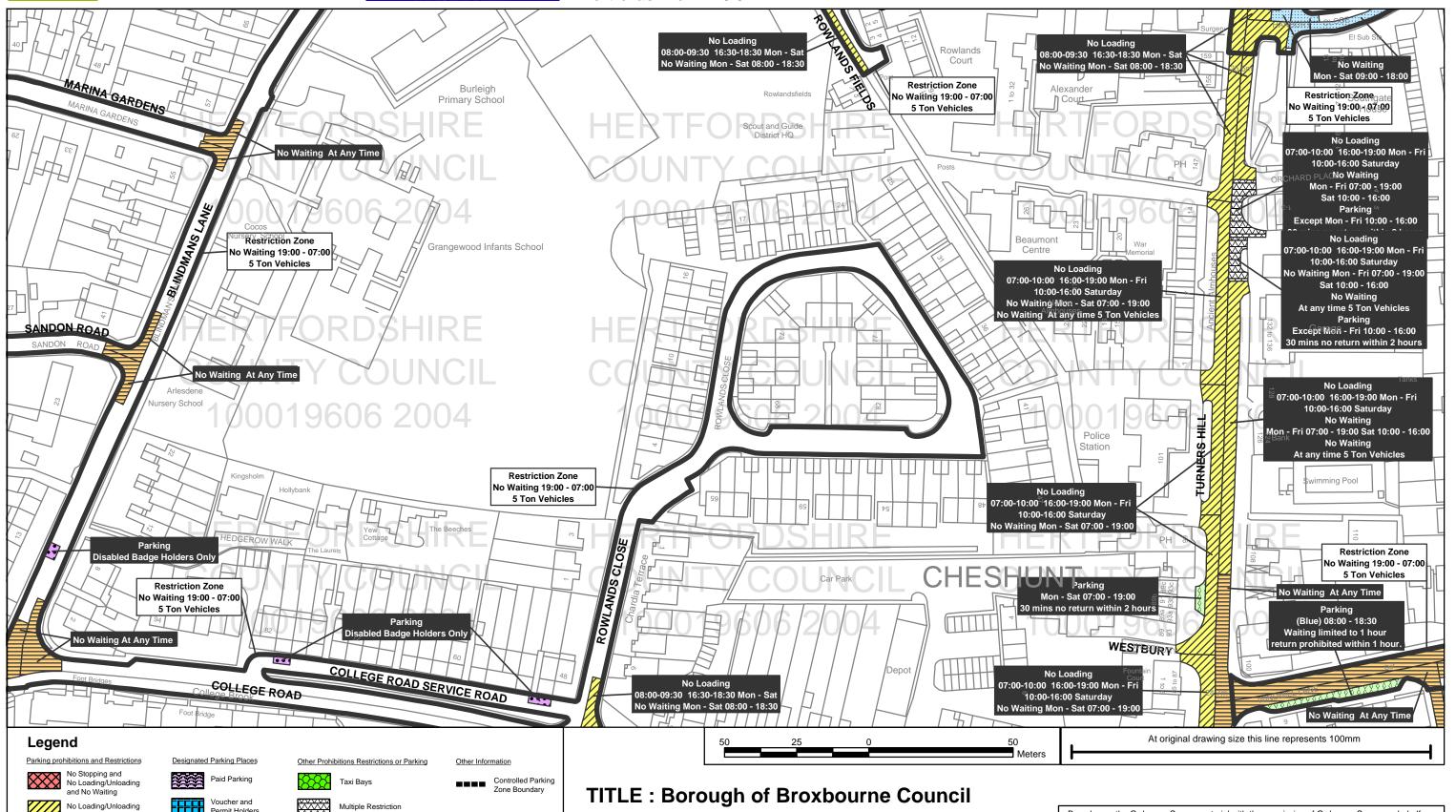
with Other Restrictions)

(Can Occur in Conjunction



Borough Of Broxbourne, **Borough Offices, Bishops' College Churchgate Cheshunt** Hertfordshire EN8 9XB

Sheet Revision Number:1 Sheet Active From: 09/05/2005



Control of Parking Consilidation Order

SCALE: 1:1,250

Based upon the Ordnance Survey material with the permission of Ordnance Survey on behalf of the Controller of Her Majesty's Stationary Office © Crown copyright. Unauthorised reproduction infringes Crown copyright and may lead to prosecution or civil proceedings. Hertfordshire County Council 100019606 2005

Plan No: BRX0364 Cheshunt



Hertfordshire County Council, County Hall, Pegs Lane, Hertford SG13 8DQ



Total Restriction Zone

with Other Restrictions)

(Can Occur in Conjunction

Disabled Parking

Loading Unloading

Restricted Waiting

Borough Of Broxbourne, Borough Offices, Bishops' College Churchgate Cheshunt Hertfordshire EN8 9XB

Sheet Revision Number:1 Sheet Active From: 09/05/2005

Hertfordshire County Council 100019606, 2005

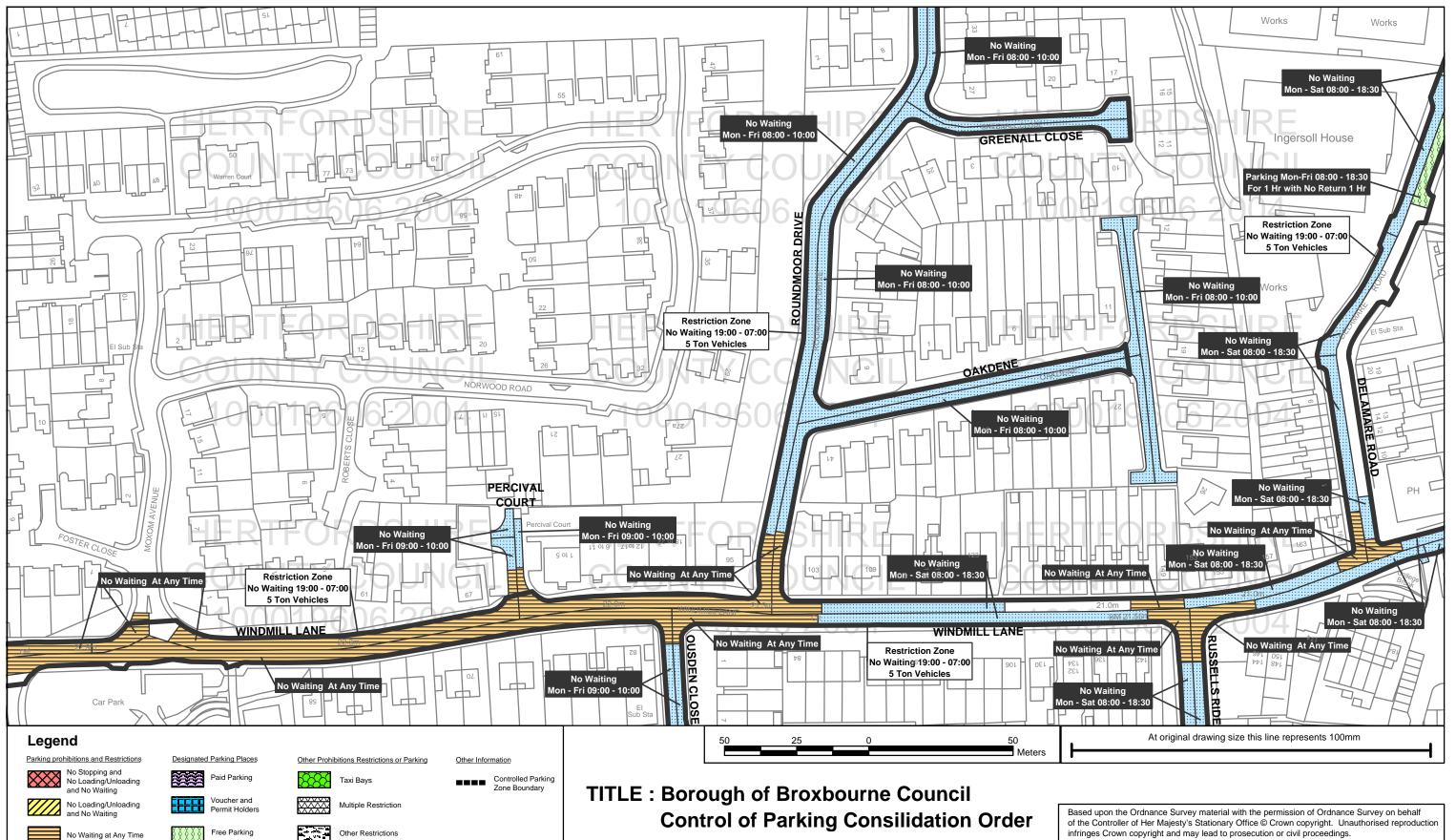
National Grid defined by the OSGB36 triangulation.

All areas over which the provisions of the orders apply are defined by the shaded areas as shown

on the following plans plus a contiguous area not indicated on the plans of verge and/or footway

all areas. The plans in this schedule are basedupon grid references of the Ordnance Survey

between the carriageway edge and the highway boundary. At all times current legislation applies to



SCALE: 1:1,250

Plan No: BRX0365 Cheshunt



Hertfordshire County Council, County Hall, Pegs Lane, Hertford SG13 8DQ

Free Parking

Disabled Parking

Loading Unloading

No Waiting at Any Time

Restricted Waiting

Other Restrictions

Total Restriction Zone

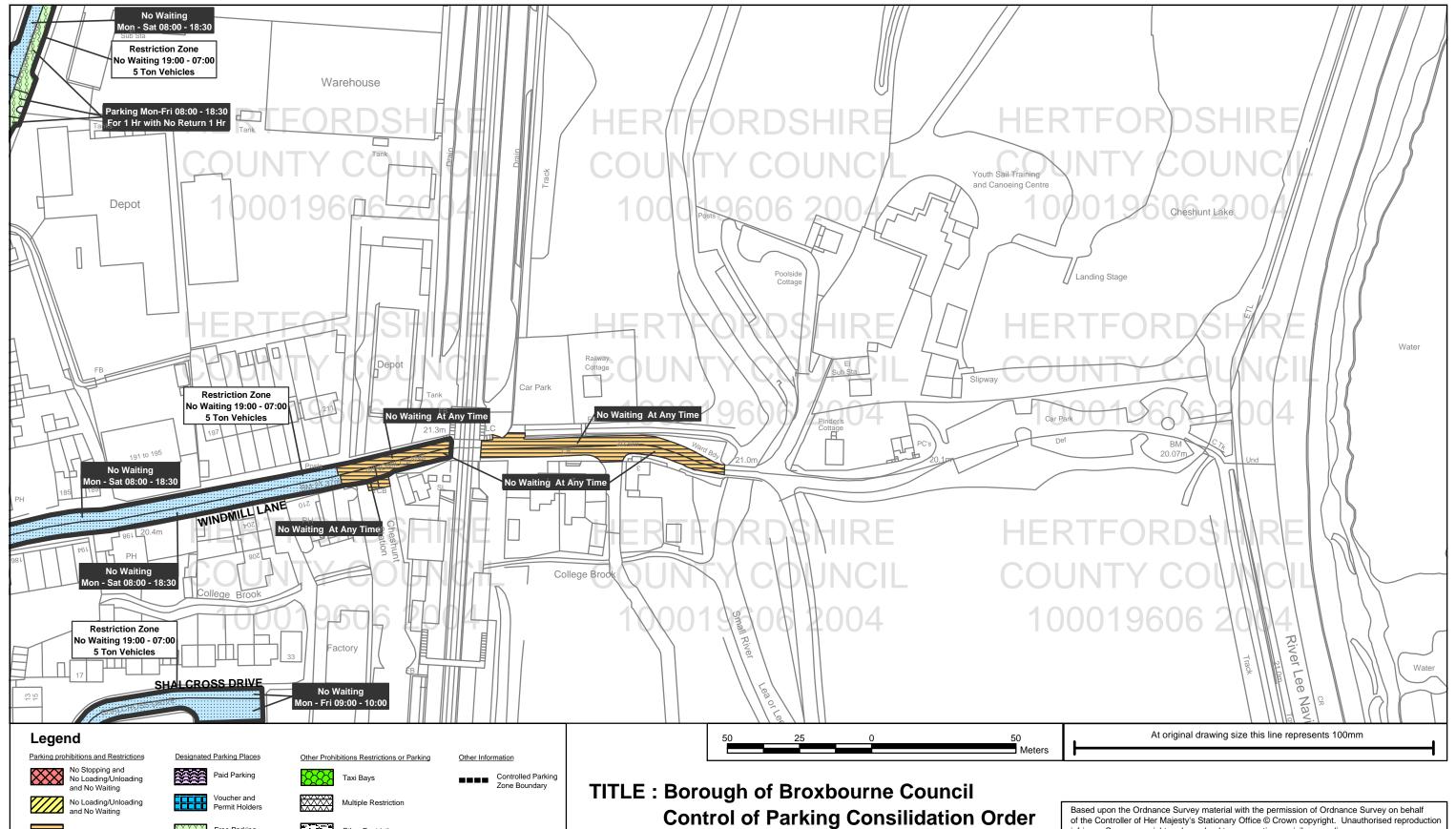
with Other Restrictions)

(Can Occur in Conjunction



Borough Of Broxbourne, **Borough Offices, Bishops' College Churchgate Cheshunt** Hertfordshire EN8 9XB

Sheet Revision Number:1 Sheet Active From: 09/05/2005



SCALE: 1:1,250

infringes Crown copyright and may lead to prosecution or civil proceedings. Hertfordshire County Council 100019606, 2005 All areas over which the provisions of the orders apply are defined by the shaded areas as shown on the following plans plus a contiguous area not indicated on the plans of verge and/or footway between the carriageway edge and the highway boundary. At all times current legislation applies to all areas. The plans in this schedule are basedupon grid references of the Ordnance Survey

National Grid defined by the OSGB36 triangulation.

Plan No: BRX0372 Cheshunt



Hertfordshire County Council, County Hall, Pegs Lane, Hertford SG13 8DQ



Total Restriction Zone

with Other Restrictions)

(Can Occur in Conjunction

Disabled Parking

Loading Unloading

Restricted Waiting

Borough Of Broxbourne, Borough Offices, Bishops' College Churchgate Cheshunt Hertfordshire EN8 9XB

Sheet Revision Number:1 Sheet Active From: 09/05/2005

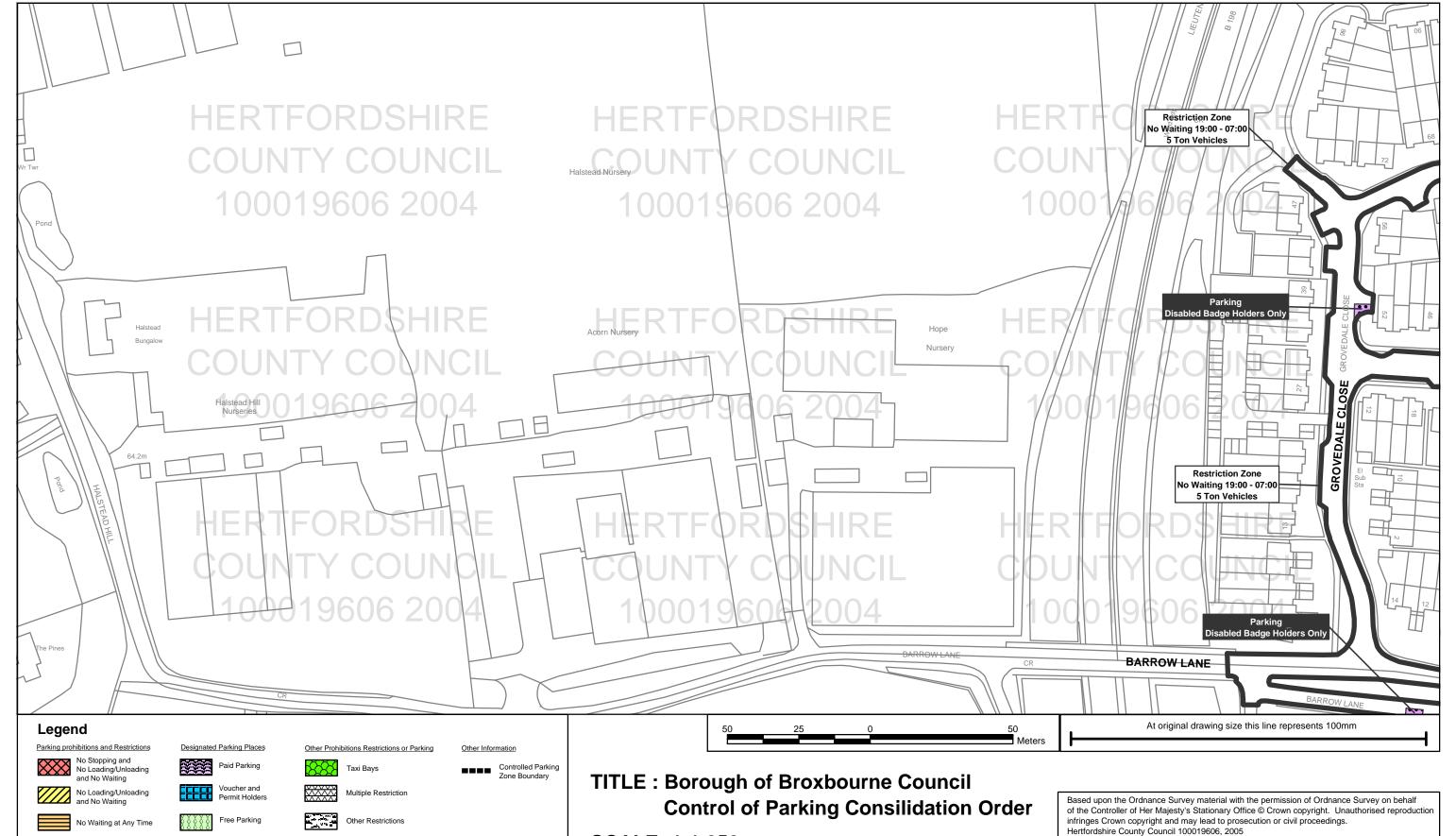
All areas over which the provisions of the orders apply are defined by the shaded areas as shown

on the following plans plus a contiguous area not indicated on the plans of verge and/or footway

all areas. The plans in this schedule are basedupon grid references of the Ordnance Survey

National Grid defined by the OSGB36 triangulation.

between the carriageway edge and the highway boundary. At all times current legislation applies to



SCALE: 1:1,250

Plan No: BRX0373 Cheshunt

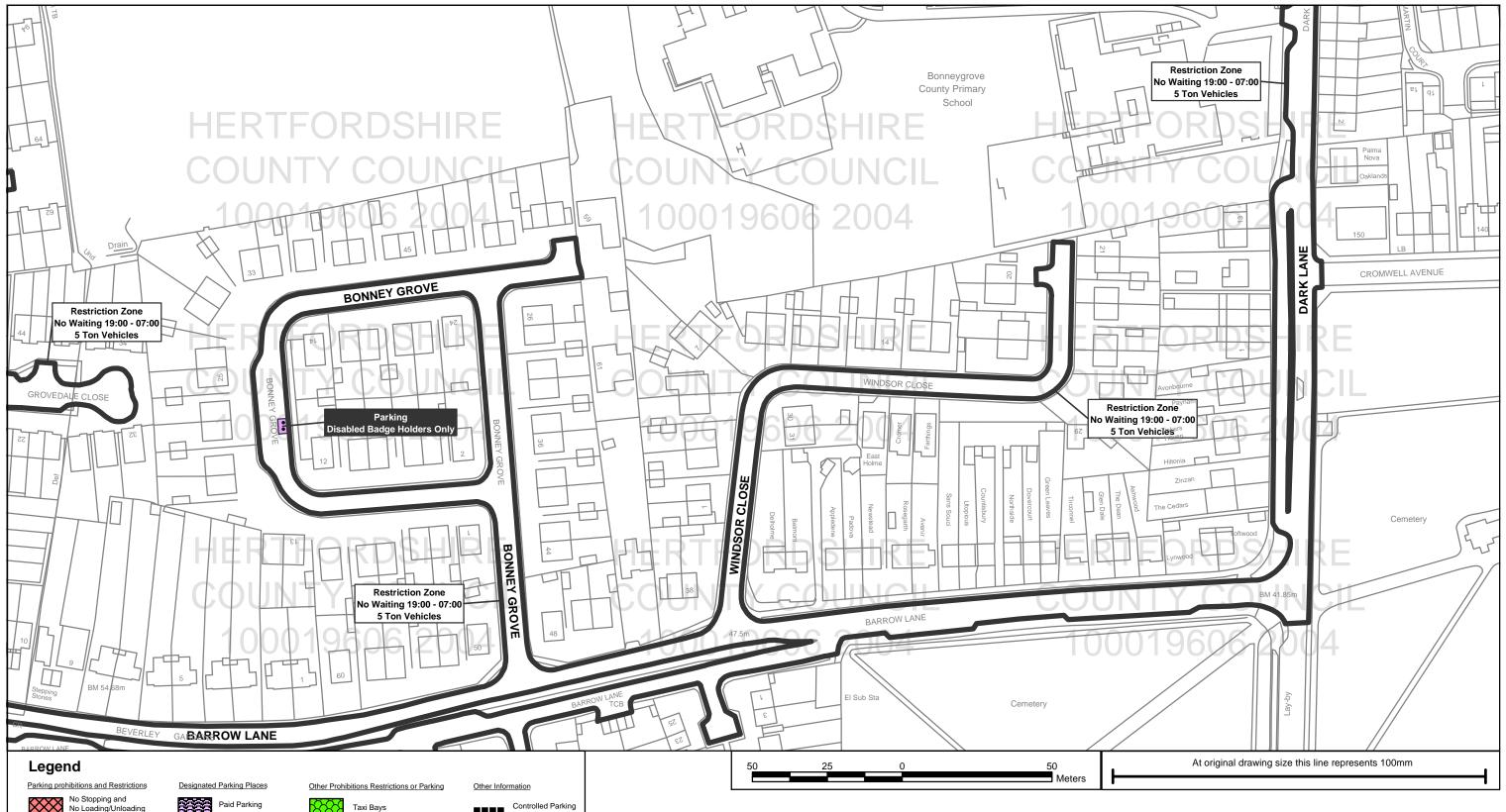


Hertfordshire County Council, County Hall, Pegs Lane, Hertford SG13 8DQ



Borough Of Broxbourne, **Borough Offices, Bishops' College Churchgate Cheshunt** Hertfordshire EN8 9XB

Sheet Revision Number:1 Sheet Active From: 09/05/2005



No Loading/Unloading

No Waiting at Any Time

Restricted Waiting

Voucher and

Free Parking

Disabled Parking

Loading Unloading

Other Restrictions

Total Restriction Zone (Can Occur in Conjunction **TITLE:** Borough of Broxbourne Council **Control of Parking Consilidation Order**

SCALE: 1:1,250

Based upon the Ordnance Survey material with the permission of Ordnance Survey on behalf of the Controller of Her Majesty's Stationary Office © Crown copyright. Unauthorised reproduction infringes Crown copyright and may lead to prosecution or civil proceedings. Hertfordshire County Council 100019606, 2005

Plan No: BRX0374 Cheshunt



Hertfordshire County Council, **County Hall, Pegs Lane,** Hertford SG13 8DQ



Borough Of Broxbourne, **Borough Offices, Bishops' College Churchgate Cheshunt** Hertfordshire EN8 9XB

Sheet Revision Number:1 Sheet Active From: 09/05/2005



No Loading/Unloading

No Waiting at Any Time

Restricted Waiting

Voucher and

Free Parking

Disabled Parking

Loading Unloading

Total Restriction Zone (Can Occur in Conjunction with Other Restrictions)

Other Restrictions

TITLE: Borough of Broxbourne Council **Control of Parking Consilidation Order**

SCALE: 1:1,250

Based upon the Ordnance Survey material with the permission of Ordnance Survey on behalf of the Controller of Her Majesty's Stationary Office © Crown copyright. Unauthorised reproduction infringes Crown copyright and may lead to prosecution or civil proceedings. Hertfordshire County Council 100019606, 2005

Plan No: BRX0375 Cheshunt

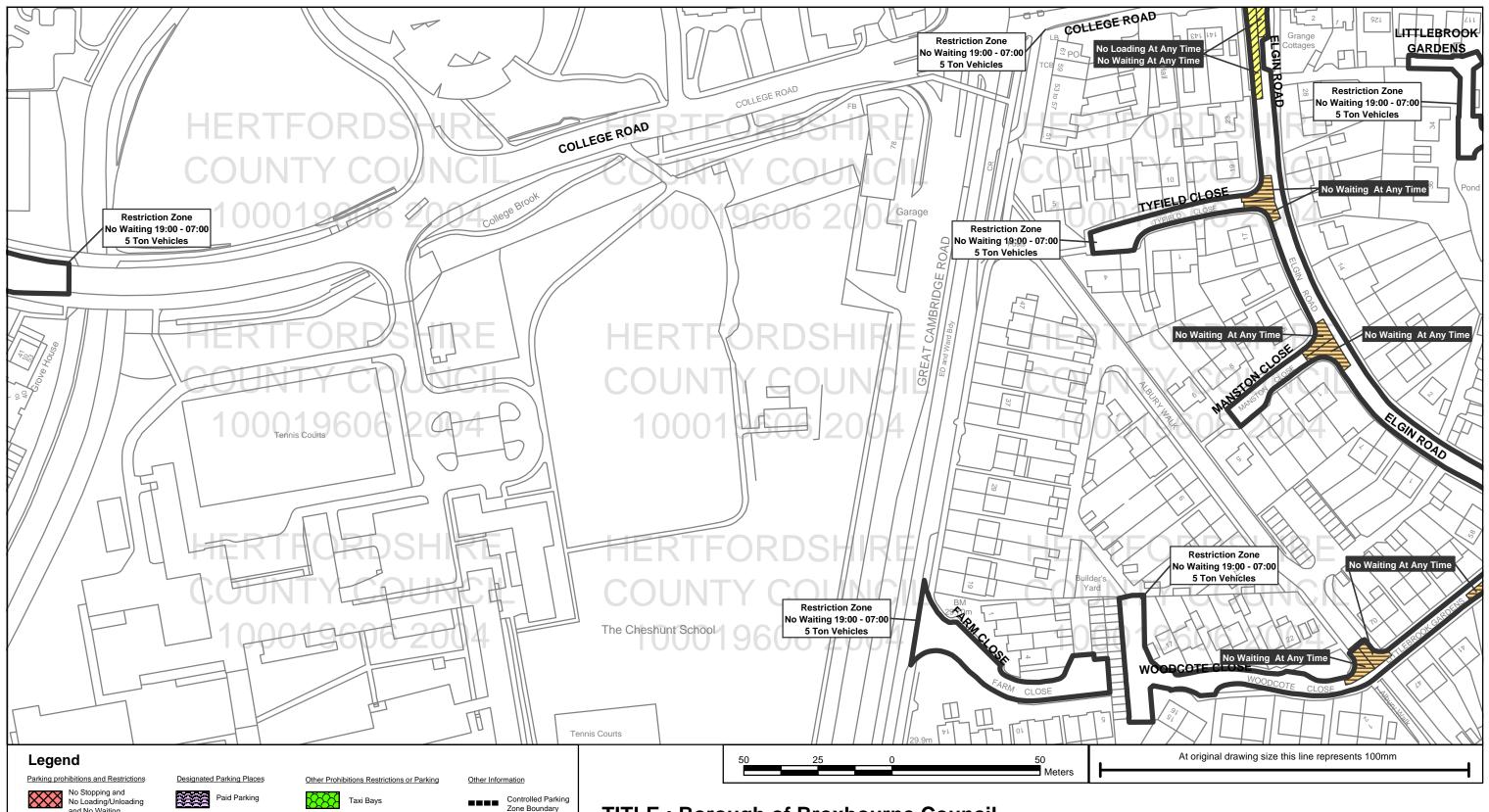


Hertfordshire County Council, County Hall, Pegs Lane, Hertford SG13 8DQ



Borough Of Broxbourne, **Borough Offices, Bishops' College Churchgate Cheshunt** Hertfordshire EN8 9XB

Sheet Revision Number:1 Sheet Active From: 09/05/2005



No Loading/Unloading

No Waiting at Any Time

Restricted Waiting

Voucher and

Free Parking

Disabled Parking

Loading Unloading

Other Restrictions

Total Restriction Zone (Can Occur in Conjunction

SCALE: 1:1,250

TITLE: Borough of Broxbourne Council **Control of Parking Consilidation Order**

Based upon the Ordnance Survey material with the permission of Ordnance Survey on behalf of the Controller of Her Majesty's Stationary Office © Crown copyright. Unauthorised reproduction infringes Crown copyright and may lead to prosecution or civil proceedings. Hertfordshire County Council 100019606, 2005

Plan No: BRX0376 Cheshunt



Hertfordshire County Council, County Hall, Pegs Lane, Hertford SG13 8DQ

Disabled Parking

Loading Unloading

(Can Occur in Conjunction

with Other Restrictions)

Restricted Waiting



Borough Of Broxbourne, **Borough Offices, Bishops' College Churchgate Cheshunt** Hertfordshire EN8 9XB

Sheet Revision Number:1 Sheet Active From: 09/05/2005

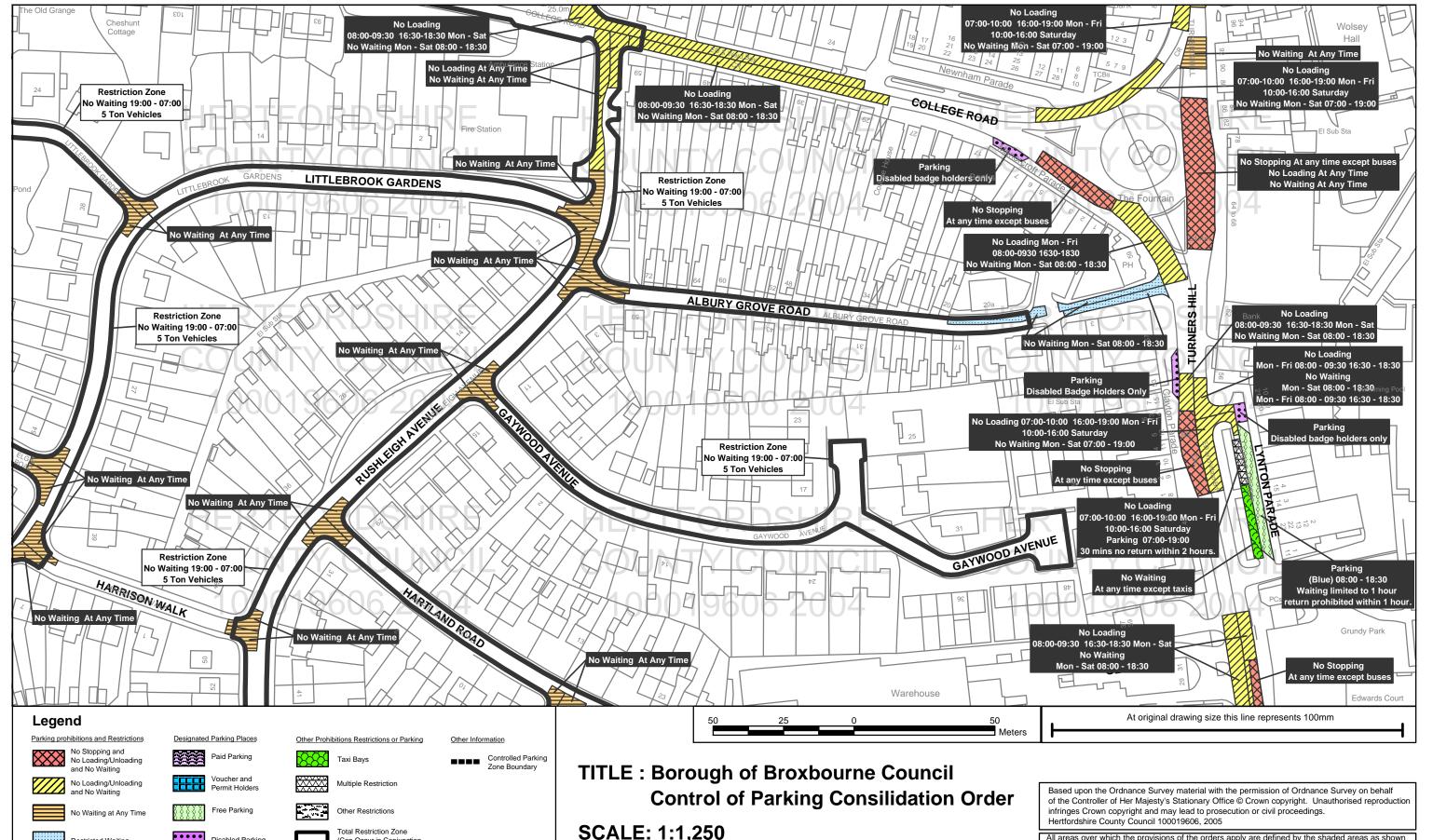
All areas over which the provisions of the orders apply are defined by the shaded areas as shown

on the following plans plus a contiguous area not indicated on the plans of verge and/or footway

all areas. The plans in this schedule are basedupon grid references of the Ordnance Survey

National Grid defined by the OSGB36 triangulation.

between the carriageway edge and the highway boundary. At all times current legislation applies to



Plan No: BRX0377 Cheshunt



Hertfordshire County Council, County Hall, Pegs Lane, Hertford SG13 8DQ



Total Restriction Zone

with Other Restrictions)

(Can Occur in Conjunction

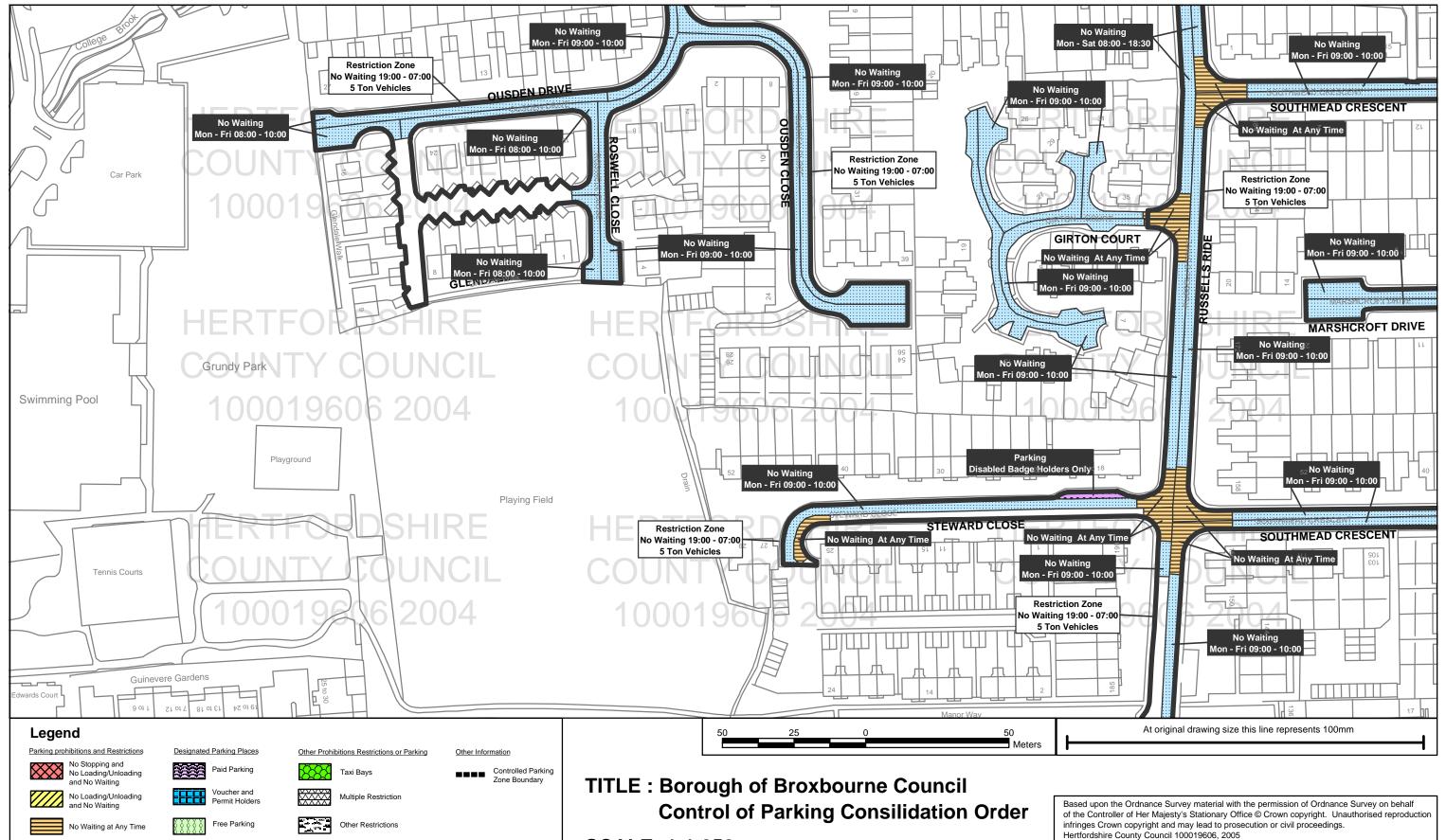
Disabled Parking

Loading Unloading

Restricted Waiting

Borough Of Broxbourne, Borough Offices, Bishops' College Churchgate Cheshunt Hertfordshire EN8 9XB

Sheet Revision Number:1 Sheet Active From: 09/05/2005



SCALE: 1:1,250

Plan No: BRX0378 Cheshunt

Voucher and Permit Holders

Free Parking

Disabled Parking

Loading Unloading

No Loading/Unloading

No Waiting at Any Time

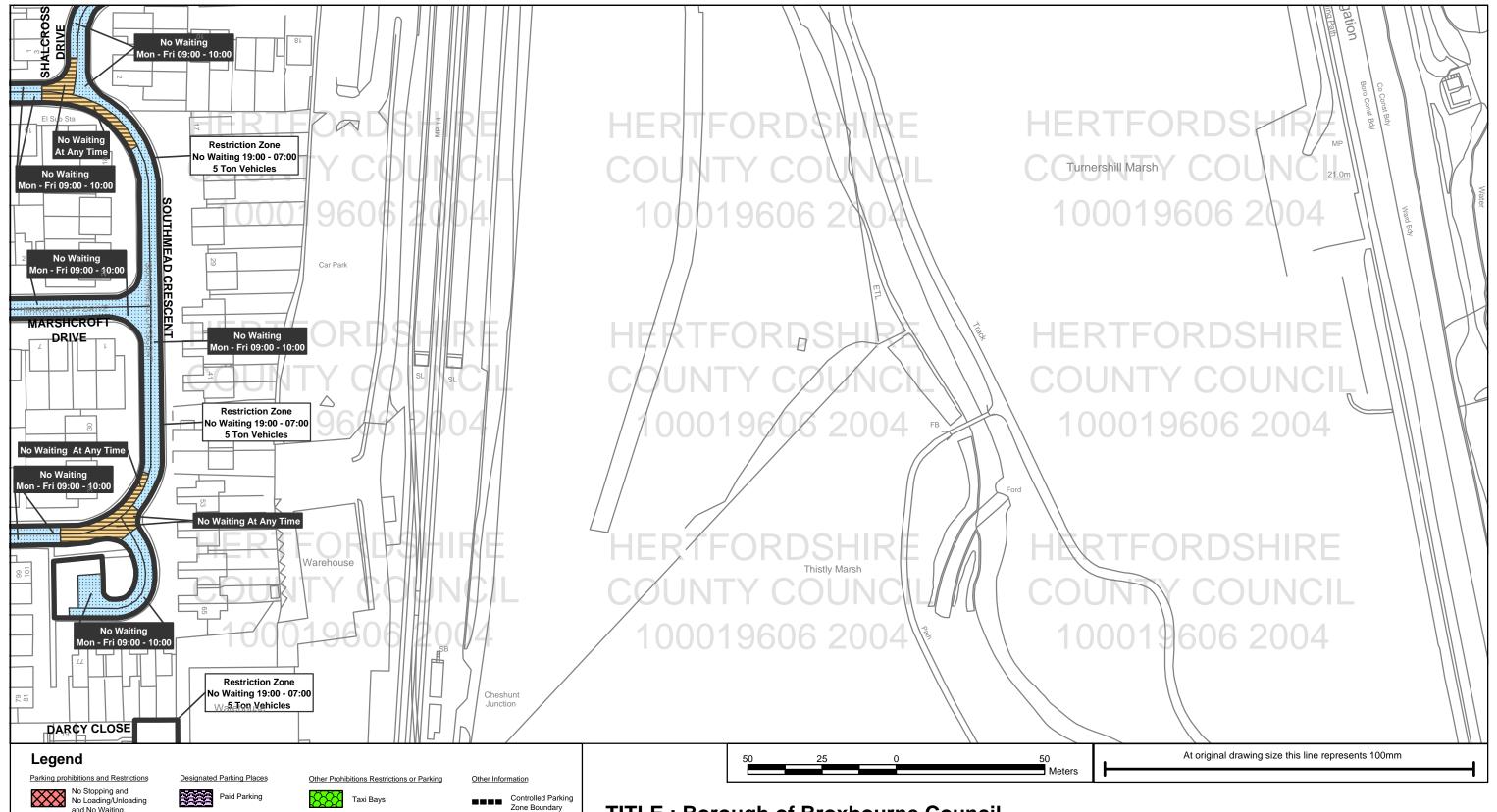
Restricted Waiting



Hertfordshire County Council, BOROUGH OF BROXBOURNE

Borough Of Broxbourne, **Borough Offices, Bishops' College Churchgate Cheshunt** Hertfordshire EN8 9XB

Sheet Revision Number:1 Sheet Active From: 09/05/2005



Other Restrictions

Total Restriction Zone

with Other Restrictions)

(Can Occur in Conjunction

TITLE: Borough of Broxbourne Council **Control of Parking Consilidation Order**

SCALE: 1:1,250

Based upon the Ordnance Survey material with the permission of Ordnance Survey on behalf of the Controller of Her Majesty's Stationary Office © Crown copyright. Unauthorised reproduction infringes Crown copyright and may lead to prosecution or civil proceedings. Hertfordshire County Council 100019606, 2005

Plan No: BRX0387 Cheshunt

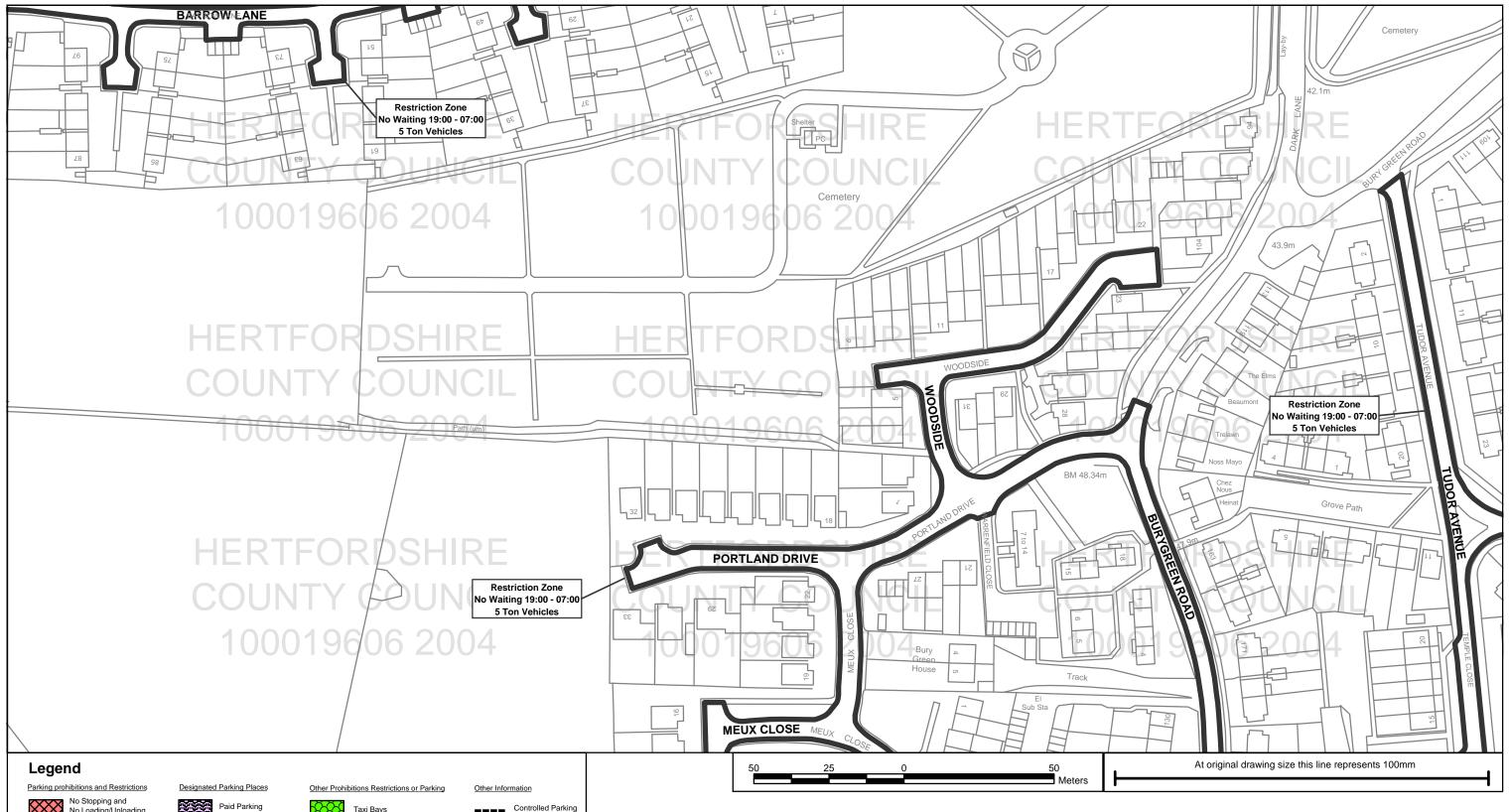


Hertfordshire County Council, County Hall, Pegs Lane, Hertford SG13 8DQ



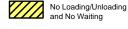
Borough Of Broxbourne, **Borough Offices, Bishops' College Churchgate Cheshunt** Hertfordshire EN8 9XB

Sheet Revision Number:1 Sheet Active From: 09/05/2005





No Loading/Unloading and No Waiting





No Waiting at Any Time





Free Parking



Disabled Parking

Voucher and Permit Holders



Other Restrictions

Total Restriction Zone

with Other Restrictions)

(Can Occur in Conjunction

Controlled Parking

TITLE: Borough of Broxbourne Council **Control of Parking Consilidation Order**

SCALE: 1:1,250

Based upon the Ordnance Survey material with the permission of Ordnance Survey on behalf of the Controller of Her Majesty's Stationary Office © Crown copyright. Unauthorised reproduction infringes Crown copyright and may lead to prosecution or civil proceedings. Hertfordshire County Council 100019606, 2005

Plan No: BRX0388 Cheshunt

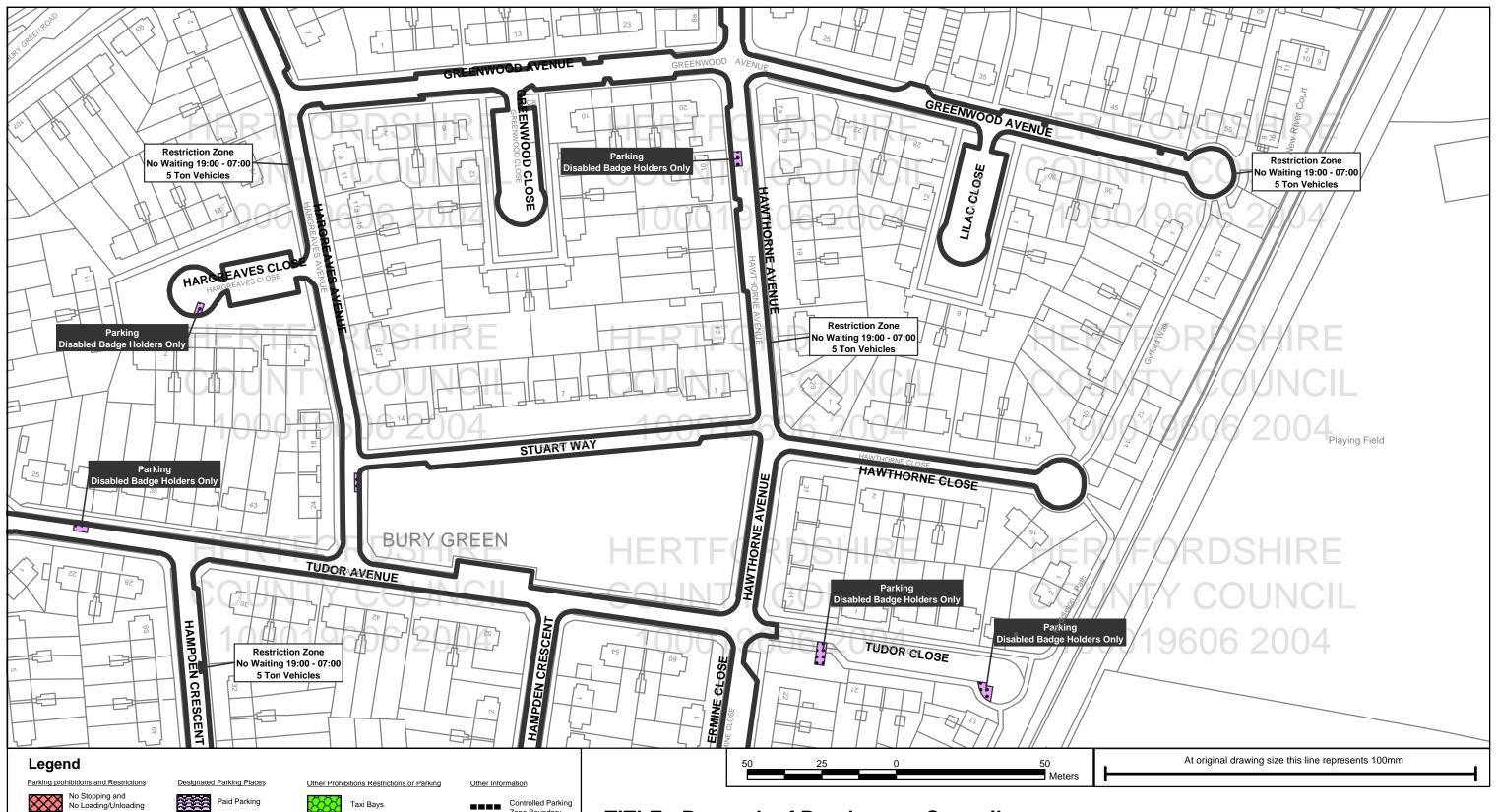


Hertfordshire County Council, County Hall, Pegs Lane, Hertford SG13 8DQ



Borough Of Broxbourne, **Borough Offices, Bishops' College Churchgate Cheshunt** Hertfordshire EN8 9XB

Sheet Revision Number:1 Sheet Active From: 09/05/2005



and No Waiting No Loading/Unloading

No Waiting at Any Time

Restricted Waiting

Voucher and

Other Restrictions

Free Parking

Disabled Parking

Loading Unloading

Total Restriction Zone (Can Occur in Conjunction

TITLE: Borough of Broxbourne Council **Control of Parking Consilidation Order**

SCALE: 1:1,250

Based upon the Ordnance Survey material with the permission of Ordnance Survey on behalf of the Controller of Her Majesty's Stationary Office © Crown copyright. Unauthorised reproduction infringes Crown copyright and may lead to prosecution or civil proceedings. Hertfordshire County Council 100019606, 2005

Plan No: BRX0390 Cheshunt

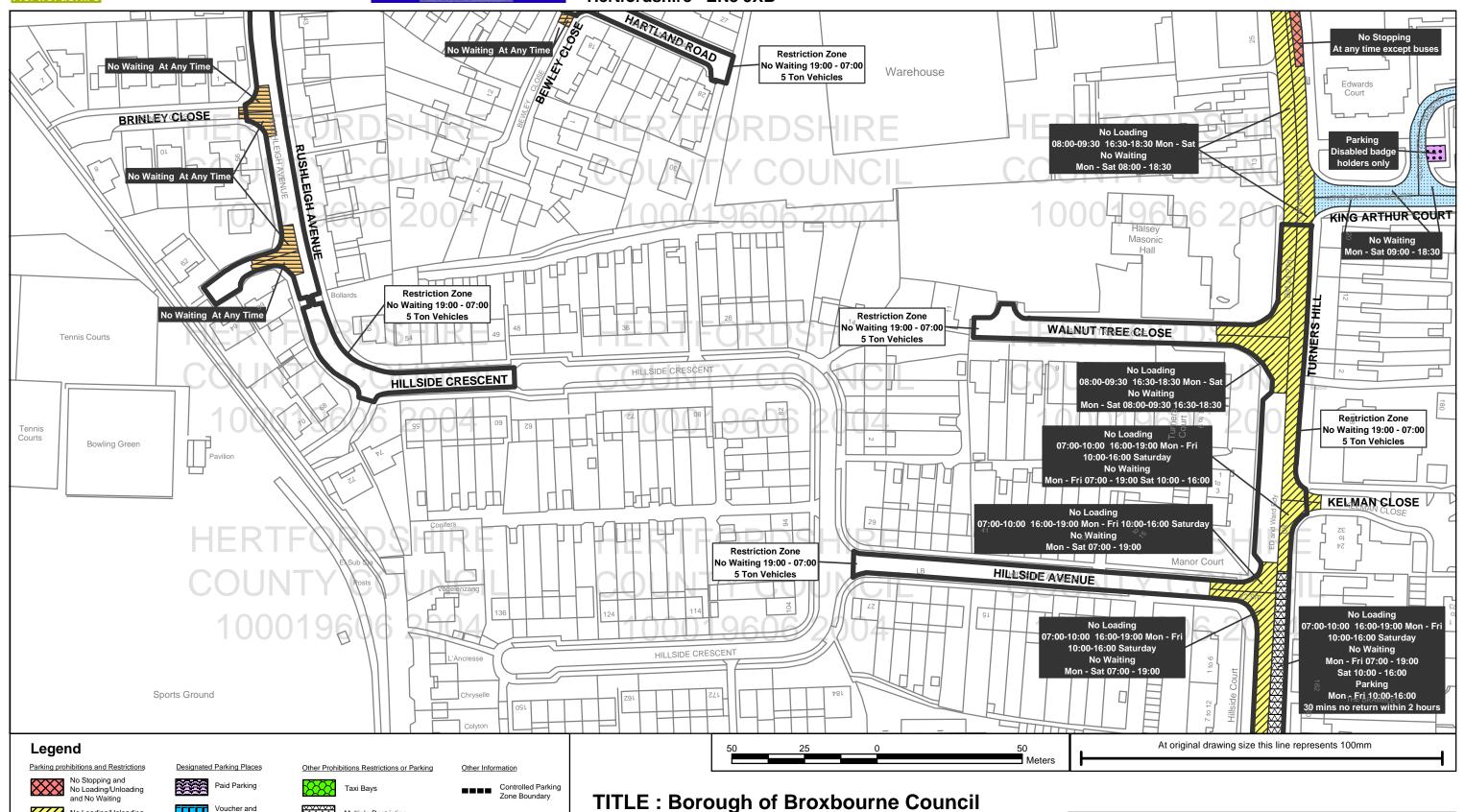


Hertfordshire County Council, **County Hall, Pegs Lane,** Hertford SG13 8DQ



Borough Of Broxbourne, **Borough Offices, Bishops' College Churchgate Cheshunt** Hertfordshire EN8 9XB

Sheet Revision Number:1 Sheet Active From: 09/05/2005



No Loading/Unloading

No Waiting at Any Time

Restricted Waiting

Free Parking

Disabled Parking Loading Unloading

Other Restrictions

Total Restriction Zone (Can Occur in Conjunction with Other Restrictions)

Control of Parking Consilidation Order

SCALE: 1:1,250

Based upon the Ordnance Survey material with the permission of Ordnance Survey on behalf of the Controller of Her Majesty's Stationary Office © Crown copyright. Unauthorised reproduction infringes Crown copyright and may lead to prosecution or civil proceedings. Hertfordshire County Council 100019606, 2005

Plan No: BRX0391 Cheshunt

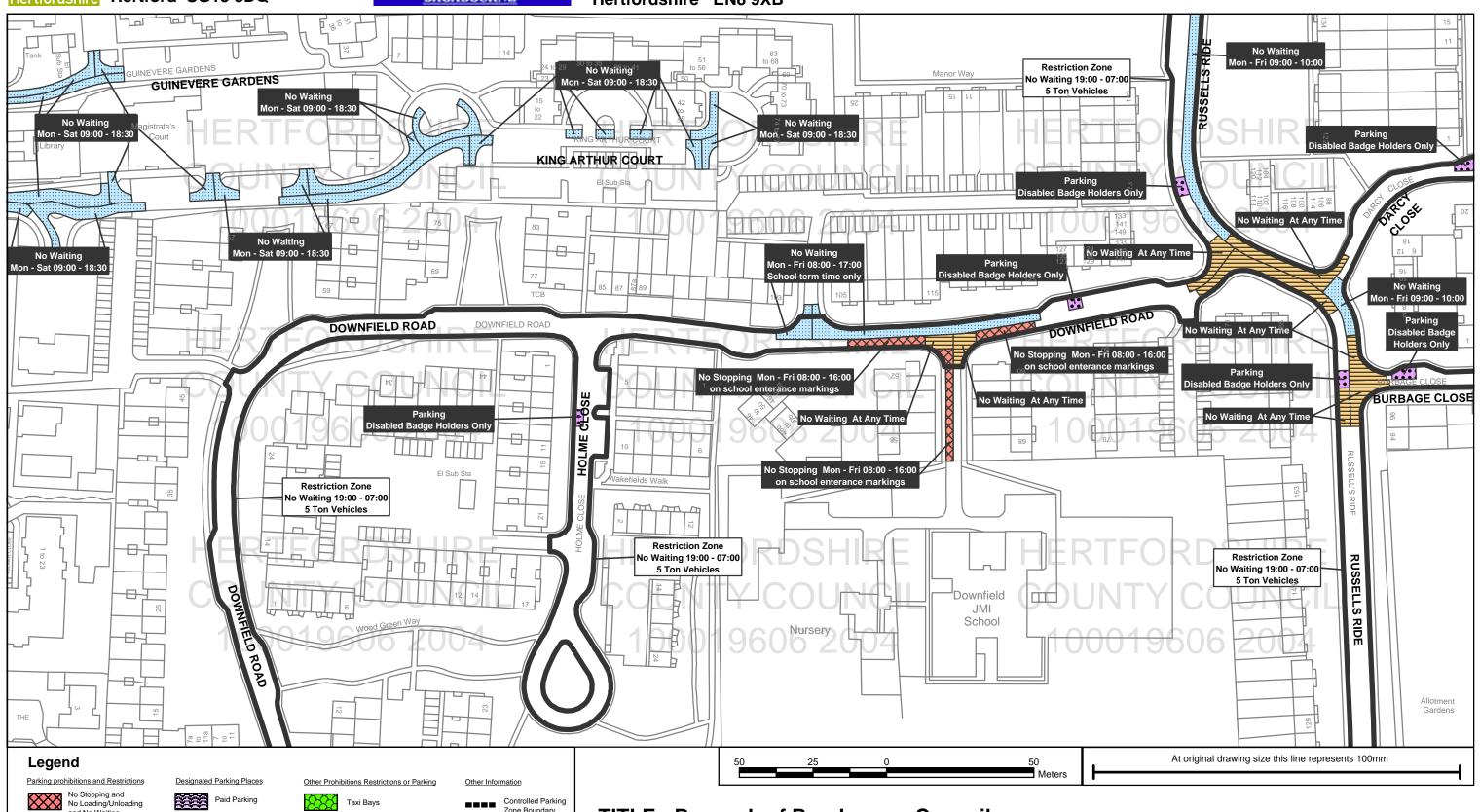


Hertfordshire County Council, **County Hall, Pegs Lane,** Hertford SG13 8DQ



Borough Of Broxbourne, **Borough Offices, Bishops' College Churchgate Cheshunt** Hertfordshire EN8 9XB

Sheet Revision Number:1 Sheet Active From: 09/05/2005



and No Waiting Voucher and

No Loading/Unloading Free Parking No Waiting at Any Time

Disabled Parking Restricted Waiting

Loading Unloading

Other Restrictions

Total Restriction Zone

with Other Restrictions)

(Can Occur in Conjunction

SCALE: 1:1,250

TITLE: Borough of Broxbourne Council **Control of Parking Consilidation Order**

Based upon the Ordnance Survey material with the permission of Ordnance Survey on behalf of the Controller of Her Majesty's Stationary Office © Crown copyright. Unauthorised reproduction infringes Crown copyright and may lead to prosecution or civil proceedings. Hertfordshire County Council 100019606, 2005

Plan No: BRX0392 Cheshunt

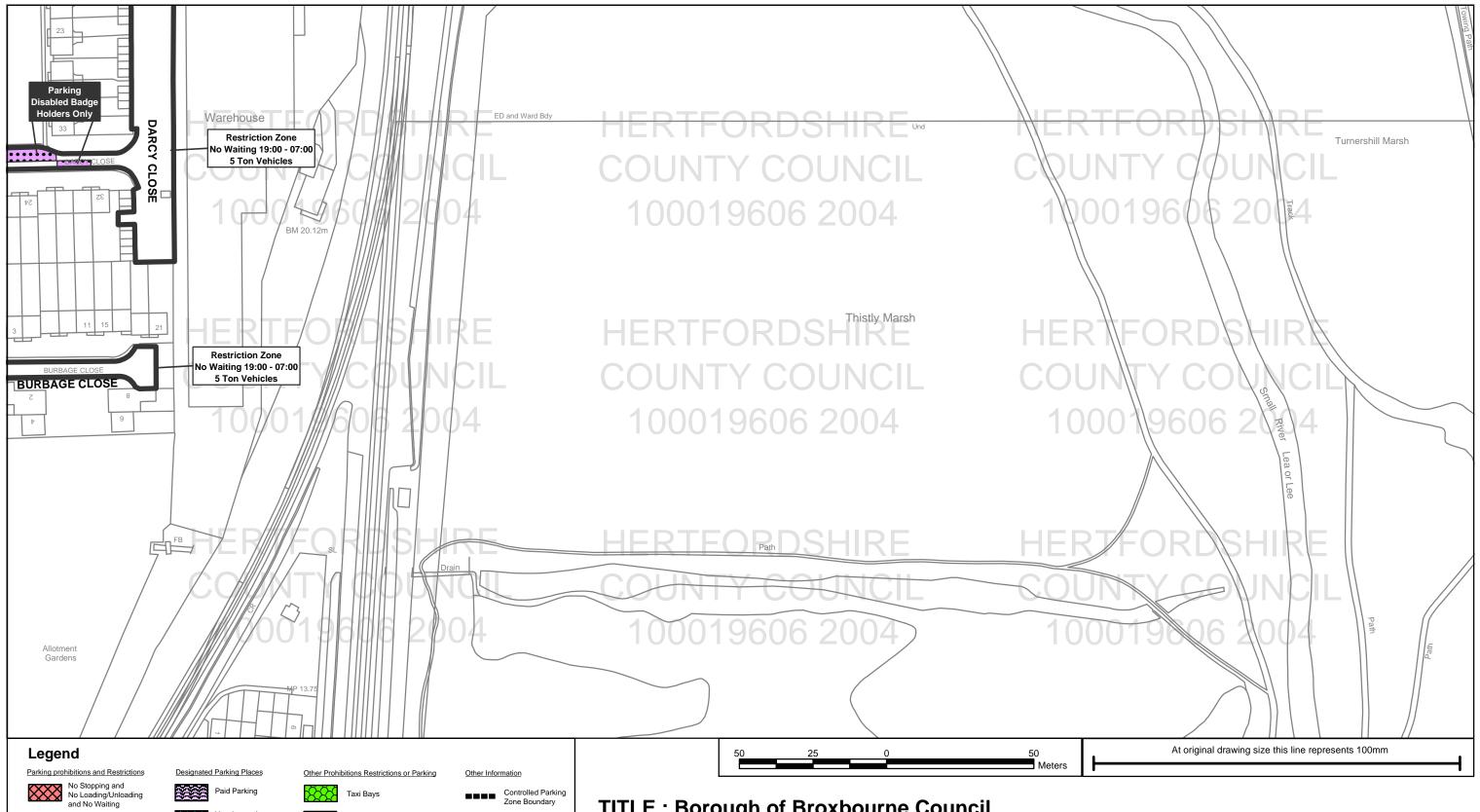


Hertfordshire County Council, County Hall, Pegs Lane, Hertford SG13 8DQ



Borough Of Broxbourne, Borough Offices, Bishops' College Churchgate Cheshunt Hertfordshire EN8 9XB

Sheet Revision Number:1 Sheet Active From: 09/05/2005



No Loading/Unloading and No Waiting

No Loading/Unloading and No Waiting

No Waiting at Any Time

Paid Parking

Taxi Bays

Taxi Bays

Controlled Parking Zone Boundary

Multiple Restriction

Other Restrictions

Total Restriction Zone

(Can Occur in Conjunction

with Other Restrictions)

Disabled Parking

Loading Unloading

Restricted Waiting

TITLE : Borough of Broxbourne Council
Control of Parking Consilidation Order

SCALE: 1:1,250

Based upon the Ordnance Survey material with the permission of Ordnance Survey on behalf of the Controller of Her Majesty's Stationary Office © Crown copyright. Unauthorised reproduction infringes Crown copyright and may lead to prosecution or civil proceedings. Hertfordshire County Council 100019606, 2005

Plan No: BRX0401 Cheshunt



Hertfordshire County Council, County Hall, Pegs Lane, Hertford SG13 8DQ



Borough Of Broxbourne, **Borough Offices, Bishops' College Churchgate Cheshunt** Hertfordshire EN8 9XB

Sheet Revision Number:1 Sheet Active From: 09/05/2005





No Loading/Unloading and No Waiting No Loading/Unloading



No Waiting at Any Time



Restricted Waiting

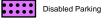


Voucher and Permit Holders



Free Parking







Loading Unloading

Other Restrictions

Total Restriction Zone

(Can Occur in Conjunction

Multiple Restriction

Controlled Parking

SCALE: 1:1,250

TITLE: Borough of Broxbourne Council **Control of Parking Consilidation Order**

Based upon the Ordnance Survey material with the permission of Ordnance Survey on behalf of the Controller of Her Majesty's Stationary Office © Crown copyright. Unauthorised reproduction infringes Crown copyright and may lead to prosecution or civil proceedings. Hertfordshire County Council 100019606, 2005

Plan No: BRX0402 Cheshunt

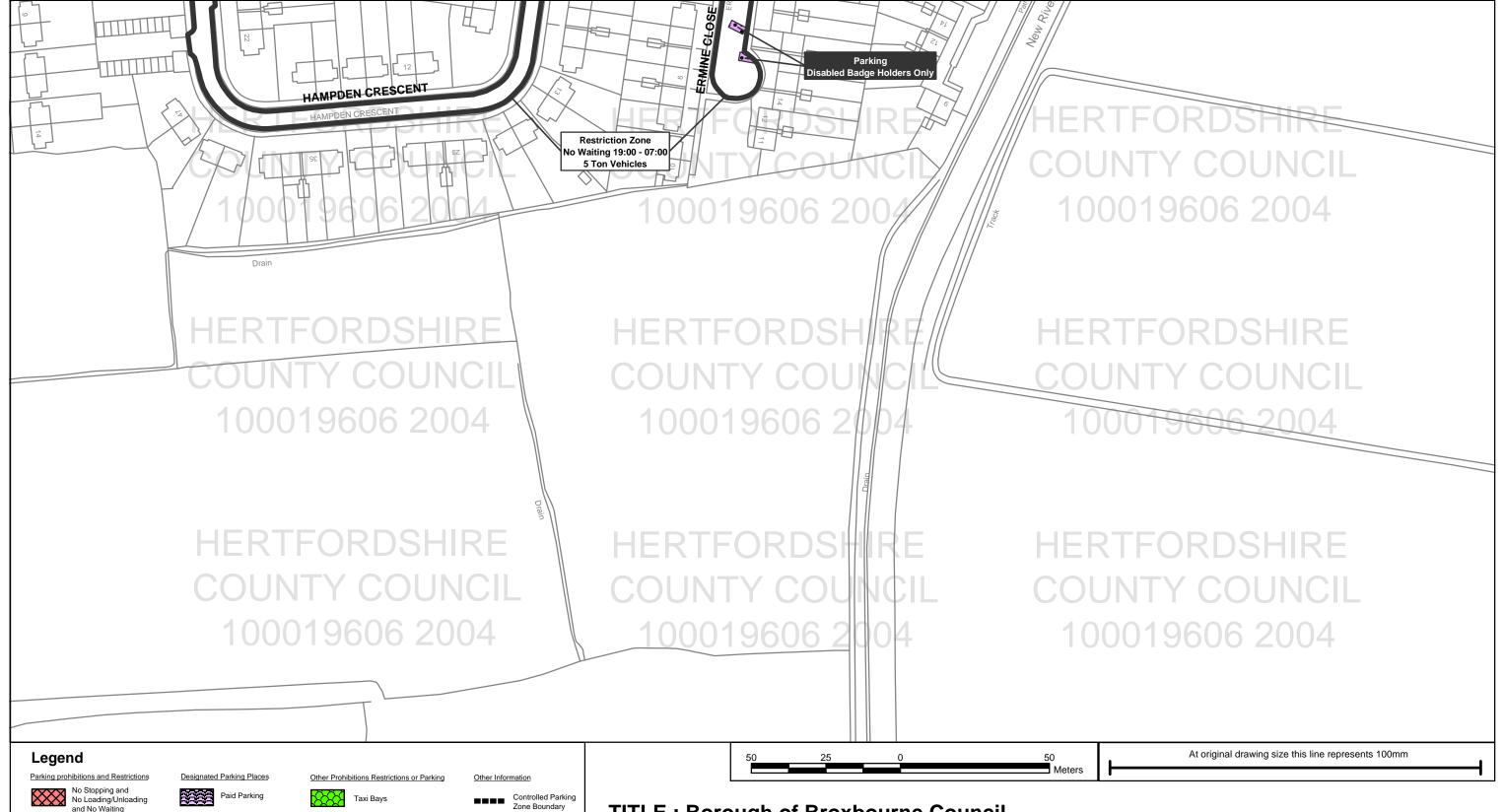


Hertfordshire County Council, **County Hall, Pegs Lane,** Hertford SG13 8DQ



Borough Of Broxbourne, **Borough Offices, Bishops' College Churchgate Cheshunt** Hertfordshire EN8 9XB

Sheet Revision Number:1 Sheet Active From: 09/05/2005



No Waiting at Any Time

No Loading/Unloading

Restricted Waiting

Voucher and Permit Holders

Free Parking

Disabled Parking

Loading Unloading

Multiple Restriction

Other Restrictions

Total Restriction Zone

(Can Occur in Conjunction

SCALE: 1:1,250

TITLE: Borough of Broxbourne Council **Control of Parking Consilidation Order**

Based upon the Ordnance Survey material with the permission of Ordnance Survey on behalf of the Controller of Her Majesty's Stationary Office © Crown copyright. Unauthorised reproduction infringes Crown copyright and may lead to prosecution or civil proceedings. Hertfordshire County Council 100019606, 2005

Plan No: BRX0404 Cheshunt



Hertfordshire County Council, County Hall, Pegs Lane, Hertford SG13 8DQ



with Other Restrictions)

Loading Unloading

Borough Of Broxbourne, Borough Offices, Bishops' College Churchgate Cheshunt Hertfordshire EN8 9XB

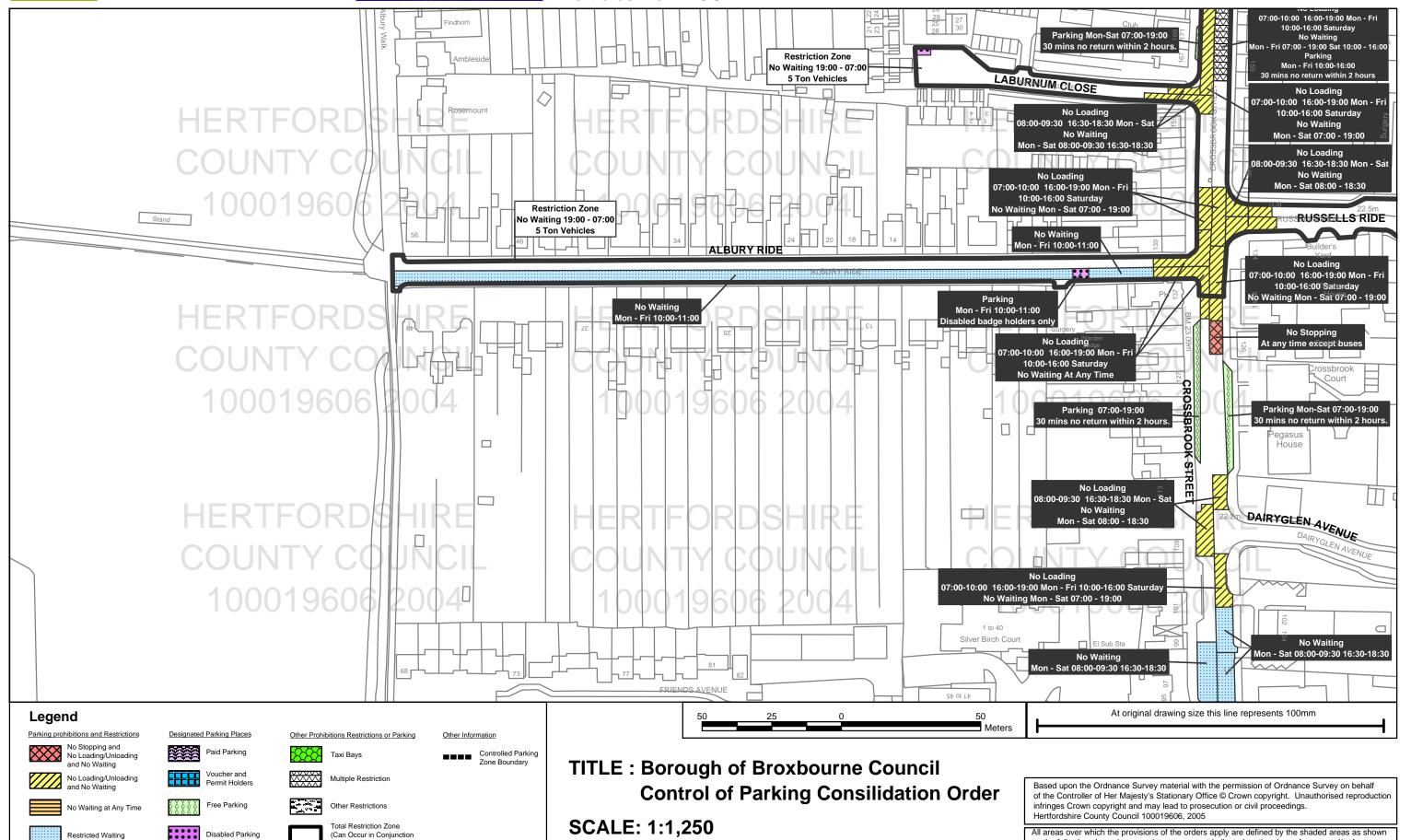
Sheet Revision Number:1 Sheet Active From: 09/05/2005

on the following plans plus a contiguous area not indicated on the plans of verge and/or footway

all areas. The plans in this schedule are basedupon grid references of the Ordnance Survey

National Grid defined by the OSGB36 triangulation.

between the carriageway edge and the highway boundary. At all times current legislation applies to



Plan No: BRX0405 Cheshunt

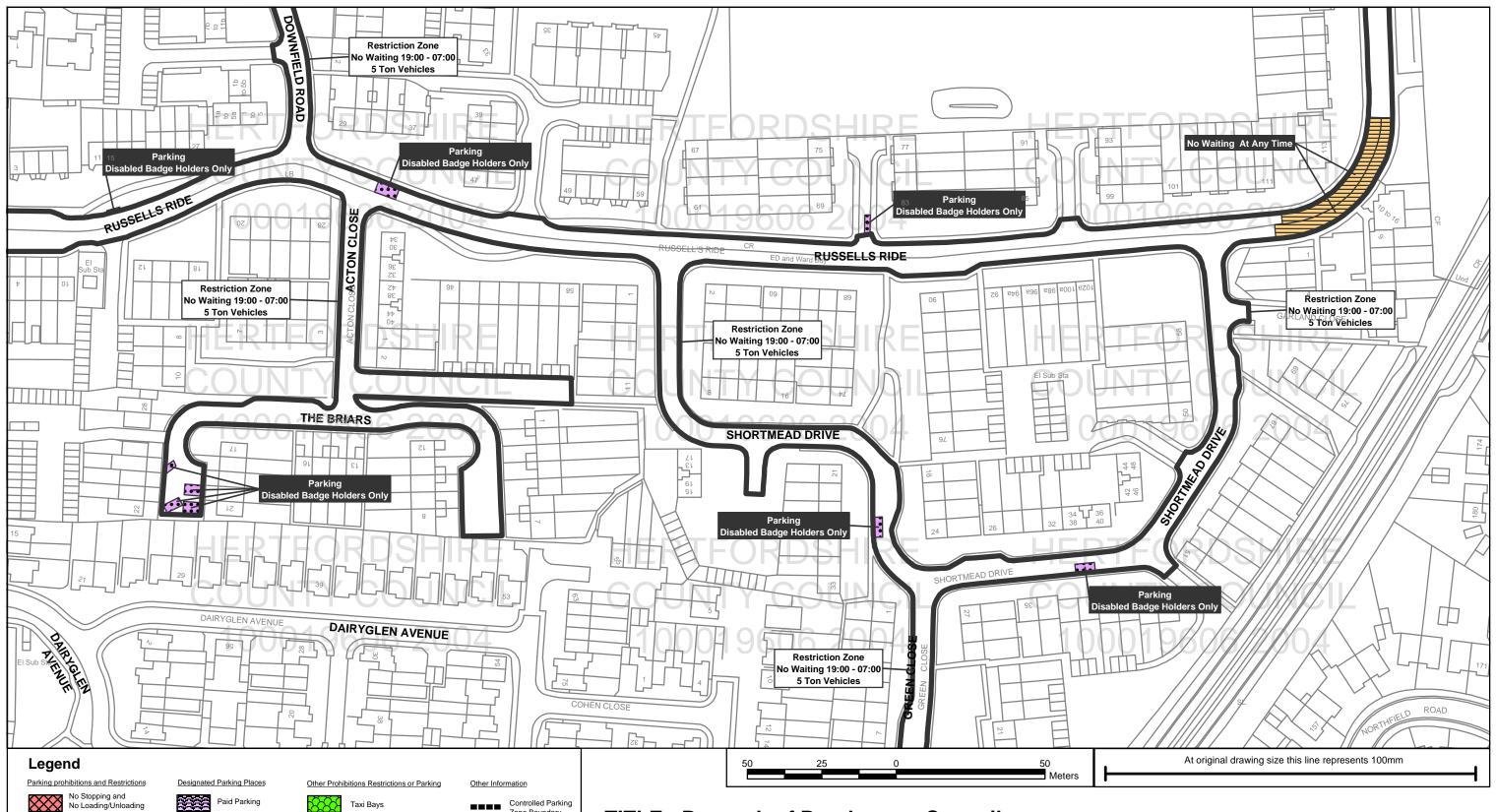


Hertfordshire County Council, County Hall, Pegs Lane, Hertford SG13 8DQ



Borough Of Broxbourne, **Borough Offices, Bishops' College Churchgate Cheshunt** Hertfordshire EN8 9XB

Sheet Revision Number:1 Sheet Active From: 09/05/2005



No Loading/Unloading

No Waiting at Any Time

Restricted Waiting

Voucher and

Free Parking

Disabled Parking

Loading Unloading

Other Restrictions

Total Restriction Zone (Can Occur in Conjunction with Other Restrictions)

SCALE: 1:1,250

TITLE: Borough of Broxbourne Council **Control of Parking Consilidation Order**

Based upon the Ordnance Survey material with the permission of Ordnance Survey on behalf of the Controller of Her Majesty's Stationary Office © Crown copyright. Unauthorised reproduction infringes Crown copyright and may lead to prosecution or civil proceedings. Hertfordshire County Council 100019606, 2005

Plan No: BRX0406 Cheshunt

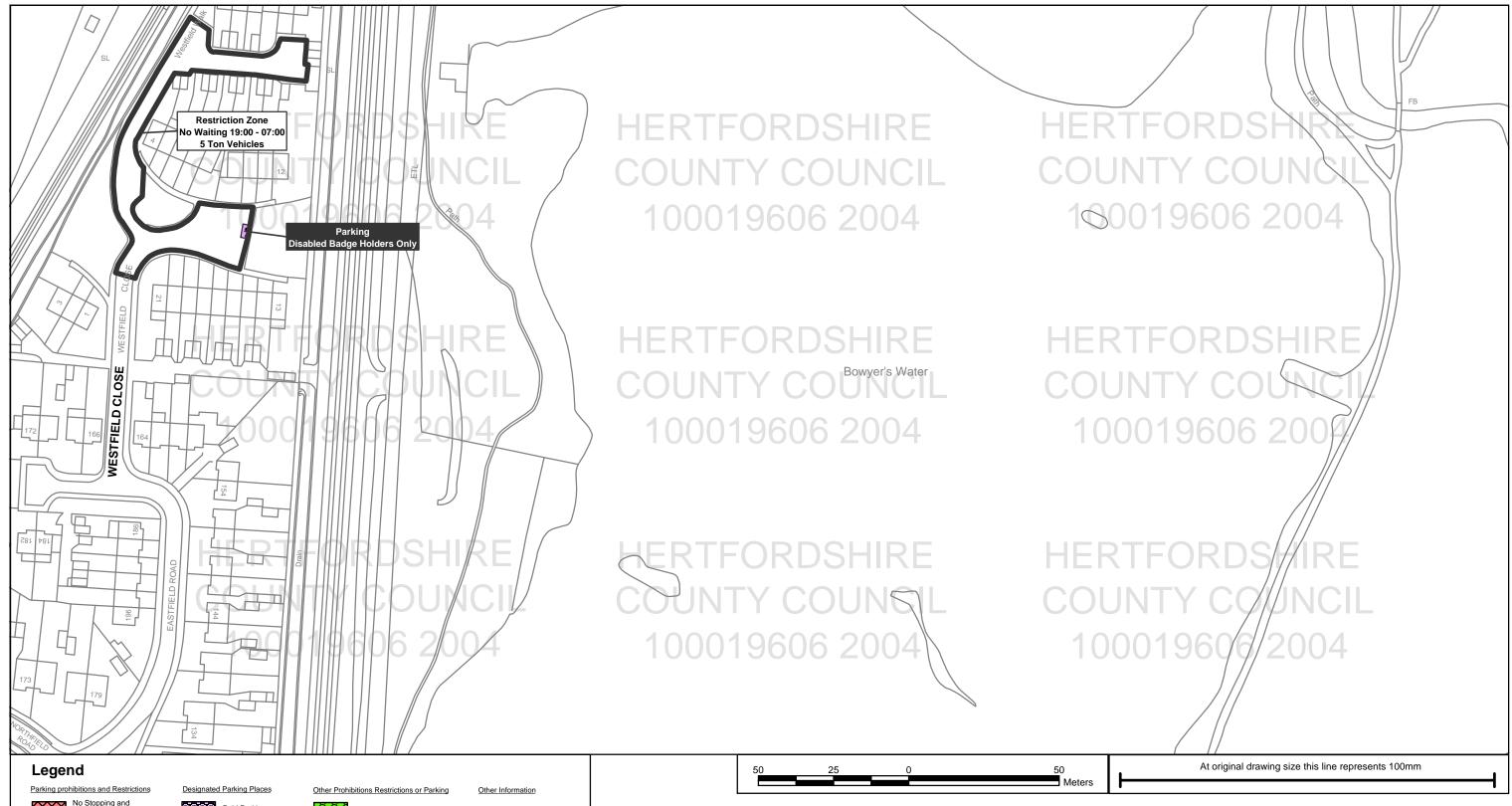


Hertfordshire County Council, County Hall, Pegs Lane, Hertford SG13 8DQ



Borough Of Broxbourne, **Borough Offices, Bishops' College Churchgate Cheshunt** Hertfordshire EN8 9XB

Sheet Revision Number:1 Sheet Active From: 09/05/2005





No Loading/Unloading and No Waiting No Loading/Unloading



No Waiting at Any Time







Loading Unloading







Total Restriction Zone

Other Restrictions (Can Occur in Conjunction Controlled Parking

TITLE: Borough of Broxbourne Council **Control of Parking Consilidation Order**

SCALE: 1:1,250

Based upon the Ordnance Survey material with the permission of Ordnance Survey on behalf of the Controller of Her Majesty's Stationary Office © Crown copyright. Unauthorised reproduction infringes Crown copyright and may lead to prosecution or civil proceedings. Hertfordshire County Council 100019606, 2005

Plan No: BRX0418 Cheshunt

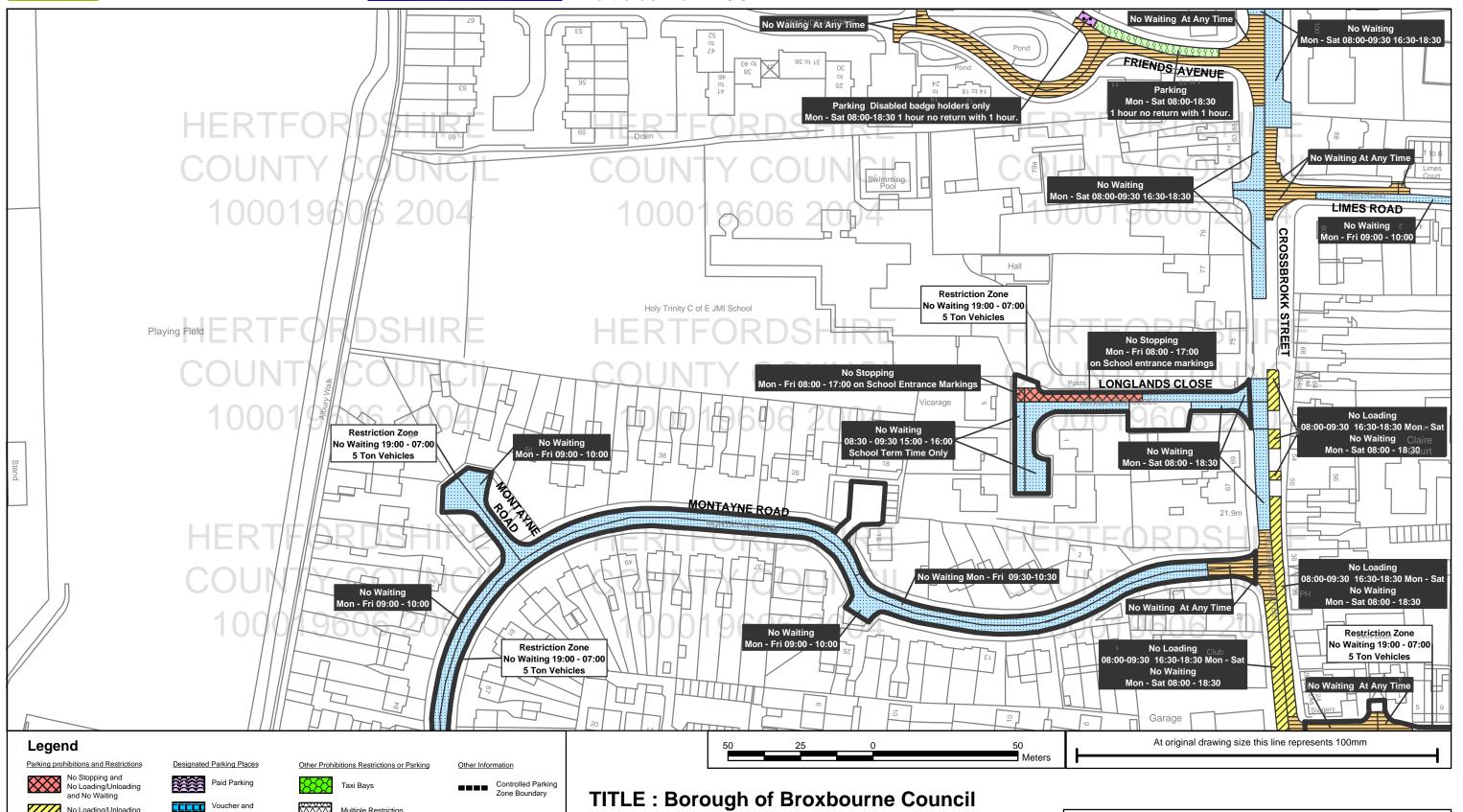


Hertfordshire County Council, **County Hall, Pegs Lane,** Hertford SG13 8DQ



Borough Of Broxbourne, **Borough Offices, Bishops' College Churchgate Cheshunt** Hertfordshire EN8 9XB

Sheet Revision Number:1 Sheet Active From: 09/05/2005



No Waiting at Any Time

Restricted Waiting

Free Parking

Disabled Parking

Loading Unloading

Other Restrictions Total Restriction Zone (Can Occur in Conjunction

with Other Restrictions)

SCALE: 1:1,250

Control of Parking Consilidation Order

Based upon the Ordnance Survey material with the permission of Ordnance Survey on behalf of the Controller of Her Majesty's Stationary Office © Crown copyright. Unauthorised reproduction infringes Crown copyright and may lead to prosecution or civil proceedings. Hertfordshire County Council 100019606, 2005

Plan No: BRX0419 Cheshunt

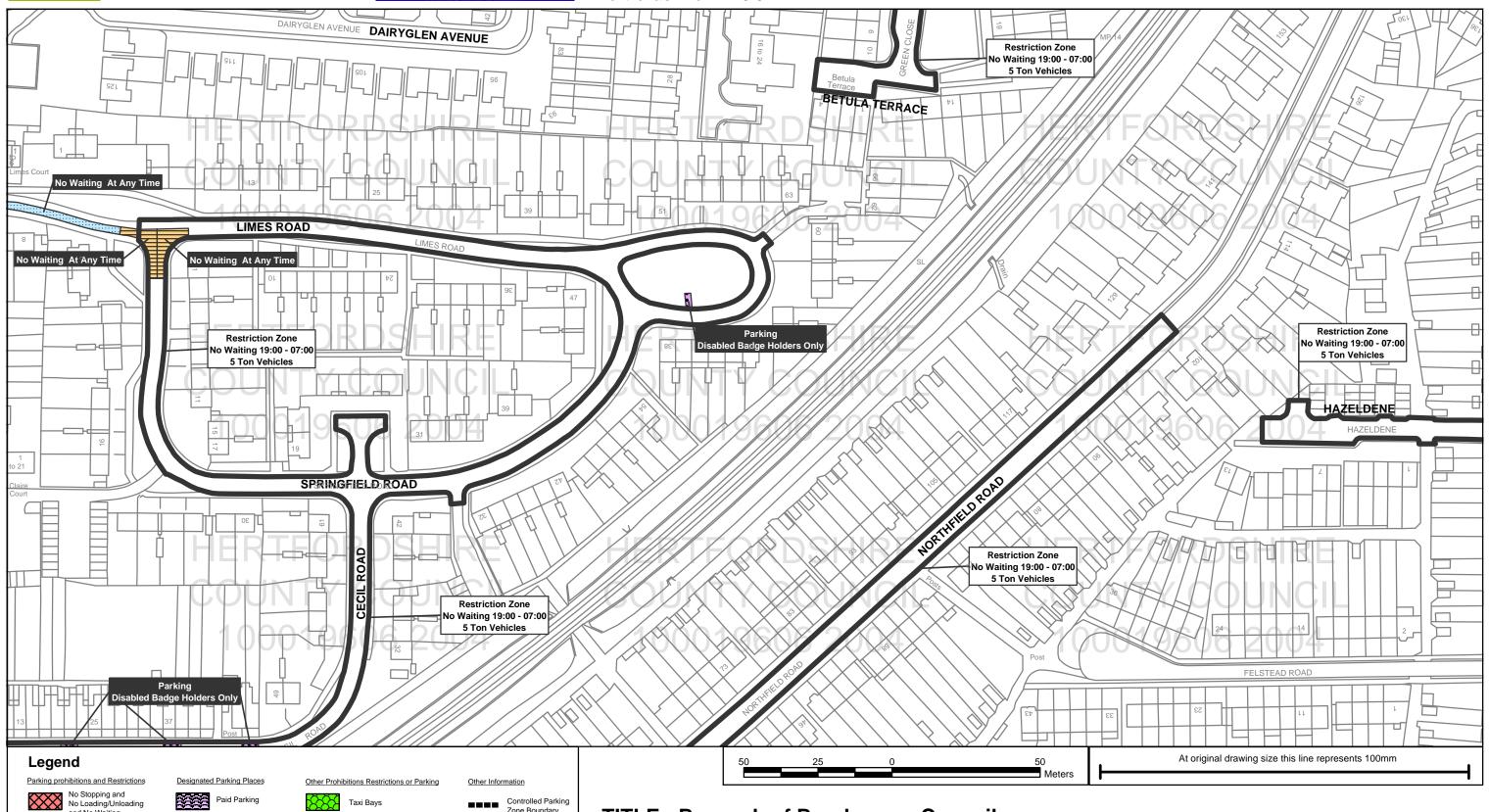


Hertfordshire County Council, **County Hall, Pegs Lane,** Hertford SG13 8DQ



Borough Of Broxbourne, **Borough Offices, Bishops' College Churchgate Cheshunt** Hertfordshire EN8 9XB

Sheet Revision Number:1 Sheet Active From: 09/05/2005



and No Waiting

No Loading/Unloading

No Waiting at Any Time

Restricted Waiting

Voucher and

Free Parking

Loading Unloading

Other Restrictions

Disabled Parking

Total Restriction Zone (Can Occur in Conjunction with Other Restrictions)

TITLE: Borough of Broxbourne Council **Control of Parking Consilidation Order**

SCALE: 1:1,250

Based upon the Ordnance Survey material with the permission of Ordnance Survey on behalf of the Controller of Her Majesty's Stationary Office © Crown copyright. Unauthorised reproduction infringes Crown copyright and may lead to prosecution or civil proceedings. Hertfordshire County Council 100019606, 2005

Plan No: BRX0420 Cheshunt



No Loading/Unloading

No Waiting at Any Time

Restricted Waiting

Disabled Parking

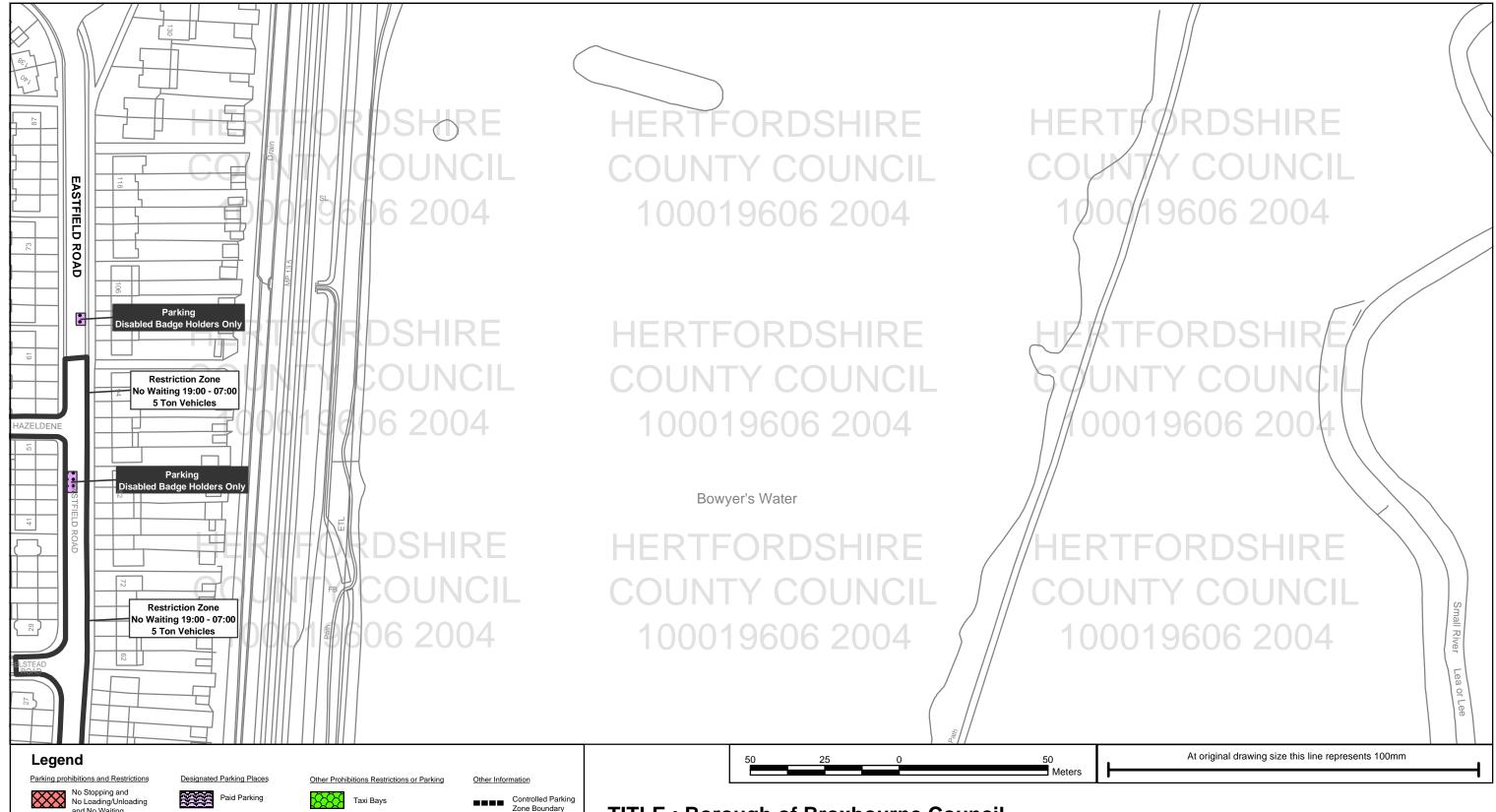
Loading Unloading

Hertfordshire County Council, County Hall, Pegs Lane, Hertford SG13 8DQ



Borough Of Broxbourne, Borough Offices, Bishops' College Churchgate Cheshunt Hertfordshire EN8 9XB

Sheet Revision Number:1 Sheet Active From: 09/05/2005



Voucher and Permit Holders

Free Parking

Taxi Bays

Controlled Parking

Multiple Restriction

Controlled Parking

Controlled Parking

Total Restriction Zone

(Can Occur in Conjunction

TITLE : Borough of Broxbourne Council
Control of Parking Consilidation Order

SCALE: 1:1,250

Based upon the Ordnance Survey material with the permission of Ordnance Survey on behalf of the Controller of Her Majesty's Stationary Office © Crown copyright. Unauthorised reproduction infringes Crown copyright and may lead to prosecution or civil proceedings. Hertfordshire County Council 100019606, 2005

Plan No: BRX0430 Cheshunt

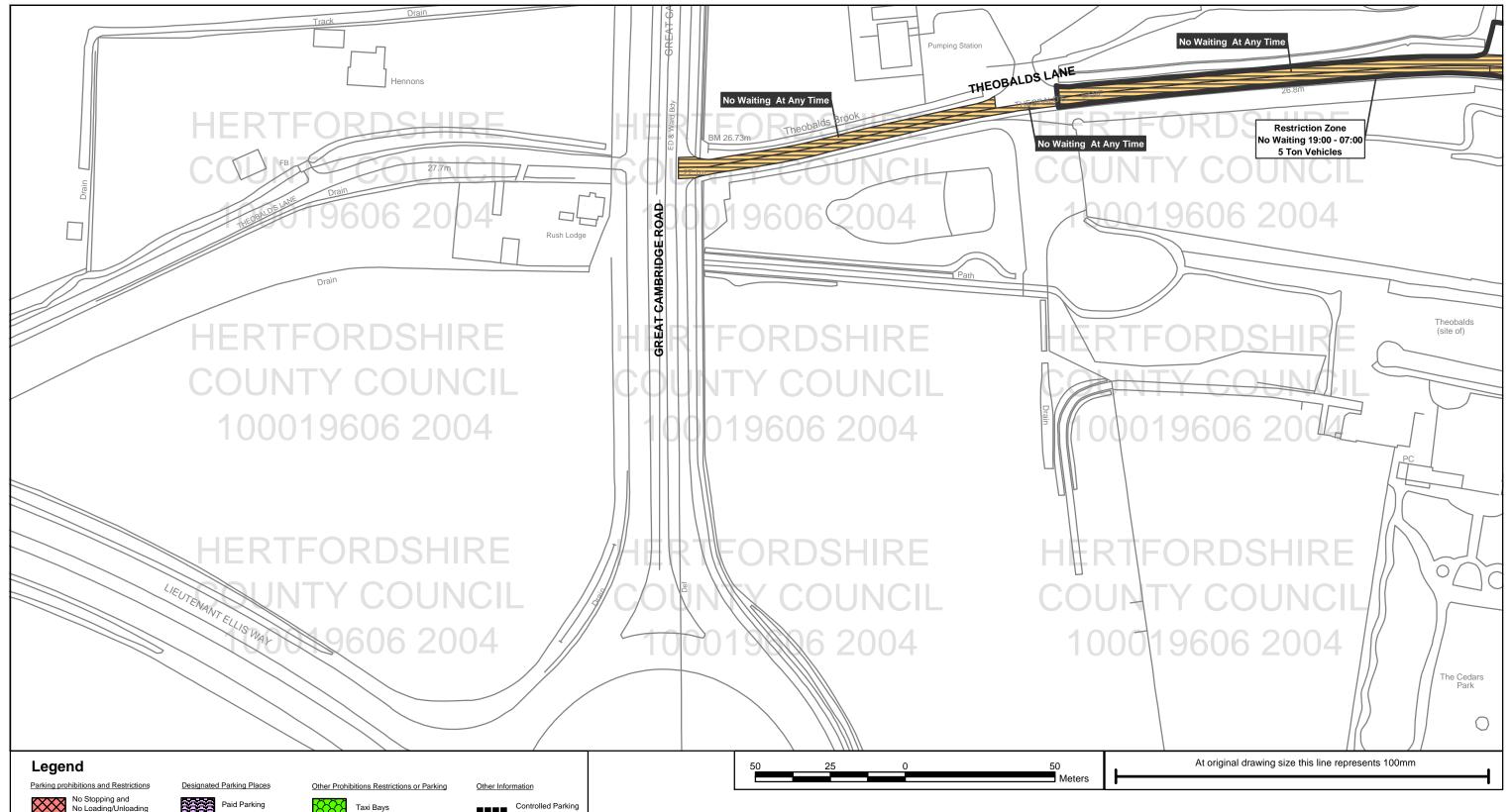


Hertfordshire County Council, County Hall, Pegs Lane, Hertford SG13 8DQ



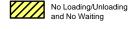
Borough Of Broxbourne, **Borough Offices, Bishops' College Churchgate Cheshunt** Hertfordshire EN8 9XB

Sheet Revision Number:1 Sheet Active From: 09/05/2005





No Loading/Unloading and No Waiting



No Waiting at Any Time



Restricted Waiting









Loading Unloading

Total Restriction Zone (Can Occur in Conjunction

Other Restrictions

TITLE: Borough of Broxbourne Council **Control of Parking Consilidation Order**

SCALE: 1:1,250

Based upon the Ordnance Survey material with the permission of Ordnance Survey on behalf of the Controller of Her Majesty's Stationary Office © Crown copyright. Unauthorised reproduction infringes Crown copyright and may lead to prosecution or civil proceedings. Hertfordshire County Council 100019606, 2005

Plan No: BRX0431 Cheshunt

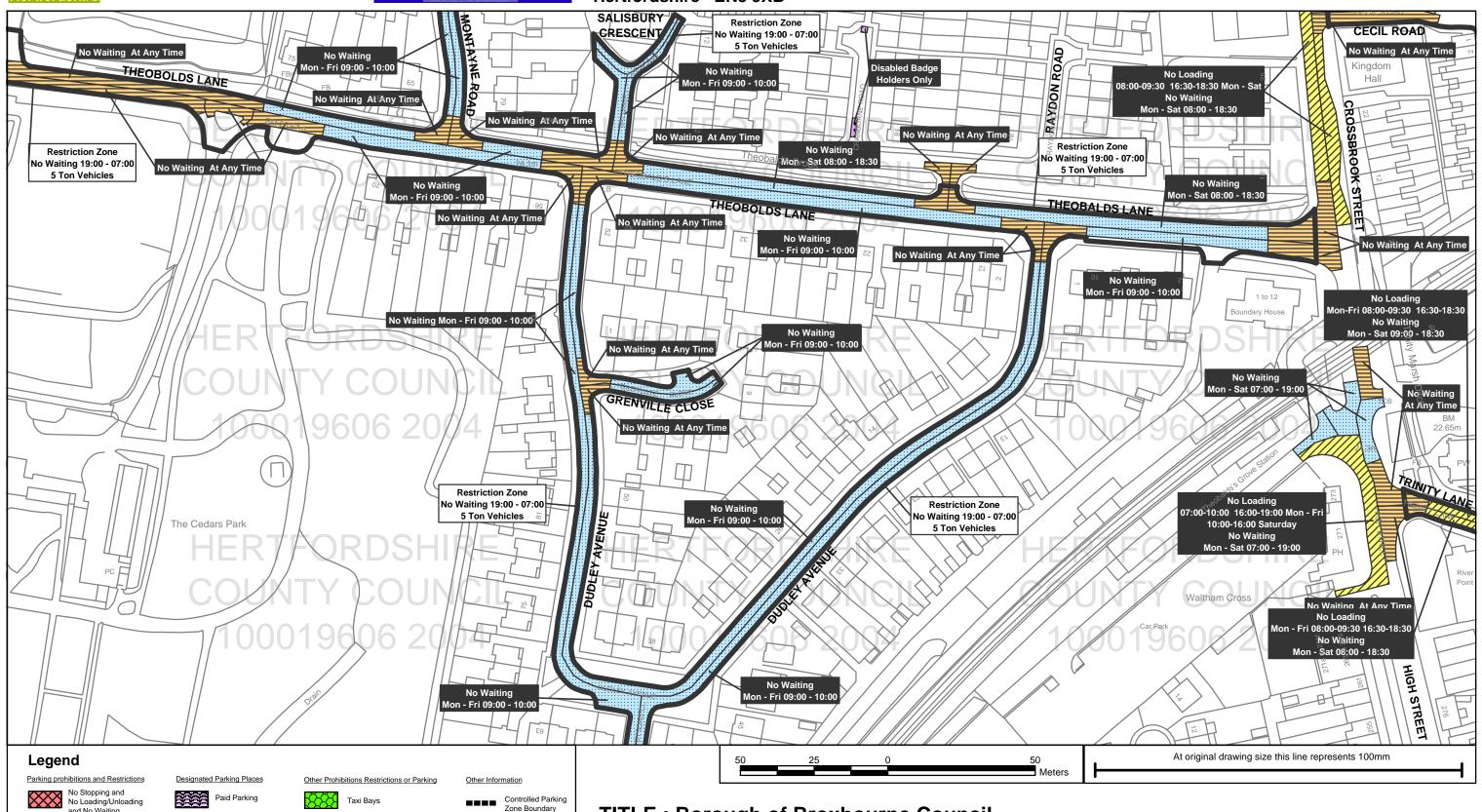


Hertfordshire County Council, County Hall, Pegs Lane, Hertford SG13 8DQ



Borough Of Broxbourne, **Borough Offices, Bishops' College Churchgate Cheshunt** Hertfordshire EN8 9XB

Sheet Revision Number:1 Sheet Active From: 09/05/2005



and No Waiting

No Loading/Unloading

No Waiting at Any Time

Restricted Waiting

Voucher and

Free Parking

Other Restrictions

Disabled Parking

Loading Unloading

Total Restriction Zone (Can Occur in Conjunction with Other Restrictions)

TITLE: Borough of Broxbourne Council **Control of Parking Consilidation Order**

SCALE: 1:1,250

Based upon the Ordnance Survey material with the permission of Ordnance Survey on behalf of the Controller of Her Majesty's Stationary Office © Crown copyright. Unauthorised reproduction infringes Crown copyright and may lead to prosecution or civil proceedings. Hertfordshire County Council 100019606 2005

Plan No: BRX0432 Cheshunt



Hertfordshire County Council, County Hall, Pegs Lane, Hertford SG13 8DQ

Free Parking

Disabled Parking

Loading Unloading

No Waiting at Any Time

Restricted Waiting

Other Restrictions

Total Restriction Zone

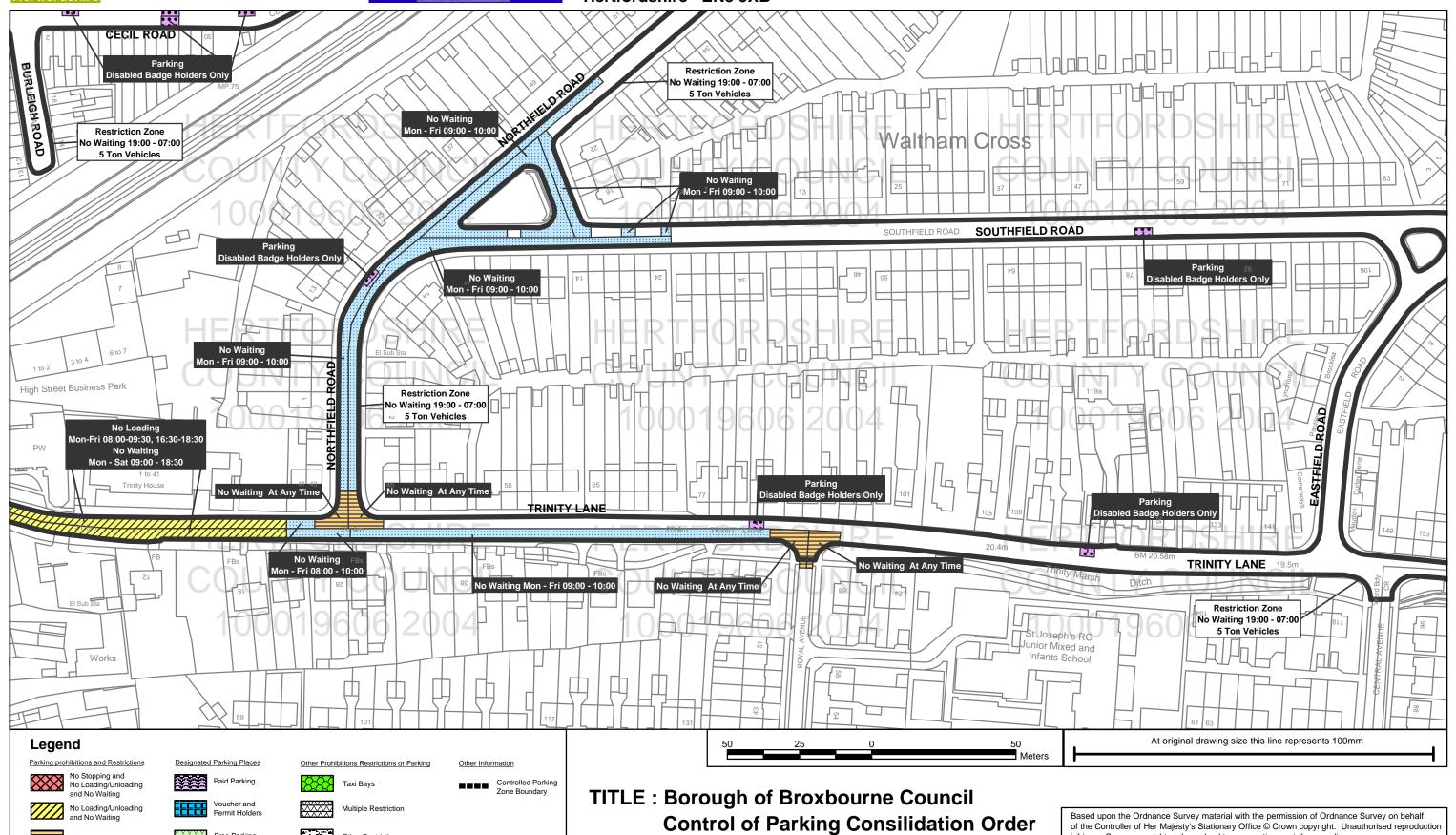
with Other Restrictions)

(Can Occur in Conjunction



Borough Of Broxbourne, **Borough Offices, Bishops' College Churchgate Cheshunt** Hertfordshire EN8 9XB

Sheet Revision Number:1 Sheet Active From: 09/05/2005



SCALE: 1:1,250

of the Controller of Her Majesty's Stationary Office © Crown copyright. Unauthorised reproduction infringes Crown copyright and may lead to prosecution or civil proceedings. Hertfordshire County Council 100019606, 2005

Plan No: BRX0433 Cheshunt



Hertfordshire County Council, County Hall, Pegs Lane, Hertford SG13 8DQ

Free Parking

Disabled Parking

Loading Unloading

No Waiting at Any Time

Restricted Waiting

Other Restrictions

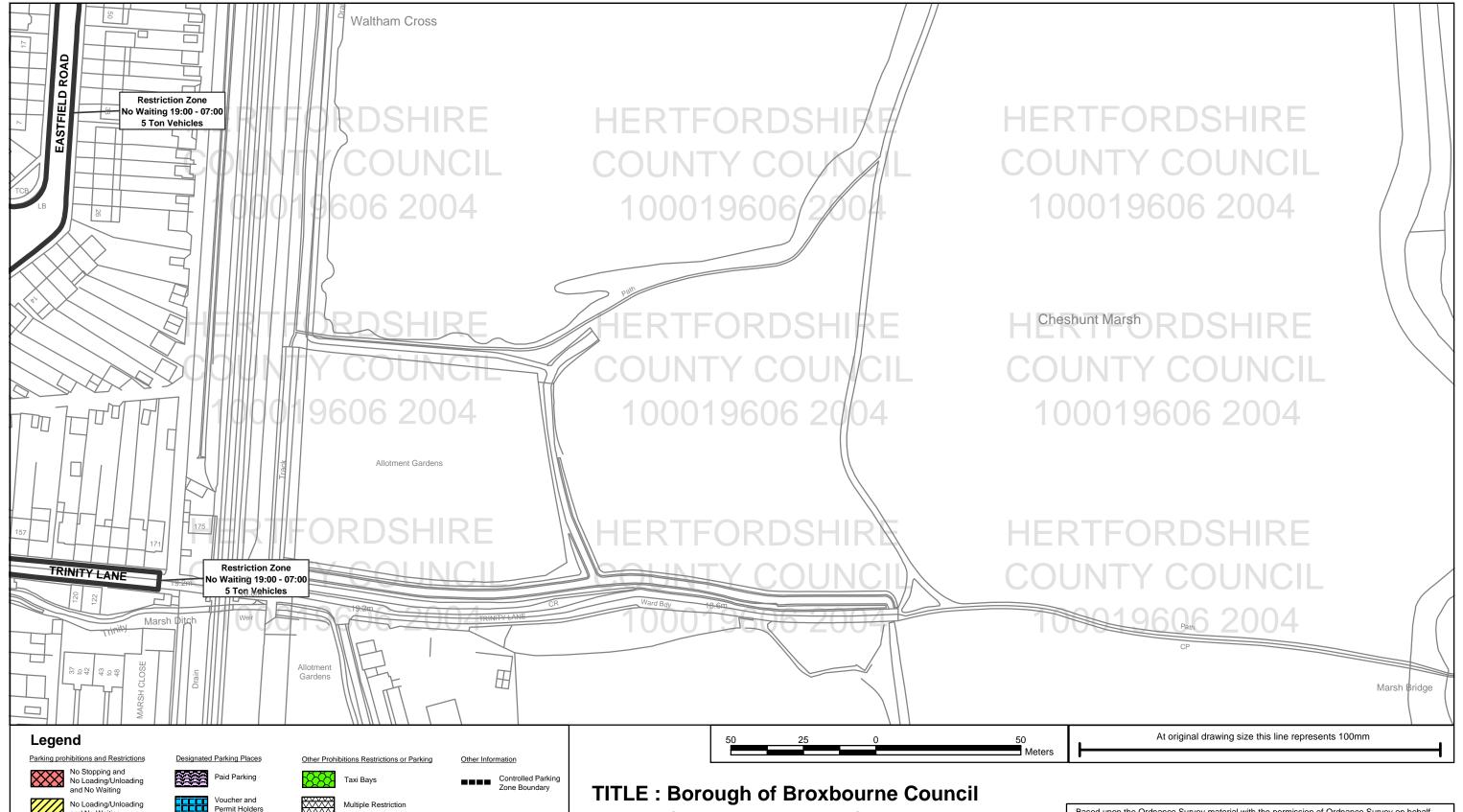
Total Restriction Zone

(Can Occur in Conjunction



Borough Of Broxbourne, Borough Offices, Bishops' College Churchgate Cheshunt Hertfordshire EN8 9XB

Sheet Revision Number:1 Sheet Active From: 09/05/2005



TITLE : Borough of Broxbourne Council
Control of Parking Consilidation Order

SCALE: 1:1,250

Based upon the Ordnance Survey material with the permission of Ordnance Survey on behalf of the Controller of Her Majesty's Stationary Office © Crown copyright. Unauthorised reproduction infringes Crown copyright and may lead to prosecution or civil proceedings. Hertfordshire County Council 100019606, 2005

Plan No: BRX0444 Cheshunt

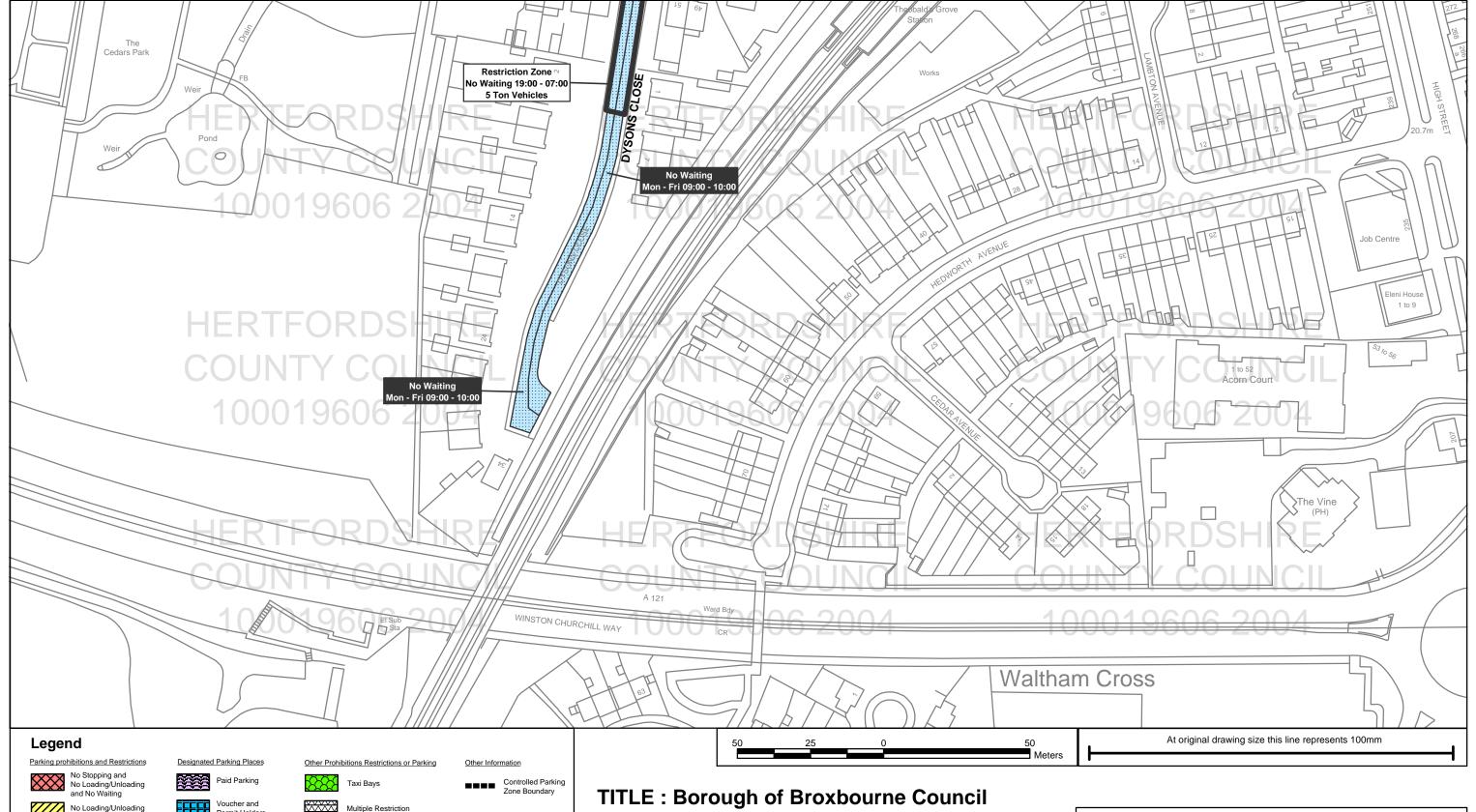


Hertfordshire County Council, County Hall, Pegs Lane, Hertford SG13 8DQ



Borough Of Broxbourne, **Borough Offices, Bishops' College Churchgate Cheshunt** Hertfordshire EN8 9XB

Sheet Revision Number:1 Sheet Active From: 09/05/2005



Restricted Waiting

No Waiting at Any Time

Voucher and Permit Holders

Free Parking

Other Restrictions

Total Restriction Zone

with Other Restrictions)

(Can Occur in Conjunction

Disabled Parking

Loading Unloading

TITLE: Borough of Broxbourne Council **Control of Parking Consilidation Order**

SCALE: 1:1,250

Based upon the Ordnance Survey material with the permission of Ordnance Survey on behalf of the Controller of Her Majesty's Stationary Office © Crown copyright. Unauthorised reproduction infringes Crown copyright and may lead to prosecution or civil proceedings. Hertfordshire County Council 100019606, 2005

Goff's Oak

on o oun							
BRX0224	BRX0225	BRX0226	BRX0227	BRX0228	BRX0229	BRX0230	BRX0231
BRX0239	BRX0240	BRX0241	BRX0242	BRX0243	BRX0244	BRX0245	BRX0246
BRX0254	BAX0255	BRX0256	BRX0257	BRX0258	BRX0259	BRX0260	BRX0261
BRX0269	BRX0270	BRX0271	BRX0272	BRX0273	BRX0274	BRX0275	BRX0276
BRX0283	BRX0284	RRX0285	BRX0296	BRX0287	BRX0288	BRX0289	BRX0290
- BRX0297	BNX0290	влхогае	ВЯХОЗОО	DRX0301	\$ BRX0302	DRX0303	BFX0304
BRX0311	BRX0312	BRX0313	BHX0314	BHX0315	BRX0316	BHX0317	BRX0318
BRX0325	BRX0326	BAX0327	BRX0328	BRX0329	ВПХОЗЗО	BRX0331	BRX0332
BRX0339	BRX0340	BRX	BRX0342	BRX0343	BHX0344	BRX0345	BRX0346
BRX0353	BRX0354	BRX0355	BRX0356	BRX0357	BRX0358	BRX0359	BRX0360
BRX0366	BRX0367	BRX0368	BRX0369	BRX0370	BRX0371	BPX0372	BRX0373

Plan No: BRX0226 Goff's Oak



Hertfordshire County Council, County Hall, Pegs Lane, Hertford SG13 8DQ

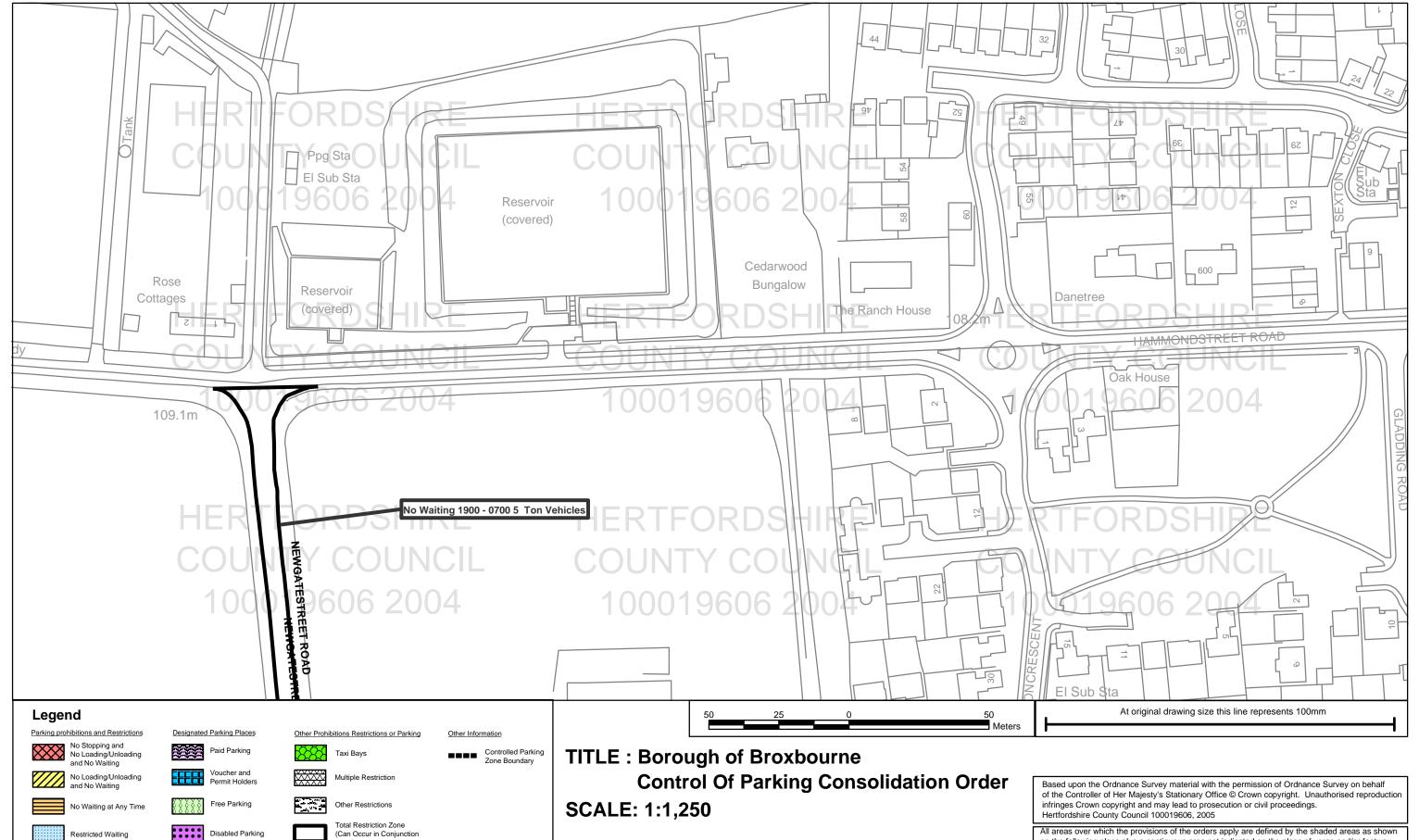


with Other Restrictions)

Loading Unloading

Borough Of Broxbourne, **Borough Offices, Bishops' College Churchgate Cheshunt** Hertfordshire EN8 9XB

Sheet Revision Number:1 Sheet Active From: 09/05/2005



All areas over which the provisions of the orders apply are defined by the shaded areas as shown

on the following plans plus a contiguous area not indicated on the plans of verge and/or footway between the carriageway edge and the highway boundary. At all times current legislation applies to all areas. The plans in this schedule are basedupon grid references of the Ordnance Survey National Grid defined by the OSGB36 triangulation.

Plan No: BRX0241 Goff's Oak





Total Restriction Zone

with Other Restrictions)

(Can Occur in Conjunction

Disabled Parking

Loading Unloading

Restricted Waiting

Borough Of Broxbourne, Borough Offices, Bishops' College Churchgate Cheshunt Hertfordshire EN8 9XB

Sheet Revision Number:1 Sheet Active From: 09/05/2005

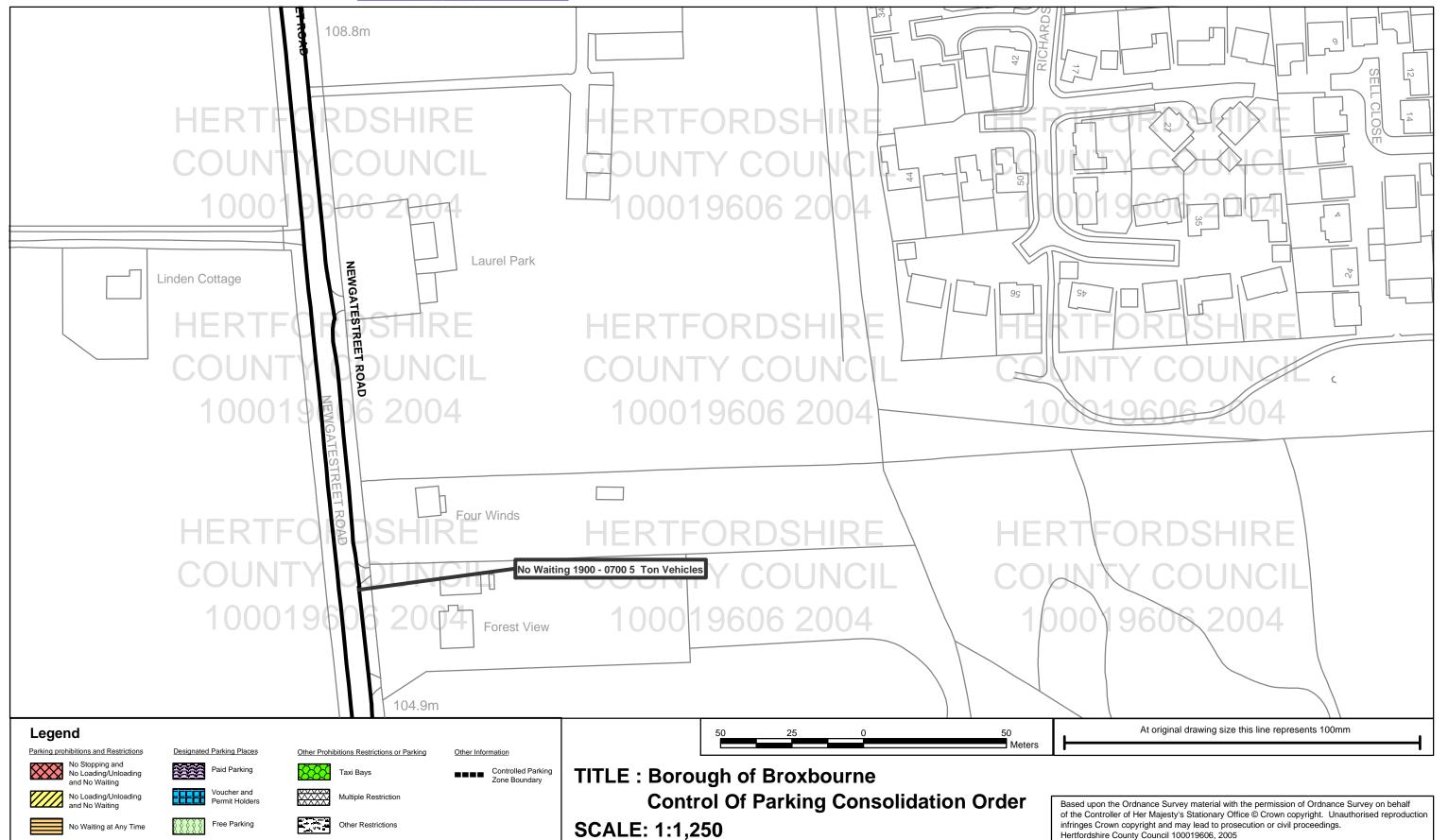
All areas over which the provisions of the orders apply are defined by the shaded areas as shown

on the following plans plus a contiguous area not indicated on the plans of verge and/or footway

all areas. The plans in this schedule are basedupon grid references of the Ordnance Survey

National Grid defined by the OSGB36 triangulation.

between the carriageway edge and the highway boundary. At all times current legislation applies to



Plan No: BRX0256 Goff's Oak



Hertfordshire County Council, County Hall, Pegs Lane,



Total Restriction Zone

(Can Occur in Conjunction

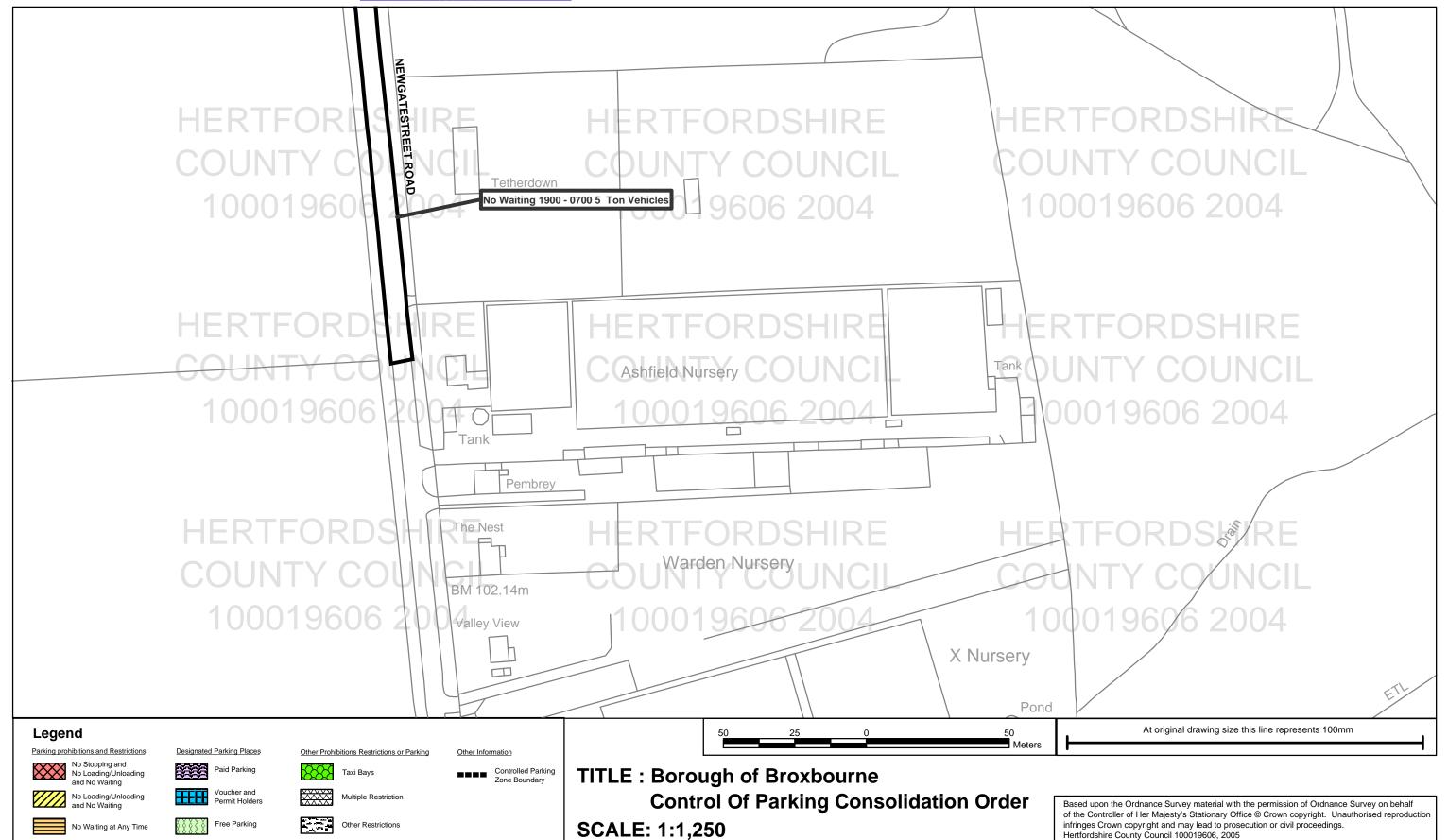
Disabled Parking

Loading Unloading

estricted Waiting

Borough Of Broxbourne, Borough Offices, Bishops' College Churchgate Cheshunt Hertfordshire EN8 9XB

Sheet Revision Number:1 Sheet Active From: 09/05/2005



Plan No: BRX0271 Goff's Oak

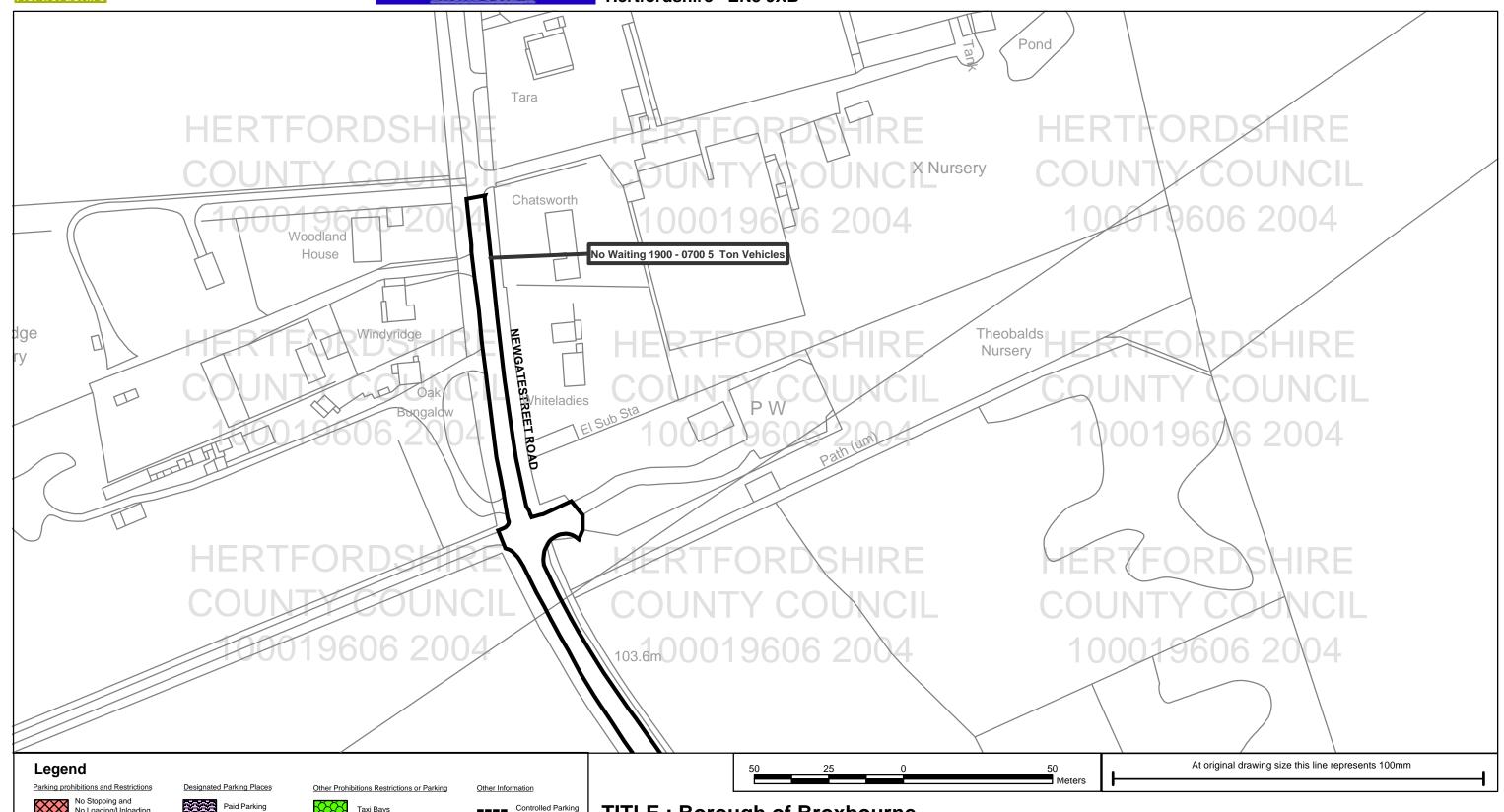


Hertfordshire County Council, County Hall, Pegs Lane, Hertford SG13 8DQ



Borough Of Broxbourne, **Borough Offices, Bishops' College Churchgate Cheshunt** Hertfordshire EN8 9XB

Sheet Revision Number:1 Sheet Active From: 09/05/2005



No Loading/Unloading and No Waiting

No Loading/Unloading

No Waiting at Any Time

Restricted Waiting

Voucher and

Free Parking

Disabled Parking

Loading Unloading

Other Restrictions

Total Restriction Zone

(Can Occur in Conjunction

TITLE: Borough of Broxbourne

Control Of Parking Consolidation Order

SCALE: 1:1,250

Based upon the Ordnance Survey material with the permission of Ordnance Survey on behalf of the Controller of Her Majesty's Stationary Office © Crown copyright. Unauthorised reproduction infringes Crown copyright and may lead to prosecution or civil proceedings. Hertfordshire County Council 100019606, 2005

Plan No: BRX0272 Goff's Oak



Hertfordshire County Council, County Hall, Pegs Lane, Hertford SG13 8DQ

Loading Unloading

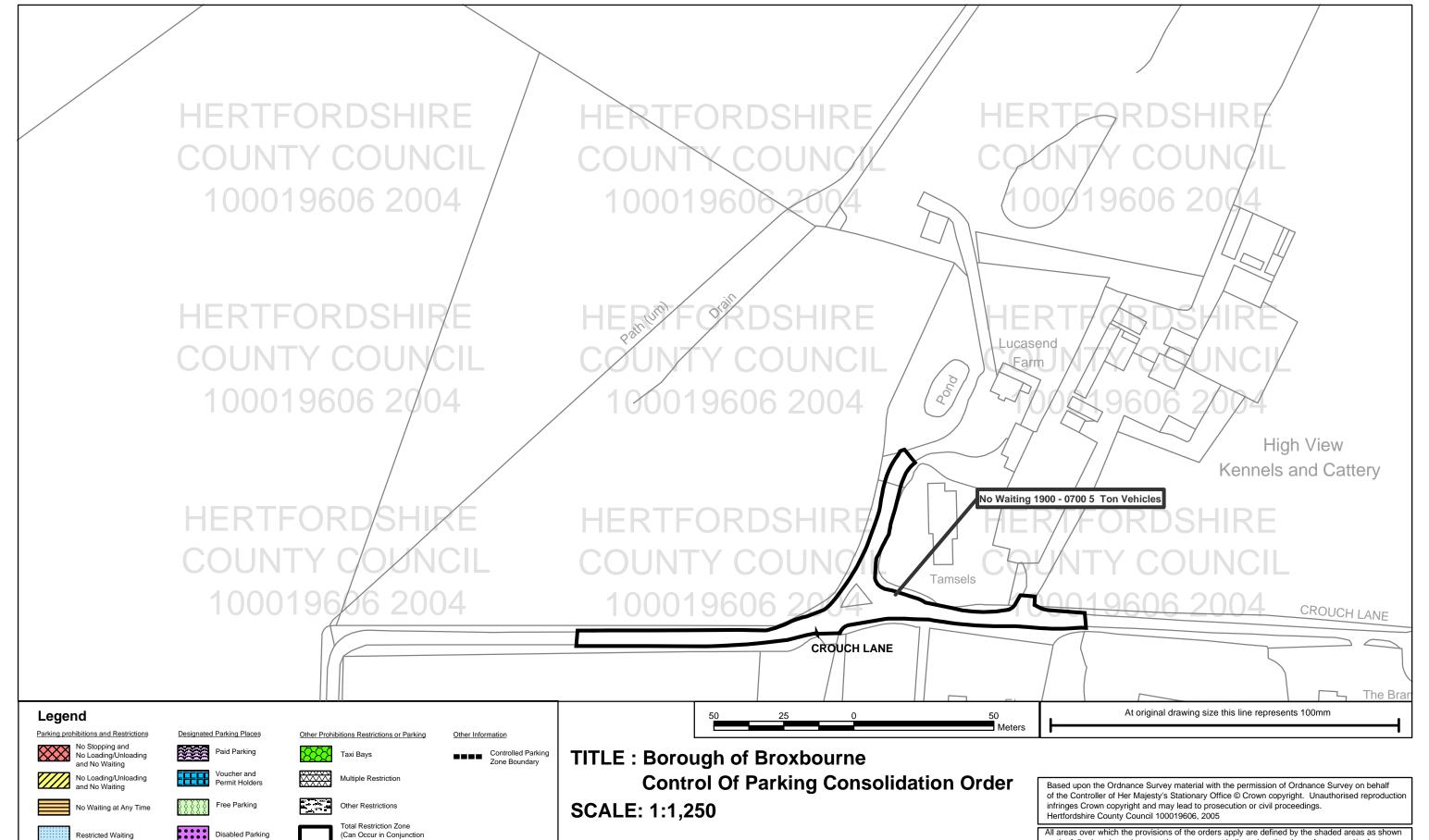


Borough Of Broxbourne, Borough Offices, Bishops' College Churchgate Cheshunt Hertfordshire EN8 9XB

Sheet Revision Number:1 Sheet Active From: 09/05/2005

on the following plans plus a contiguous area not indicated on the plans of verge and/or footway between the carriageway edge and the highway boundary. At all times current legislation applies to

all areas. The plans in this schedule are basedupon grid references of the Ordnance Survey



Plan No: BRX0285 Goff's Oak



No Waiting at Any Time

Restricted Waiting

Disabled Parking

Loading Unloading

Hertfordshire County Council, County Hall, Pegs Lane, Hertford SG13 8DQ

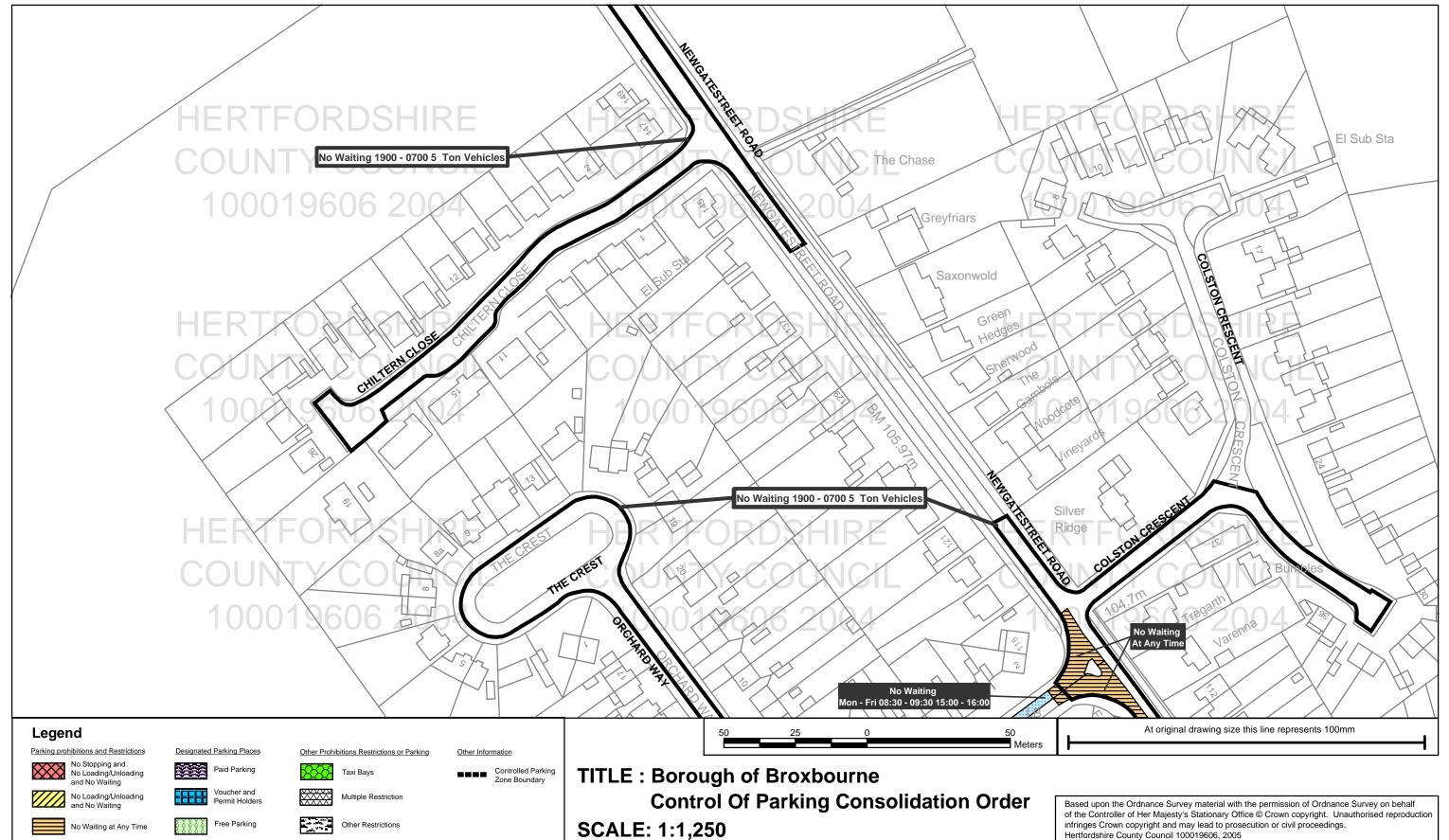


Other Restrictions

(Can Occur in Conjunction

Borough Of Broxbourne, **Borough Offices, Bishops' College Churchgate Cheshunt** Hertfordshire EN8 9XB

Sheet Revision Number:1 Sheet Active From: 09/05/2005



SCALE: 1:1,250

Plan No: BRX0299 Goff's Oak

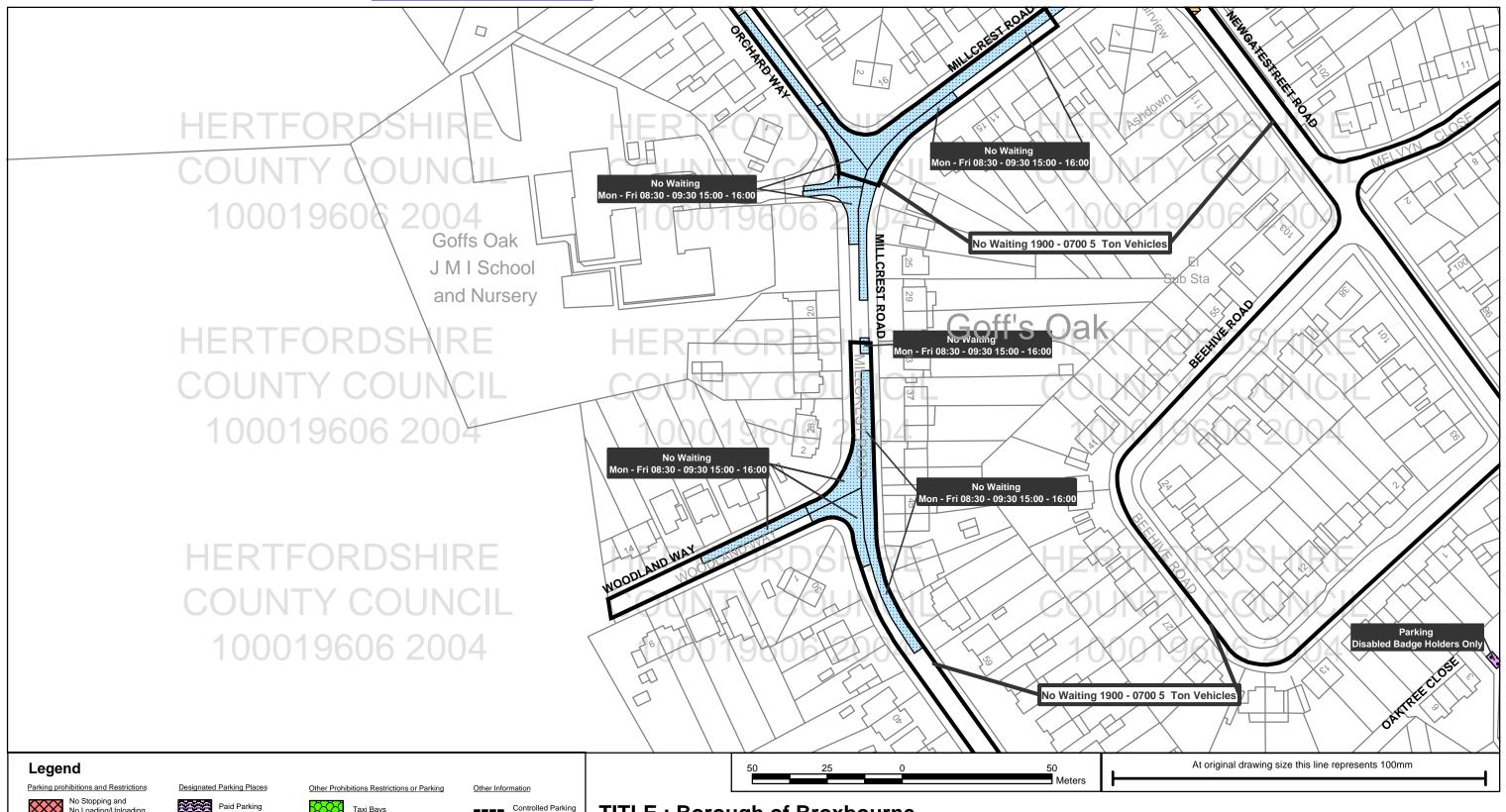


Hertfordshire County Council, County Hall, Pegs Lane, Hertford SG13 8DQ



Borough Of Broxbourne, **Borough Offices, Bishops' College Churchgate Cheshunt** Hertfordshire EN8 9XB

Sheet Revision Number:1 Sheet Active From: 09/05/2005





No Loading/Unloading and No Waiting No Loading/Unloading



No Waiting at Any Time



Restricted Waiting



Voucher and Permit Holders











Other Restrictions



Total Restriction Zone (Can Occur in Conjunction

TITLE: Borough of Broxbourne

Control Of Parking Consolidation Order

SCALE: 1:1,250

Based upon the Ordnance Survey material with the permission of Ordnance Survey on behalf of the Controller of Her Majesty's Stationary Office © Crown copyright. Unauthorised reproduction infringes Crown copyright and may lead to prosecution or civil proceedings. Hertfordshire County Council 100019606, 2005

Plan No: BRX0300 Goff's Oak



Hertfordshire County Council, County Hall, Pegs Lane, Hertford SG13 8DQ



Total Restriction Zone

(Can Occur in Conjunction

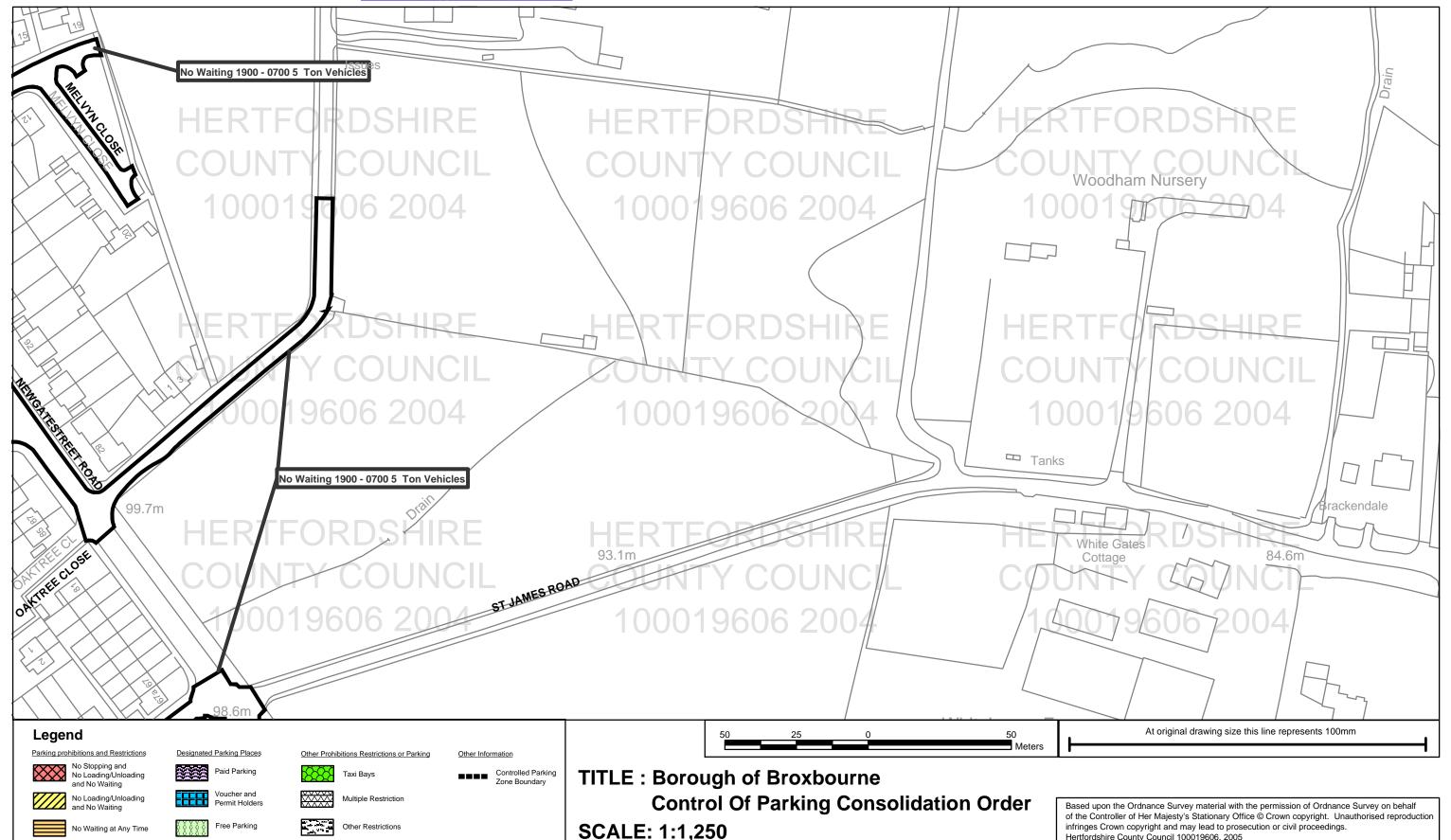
Disabled Parking

Loading Unloading

Restricted Waiting

Borough Of Broxbourne, **Borough Offices, Bishops' College Churchgate Cheshunt** Hertfordshire EN8 9XB

Sheet Revision Number:1 Sheet Active From: 09/05/2005



infringes Crown copyright and may lead to prosecution or civil proceedings. Hertfordshire County Council 100019606, 2005 All areas over which the provisions of the orders apply are defined by the shaded areas as shown

on the following plans plus a contiguous area not indicated on the plans of verge and/or footway between the carriageway edge and the highway boundary. At all times current legislation applies to all areas. The plans in this schedule are basedupon grid references of the Ordnance Survey National Grid defined by the OSGB36 triangulation.

Plan No: BRX0302 Goff's Oak



No Waiting at Any Time

Restricted Waiting

Disabled Parking

Loading Unloading

Hertfordshire County Council, County Hall, Pegs Lane, Hertford SG13 8DQ



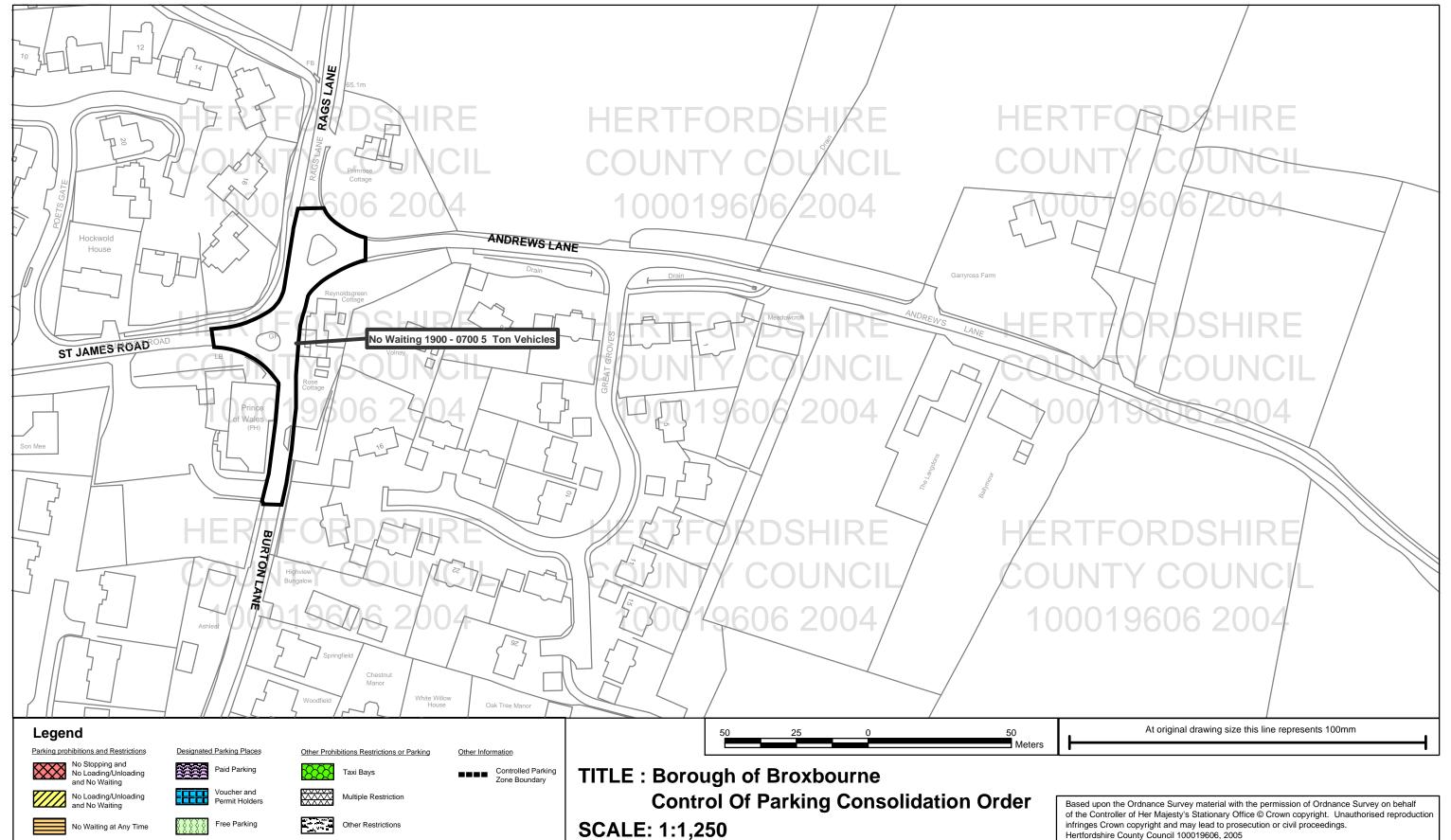
Other Restrictions

Total Restriction Zone

(Can Occur in Conjunction

Borough Of Broxbourne, **Borough Offices, Bishops' College Churchgate Cheshunt** Hertfordshire EN8 9XB

Sheet Revision Number:1 Sheet Active From: 09/05/2005



SCALE: 1:1,250

Plan No: BRX0313 Goff's Oak



Hertfordshire County Council, County Hall, Pegs Lane, Hertford SG13 8DQ

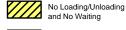


Borough Of Broxbourne, **Borough Offices, Bishops' College Churchgate Cheshunt** Hertfordshire EN8 9XB

Sheet Revision Number:1 Sheet Active From: 09/05/2005







No Waiting at Any Time



Restricted Waiting











Free Parking



Disabled Parking



Total Restriction Zone (Can Occur in Conjunction

Other Restrictions

TITLE: Borough of Broxbourne

Control Of Parking Consolidation Order

SCALE: 1:1,250

Based upon the Ordnance Survey material with the permission of Ordnance Survey on behalf of the Controller of Her Majesty's Stationary Office © Crown copyright. Unauthorised reproduction infringes Crown copyright and may lead to prosecution or civil proceedings. Hertfordshire County Council 100019606, 2005

Plan No: BRX0314 Goff's Oak

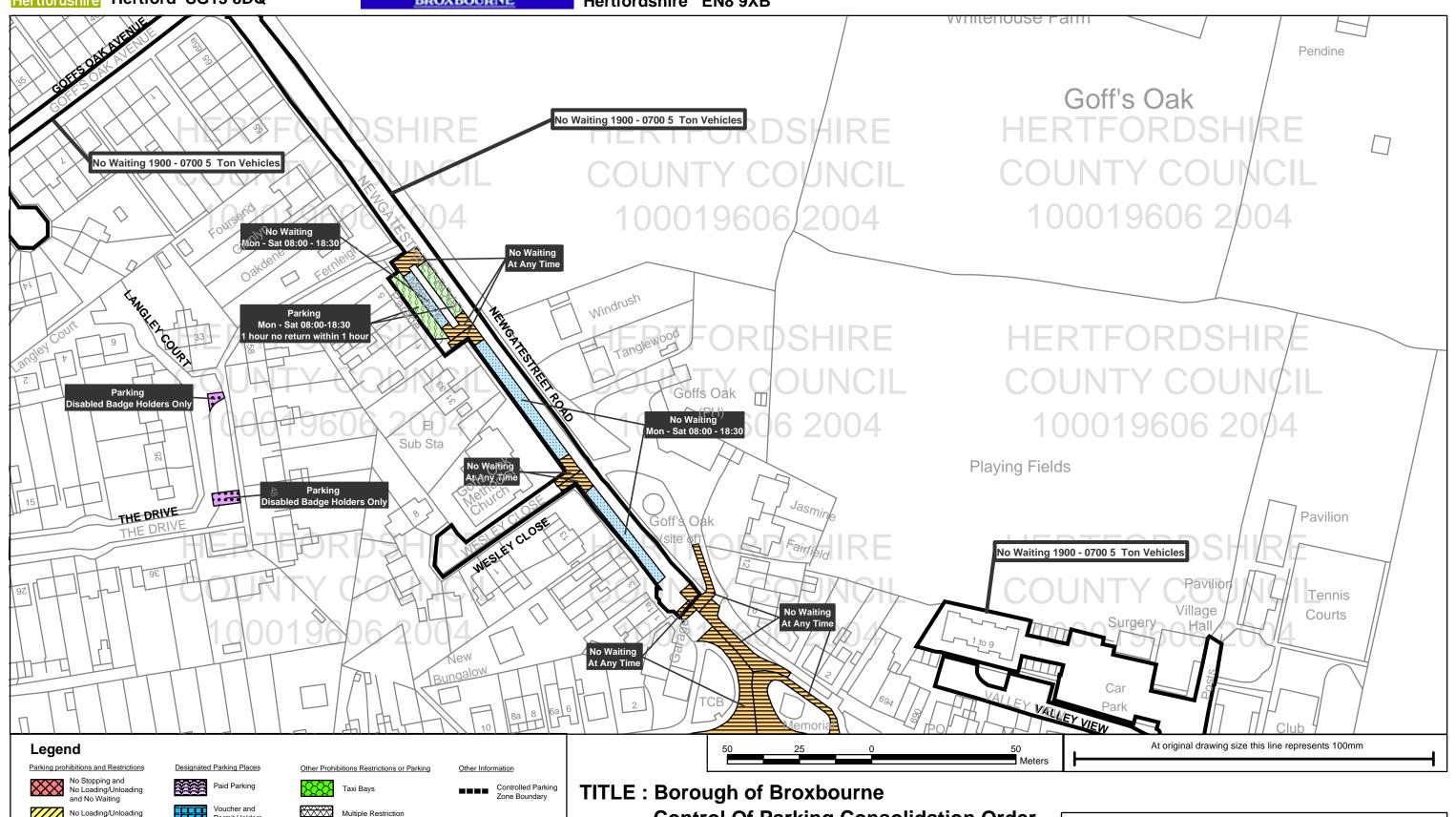


Hertfordshire County Council, County Hall, Pegs Lane, Hertford SG13 8DQ



Borough Of Broxbourne, **Borough Offices, Bishops' College Churchgate Cheshunt** Hertfordshire EN8 9XB

Sheet Revision Number:1 Sheet Active From: 09/05/2005



No Waiting at Any Time

Restricted Waiting

Voucher and Permit Holders

Free Parking

Disabled Parking

Loading Unloading

Total Restriction Zone (Can Occur in Conjunction

Other Restrictions

SCALE: 1:1,250

Control Of Parking Consolidation Order

Based upon the Ordnance Survey material with the permission of Ordnance Survey on behalf of the Controller of Her Majesty's Stationary Office © Crown copyright. Unauthorised reproduction infringes Crown copyright and may lead to prosecution or civil proceedings. Hertfordshire County Council 100019606, 2005

Plan No: BRX0315 Goff's Oak



Hertfordshire County Council, County Hall, Pegs Lane, Hertford SG13 8DQ



Total Restriction Zone

(Can Occur in Conjunction

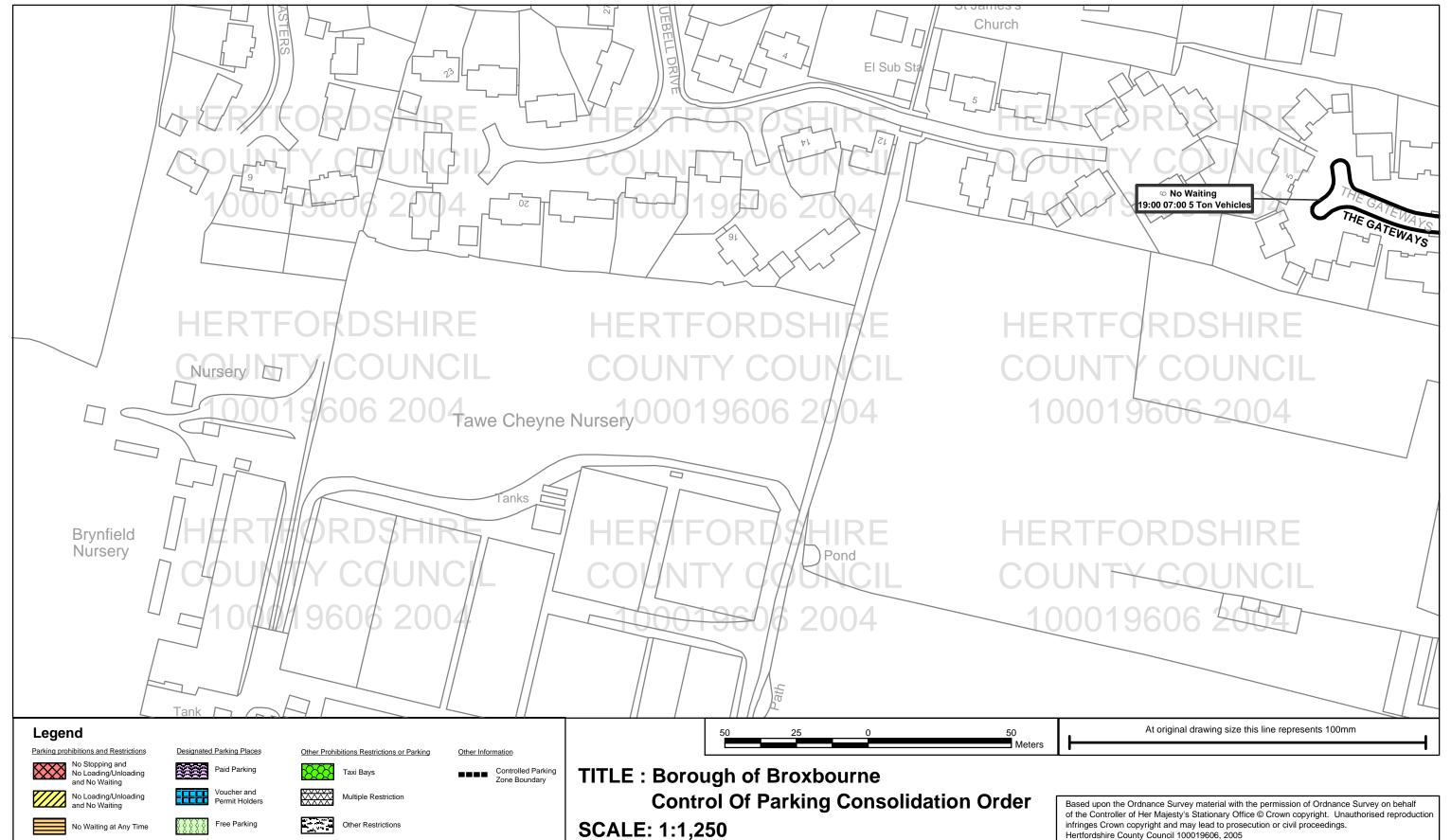
Disabled Parking

Loading Unloading

Restricted Waiting

Borough Of Broxbourne, Borough Offices, Bishops' College Churchgate Cheshunt Hertfordshire EN8 9XB

Sheet Revision Number:1 Sheet Active From: 09/05/2005



All areas over which the provisions of the orders apply are defined by the shaded areas as shown on the following plans plus a contiguous area not indicated on the plans of verge and/or footway between the carriageway edge and the highway boundary. At all times current legislation applies to all areas. The plans in this schedule are basedupon grid references of the Ordnance Survey

Plan No: BRX0316 Goff's Oak



Hertfordshire County Council, County Hall, Pegs Lane, Hertford SG13 8DQ

Disabled Parking

Loading Unloading

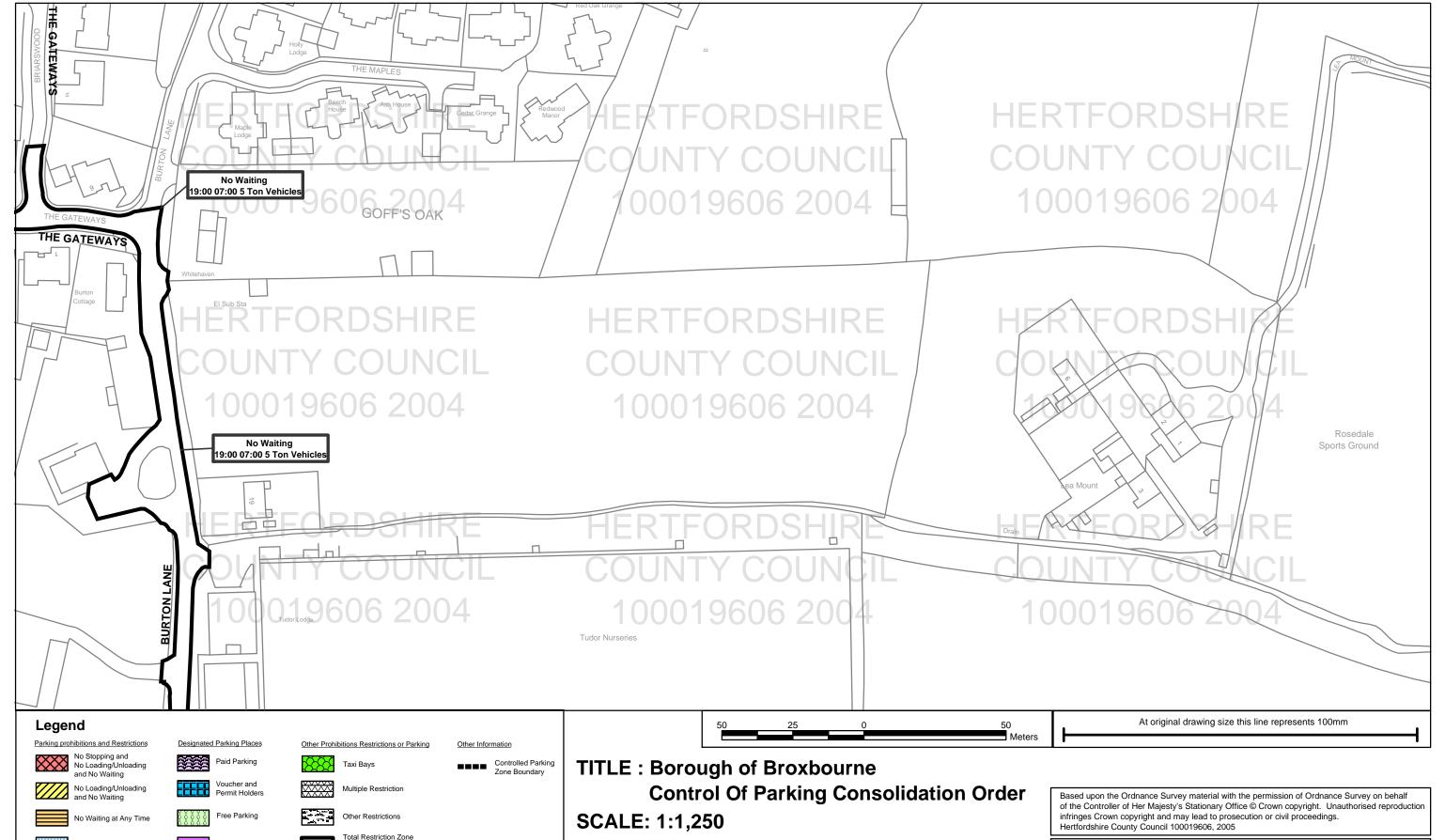
(Can Occur in Conjunction

estricted Waiting



Borough Of Broxbourne, Borough Offices, Bishops' College Churchgate Cheshunt Hertfordshire EN8 9XB

Sheet Revision Number:1 Sheet Active From: 09/05/2005



Plan No: BRX0326 Goff's Oak

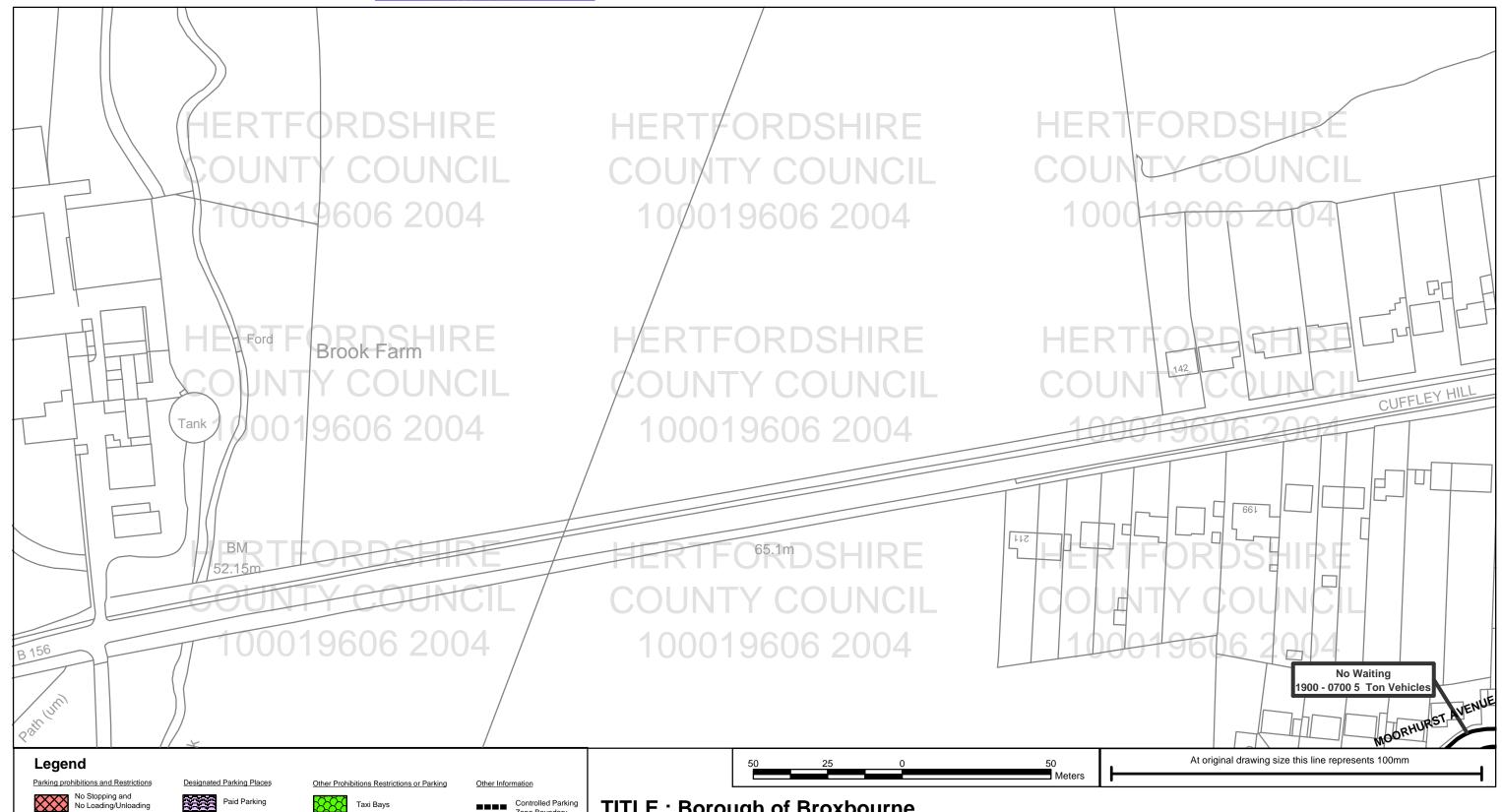


Hertfordshire County Council, County Hall, Pegs Lane, Hertford SG13 8DQ

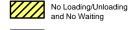


Borough Of Broxbourne, Borough Offices, Bishops' College Churchgate Cheshunt Hertfordshire EN8 9XB

Sheet Revision Number:1 Sheet Active From: 09/05/2005







No Waiting at Any Time



Restricted Waiting















Other Restrictions



Disabled Parking

Loading Unloading



Total Restriction Zone



(Can Occur in Conjunction

TITLE: Borough of Broxbourne

Control Of Parking Consolidation Order

SCALE: 1:1,250

Based upon the Ordnance Survey material with the permission of Ordnance Survey on behalf of the Controller of Her Majesty's Stationary Office © Crown copyright. Unauthorised reproduction infringes Crown copyright and may lead to prosecution or civil proceedings. Hertfordshire County Council 100019606, 2005

Plan No: BRX0327 Goff's Oak

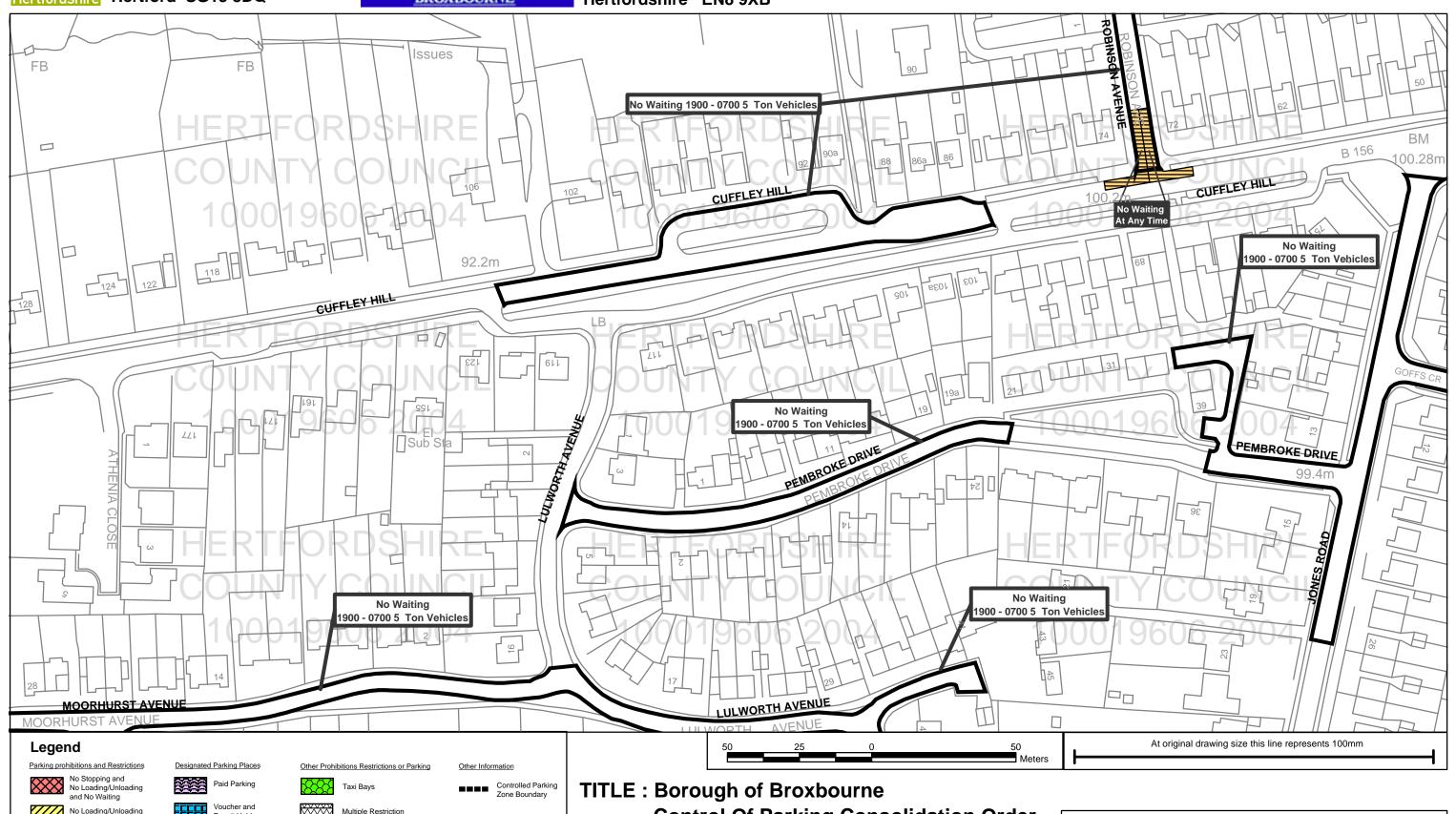


Hertfordshire County Council, County Hall, Pegs Lane, Hertford SG13 8DQ



Borough Of Broxbourne, Borough Offices, Bishops' College Churchgate Cheshunt Hertfordshire EN8 9XB

Sheet Revision Number:1 Sheet Active From: 09/05/2005



No Waiting at Any Time Free Parking Other Restrictions

Total Restriction Zone (Can Occur in Conjunction (Can Occur in Conjunction) with Other Restrictions

Loading Unloading

Control Of Parking Consolidation Order

SCALE: 1:1,250

Based upon the Ordnance Survey material with the permission of Ordnance Survey on behalf of the Controller of Her Majesty's Stationary Office © Crown copyright. Unauthorised reproduction infringes Crown copyright and may lead to prosecution or civil proceedings. Hertfordshire County Council 100019606, 2005

Plan No: BRX0328 Goff's Oak



Hertfordshire County Council, County Hall, Pegs Lane, Hertford SG13 8DQ



Total Restriction Zone

(Can Occur in Conjunction

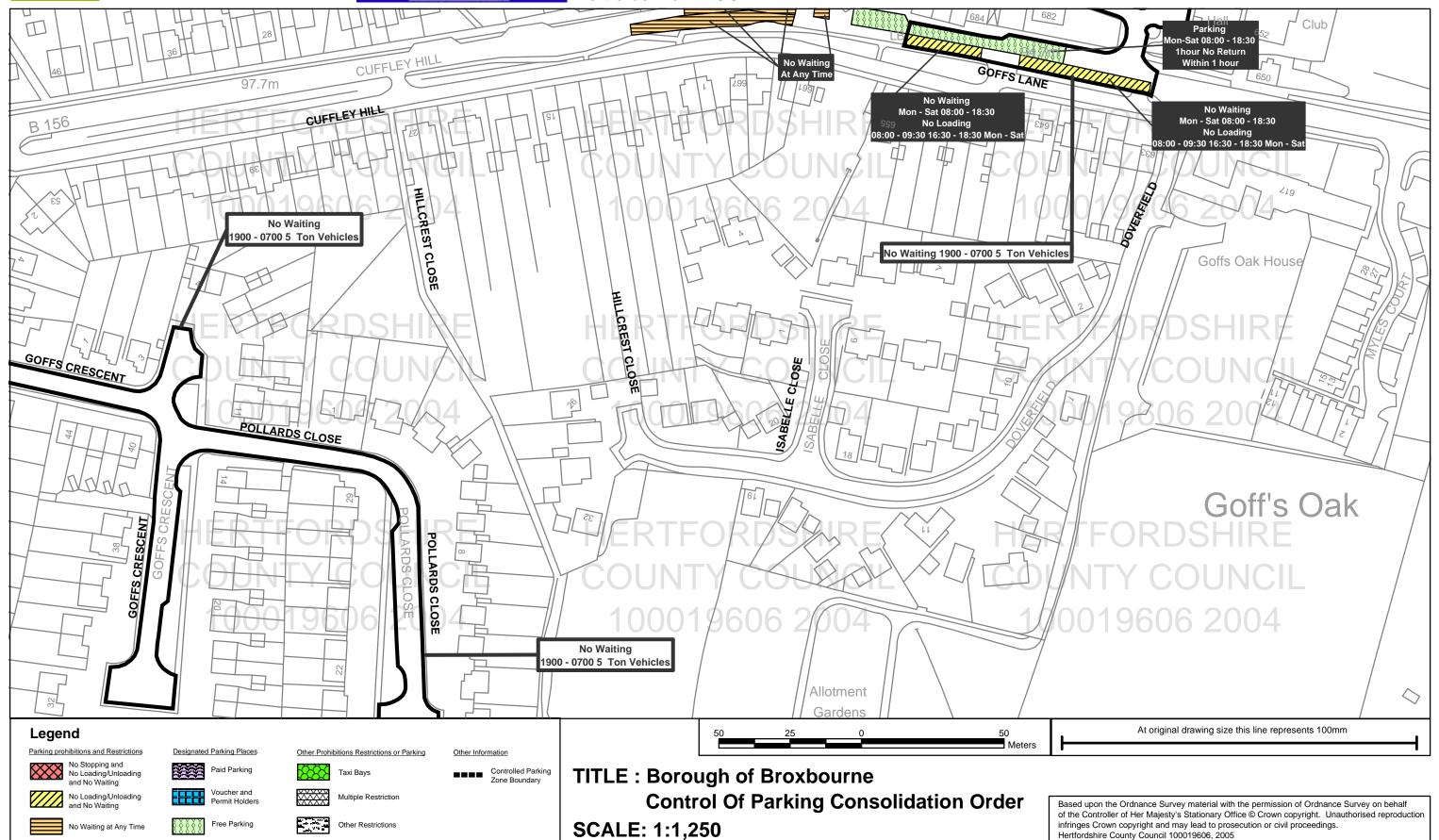
Disabled Parking

Loading Unloading

Restricted Waiting

Borough Of Broxbourne, Borough Offices, Bishops' College Churchgate Cheshunt Hertfordshire EN8 9XB

Sheet Revision Number:1 Sheet Active From: 09/05/2005



Plan No: BRX0330 Goff's Oak



Hertfordshire County Council, County Hall, Pegs Lane, Hertford SG13 8DQ

Loading Unloading

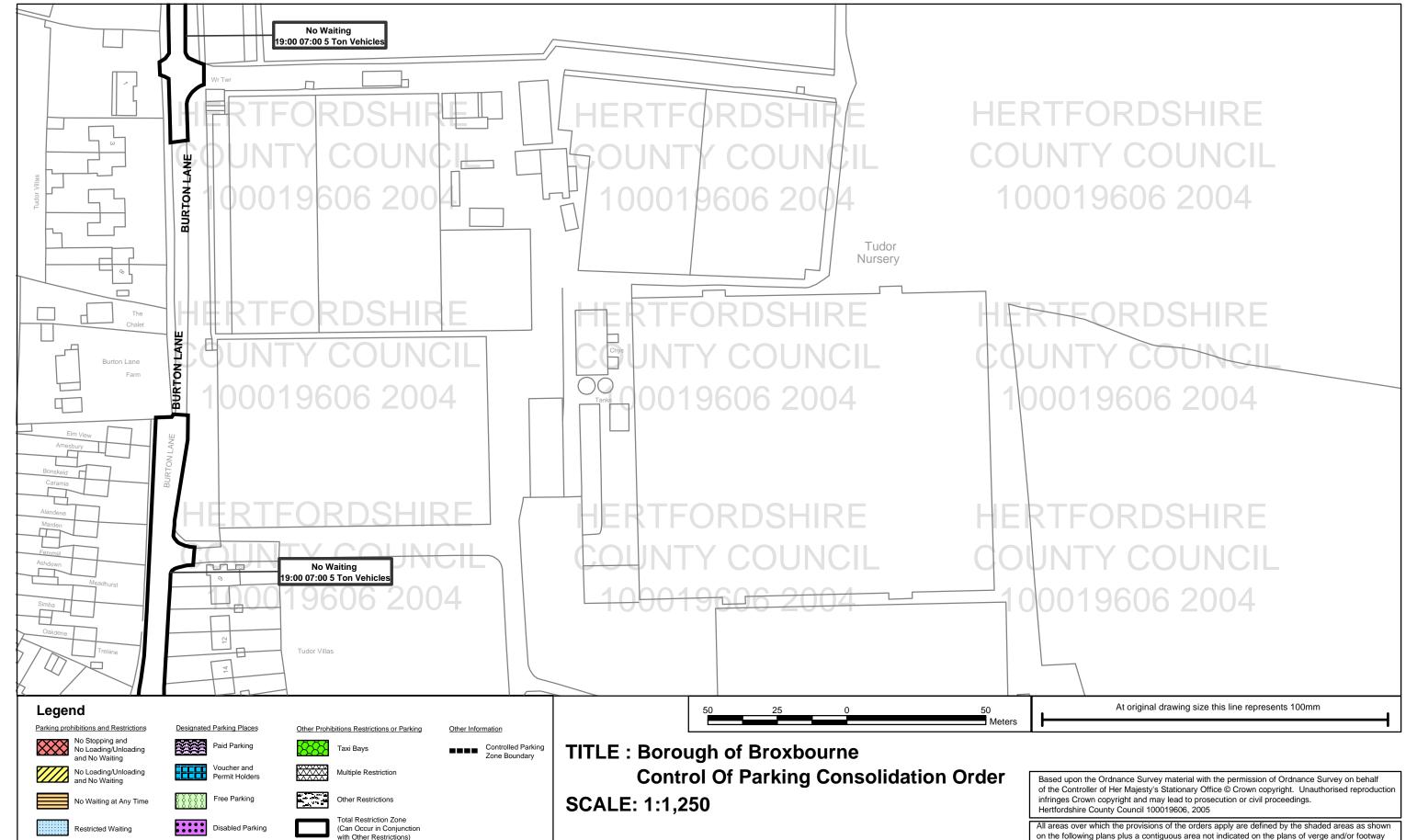


Borough Of Broxbourne, Borough Offices, Bishops' College Churchgate Cheshunt Hertfordshire EN8 9XB

Sheet Revision Number:1 Sheet Active From: 09/05/2005

between the carriageway edge and the highway boundary. At all times current legislation applies to

all areas. The plans in this schedule are basedupon grid references of the Ordnance Survey



Plan No: BRX0340 Goff's Oak



Hertfordshire County Council, County Hall, Pegs Lane, Hertford SG13 8DQ



Total Restriction Zone

with Other Restrictions)

(Can Occur in Conjunction

Disabled Parking

Loading Unloading

Restricted Waiting

Borough Of Broxbourne, Borough Offices, Bishops' College Churchgate Cheshunt Hertfordshire EN8 9XB

Sheet Revision Number:1 Sheet Active From: 09/05/2005

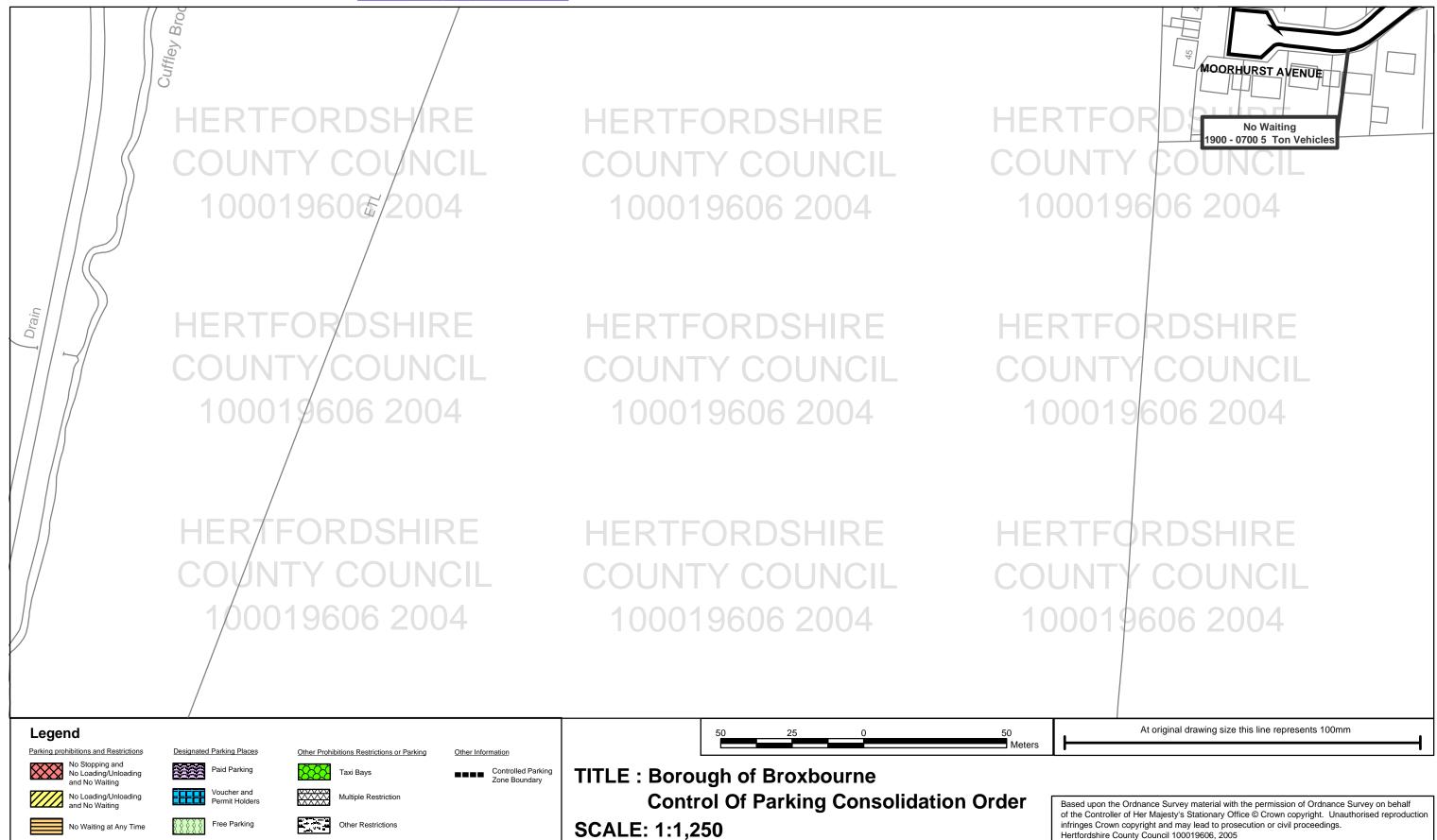
All areas over which the provisions of the orders apply are defined by the shaded areas as shown

on the following plans plus a contiguous area not indicated on the plans of verge and/or footway

all areas. The plans in this schedule are basedupon grid references of the Ordnance Survey

National Grid defined by the OSGB36 triangulation.

between the carriageway edge and the highway boundary. At all times current legislation applies to



Plan No: BRX0341 Goff's Oak

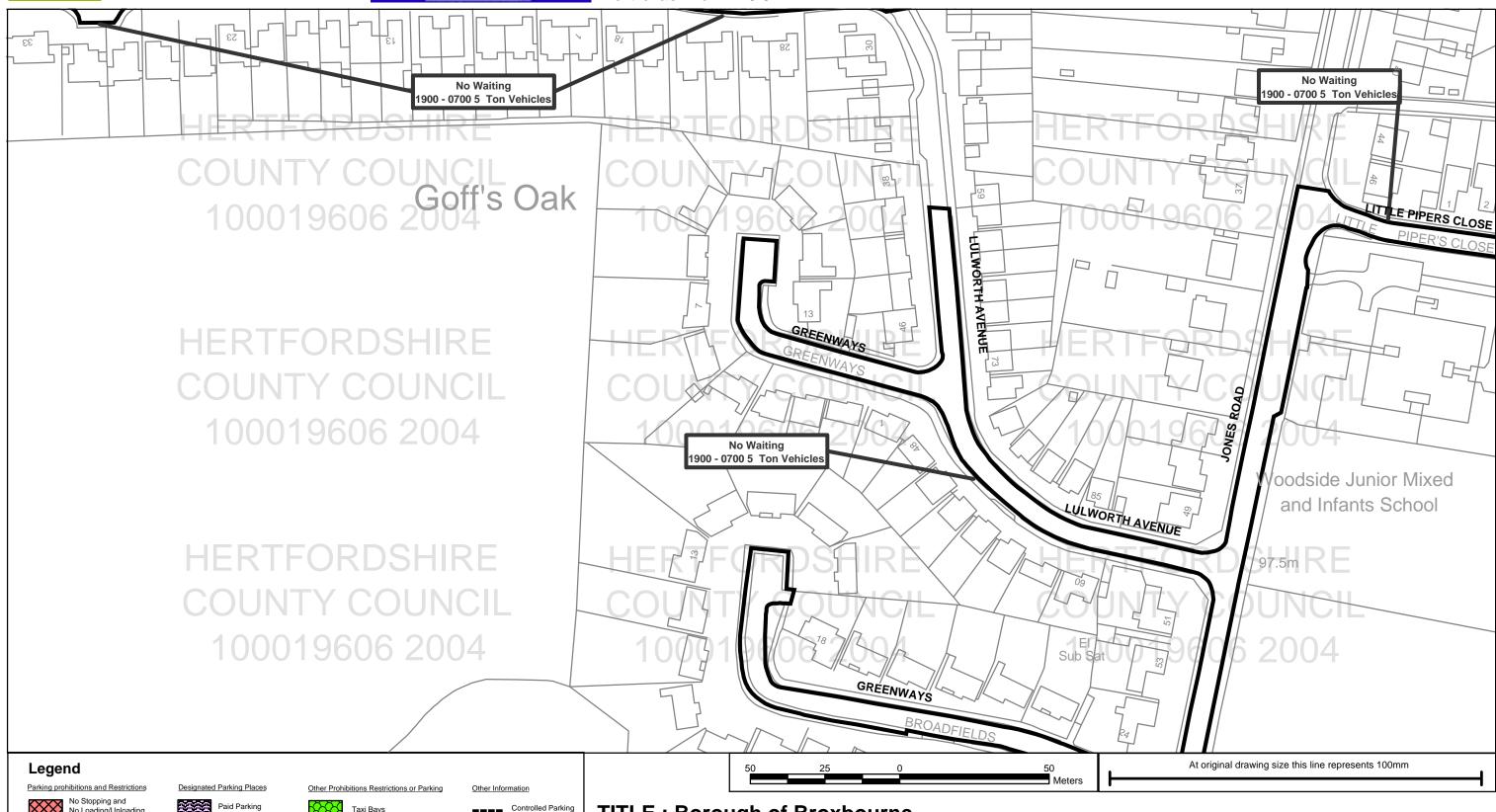


Hertfordshire County Council. County Hall, Pegs Lane, Hertford SG13 8DQ



Borough Of Broxbourne, **Borough Offices, Bishops' College Churchgate Cheshunt** Hertfordshire EN8 9XB

Sheet Revision Number:1 Sheet Active From: 09/05/2005





No Loading/Unloading and No Waiting



No Waiting at Any Time





No Loading/Unloading



Free Parking

Voucher and Permit Holders





Disabled Parking



Loading Unloading

Other Restrictions

Total Restriction Zone

(Can Occur in Conjunction

Controlled Parking

TITLE: Borough of Broxbourne

Control Of Parking Consolidation Order

SCALE: 1:1,250

Based upon the Ordnance Survey material with the permission of Ordnance Survey on behalf of the Controller of Her Majesty's Stationary Office © Crown copyright. Unauthorised reproduction infringes Crown copyright and may lead to prosecution or civil proceedings. Hertfordshire County Council 100019606, 2005

Plan No: BRX0342 Goff's Oak

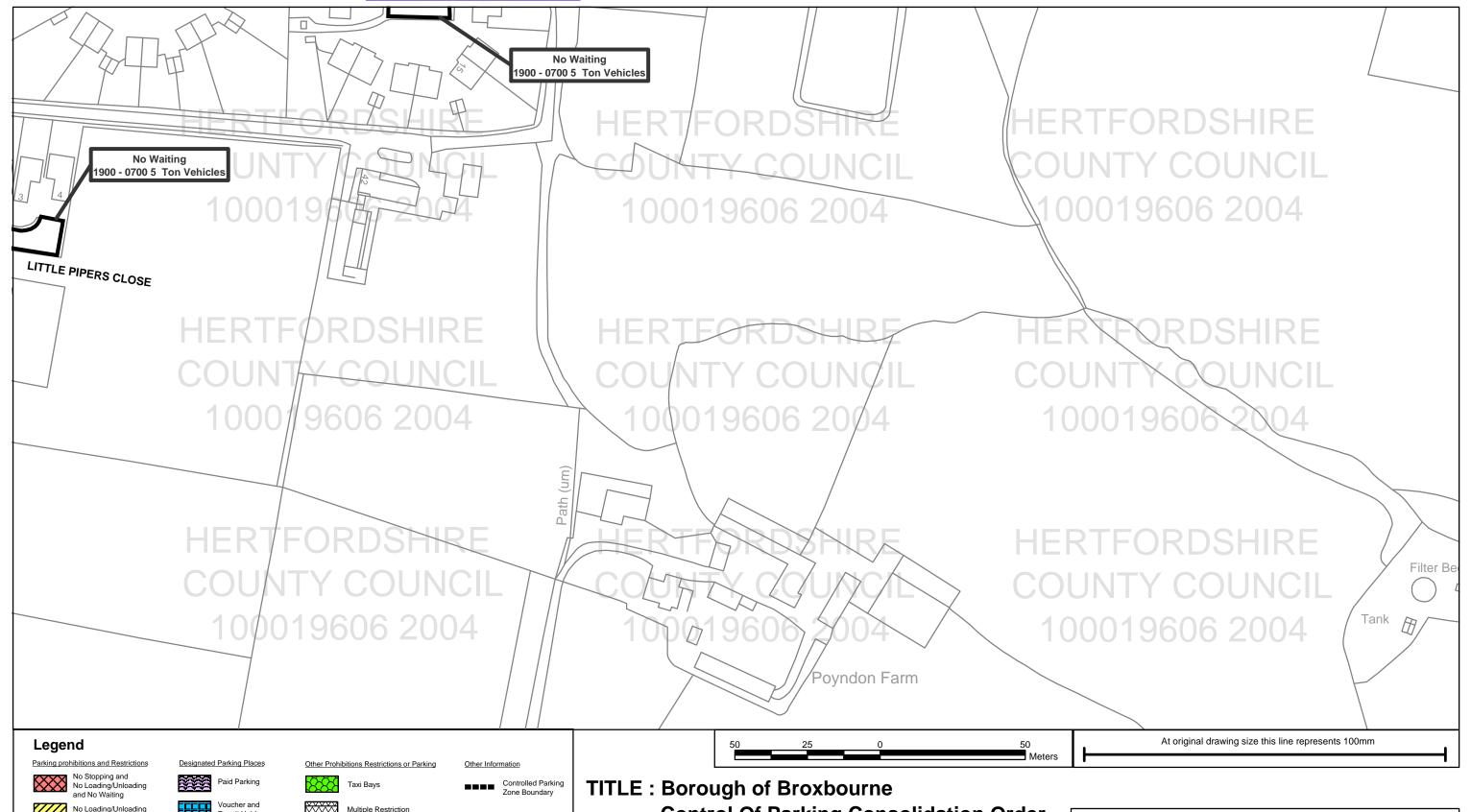
Hertford SG13 8DQ **Hertfordshire**

Hertfordshire County Council, County Hall, Pegs Lane,

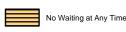


Borough Of Broxbourne, **Borough Offices, Bishops' College Churchgate Cheshunt** Hertfordshire EN8 9XB

Sheet Revision Number:1 Sheet Active From: 09/05/2005



No Loading/Unloading



Restricted Waiting



Other Restrictions

Total Restriction Zone

(Can Occur in Conjunction





Loading Unloading

Control Of Parking Consolidation Order

SCALE: 1:1,250

Based upon the Ordnance Survey material with the permission of Ordnance Survey on behalf of the Controller of Her Majesty's Stationary Office © Crown copyright. Unauthorised reproduction infringes Crown copyright and may lead to prosecution or civil proceedings. Hertfordshire County Council 100019606, 2005

Plan No: BRX0343 Goff's Oak

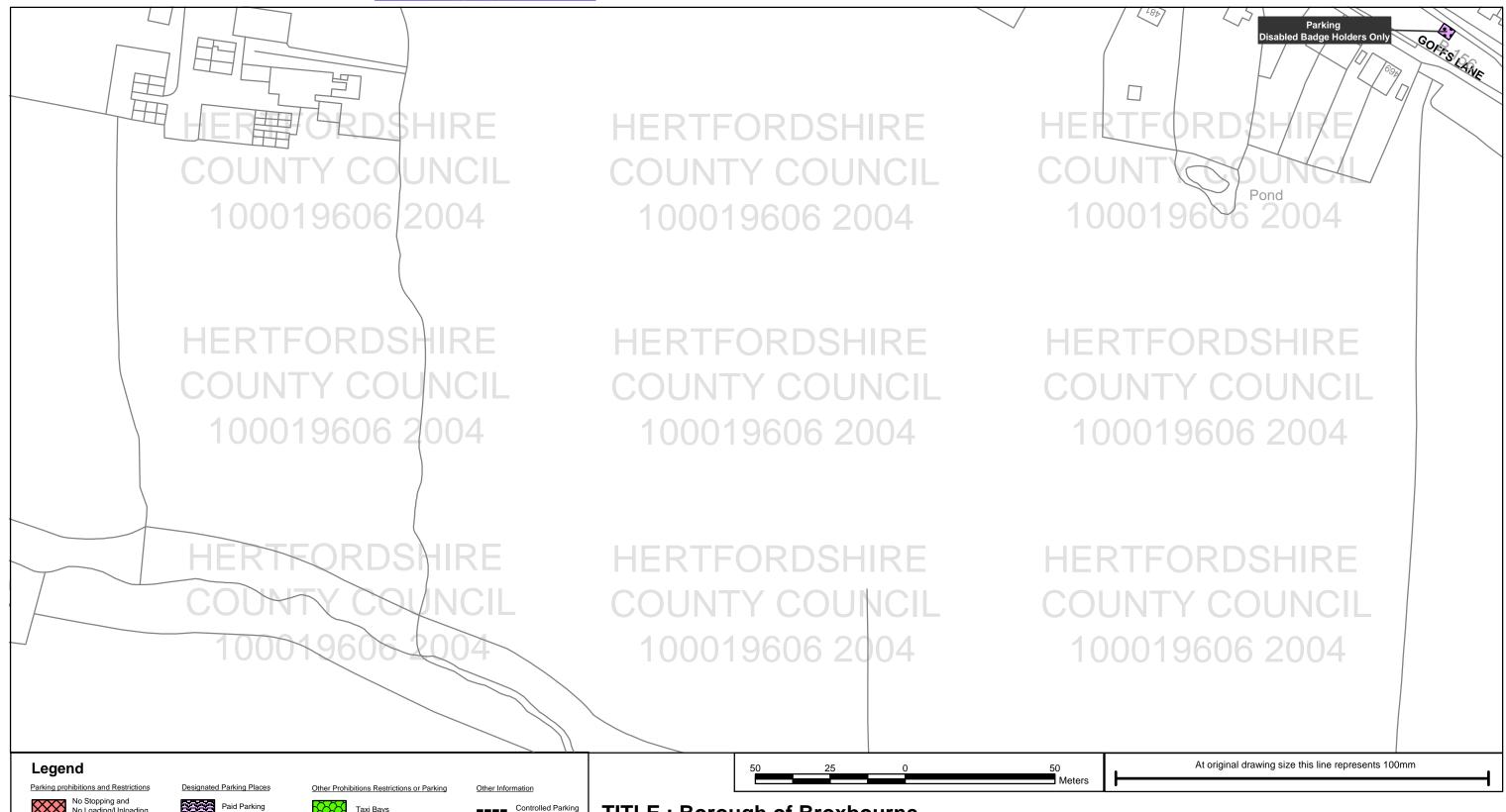


Hertfordshire County Council, County Hall, Pegs Lane, Hertford SG13 8DQ



Borough Of Broxbourne, **Borough Offices, Bishops' College Churchgate Cheshunt** Hertfordshire EN8 9XB

Sheet Revision Number:1 Sheet Active From: 09/05/2005





No Loading/Unloading and No Waiting No Loading/Unloading



No Waiting at Any Time



Restricted Waiting











Loading Unloading

Total Restriction Zone (Can Occur in Conjunction with Other Restrictions'

Other Restrictions

Multiple Restriction

TITLE: Borough of Broxbourne

Control Of Parking Consolidation Order

SCALE: 1:1,250

Based upon the Ordnance Survey material with the permission of Ordnance Survey on behalf of the Controller of Her Majesty's Stationary Office © Crown copyright. Unauthorised reproduction infringes Crown copyright and may lead to prosecution or civil proceedings. Hertfordshire County Council 100019606, 2005

Plan No: BRX0344 Goff's Oak



Hertfordshire County Council, County Hall, Pegs Lane, Hertford SG13 8DQ

Free Parking

Disabled Parking

Loading Unloading

No Waiting at Any Time

Restricted Waiting

Other Restrictions

Total Restriction Zone

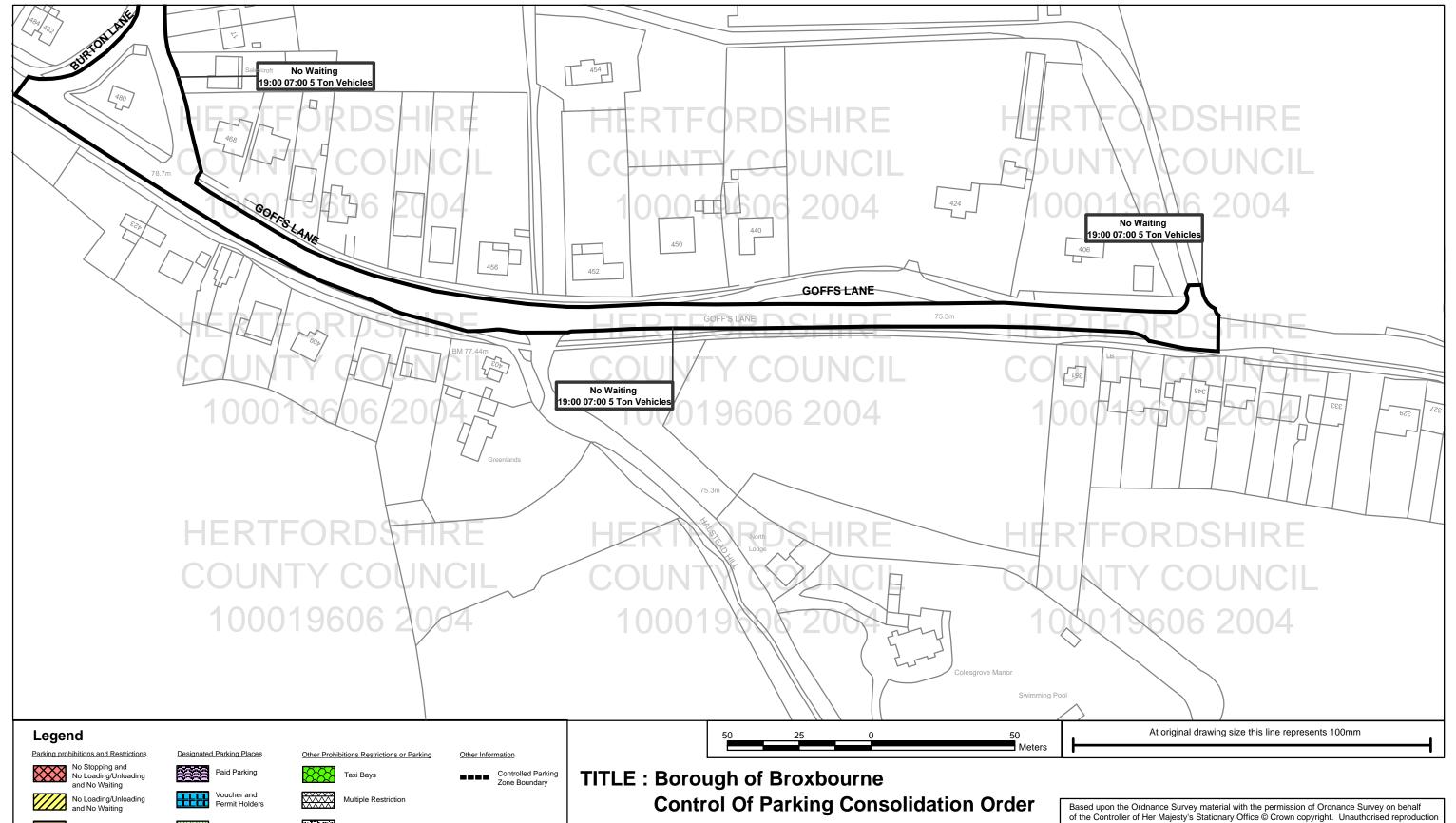
with Other Restrictions)

(Can Occur in Conjunction



Borough Of Broxbourne, Borough Offices, Bishops' College Churchgate Cheshunt Hertfordshire EN8 9XB

Sheet Revision Number:1 Sheet Active From: 09/05/2005



SCALE: 1:1,250

infringes Crown copyright and may lead to prosecution or civil proceedings.

Hertfordshire County Council 100019606, 2005

All areas over which the provisions of the orders apply are defined by the shaded areas as shown on the following plans plus a contiguous area not indicated on the plans of verge and/or footway between the carriageway edge and the highway boundary. At all times current legislation applies to all areas. The plans in this schedule are basedupon grid references of the Ordnance Survey

Plan No: BRX0355 Goff's Oak

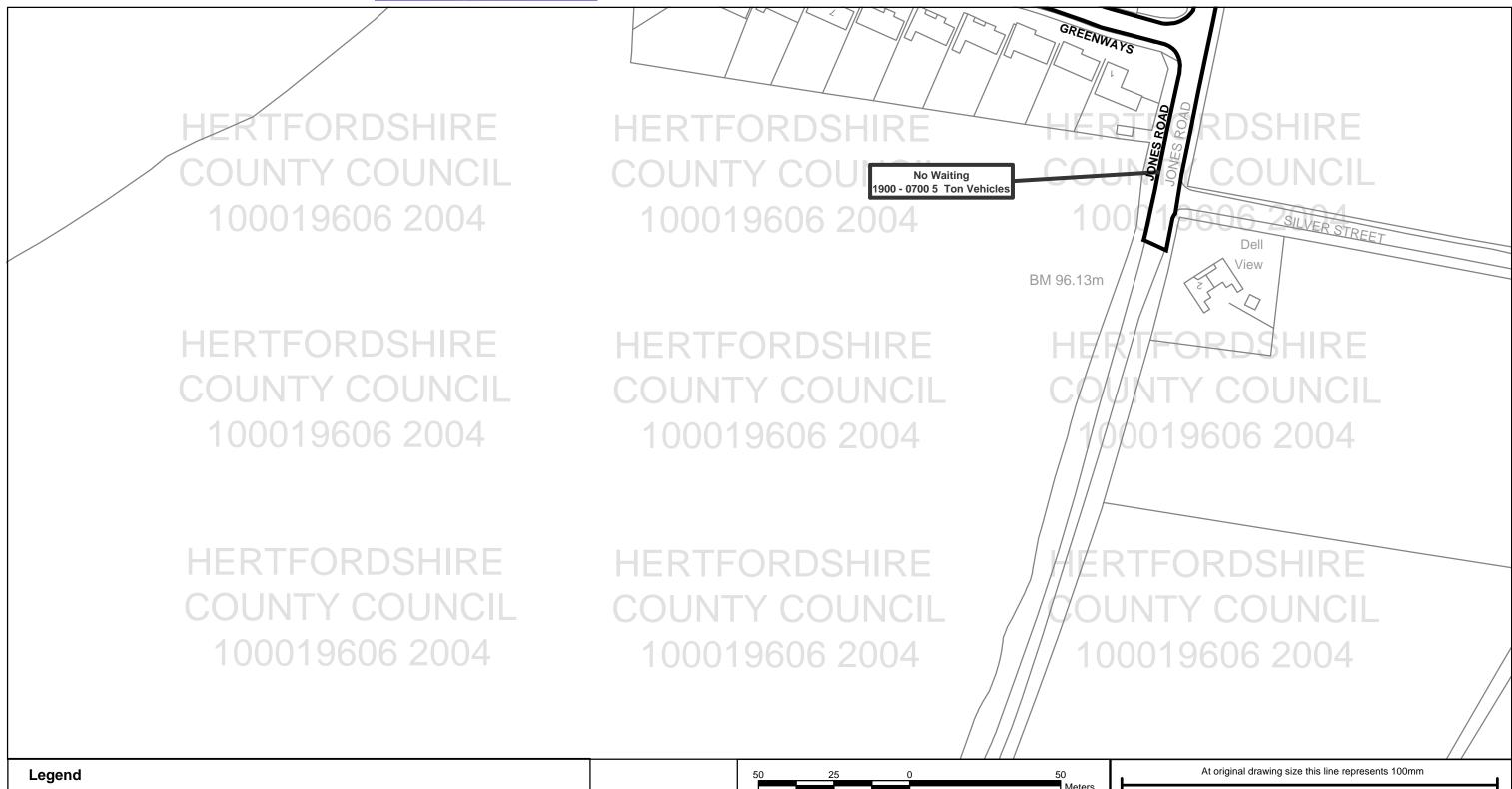


Hertfordshire County Council, County Hall, Pegs Lane, Hertford SG13 8DQ

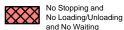


Borough Of Broxbourne, **Borough Offices, Bishops' College Churchgate Cheshunt** Hertfordshire EN8 9XB

Sheet Revision Number:1 Sheet Active From: 09/05/2005



Parking prohibitions and Restrictions



No Loading/Unloading



lo Waiting at Any Time

Restricted Waiting

Designated Parking Places



Loading Unloading

Multiple Restriction

Other Prohibitions Restrictions or Parking



Other Restrictions



Total Restriction Zone



(Can Occur in Conjunction with Other Restrictions)

Controlled Parking

TITLE: Borough of Broxbourne

Control Of Parking Consolidation Order

SCALE: 1:1,250

Based upon the Ordnance Survey material with the permission of Ordnance Survey on behalf of the Controller of Her Majesty's Stationary Office © Crown copyright. Unauthorised reproduction infringes Crown copyright and may lead to prosecution or civil proceedings. Hertfordshire County Council 100019606, 2005

Plan No: BRX0358 Goff's Oak

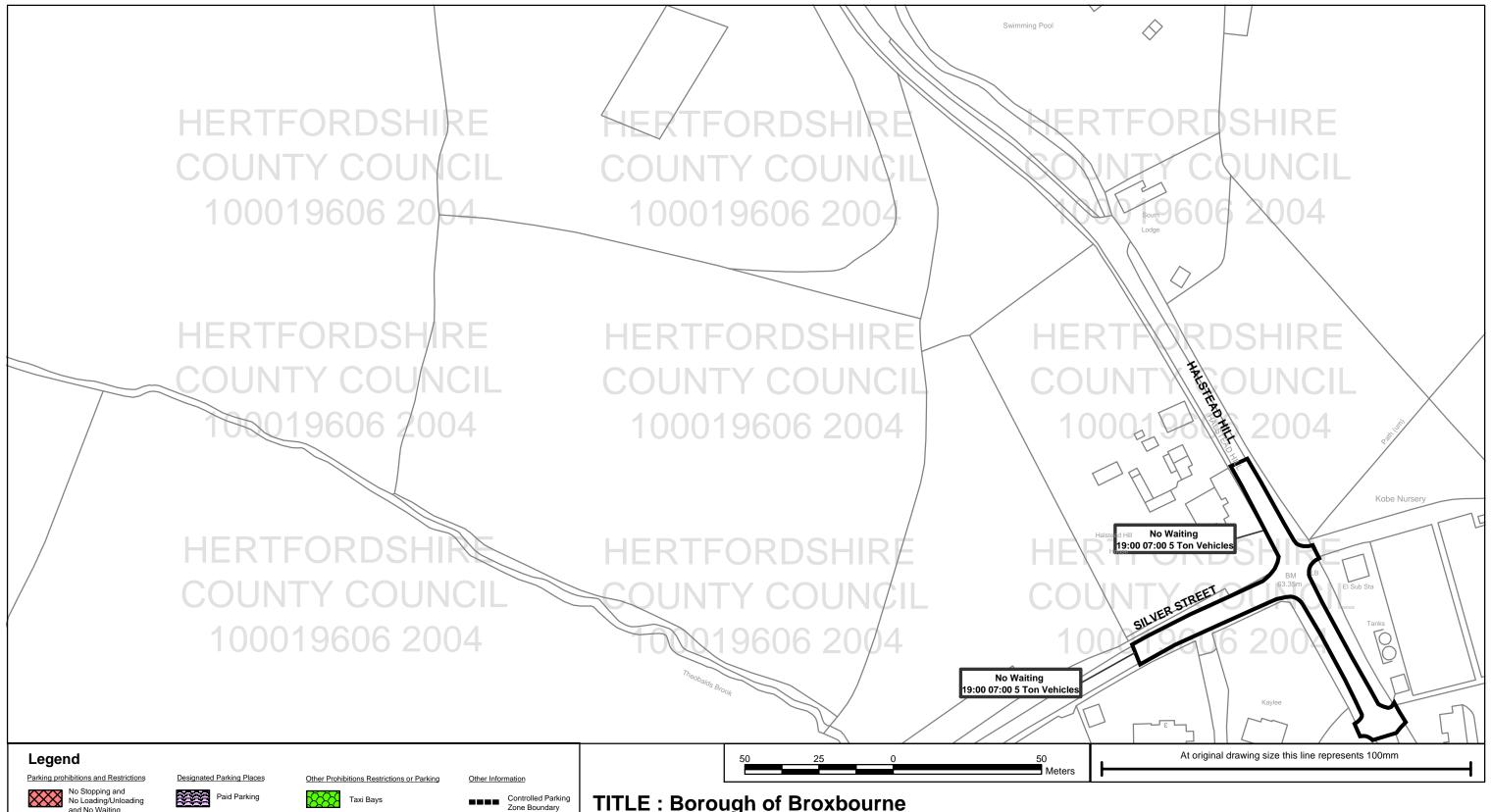


Hertfordshire County Council, County Hall, Pegs Lane, Hertford SG13 8DQ



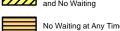
Borough Of Broxbourne, **Borough Offices, Bishops' College Churchgate Cheshunt** Hertfordshire EN8 9XB

Sheet Revision Number:1 Sheet Active From: 09/05/2005





No Loading/Unloading



No Waiting at Any Time

Restricted Waiting



Disabled Parking

Loading Unloading

Voucher and Permit Holders





Multiple Restriction



Other Restrictions



Total Restriction Zone



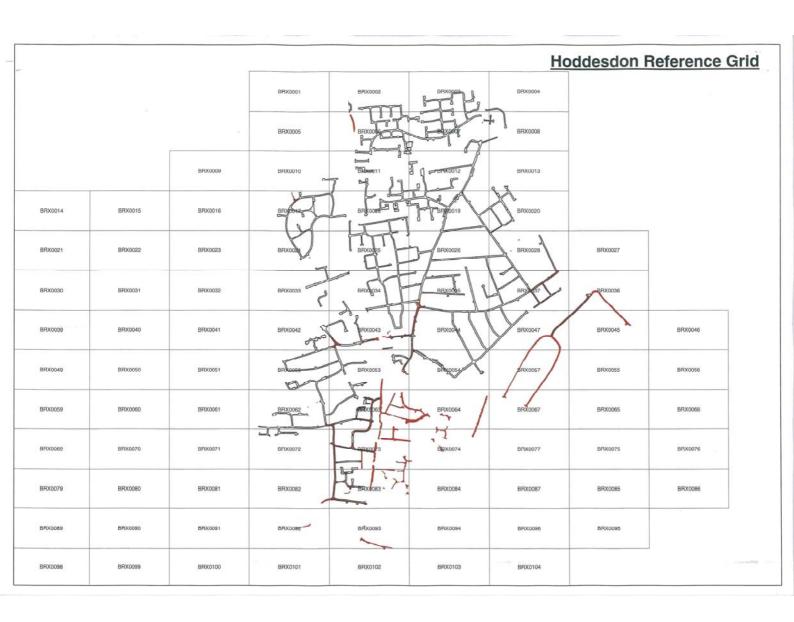
(Can Occur in Conjunction

TITLE: Borough of Broxbourne

Control Of Parking Consolidation Order

SCALE: 1:1,250

Based upon the Ordnance Survey material with the permission of Ordnance Survey on behalf of the Controller of Her Majesty's Stationary Office © Crown copyright. Unauthorised reproduction infringes Crown copyright and may lead to prosecution or civil proceedings. Hertfordshire County Council 100019606, 2005



Plan No: BRX0002 Hoddesdon



Hertfordshire County Council, County Hall, Pegs Lane, Hertford SG13 8DQ

Loading Unloading

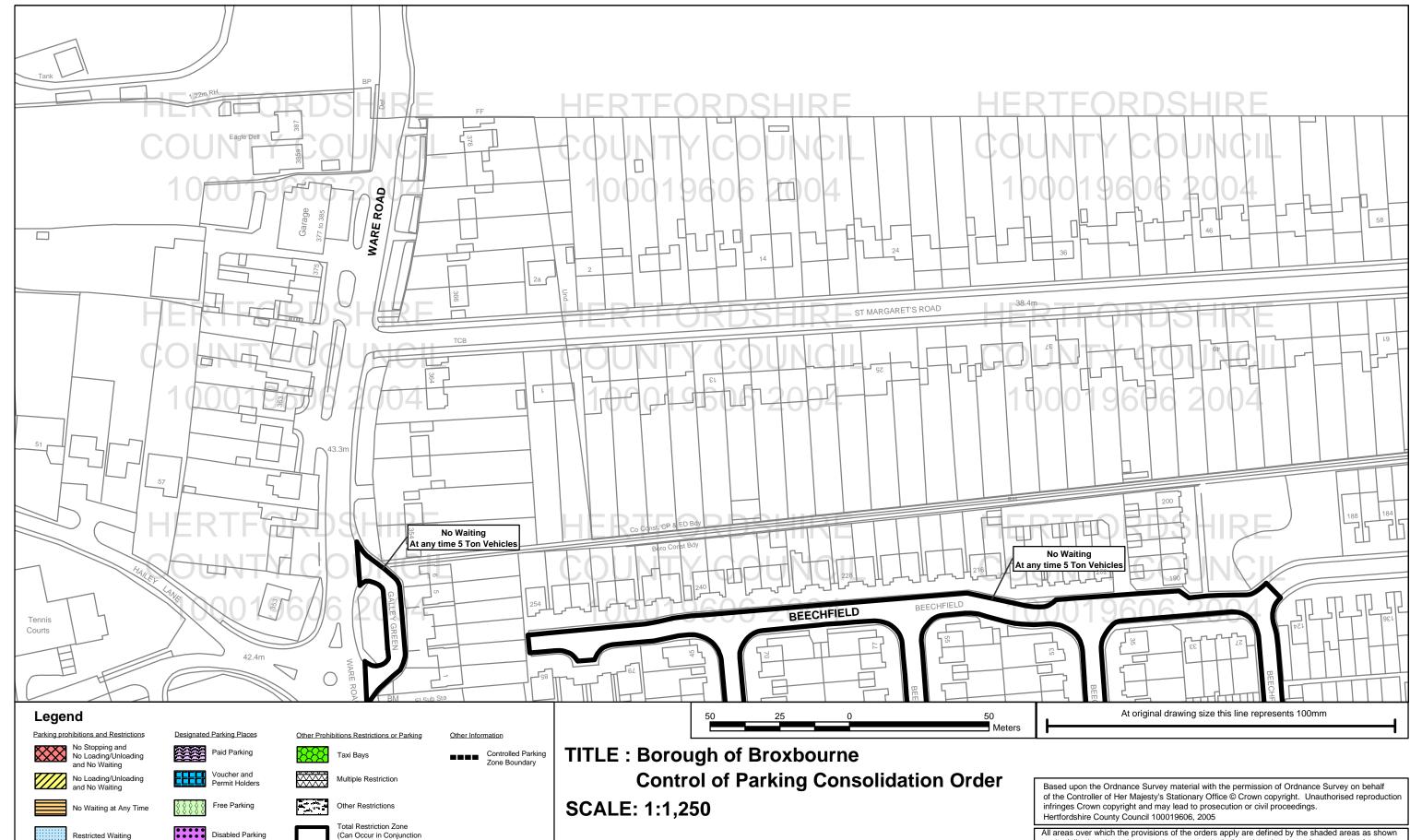


Borough Of Broxbourne, Borough Offices, Bishops' College Churchgate Cheshunt Hertfordshire EN8 9XB

Sheet Revision Number:1 Sheet Active From: 09/05/2005

on the following plans plus a contiguous area not indicated on the plans of verge and/or footway between the carriageway edge and the highway boundary. At all times current legislation applies to

all areas. The plans in this schedule are basedupon grid references of the Ordnance Survey



Plan No: BRX0003 Hoddesdon



Hertfordshire County Council, County Hall, Pegs Lane, Hertford SG13 8DQ

Disabled Parking

Loading Unloading

Restricted Waiting



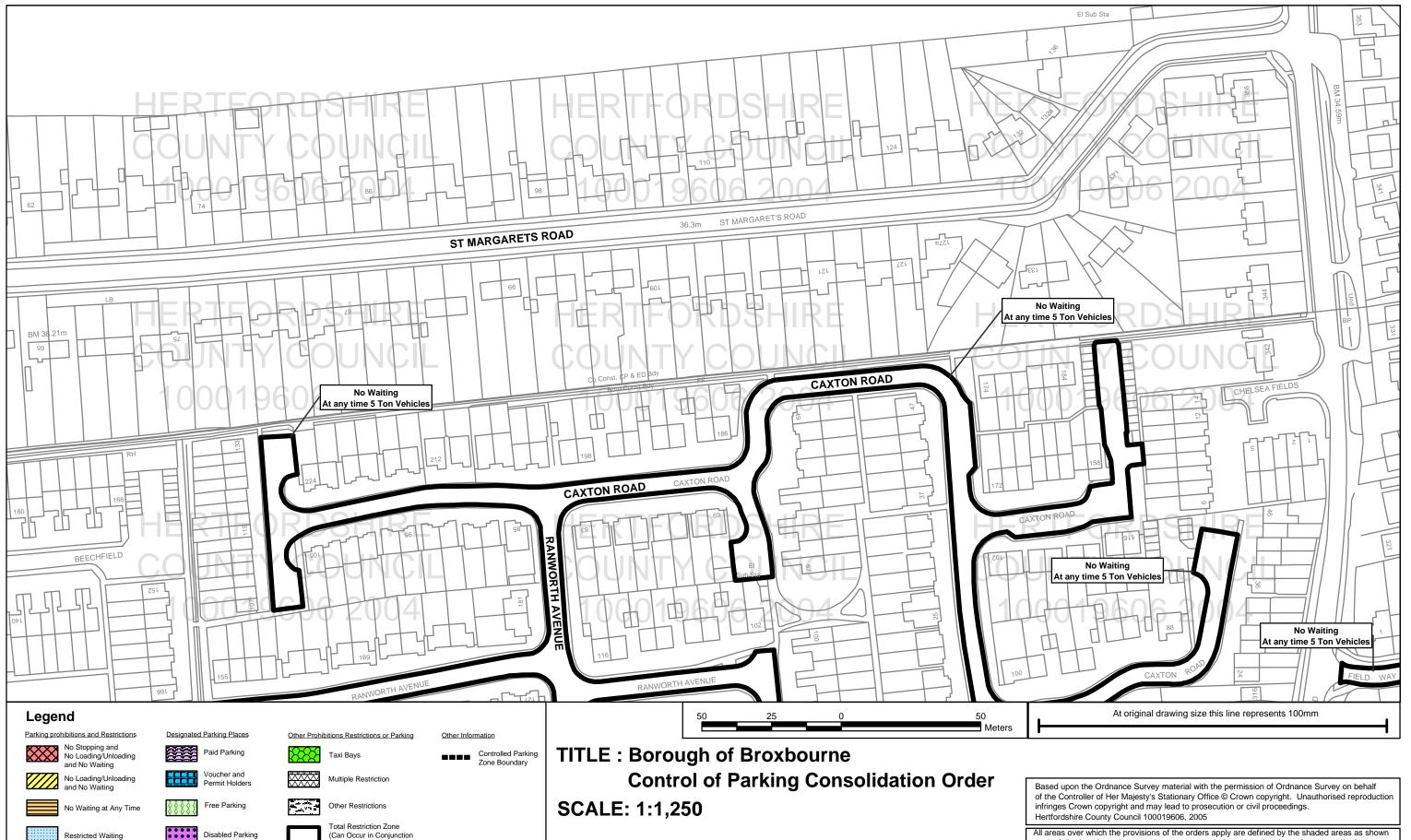
Borough Of Broxbourne, **Borough Offices, Bishops' College Churchgate Cheshunt** Hertfordshire EN8 9XB

Sheet Revision Number:1 Sheet Active From: 09/05/2005

All areas over which the provisions of the orders apply are defined by the shaded areas as shown

on the following plans plus a contiguous area not indicated on the plans of verge and/or footway between the carriageway edge and the highway boundary. At all times current legislation applies to

all areas. The plans in this schedule are basedupon grid references of the Ordnance Survey



Plan No: BRX0004 Hoddesdon



Restricted Waiting

Disabled Parking

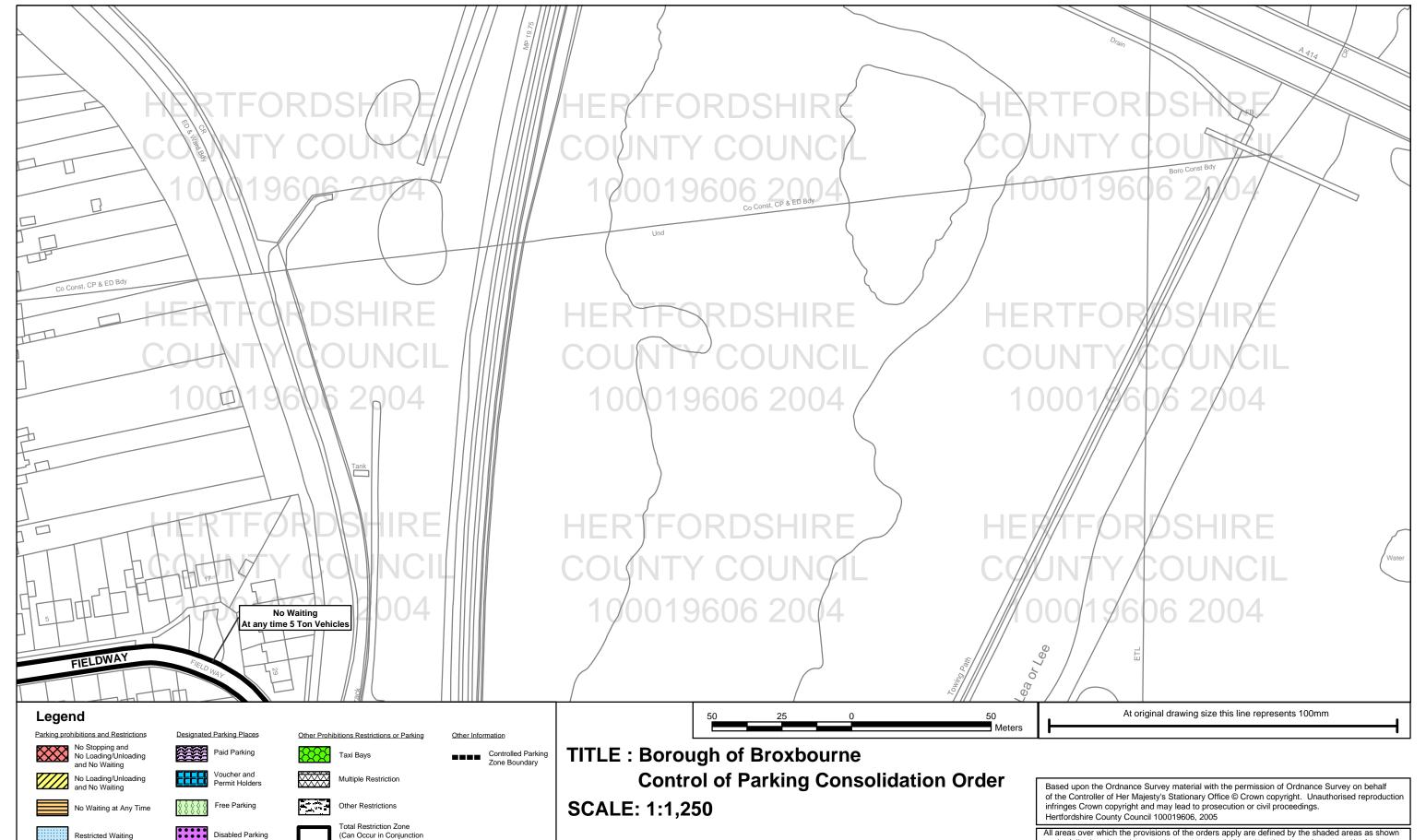
Loading Unloading

Hertfordshire County Council, County Hall, Pegs Lane, Hertford SG13 8DQ



Borough Of Broxbourne, **Borough Offices, Bishops' College Churchgate Cheshunt** Hertfordshire EN8 9XB

Sheet Revision Number:1 Sheet Active From: 09/05/2005



Plan No: BRX0006 Hoddesdon



Hertfordshire County Council, County Hall, Pegs Lane, Hertford SG13 8DQ

Loading Unloading

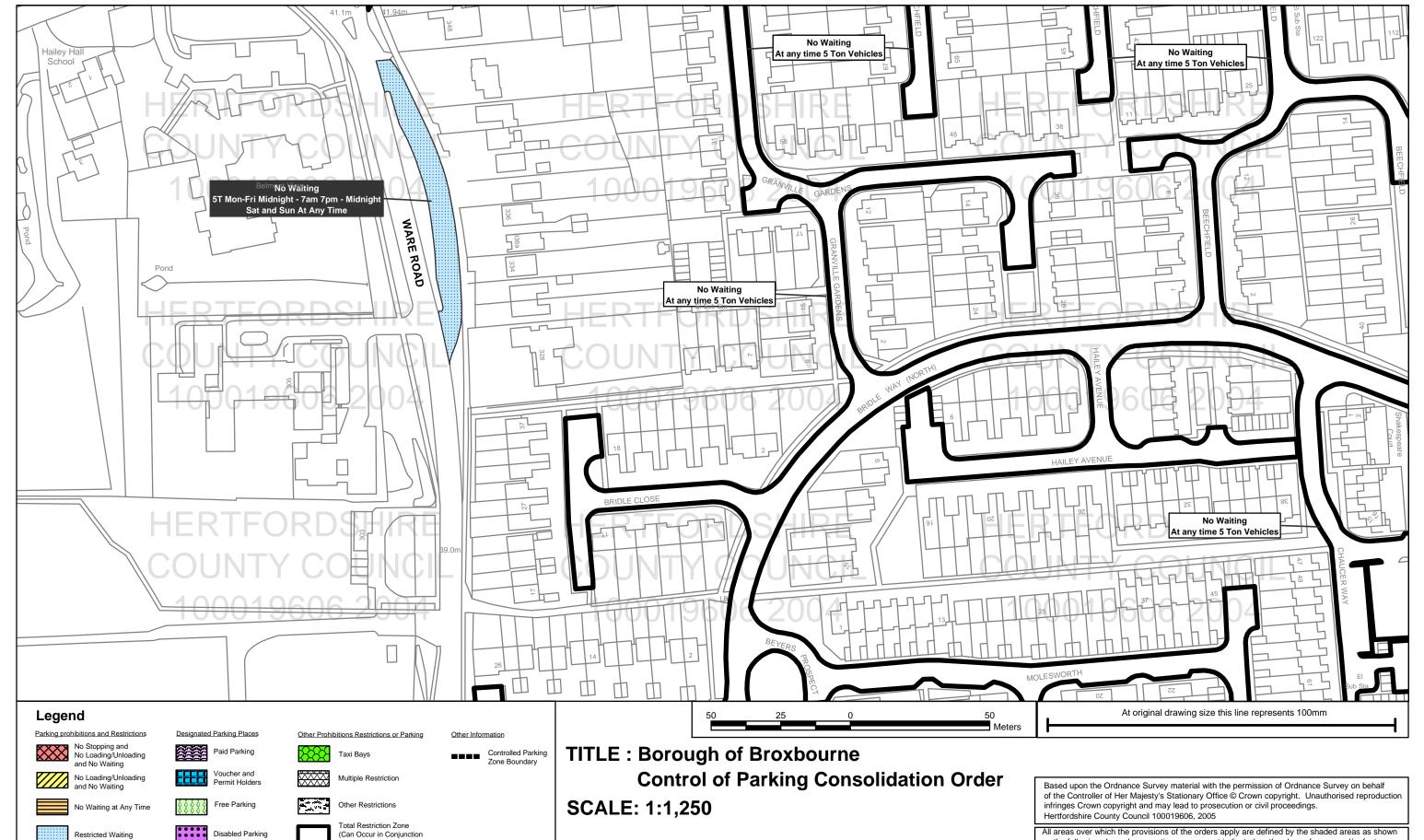


Borough Of Broxbourne, Borough Offices, Bishops' College Churchgate Cheshunt Hertfordshire EN8 9XB

Sheet Revision Number:1 Sheet Active From: 09/05/2005

on the following plans plus a contiguous area not indicated on the plans of verge and/or footway between the carriageway edge and the highway boundary. At all times current legislation applies to

all areas. The plans in this schedule are basedupon grid references of the Ordnance Survey



Plan No: BRX0007 Hoddesdon



Restricted Waiting

Disabled Parking

Loading Unloading

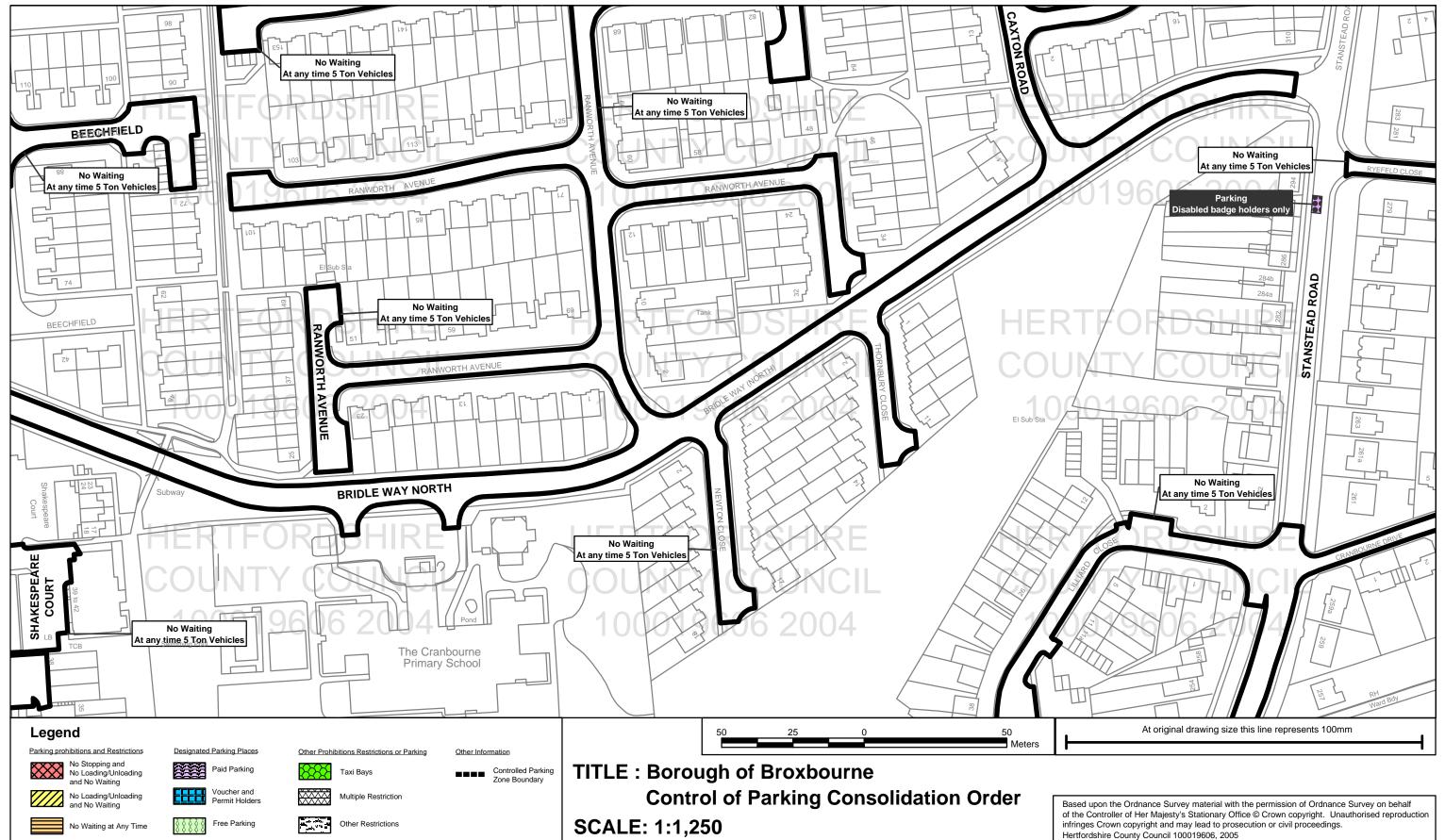
Hertfordshire County Council, County Hall, Pegs Lane, Hertford SG13 8DQ



Total Restriction Zone (Can Occur in Conjunction

Borough Of Broxbourne, Borough Offices, Bishops' College Churchgate Cheshunt Hertfordshire EN8 9XB

Sheet Revision Number:1 Sheet Active From: 09/05/2005



Plan No: BRX0008 Hoddesdon



Hertfordshire County Council, County Hall, Pegs Lane, Hertford SG13 8DQ

Loading Unloading

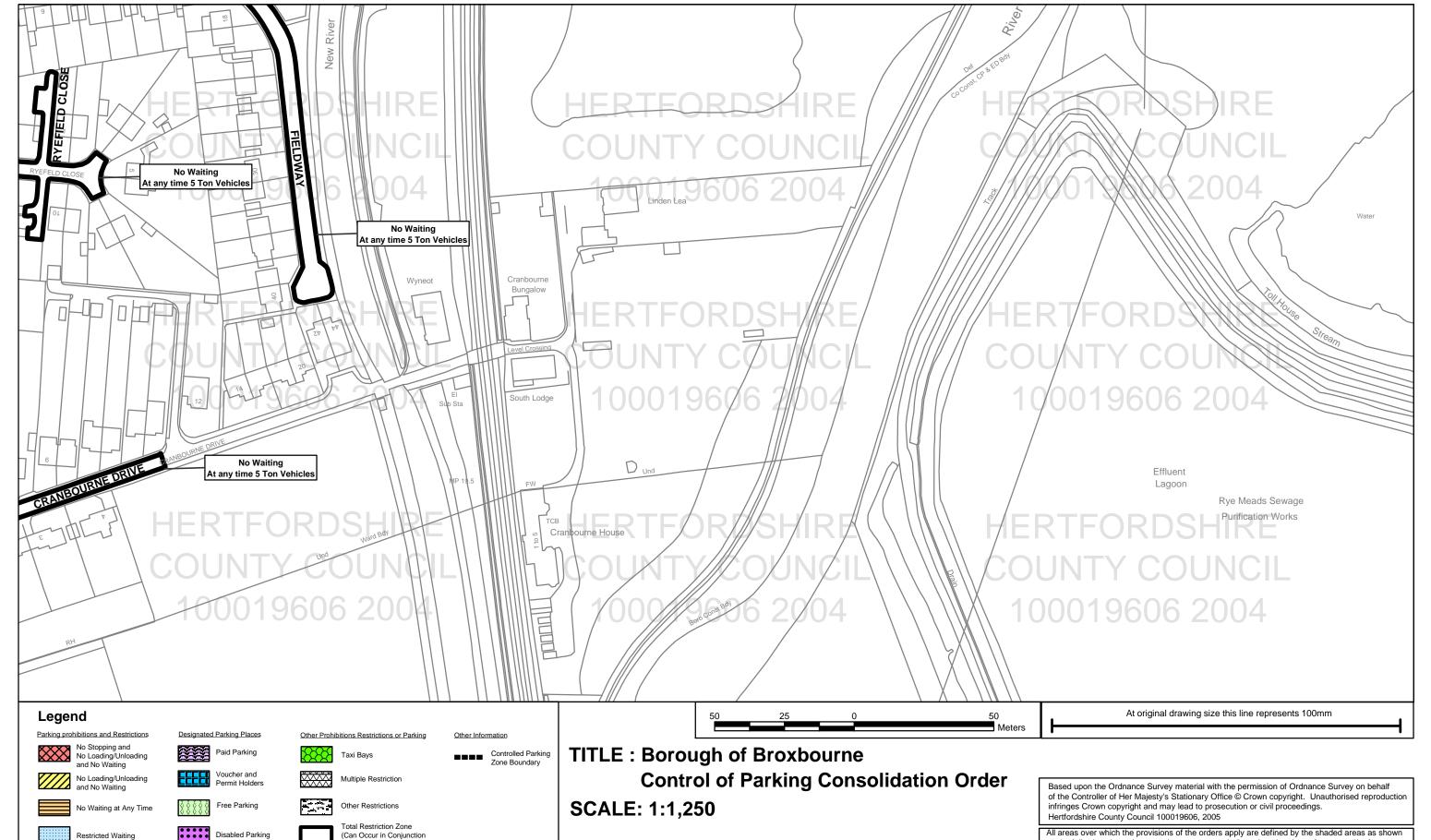


Borough Of Broxbourne, Borough Offices, Bishops' College Churchgate Cheshunt Hertfordshire EN8 9XB

Sheet Revision Number:1 Sheet Active From: 09/05/2005

on the following plans plus a contiguous area not indicated on the plans of verge and/or footway between the carriageway edge and the highway boundary. At all times current legislation applies to

all areas. The plans in this schedule are basedupon grid references of the Ordnance Survey



Plan No: BRX0010 Hoddesdon



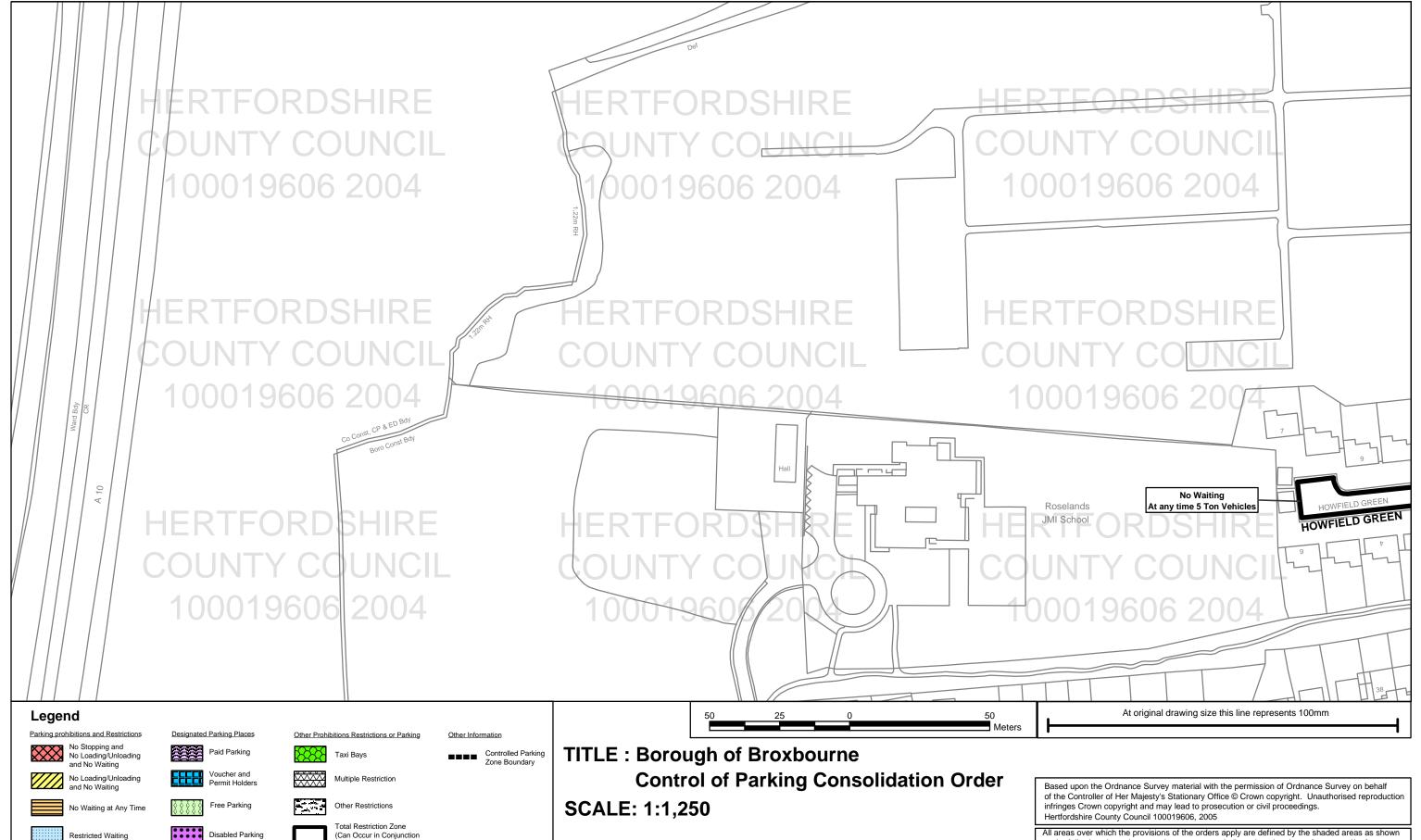
Hertfordshire County Council, County Hall, Pegs Lane, Hertford SG13 8DQ

Loading Unloading



Borough Of Broxbourne, Borough Offices, Bishops' College Churchgate Cheshunt Hertfordshire EN8 9XB

Sheet Revision Number:1 Sheet Active From: 09/05/2005



Plan No: BRX0011 Hoddesdon



Hertfordshire County Council, County Hall, Pegs Lane, Hertford SG13 8DQ

Disabled Parking

Loading Unloading

Restricted Waiting

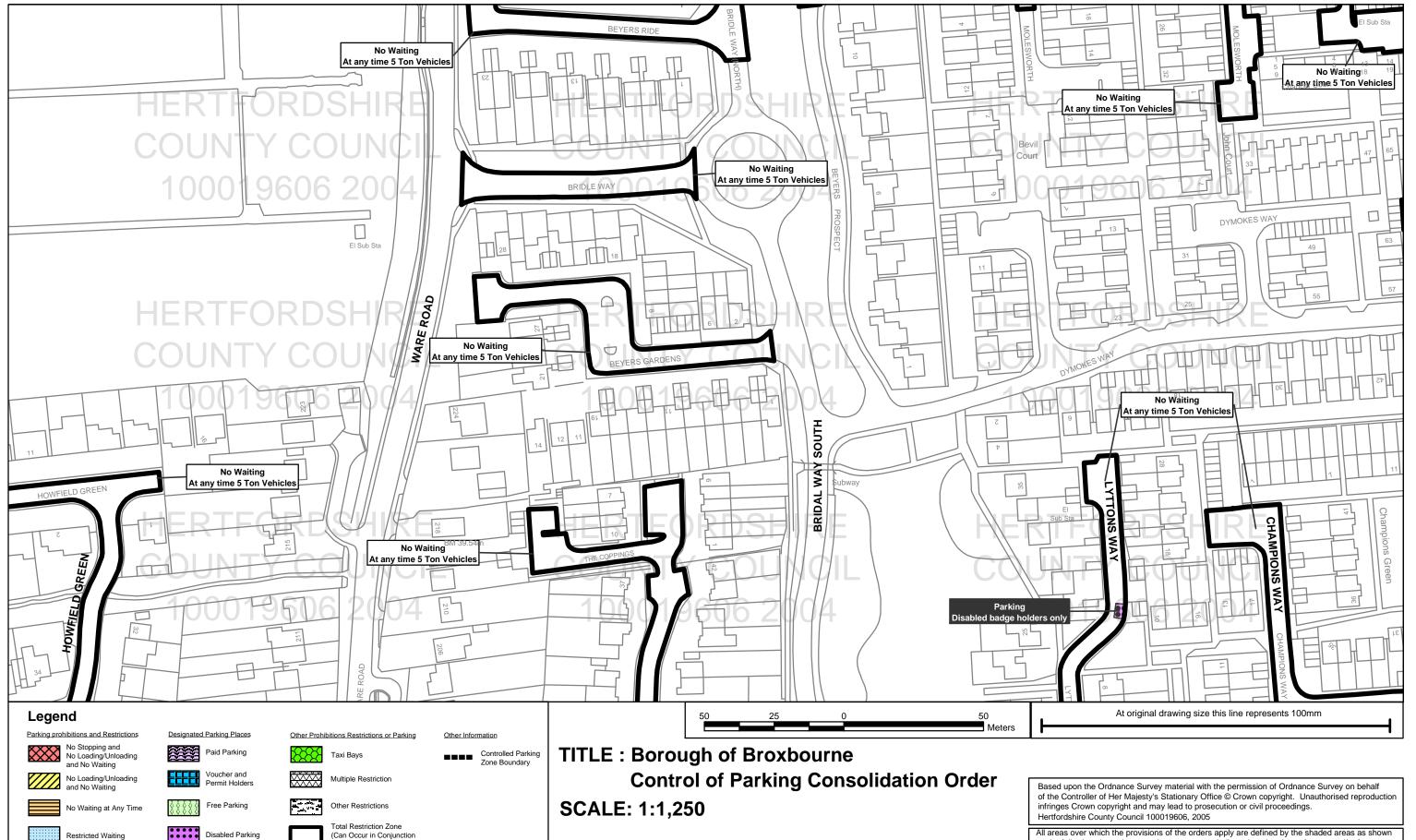


Borough Of Broxbourne, **Borough Offices, Bishops' College Churchgate Cheshunt** Hertfordshire EN8 9XB

Sheet Revision Number:1 Sheet Active From: 09/05/2005

on the following plans plus a contiguous area not indicated on the plans of verge and/or footway between the carriageway edge and the highway boundary. At all times current legislation applies to

all areas. The plans in this schedule are basedupon grid references of the Ordnance Survey



Plan No: BRX0012 Hoddesdon



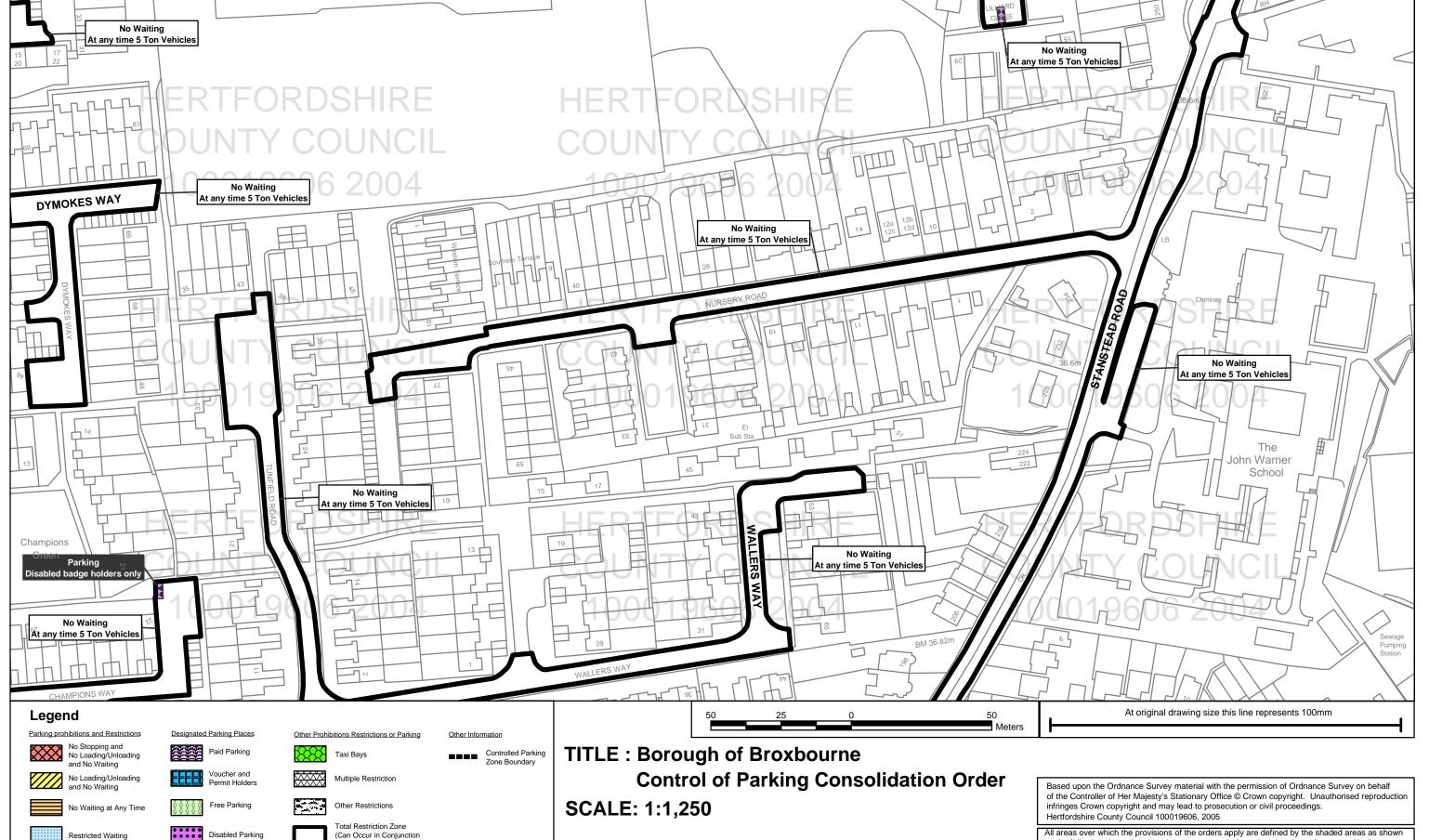
Hertfordshire County Council, County Hall, Pegs Lane, Hertford SG13 8DQ

Loading Unloading



Borough Of Broxbourne, Borough Offices, Bishops' College Churchgate Cheshunt Hertfordshire EN8 9XB

Sheet Revision Number:1 Sheet Active From: 09/05/2005



Plan No: BRX0013 Hoddesdon



Hertfordshire County Council, County Hall, Pegs Lane, Hertford SG13 8DQ



Total Restriction Zone (Can Occur in Conjunction

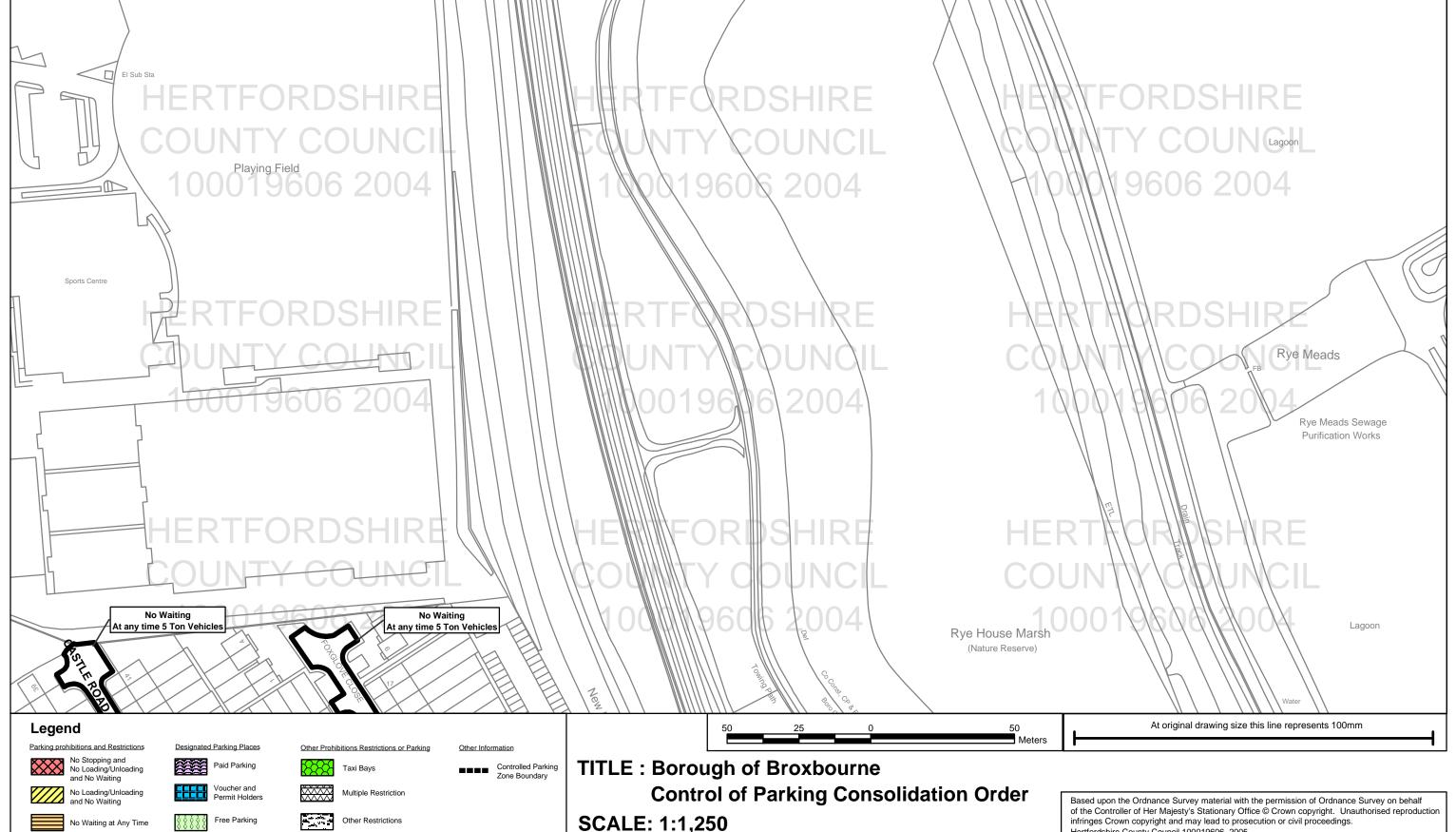
Disabled Parking

Loading Unloading

Restricted Waiting

Borough Of Broxbourne, **Borough Offices, Bishops' College Churchgate Cheshunt** Hertfordshire EN8 9XB

Sheet Revision Number:1 Sheet Active From: 09/05/2005



Hertfordshire County Council 100019606, 2005

Plan No: BRX0017 Hoddesdon

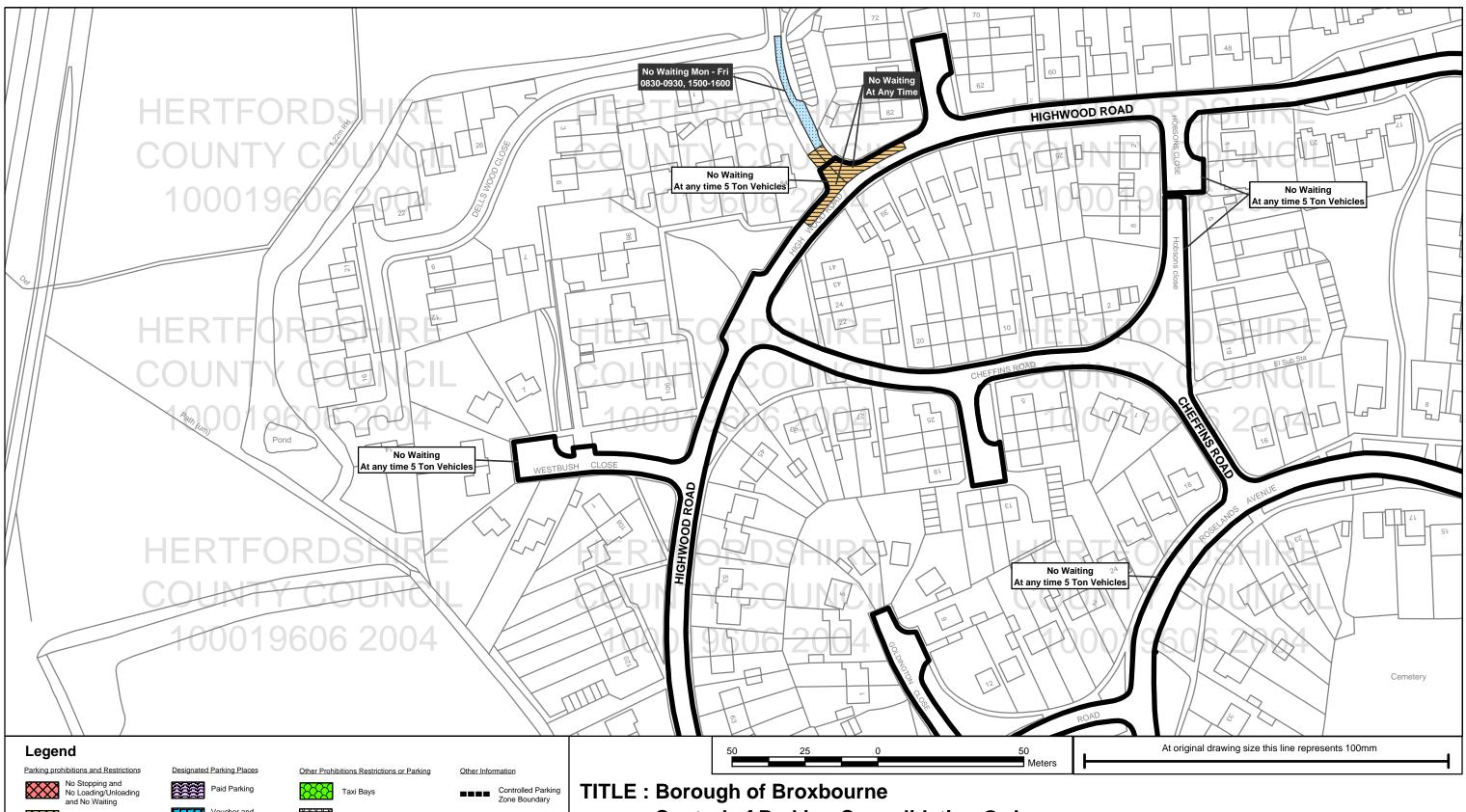


Hertfordshire County Council, County Hall, Pegs Lane, Hertford SG13 8DQ



Borough Of Broxbourne, **Borough Offices, Bishops' College Churchgate Cheshunt** Hertfordshire EN8 9XB

Sheet Revision Number:1 Sheet Active From: 09/05/2005



No Loading/Unloading



No Waiting at Any Time





Loading Unloading





Total Restriction Zone (Can Occur in Conjunction

Other Restrictions

Control of Parking Consolidation Order

SCALE: 1:1,250

Based upon the Ordnance Survey material with the permission of Ordnance Survey on behalf of the Controller of Her Majesty's Stationary Office © Crown copyright. Unauthorised reproduction infringes Crown copyright and may lead to prosecution or civil proceedings Hertfordshire County Council 100019606, 2005

Plan No: BRX0018 Hoddesdon



Hertfordshire County Council, County Hall, Pegs Lane, Hertford SG13 8DQ

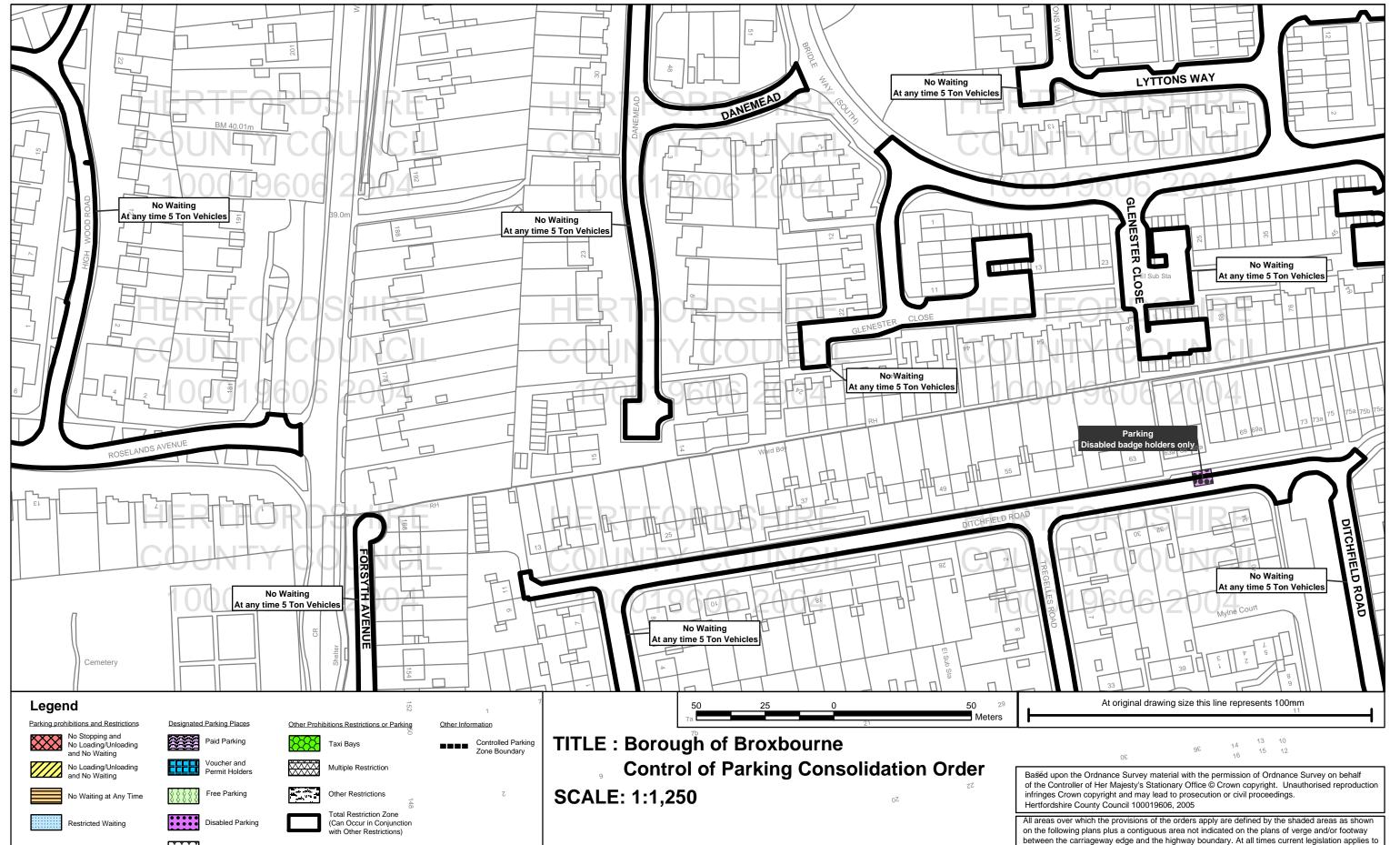
Loading Unloading



Borough Of Broxbourne, Borough Offices, Bishops' College Churchgate Cheshunt Hertfordshire EN8 9XB

Sheet Revision Number:1 Sheet Active From: 09/05/2005

all areas. The plans in this schedule are basedupon grid references of the Ordnance Survey



Plan No: BRX0019 Hoddesdon



Hertfordshire County Council, County Hall, Pegs Lane, Hertford SG13 8DQ

Loading Unloading

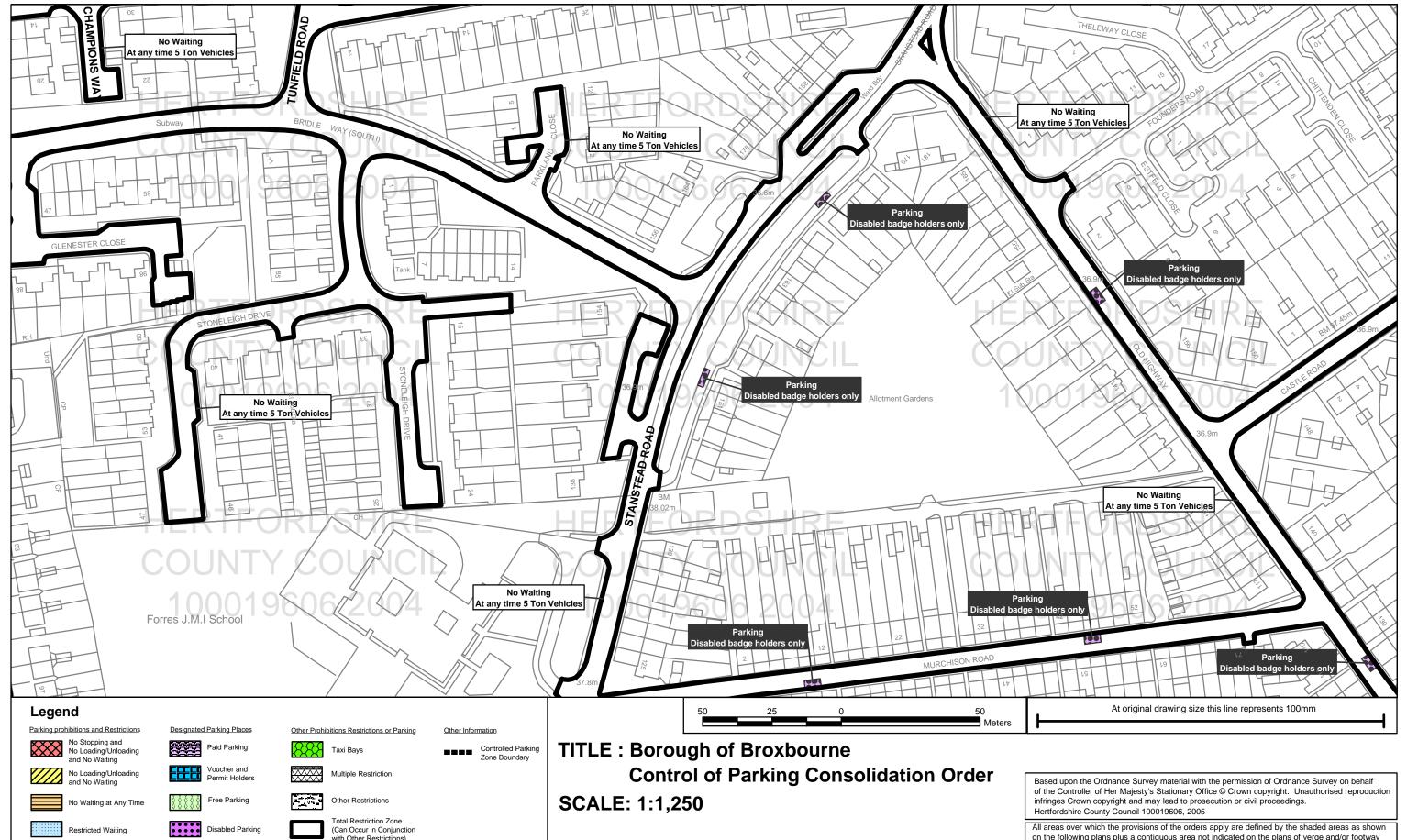


Borough Of Broxbourne, Borough Offices, Bishops' College Churchgate Cheshunt Hertfordshire EN8 9XB

Sheet Revision Number:1 Sheet Active From: 09/05/2005

between the carriageway edge and the highway boundary. At all times current legislation applies to

all areas. The plans in this schedule are basedupon grid references of the Ordnance Survey



Plan No: BRX0020 Hoddesdon



Hertfordshire County Council, County Hall, Pegs Lane, Hertford SG13 8DQ

Disabled Parking

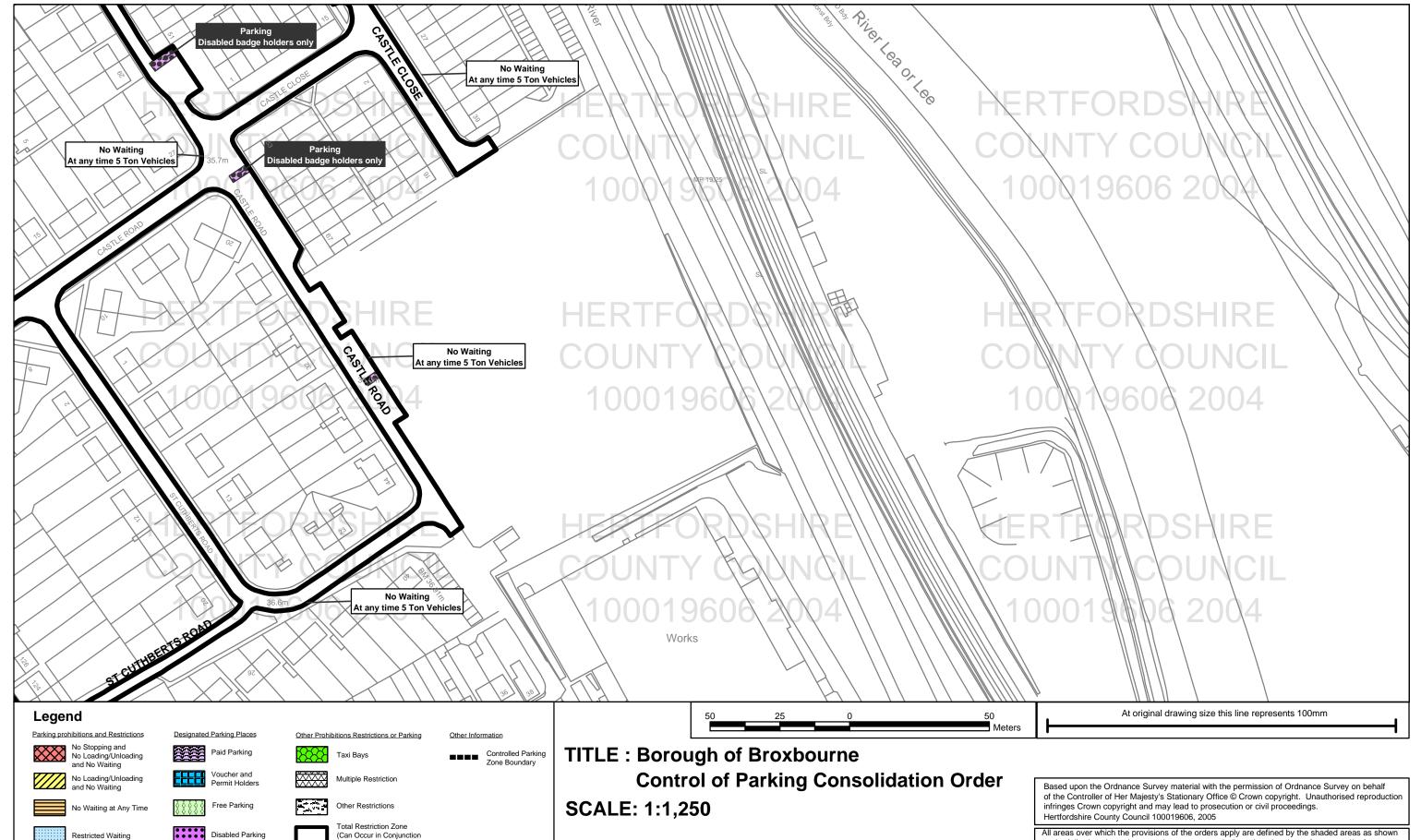
Loading Unloading

Restricted Waiting



Borough Of Broxbourne, **Borough Offices, Bishops' College Churchgate Cheshunt** Hertfordshire EN8 9XB

Sheet Revision Number:1 Sheet Active From: 09/05/2005



Plan No: BRX0024 Hoddesdon

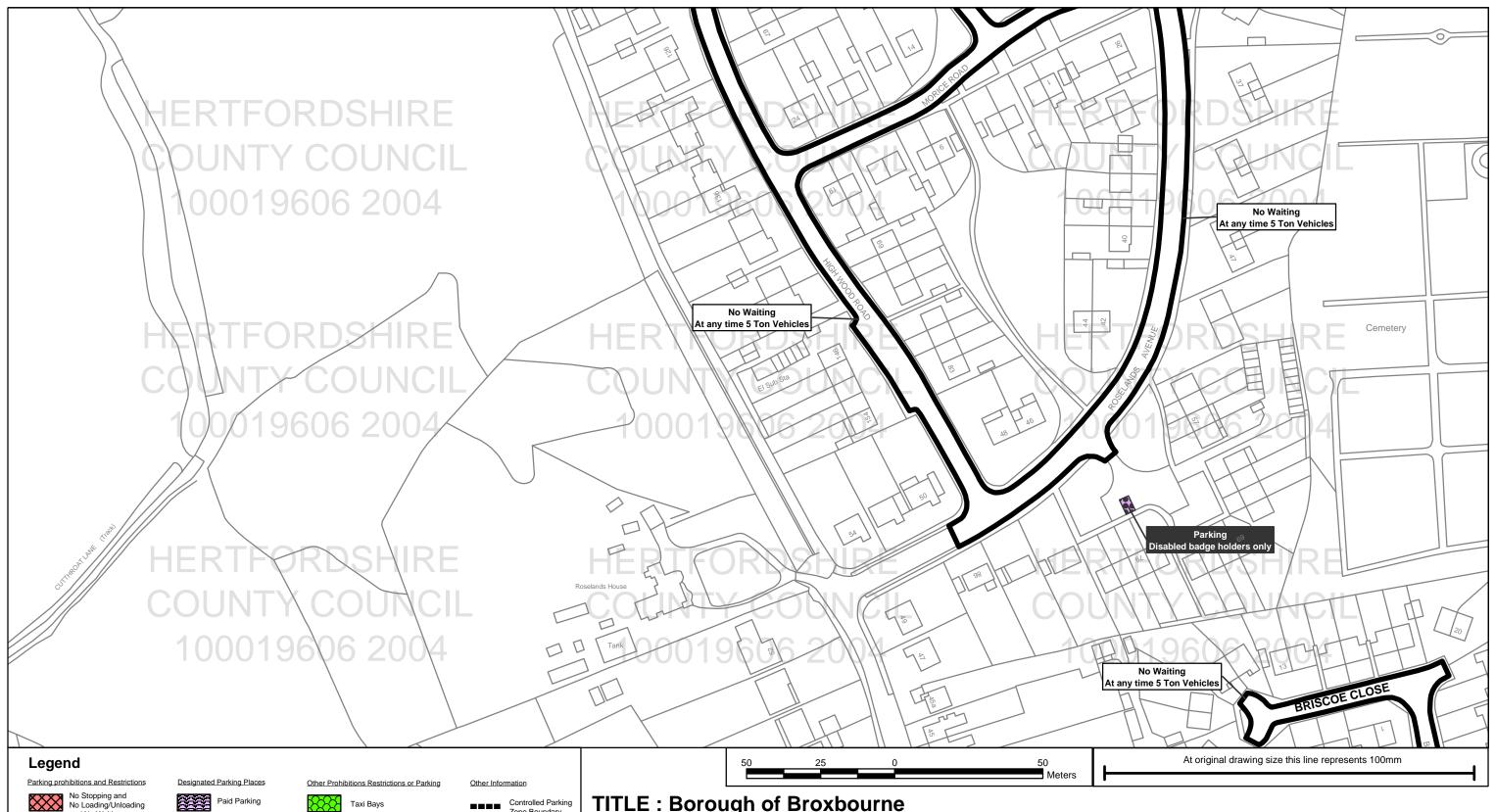


Hertfordshire County Council, County Hall, Pegs Lane, Hertford SG13 8DQ



Borough Of Broxbourne, **Borough Offices, Bishops' College Churchgate Cheshunt** Hertfordshire EN8 9XB

Sheet Revision Number:1 Sheet Active From: 09/05/2005



No Loading/Unloading

No Waiting at Any Time

Restricted Waiting

Voucher and Permit Holders

Free Parking

Disabled Parking

Loading Unloading

Total Restriction Zone (Can Occur in Conjunction

Controlled Parking Zone Boundary

TITLE: Borough of Broxbourne

Control of Parking Consolidation Order

SCALE: 1:1,250

Based upon the Ordnance Survey material with the permission of Ordnance Survey on behalf of the Controller of Her Majesty's Stationary Office © Crown copyright. Unauthorised reproduction infringes Crown copyright and may lead to prosecution or civil proceedings Hertfordshire County Council 100019606, 2005

Plan No: BRX0025 Hoddesdon



Hertfordshire County Council, County Hall, Pegs Lane, Hertford SG13 8DQ

Disabled Parking

Loading Unloading

Restricted Waiting

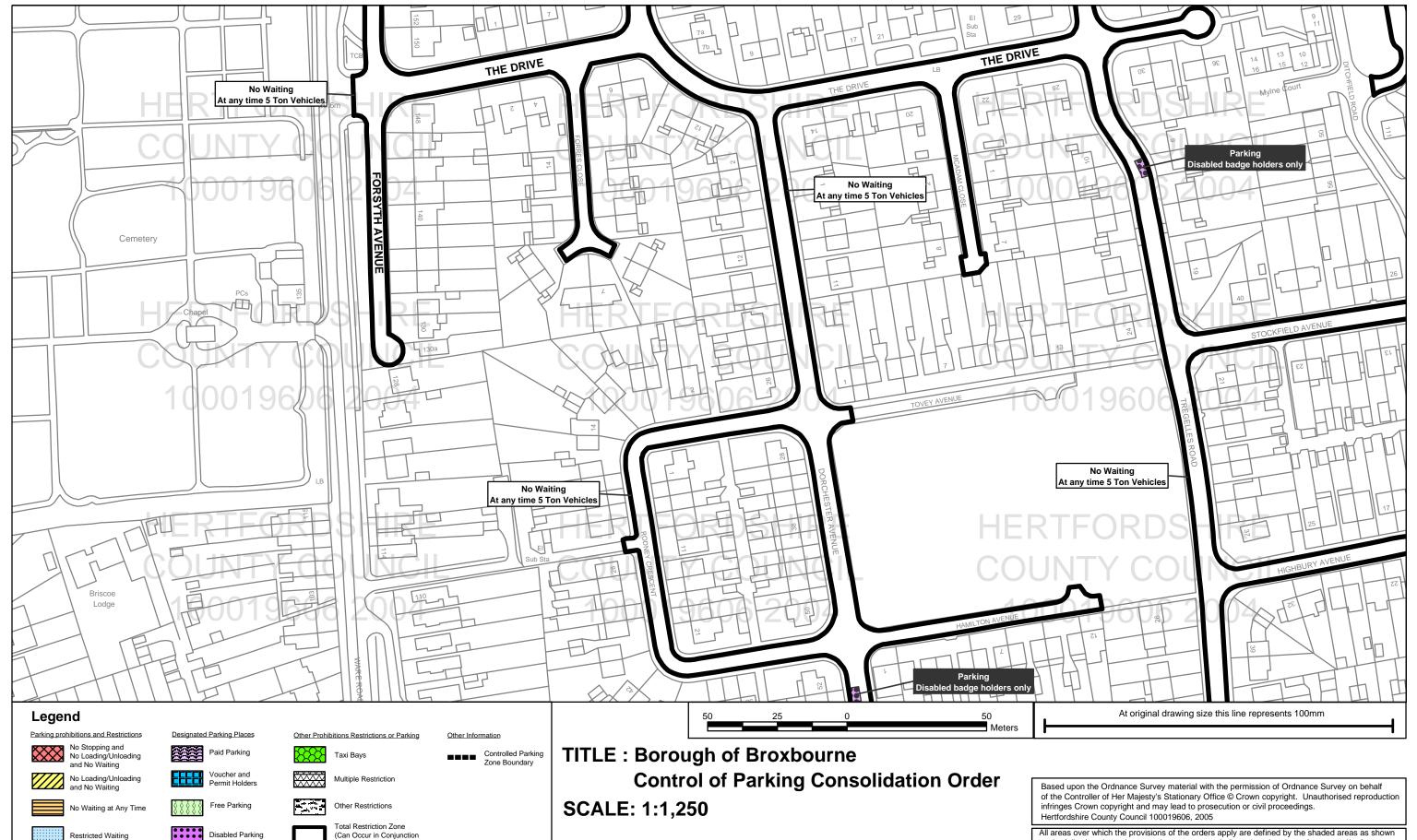


Borough Of Broxbourne, **Borough Offices, Bishops' College Churchgate Cheshunt** Hertfordshire EN8 9XB

Sheet Revision Number:1 Sheet Active From: 09/05/2005

on the following plans plus a contiguous area not indicated on the plans of verge and/or footway between the carriageway edge and the highway boundary. At all times current legislation applies to

all areas. The plans in this schedule are basedupon grid references of the Ordnance Survey



Plan No: BRX0026 Hoddesdon



Hertfordshire County Council, County Hall, Pegs Lane, Hertford SG13 8DQ

Disabled Parking

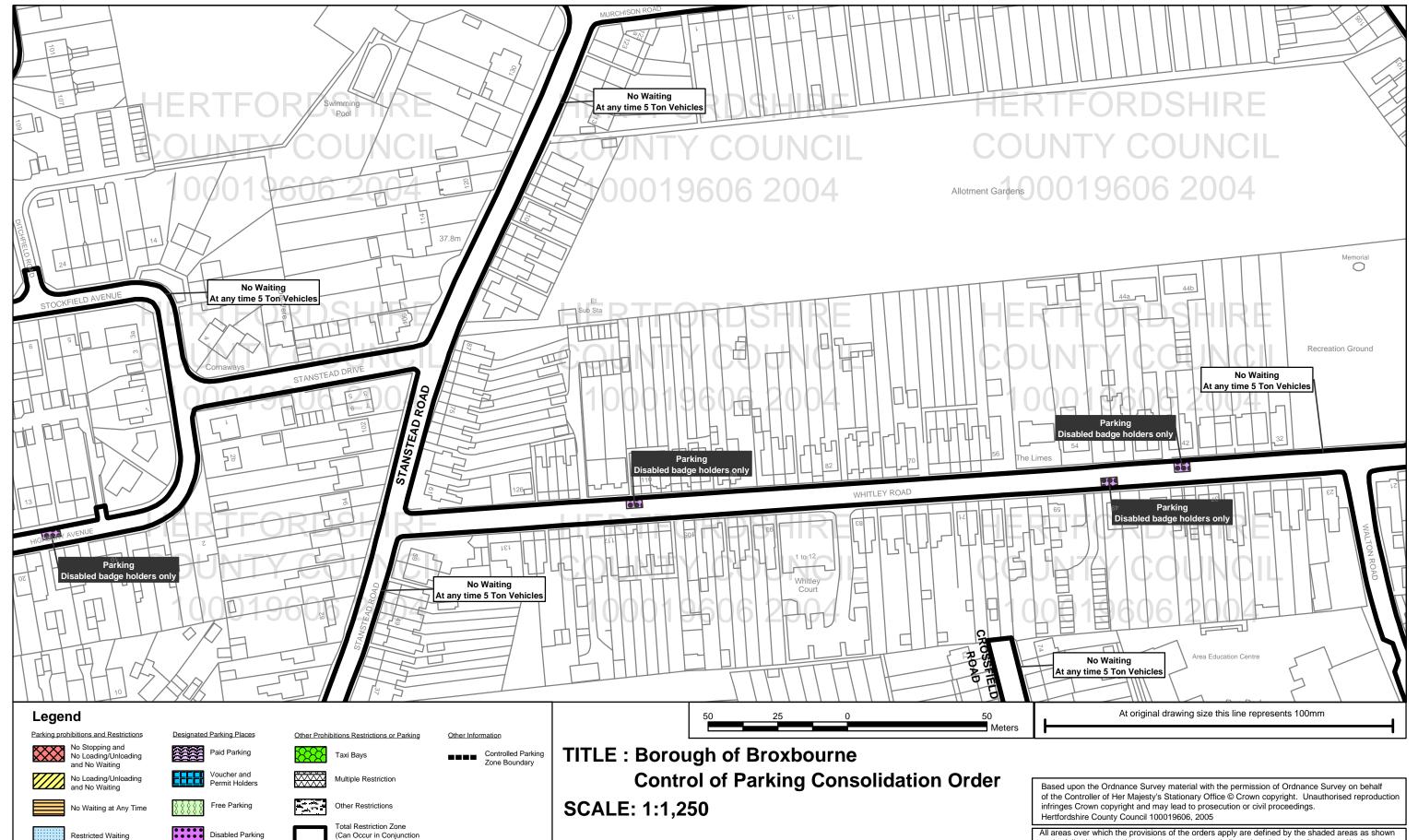
Loading Unloading

Restricted Waiting



Borough Of Broxbourne, **Borough Offices, Bishops' College Churchgate Cheshunt** Hertfordshire EN8 9XB

Sheet Revision Number:1 Sheet Active From: 09/05/2005



All areas over which the provisions of the orders apply are defined by the shaded areas as shown

on the following plans plus a contiguous area not indicated on the plans of verge and/or footway between the carriageway edge and the highway boundary. At all times current legislation applies to all areas. The plans in this schedule are basedupon grid references of the Ordnance Survey National Grid defined by the OSGB36 triangulation.

Plan No: BRX0028 Hoddesdon



Hertfordshire County Council, County Hall, Pegs Lane, Hertford SG13 8DQ

Loading Unloading

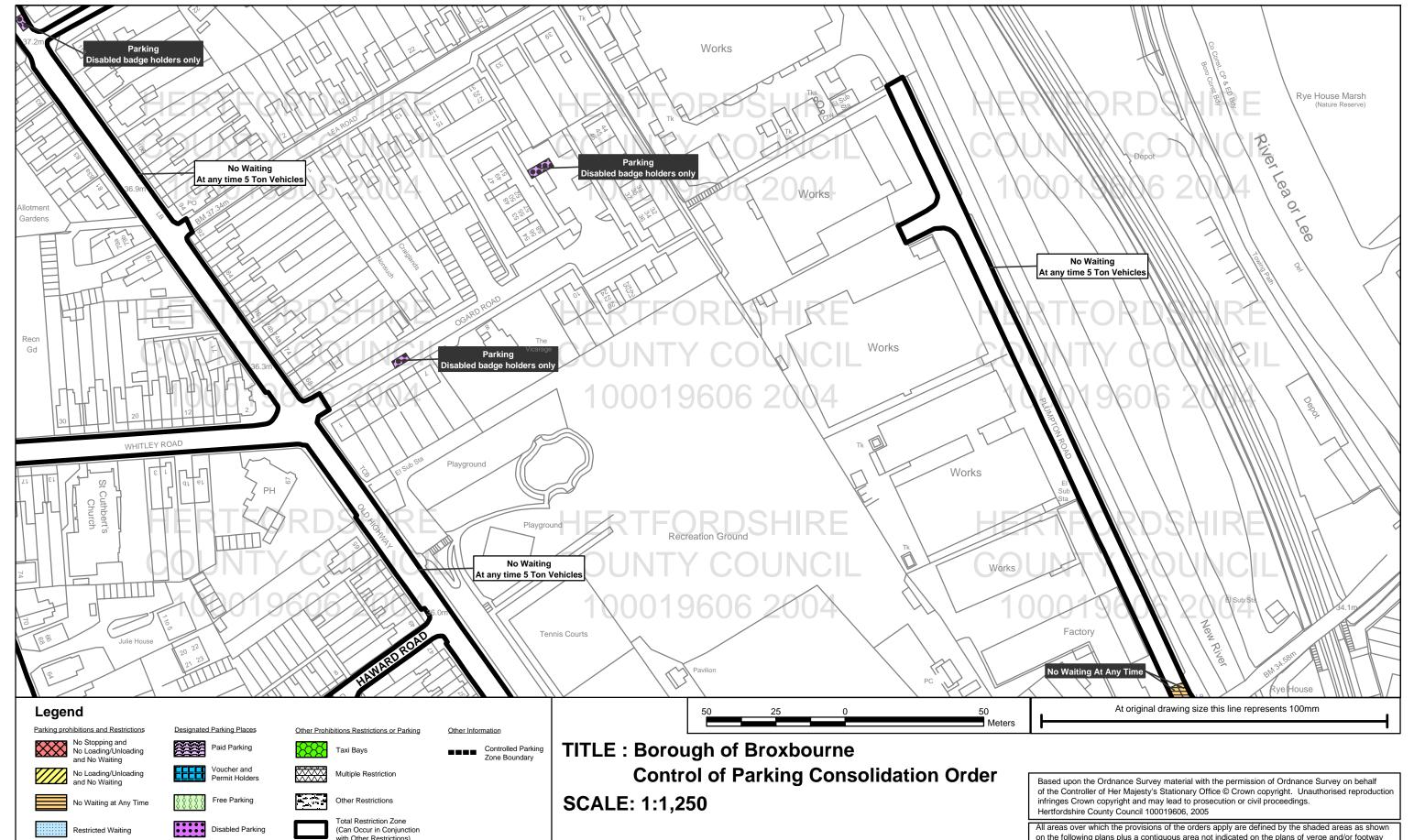


Borough Of Broxbourne, Borough Offices, Bishops' College Churchgate Cheshunt Hertfordshire EN8 9XB

Sheet Revision Number:1 Sheet Active From: 09/05/2005

between the carriageway edge and the highway boundary. At all times current legislation applies to

all areas. The plans in this schedule are basedupon grid references of the Ordnance Survey



Plan No: BRX0033 Hoddesdon



Hertfordshire County Council, County Hall, Pegs Lane, Hertford SG13 8DQ

Loading Unloading

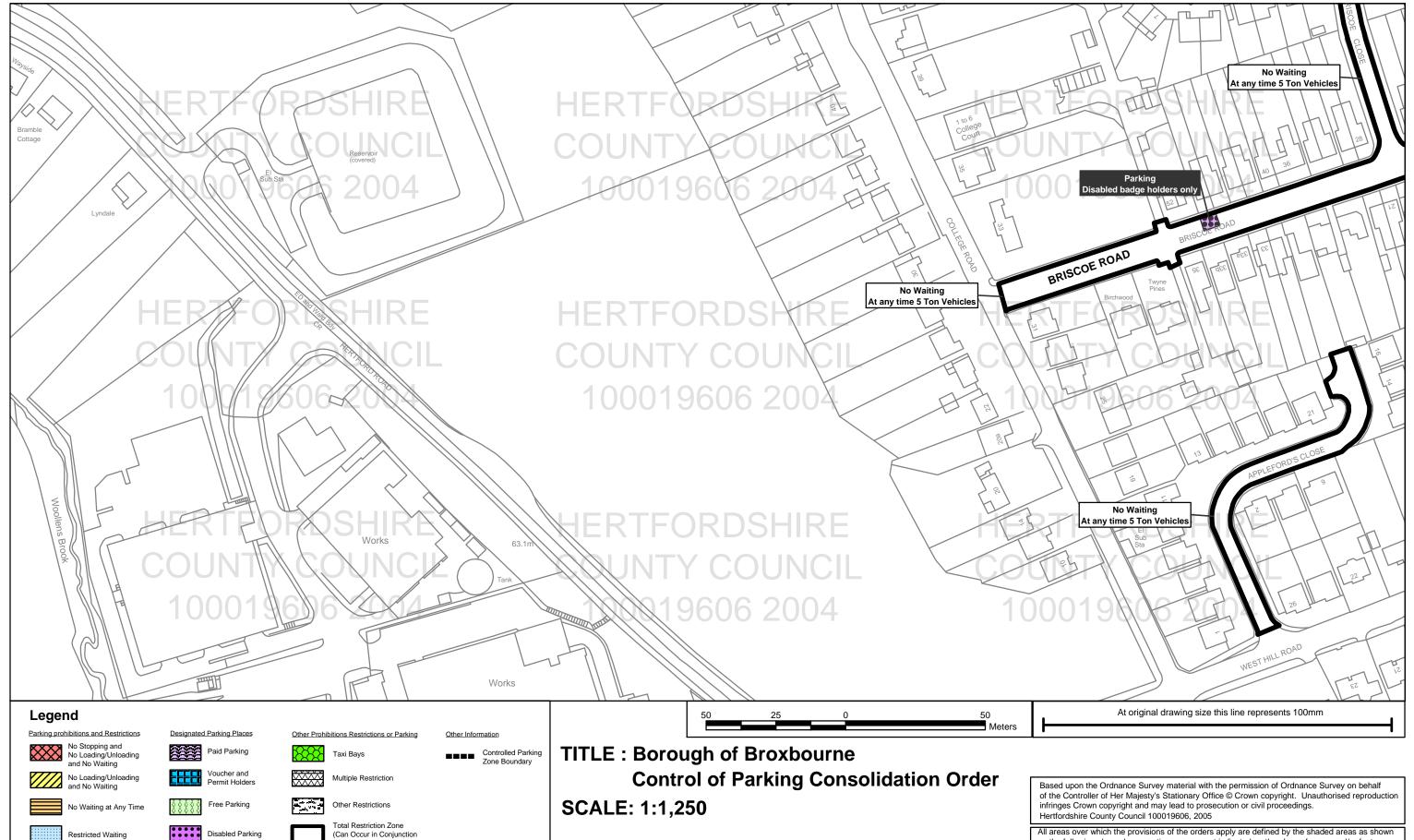


Borough Of Broxbourne, Borough Offices, Bishops' College Churchgate Cheshunt Hertfordshire EN8 9XB

Sheet Revision Number:1 Sheet Active From: 09/05/2005

on the following plans plus a contiguous area not indicated on the plans of verge and/or footway between the carriageway edge and the highway boundary. At all times current legislation applies to

all areas. The plans in this schedule are basedupon grid references of the Ordnance Survey



Plan No: BRX0034 Hoddesdon



Hertfordshire County Council, County Hall, Pegs Lane, Hertford SG13 8DQ

Disabled Parking

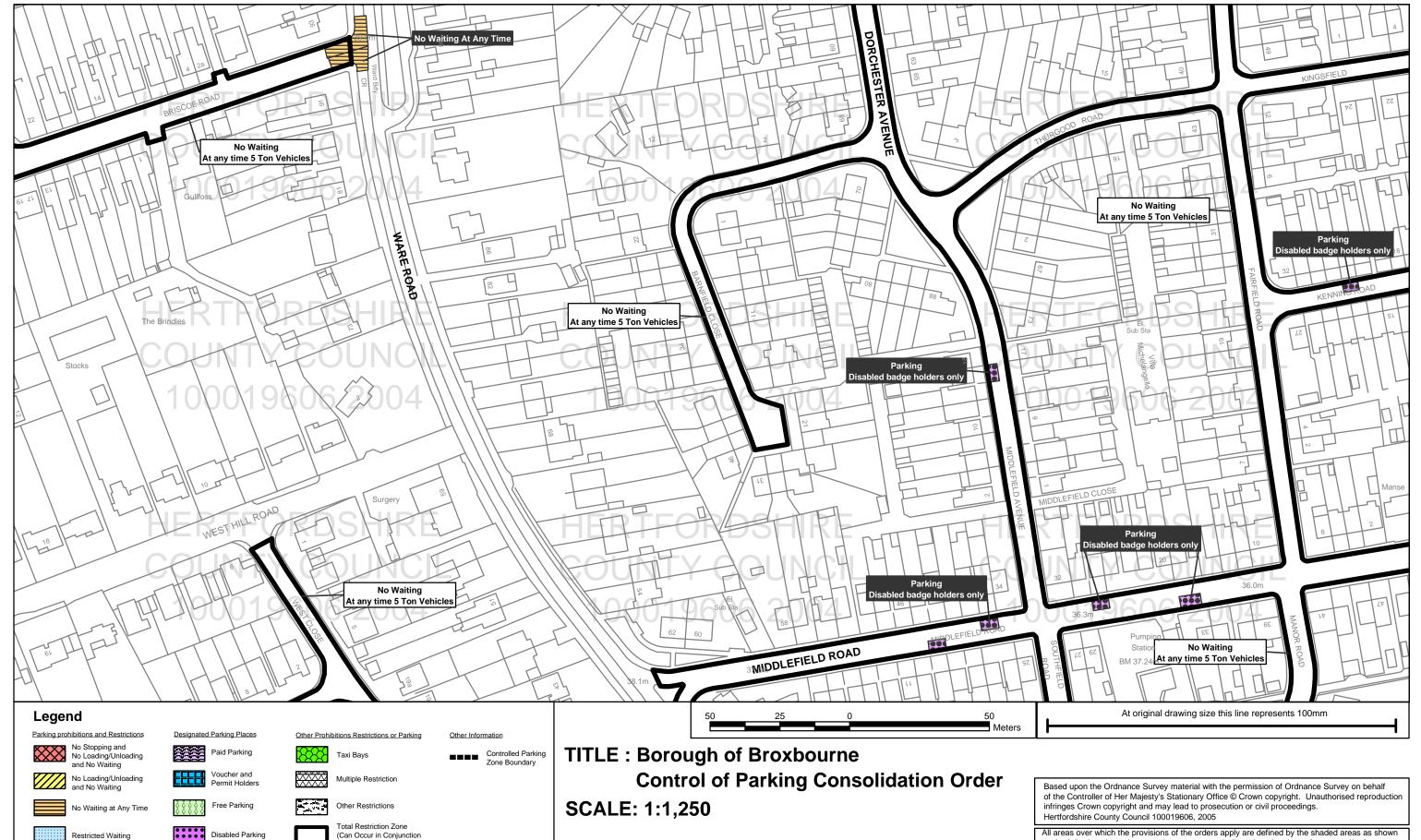
Loading Unloading

Restricted Waiting



Borough Of Broxbourne, **Borough Offices, Bishops' College Churchgate Cheshunt** Hertfordshire EN8 9XB

Sheet Revision Number:1 Sheet Active From: 09/05/2005



Plan No: BRX0033 Hoddesdon



Hertfordshire County Council, County Hall, Pegs Lane, Hertford SG13 8DQ

Loading Unloading




Borough Of Broxbourne, Borough Offices, Bishops' College Churchgate Cheshunt Hertfordshire EN8 9XB

Sheet Revision Number:1 Sheet Active From: 09/05/2005

on the following plans plus a contiguous area not indicated on the plans of verge and/or footway between the carriageway edge and the highway boundary. At all times current legislation applies to

all areas. The plans in this schedule are basedupon grid references of the Ordnance Survey



Plan No: BRX0034 Hoddesdon



Hertfordshire County Council, County Hall, Pegs Lane, Hertford SG13 8DQ

Disabled Parking


Loading Unloading

Restricted Waiting



Borough Of Broxbourne, **Borough Offices, Bishops' College Churchgate Cheshunt** Hertfordshire EN8 9XB

Sheet Revision Number:1 Sheet Active From: 09/05/2005



Plan No: BRX0035 Hoddesdon



Hertfordshire County Council, County Hall, Pegs Lane, Hertford SG13 8DQ

Loading Unloading

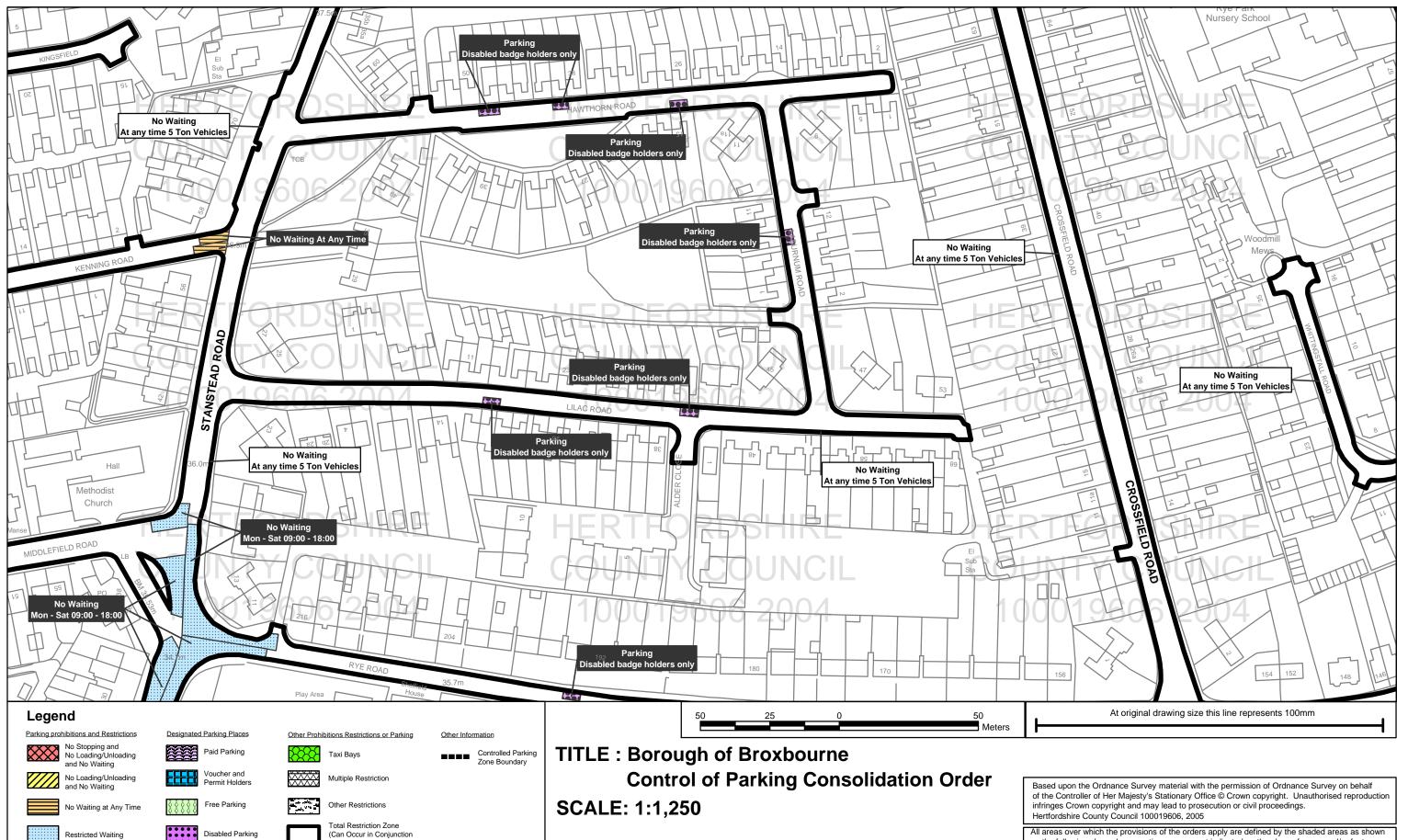


Borough Of Broxbourne, Borough Offices, Bishops' College Churchgate Cheshunt Hertfordshire EN8 9XB

Sheet Revision Number:1 Sheet Active From: 09/05/2005

on the following plans plus a contiguous area not indicated on the plans of verge and/or footway between the carriageway edge and the highway boundary. At all times current legislation applies to

all areas. The plans in this schedule are basedupon grid references of the Ordnance Survey



Plan No: BRX0036 Hoddesdon



Hertfordshire County Council, County Hall, Pegs Lane, Hertford SG13 8DQ

Loading Unloading

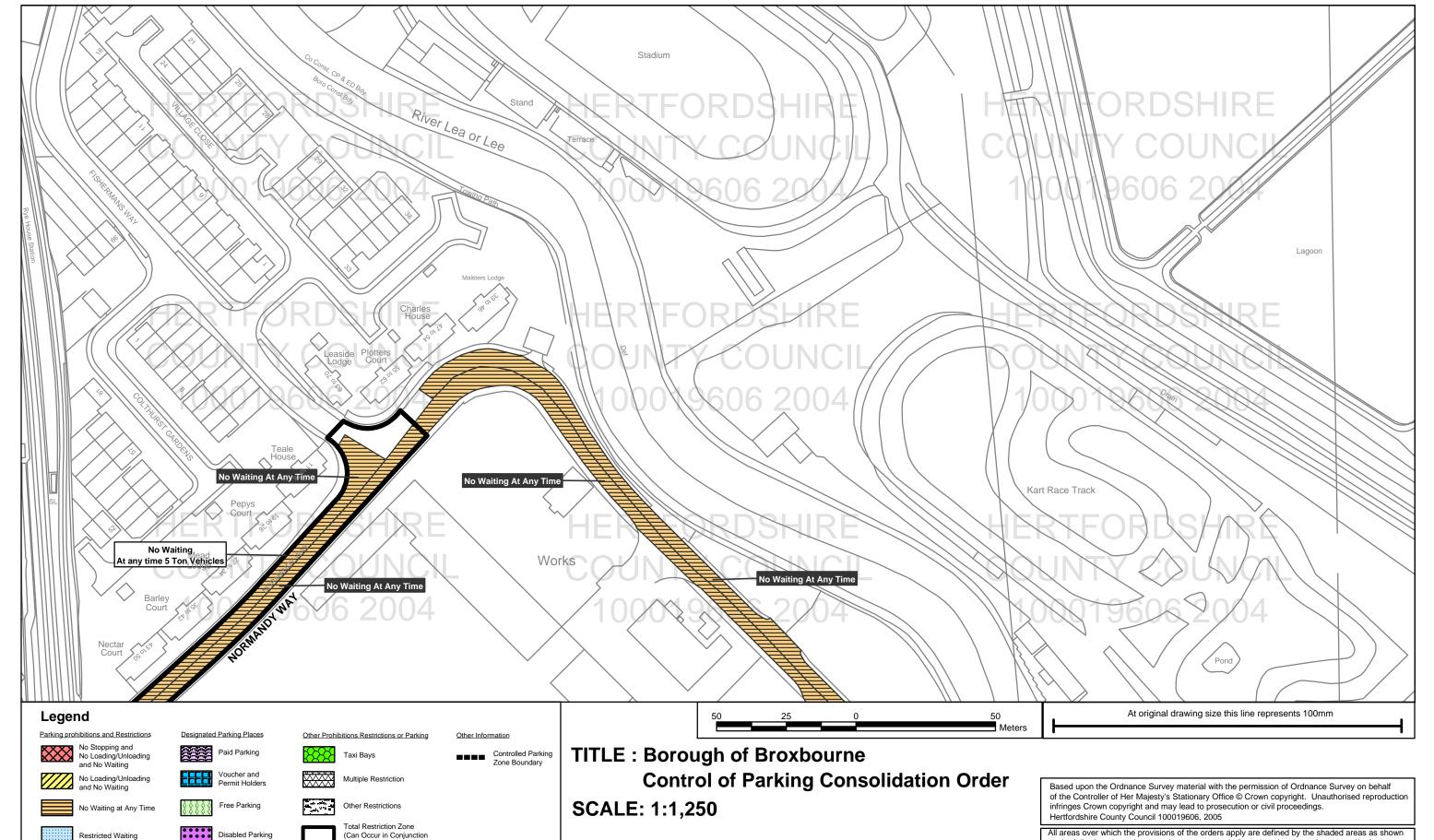


Borough Of Broxbourne, Borough Offices, Bishops' College Churchgate Cheshunt Hertfordshire EN8 9XB

Sheet Revision Number:1 Sheet Active From: 09/05/2005

on the following plans plus a contiguous area not indicated on the plans of verge and/or footway between the carriageway edge and the highway boundary. At all times current legislation applies to

all areas. The plans in this schedule are basedupon grid references of the Ordnance Survey



Plan No: BRX0037 Hoddesdon



Hertfordshire County Council, County Hall, Pegs Lane, Hertford SG13 8DQ

Loading Unloading

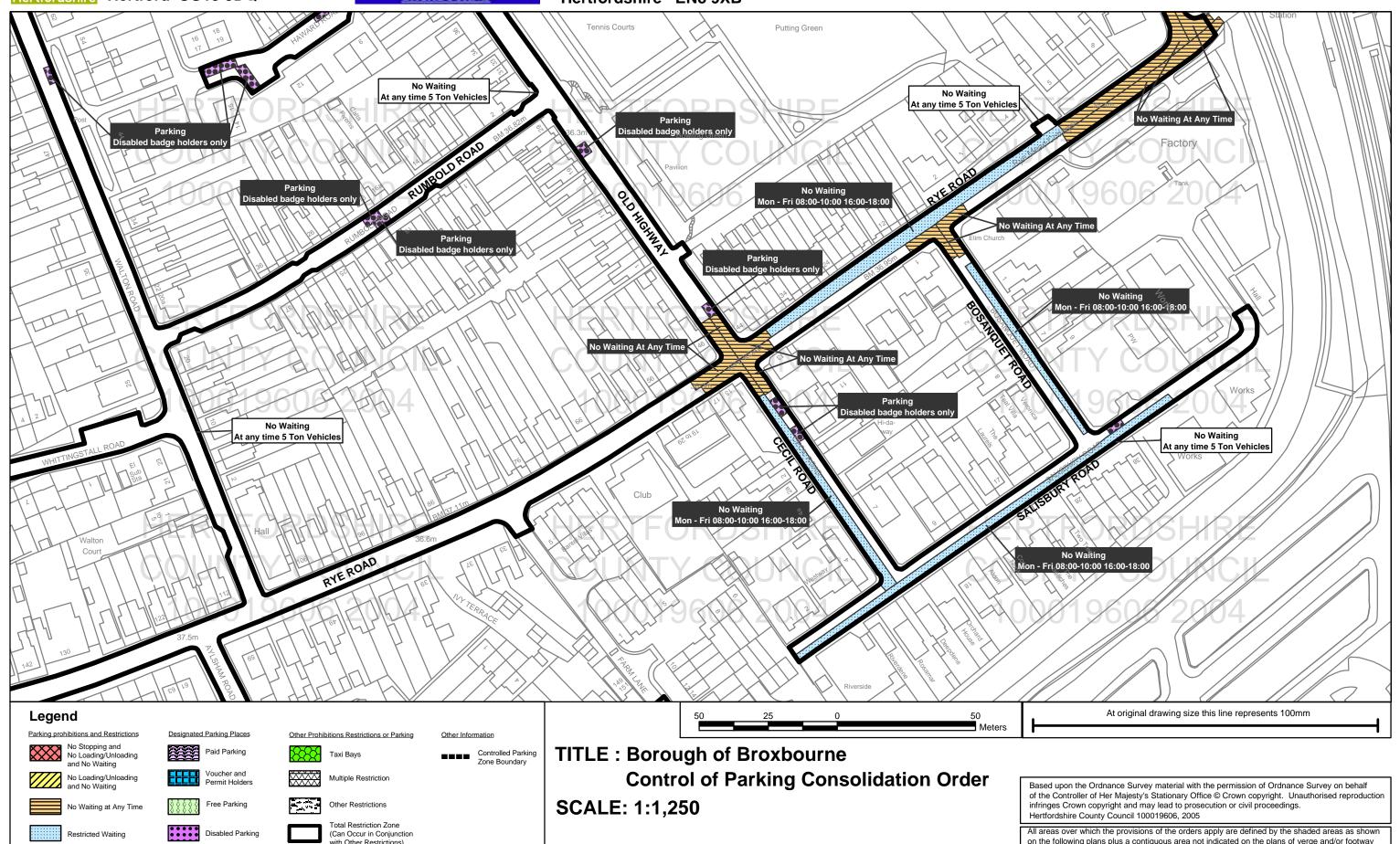


Borough Of Broxbourne, Borough Offices, Bishops' College Churchgate Cheshunt Hertfordshire EN8 9XB

Sheet Revision Number:1 Sheet Active From: 09/05/2005

between the carriageway edge and the highway boundary. At all times current legislation applies to

all areas. The plans in this schedule are basedupon grid references of the Ordnance Survey



Plan No: BRX0042 Hoddesdon



Hertfordshire County Council, County Hall, Pegs Lane, Hertford SG13 8DQ



Total Restriction Zone (Can Occur in Conjunction

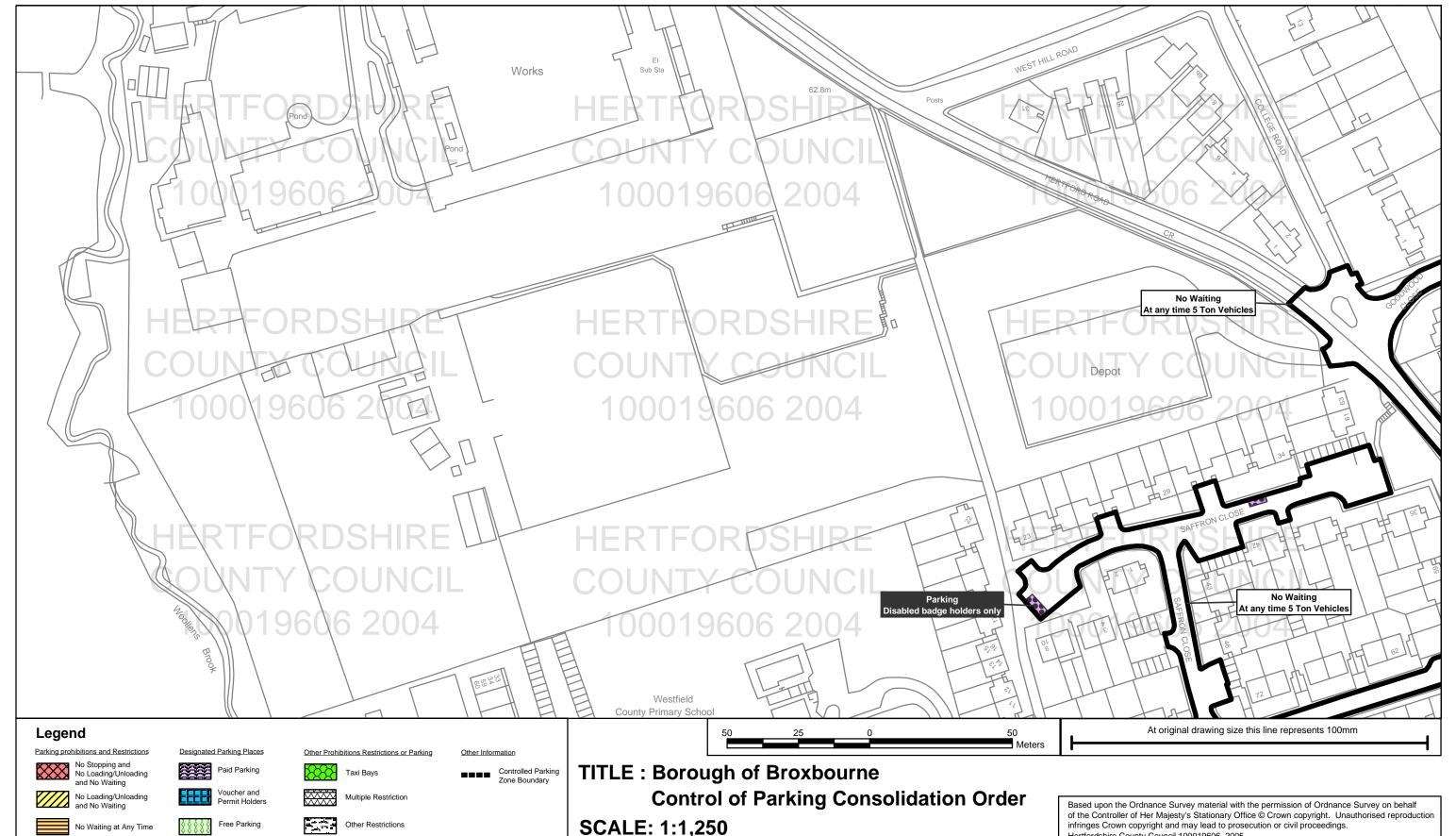
Disabled Parking

Loading Unloading

Restricted Waiting

Borough Of Broxbourne, **Borough Offices, Bishops' College Churchgate Cheshunt** Hertfordshire EN8 9XB

Sheet Revision Number:1 Sheet Active From: 09/05/2005



All areas over which the provisions of the orders apply are defined by the shaded areas as shown on the following plans plus a contiguous area not indicated on the plans of verge and/or footway between the carriageway edge and the highway boundary. At all times current legislation applies to all areas. The plans in this schedule are basedupon grid references of the Ordnance Survey National Grid defined by the OSGB36 triangulation.

Hertfordshire County Council 100019606, 2005

Plan No: BRX0043 Hoddesdon



Restricted Waiting

Disabled Parking

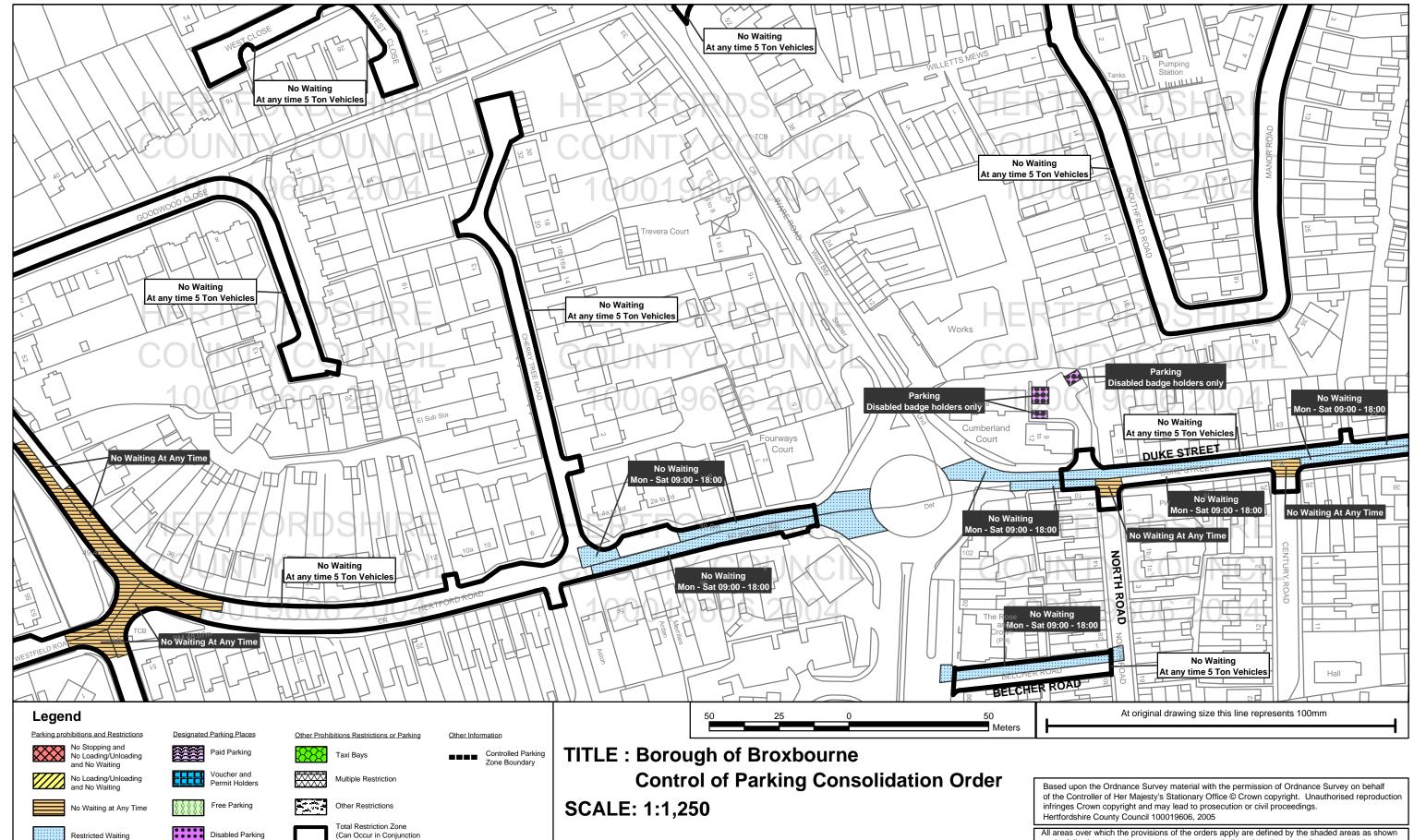
Loading Unloading

Hertfordshire County Council, County Hall, Pegs Lane, Hertford SG13 8DQ



Borough Of Broxbourne, **Borough Offices, Bishops' College Churchgate Cheshunt** Hertfordshire EN8 9XB

Sheet Revision Number:1 Sheet Active From: 09/05/2005



Plan No: BRX0044 Hoddesdon



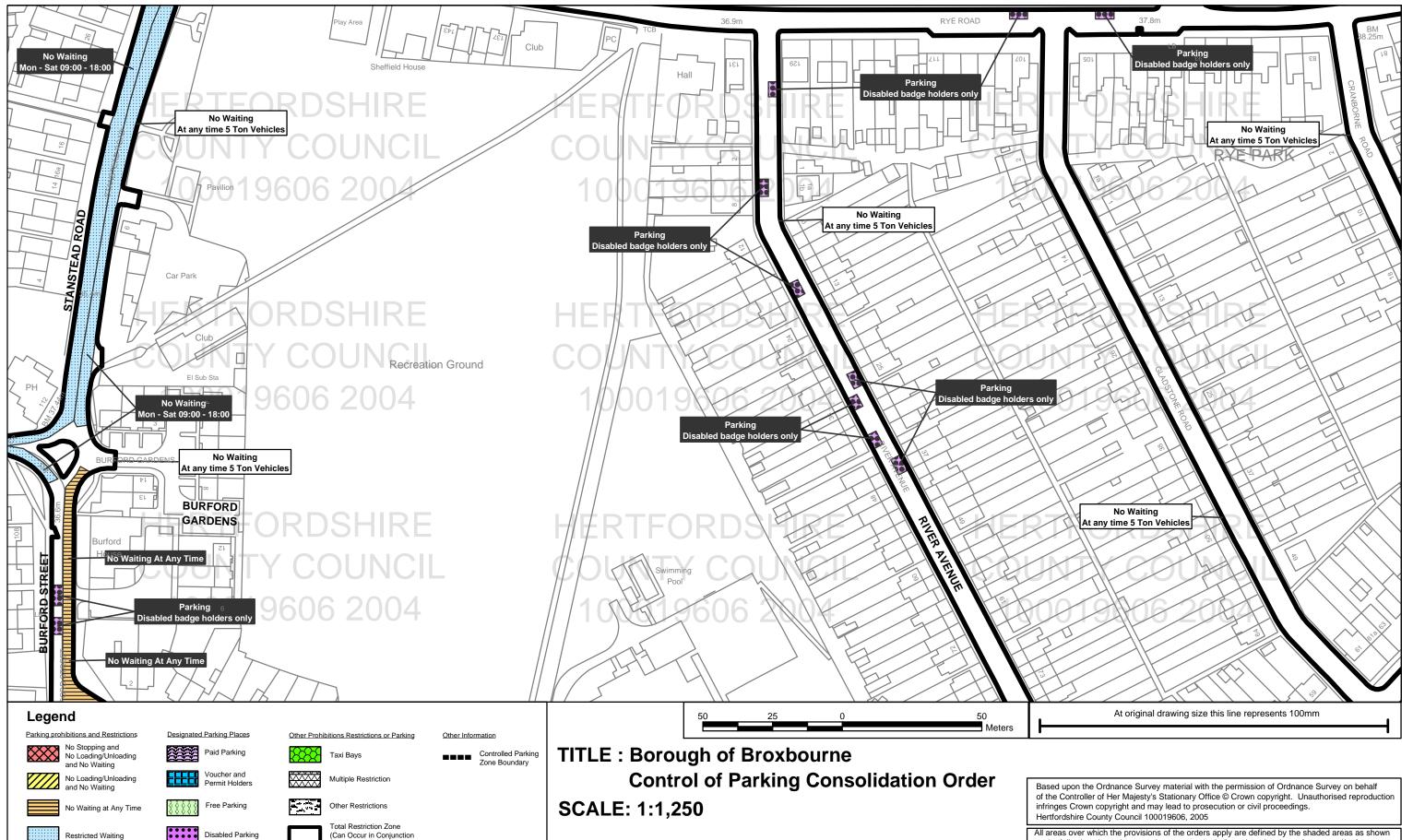
Hertfordshire County Council, County Hall, Pegs Lane, Hertford SG13 8DQ

Loading Unloading



Borough Of Broxbourne, Borough Offices, Bishops' College Churchgate Cheshunt Hertfordshire EN8 9XB

Sheet Revision Number:1 Sheet Active From: 09/05/2005



Plan No: BRX0045 Hoddesdon



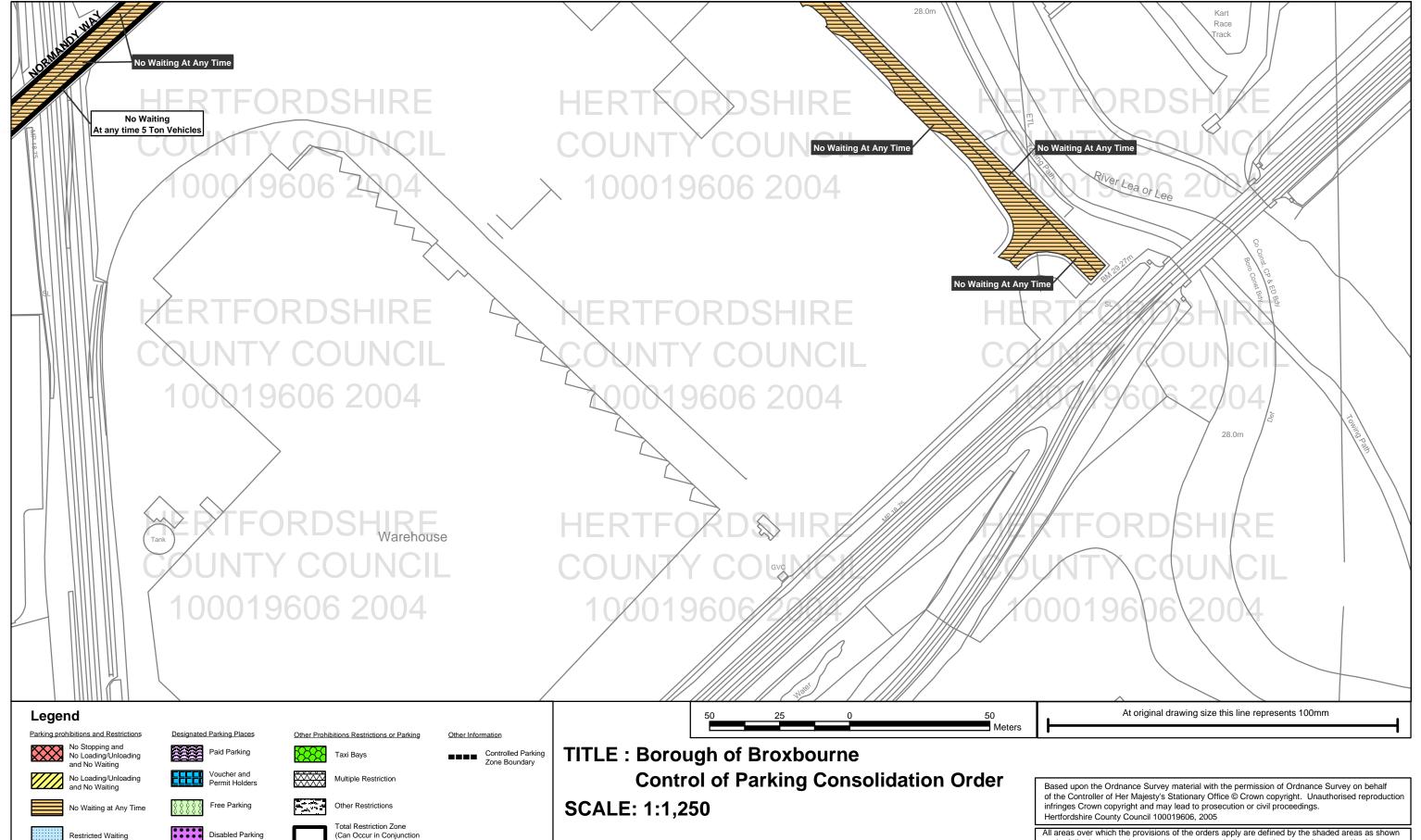
Hertfordshire County Council, County Hall, Pegs Lane, Hertford SG13 8DQ

Loading Unloading



Borough Of Broxbourne, Borough Offices, Bishops' College Churchgate Cheshunt Hertfordshire EN8 9XB

Sheet Revision Number:1 Sheet Active From: 09/05/2005



Plan No: BRX0047 Hoddesdon



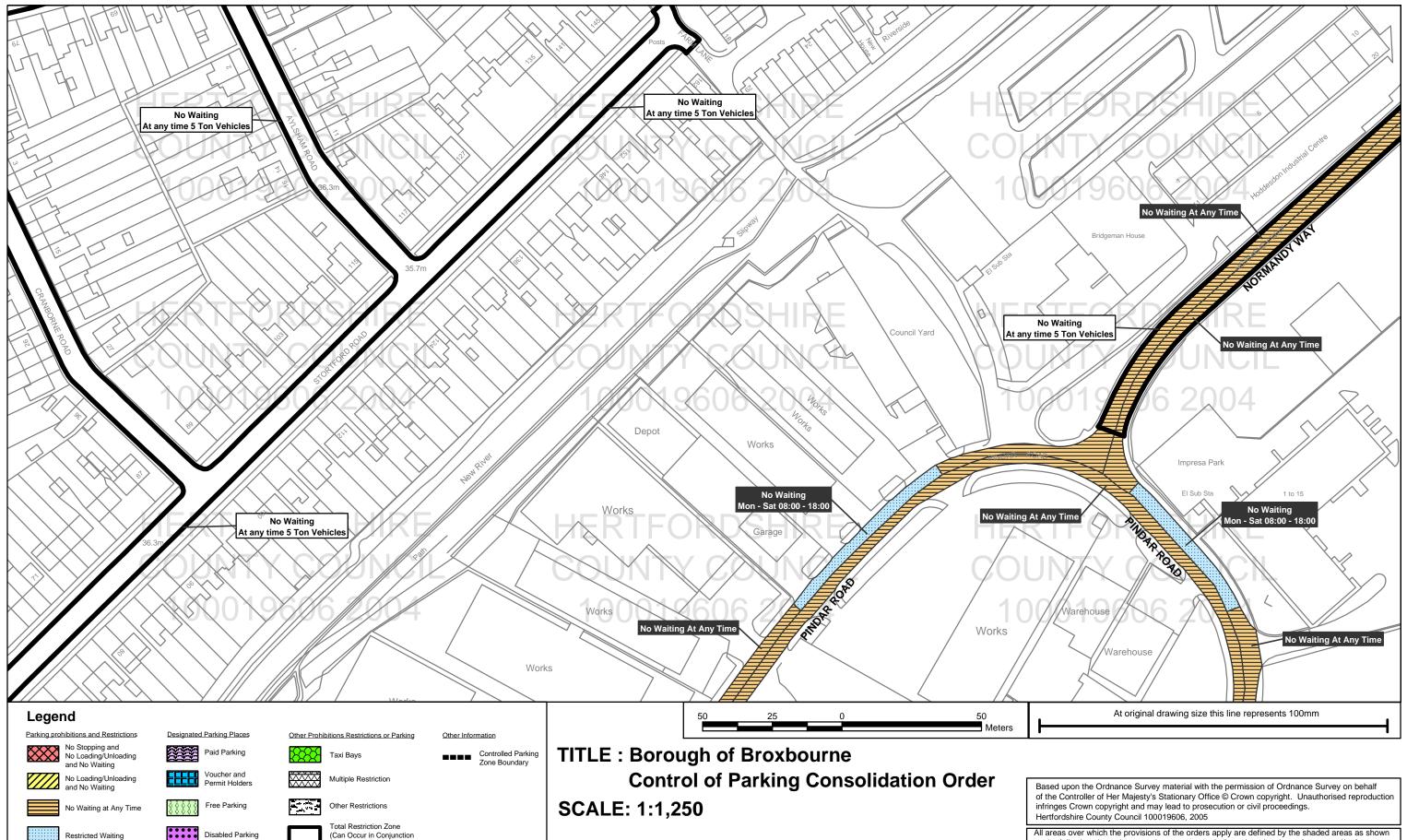
Hertfordshire County Council, County Hall, Pegs Lane, Hertford SG13 8DQ

Loading Unloading



Borough Of Broxbourne, Borough Offices, Bishops' College Churchgate Cheshunt Hertfordshire EN8 9XB

Sheet Revision Number:1 Sheet Active From: 09/05/2005



All areas over which the provisions of the orders apply are defined by the shaded areas as shown

on the following plans plus a contiguous area not indicated on the plans of verge and/or footway between the carriageway edge and the highway boundary. At all times current legislation applies to all areas. The plans in this schedule are basedupon grid references of the Ordnance Survey National Grid defined by the OSGB36 triangulation.

Plan No: BRX0052 Hoddesdon



Hertfordshire County Council, County Hall, Pegs Lane, Hertford SG13 8DQ

Free Parking

Disabled Parking

Loading Unloading

No Waiting at Any Time

Restricted Waiting

Other Restrictions

Total Restriction Zone (Can Occur in Conjunction



Borough Of Broxbourne, Borough Offices, Bishops' College Churchgate Cheshunt Hertfordshire EN8 9XB

Sheet Revision Number:1 Sheet Active From: 09/05/2005

infringes Crown copyright and may lead to prosecution or civil proceedings

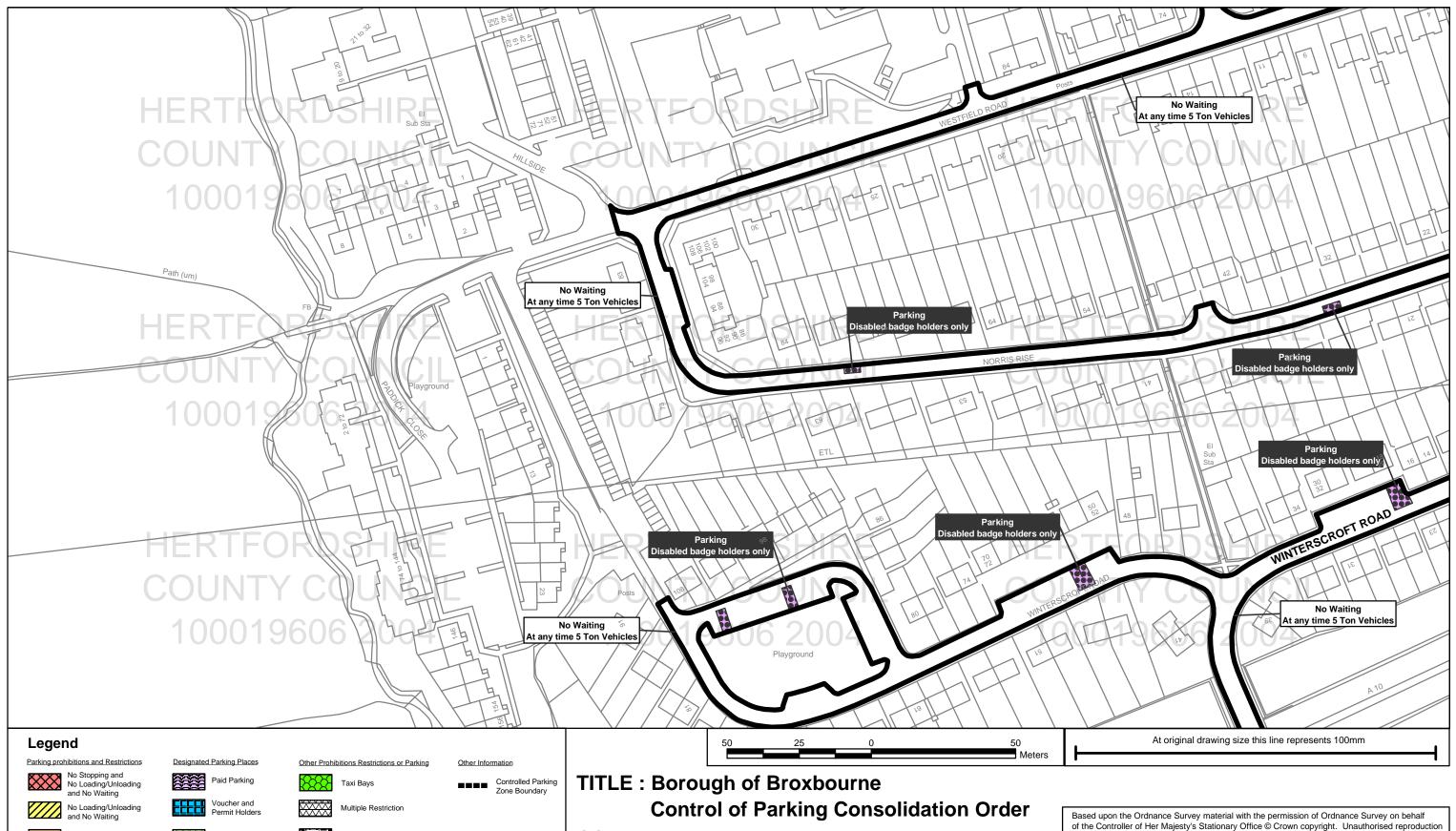
All areas over which the provisions of the orders apply are defined by the shaded areas as shown

on the following plans plus a contiguous area not indicated on the plans of verge and/or footway between the carriageway edge and the highway boundary. At all times current legislation applies to

all areas. The plans in this schedule are basedupon grid references of the Ordnance Survey

Hertfordshire County Council 100019606, 2005

National Grid defined by the OSGB36 triangulation.



SCALE: 1:1,250

Plan No: BRX0053 Hoddesdon



Restricted Waiting

Disabled Parking

Loading Unloading

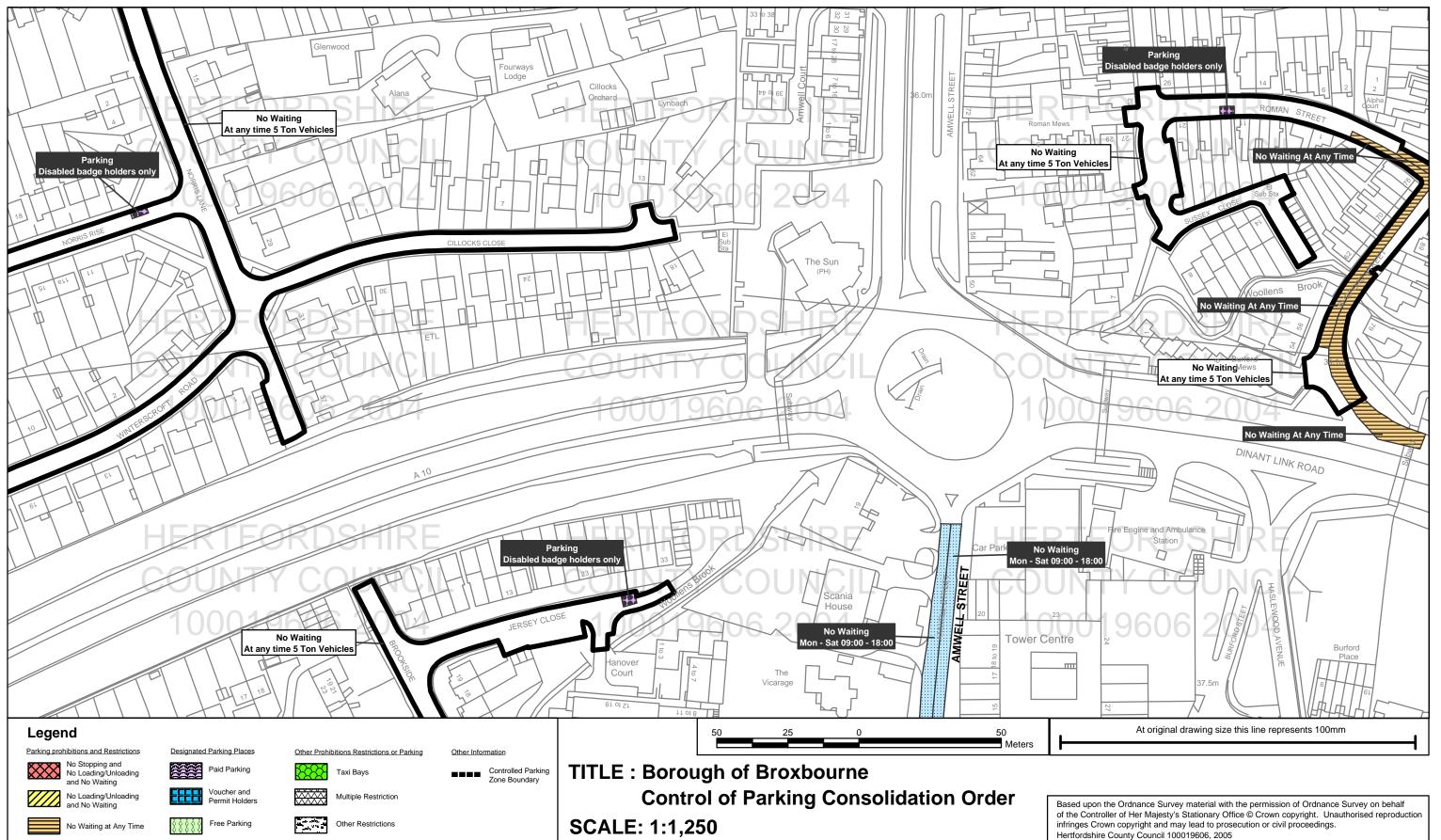
Hertfordshire County Council, County Hall, Pegs Lane, Hertford SG13 8DQ



Total Restriction Zone (Can Occur in Conjunction

Borough Of Broxbourne, Borough Offices, Bishops' College Churchgate Cheshunt Hertfordshire EN8 9XB

Sheet Revision Number:1 Sheet Active From: 09/05/2005



Plan No: BRX0054 Hoddesdon



Hertfordshire County Council, County Hall, Pegs Lane, Hertford SG13 8DQ

Disabled Parking

Loading Unloading

Restricted Waiting

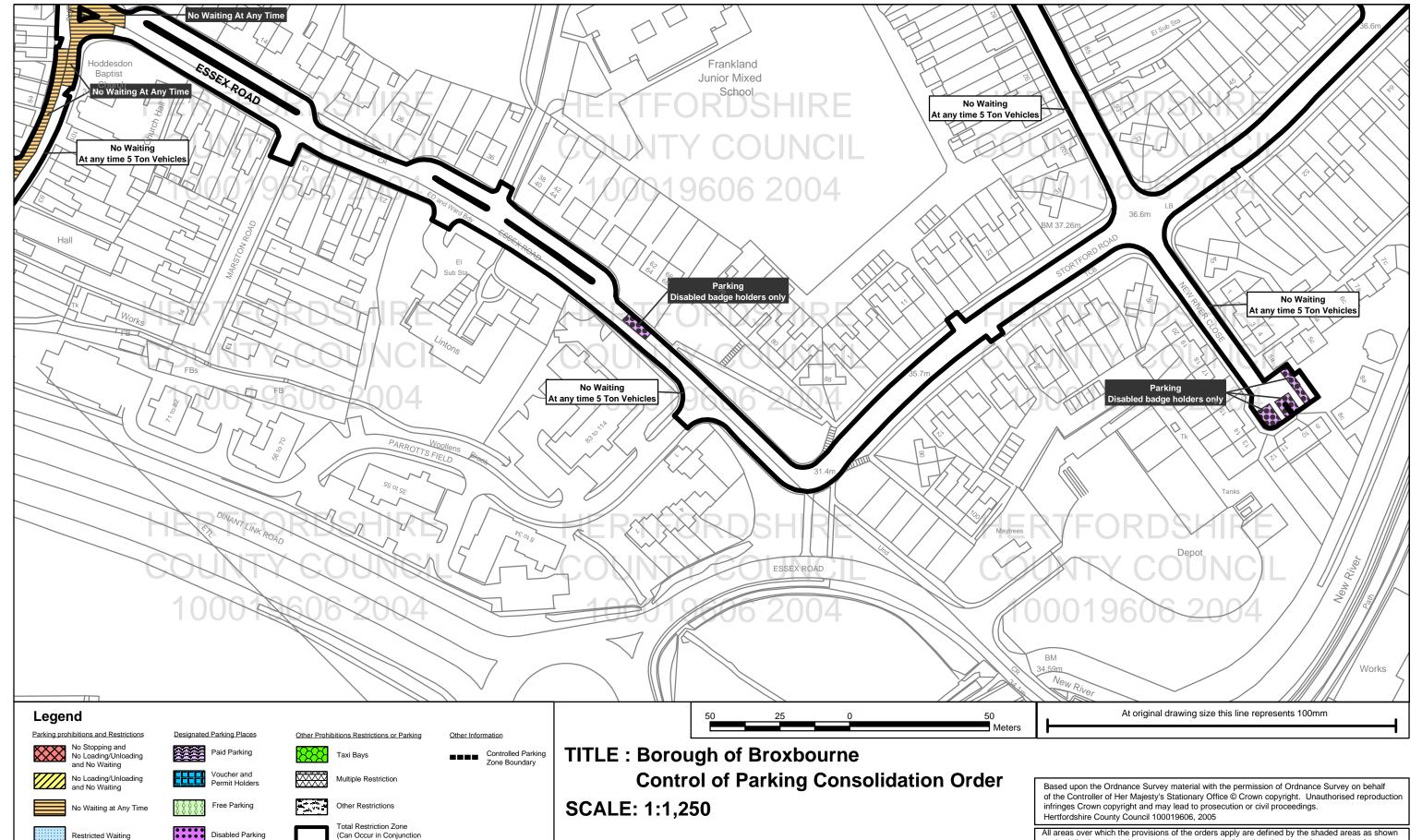


Borough Of Broxbourne, **Borough Offices, Bishops' College Churchgate Cheshunt** Hertfordshire EN8 9XB

Sheet Revision Number:1 Sheet Active From: 09/05/2005

on the following plans plus a contiguous area not indicated on the plans of verge and/or footway between the carriageway edge and the highway boundary. At all times current legislation applies to

all areas. The plans in this schedule are basedupon grid references of the Ordnance Survey



Plan No: BRX0057 Hoddesdon



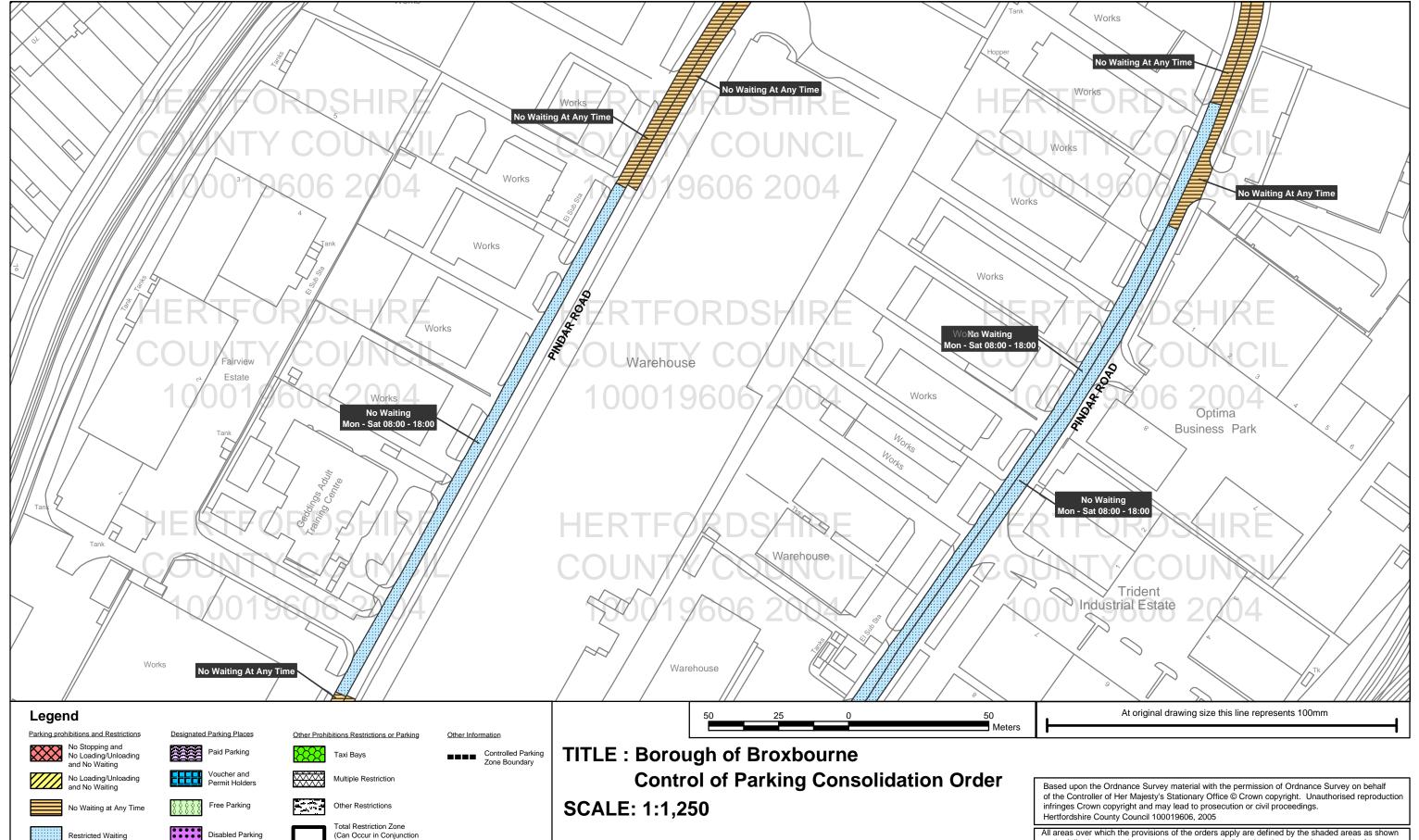
Hertfordshire County Council, County Hall, Pegs Lane, Hertford SG13 8DQ

Loading Unloading



Borough Of Broxbourne, Borough Offices, Bishops' College Churchgate Cheshunt Hertfordshire EN8 9XB

Sheet Revision Number:1 Sheet Active From: 09/05/2005



Plan No: BRX0062 Hoddesdon



Hertfordshire County Council, County Hall, Pegs Lane, Hertford SG13 8DQ

Loading Unloading

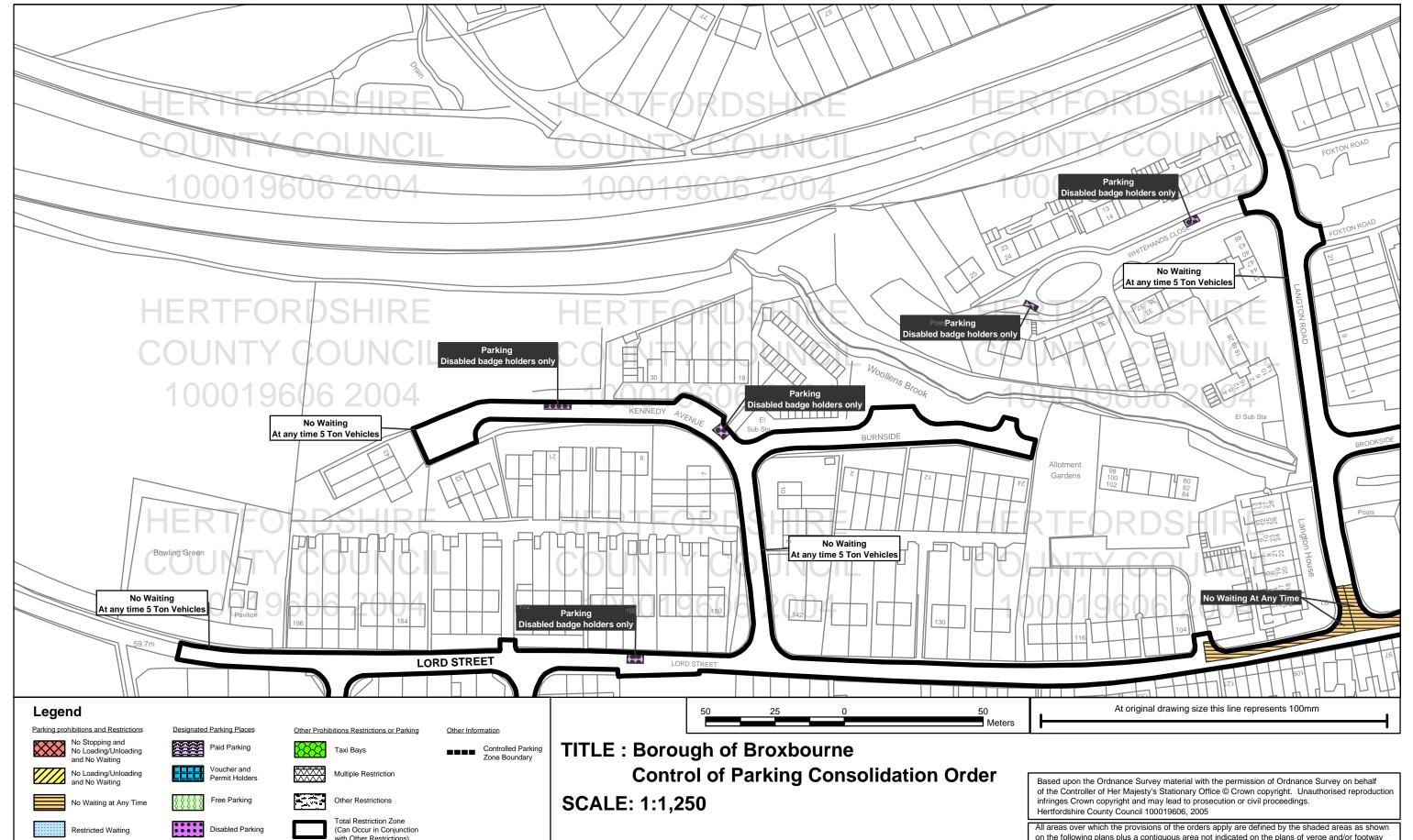


Borough Of Broxbourne, Borough Offices, Bishops' College Churchgate Cheshunt Hertfordshire EN8 9XB

Sheet Revision Number:1 Sheet Active From: 09/05/2005

between the carriageway edge and the highway boundary. At all times current legislation applies to

all areas. The plans in this schedule are basedupon grid references of the Ordnance Survey



Plan No: BRX0063 Hoddesdon



Restricted Waiting

Disabled Parking

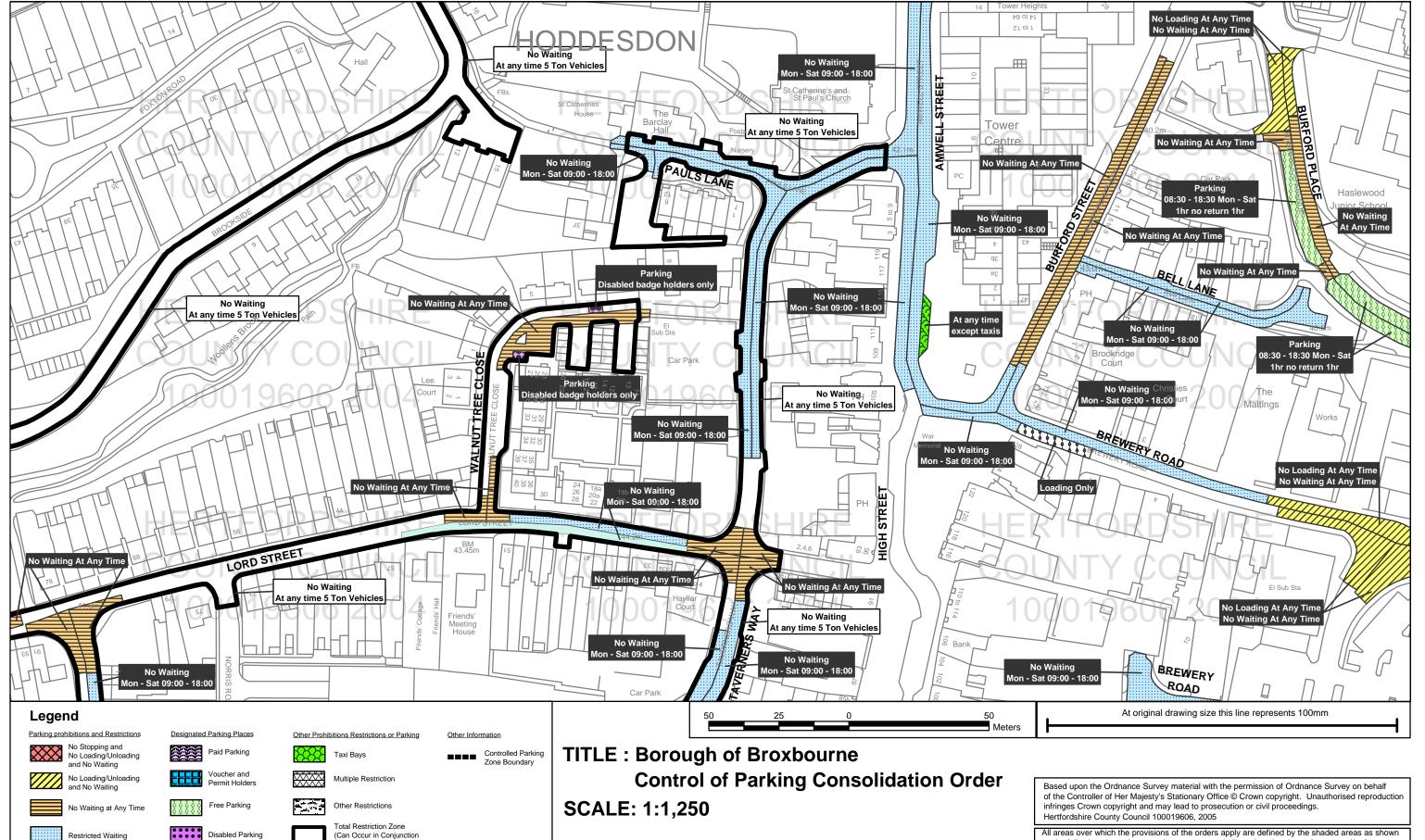
Loading Unloading

Hertfordshire County Council, County Hall, Pegs Lane, Hertford SG13 8DQ



Borough Of Broxbourne, Borough Offices, Bishops' College Churchgate Cheshunt Hertfordshire EN8 9XB

Sheet Revision Number:1 Sheet Active From: 09/05/2005



All areas over which the provisions of the orders apply are defined by the shaded areas as shown on the following plans plus a contiguous area not indicated on the plans of verge and/or footwav between the carriageway edge and the highway boundary. At all times current legislation applies to all areas. The plans in this schedule are basedupon grid references of the Ordnance Survey

Plan No: BRX0064 Hoddesdon



Hertfordshire County Council, County Hall, Pegs Lane, Hertford SG13 8DQ

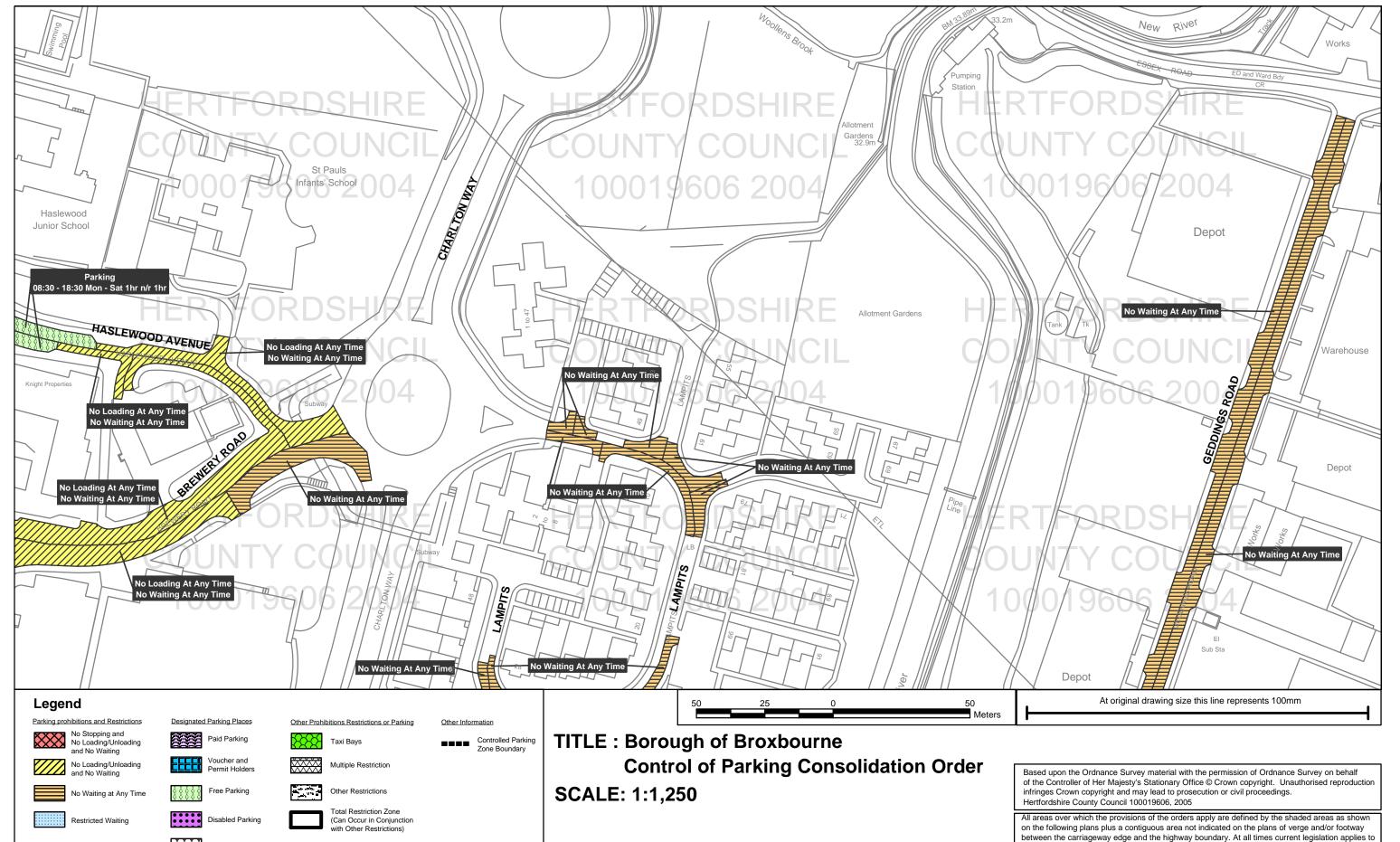
Loading Unloading



Borough Of Broxbourne, Borough Offices, Bishops' College Churchgate Cheshunt Hertfordshire EN8 9XB

Sheet Revision Number:1 Sheet Active From: 09/05/2005

all areas. The plans in this schedule are basedupon grid references of the Ordnance Survey



Plan No: BRX0067 Hoddesdon



Restricted Waiting

Disabled Parking

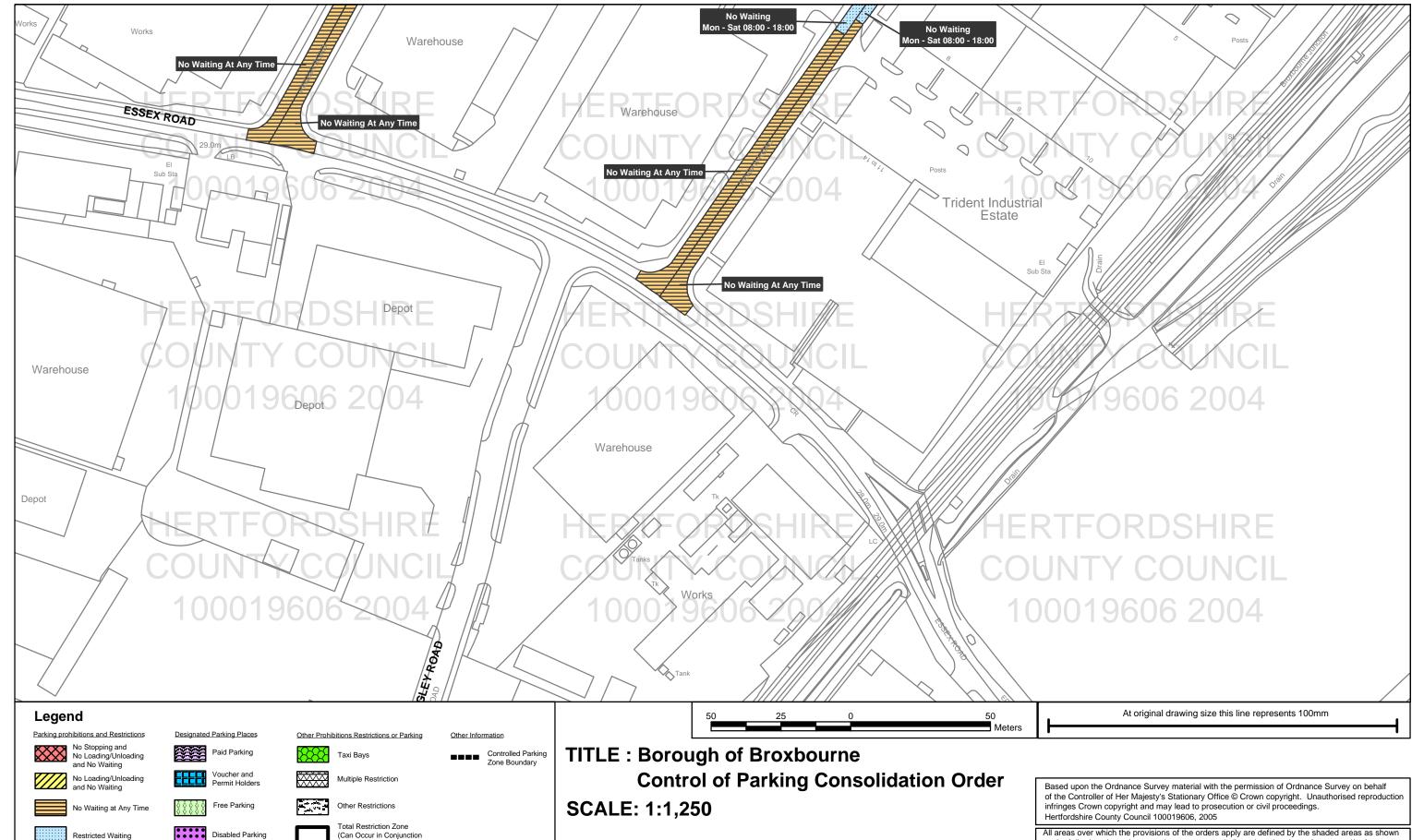
Loading Unloading

Hertfordshire County Council, County Hall, Pegs Lane, Hertford SG13 8DQ



Borough Of Broxbourne, Borough Offices, Bishops' College Churchgate Cheshunt Hertfordshire EN8 9XB

Sheet Revision Number:1 Sheet Active From: 09/05/2005



Plan No: BRX0072 Hoddesdon



Hertfordshire County Council, County Hall, Pegs Lane, Hertford SG13 8DQ

Loading Unloading

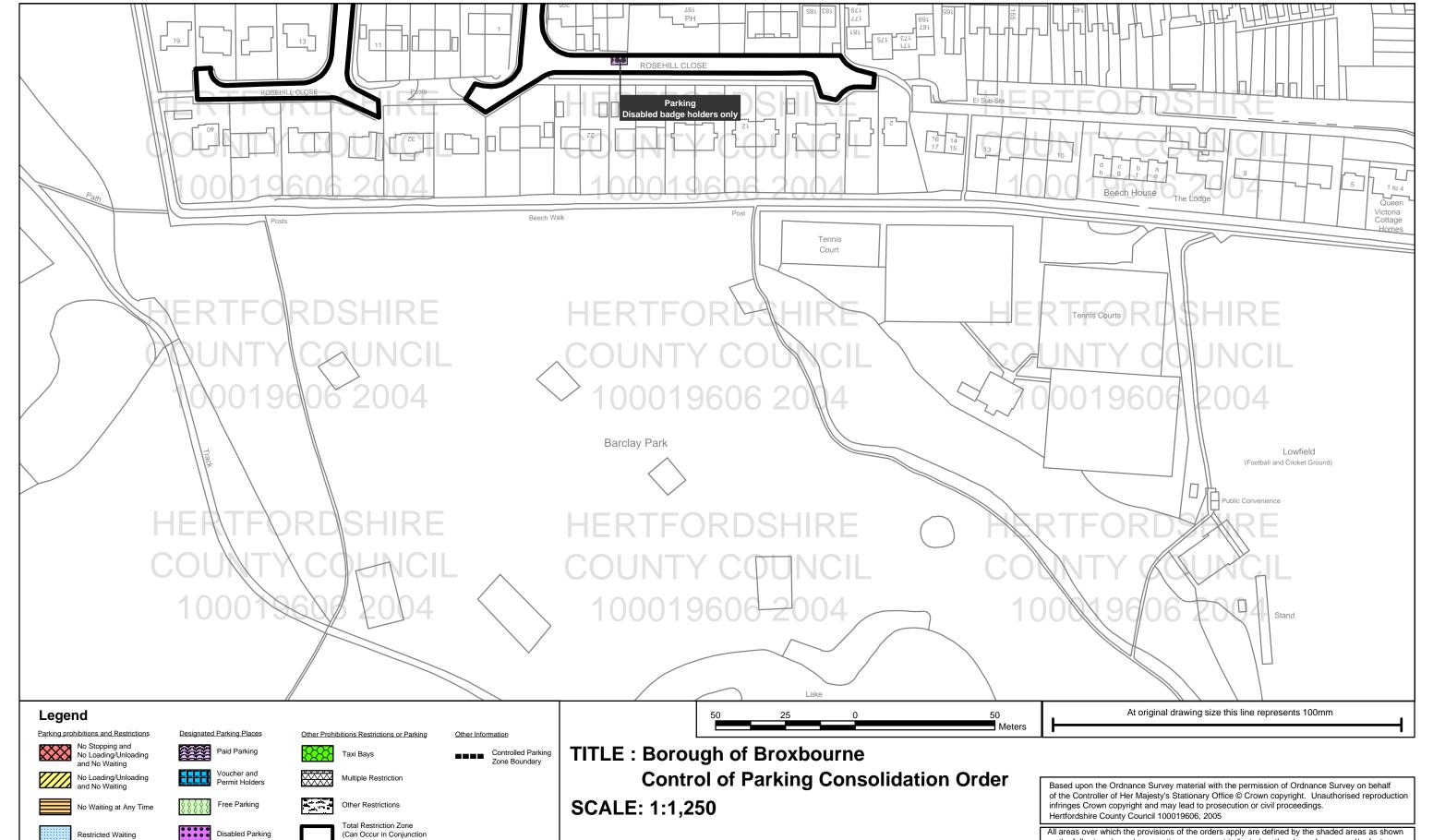


Borough Of Broxbourne, Borough Offices, Bishops' College Churchgate Cheshunt Hertfordshire EN8 9XB

Sheet Revision Number:1 Sheet Active From: 09/05/2005

on the following plans plus a contiguous area not indicated on the plans of verge and/or footway between the carriageway edge and the highway boundary. At all times current legislation applies to

all areas. The plans in this schedule are basedupon grid references of the Ordnance Survey



Plan No: BRX0073 Hoddesdon



Hertfordshire County Council, County Hall, Pegs Lane, Hertford SG13 8DQ

Loading Unloading

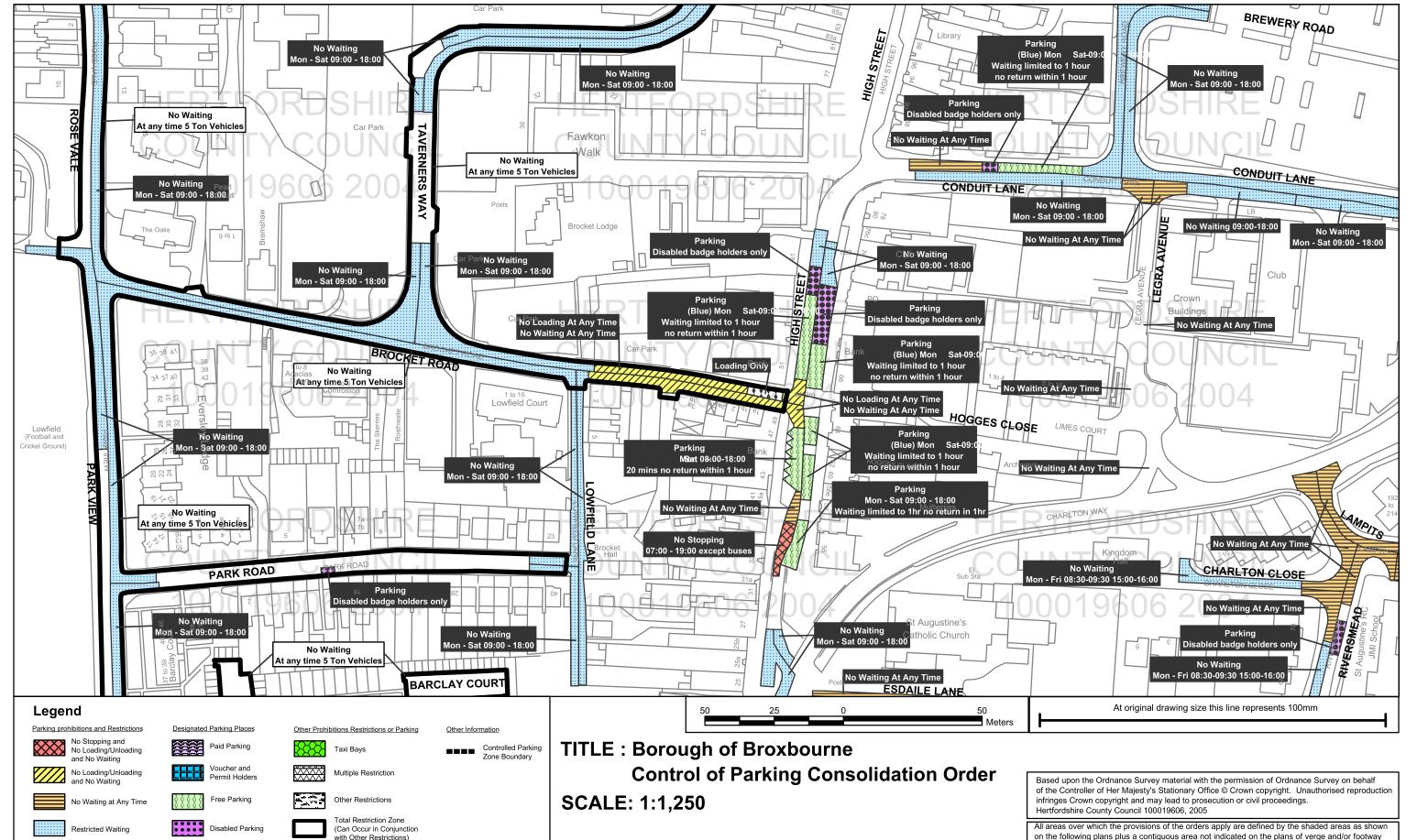


Borough Of Broxbourne, Borough Offices, Bishops' College Churchgate Cheshunt Hertfordshire EN8 9XB

Sheet Revision Number:1 Sheet Active From: 09/05/2005

between the carriageway edge and the highway boundary. At all times current legislation applies to

all areas. The plans in this schedule are basedupon grid references of the Ordnance Survey



Plan No: BRX0074 Hoddesdon



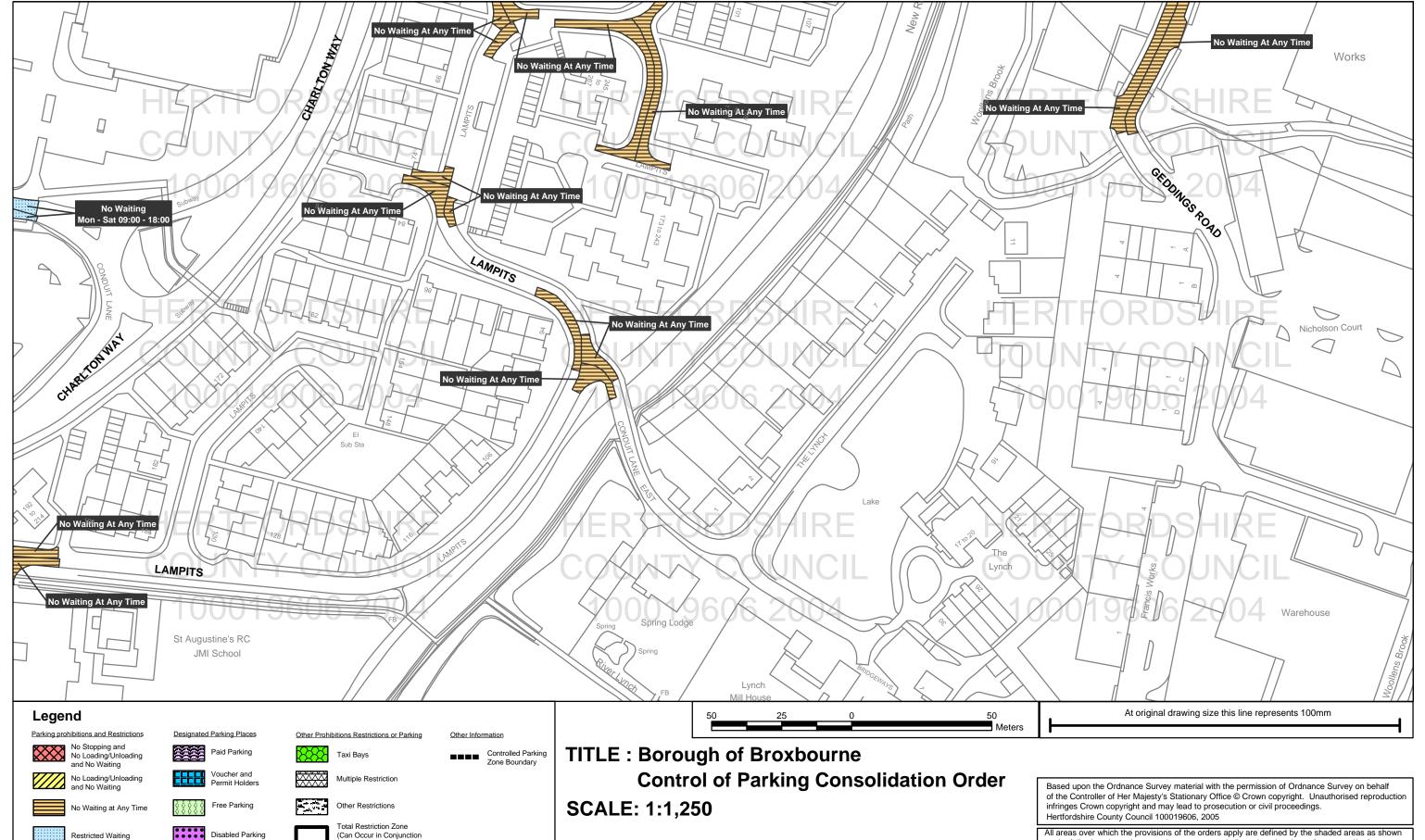
Hertfordshire County Council, County Hall, Pegs Lane, Hertford SG13 8DQ

Loading Unloading



Borough Of Broxbourne, Borough Offices, Bishops' College Churchgate Cheshunt Hertfordshire EN8 9XB

Sheet Revision Number:1 Sheet Active From: 09/05/2005



Plan No: BRX0082 Hoddesdon



Hertfordshire County Council, County Hall, Pegs Lane, Hertford SG13 8DQ



Total Restriction Zone (Can Occur in Conjunction

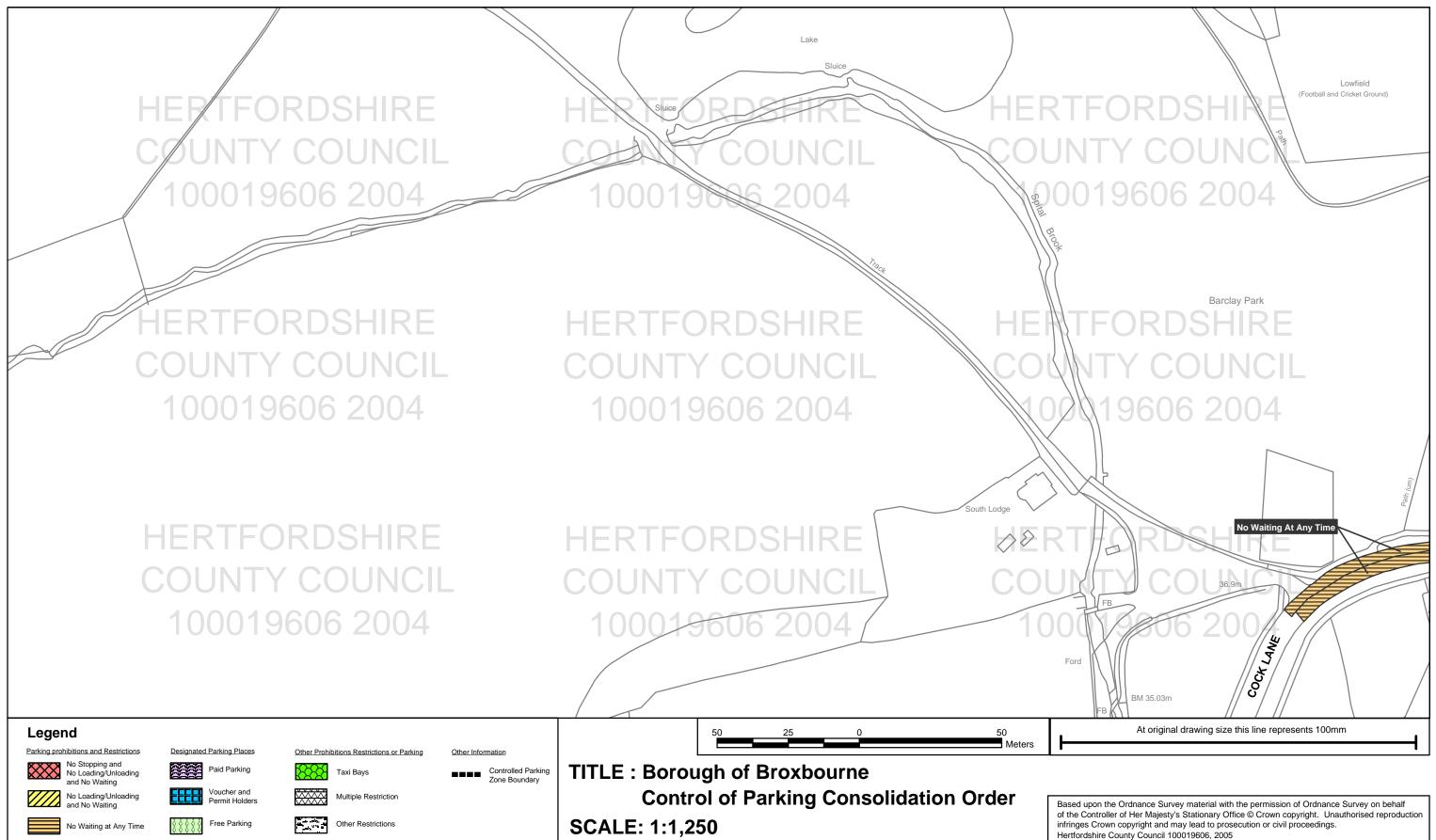
Disabled Parking

Loading Unloading

Restricted Waiting

Borough Of Broxbourne, Borough Offices, Bishops' College Churchgate Cheshunt Hertfordshire EN8 9XB

Sheet Revision Number:1 Sheet Active From: 09/05/2005



Plan No: BRX0083 Hoddesdon



Hertfordshire County Council, County Hall, Pegs Lane, Hertford SG13 8DQ

Loading Unloading

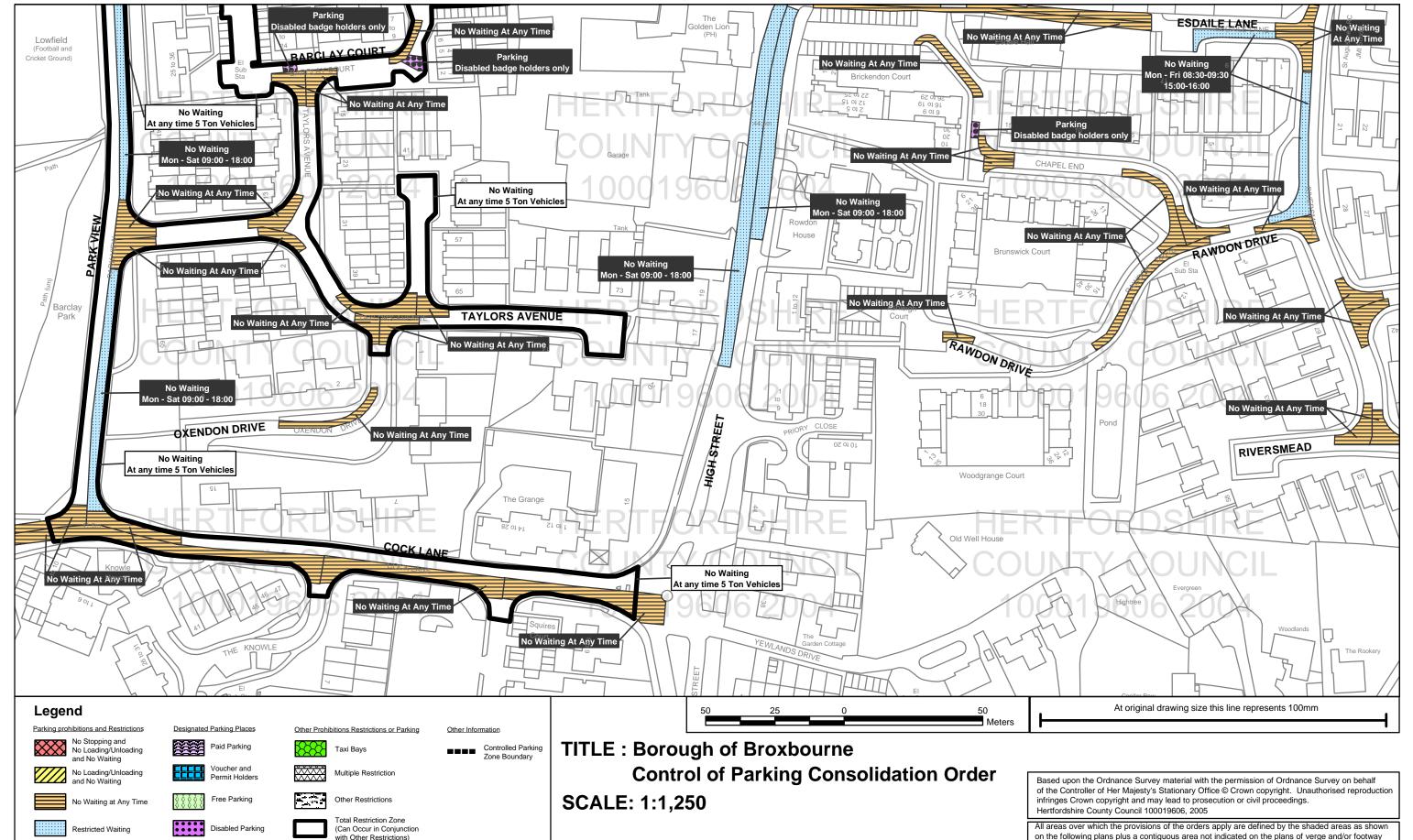


Borough Of Broxbourne, Borough Offices, Bishops' College Churchgate Cheshunt Hertfordshire EN8 9XB

Sheet Revision Number:1 Sheet Active From: 09/05/2005

between the carriageway edge and the highway boundary. At all times current legislation applies to

all areas. The plans in this schedule are basedupon grid references of the Ordnance Survey



Plan No: BRX0092 Hoddesdon



Hertfordshire County Council, County Hall, Pegs Lane, Hertford SG13 8DQ

Loading Unloading

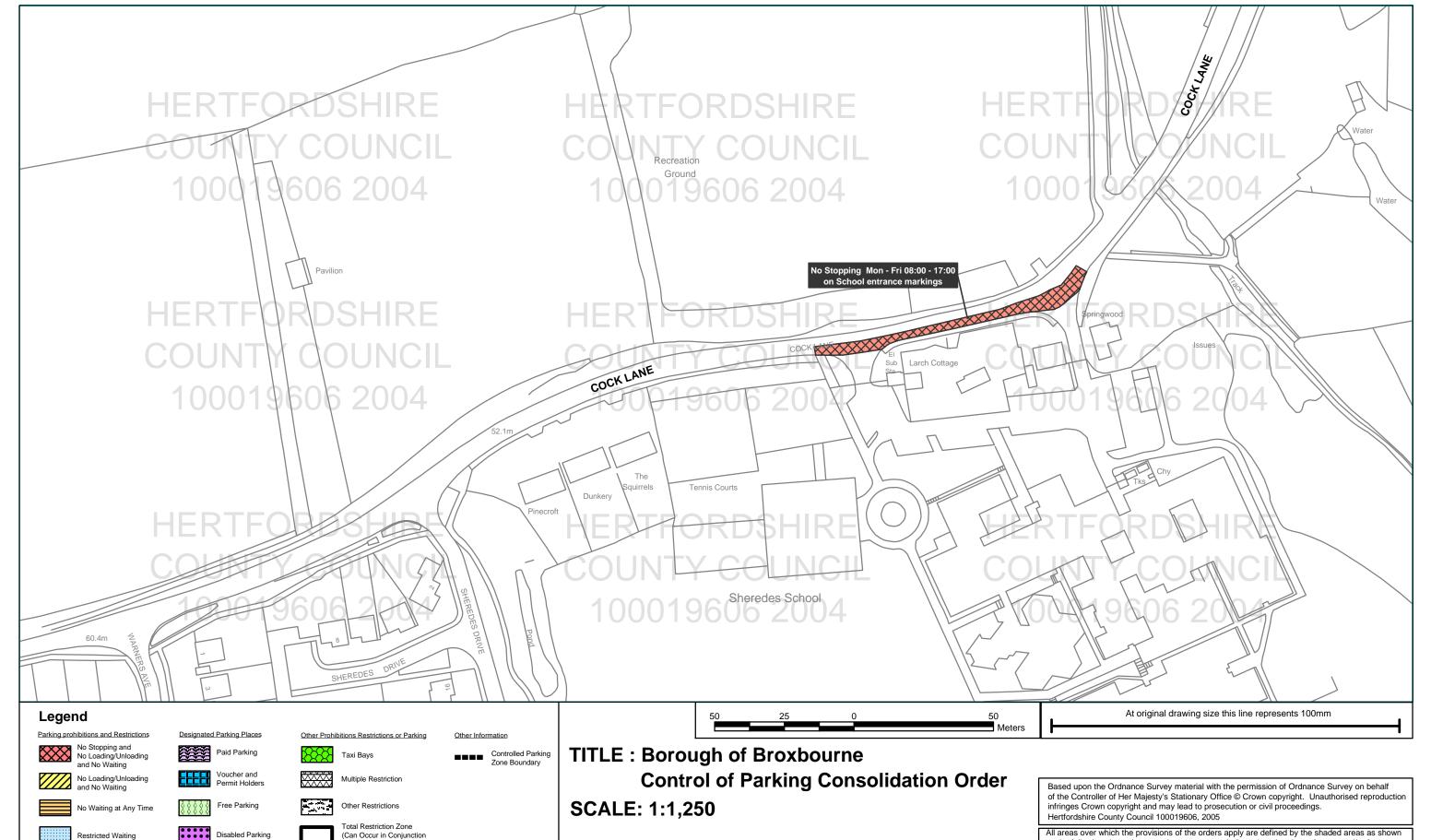


Borough Of Broxbourne, Borough Offices, Bishops' College Churchgate Cheshunt Hertfordshire EN8 9XB

Sheet Revision Number:1 Sheet Active From: 09/05/2005

on the following plans plus a contiguous area not indicated on the plans of verge and/or footway between the carriageway edge and the highway boundary. At all times current legislation applies to

all areas. The plans in this schedule are basedupon grid references of the Ordnance Survey



Plan No: BRX0093 Hoddesdon



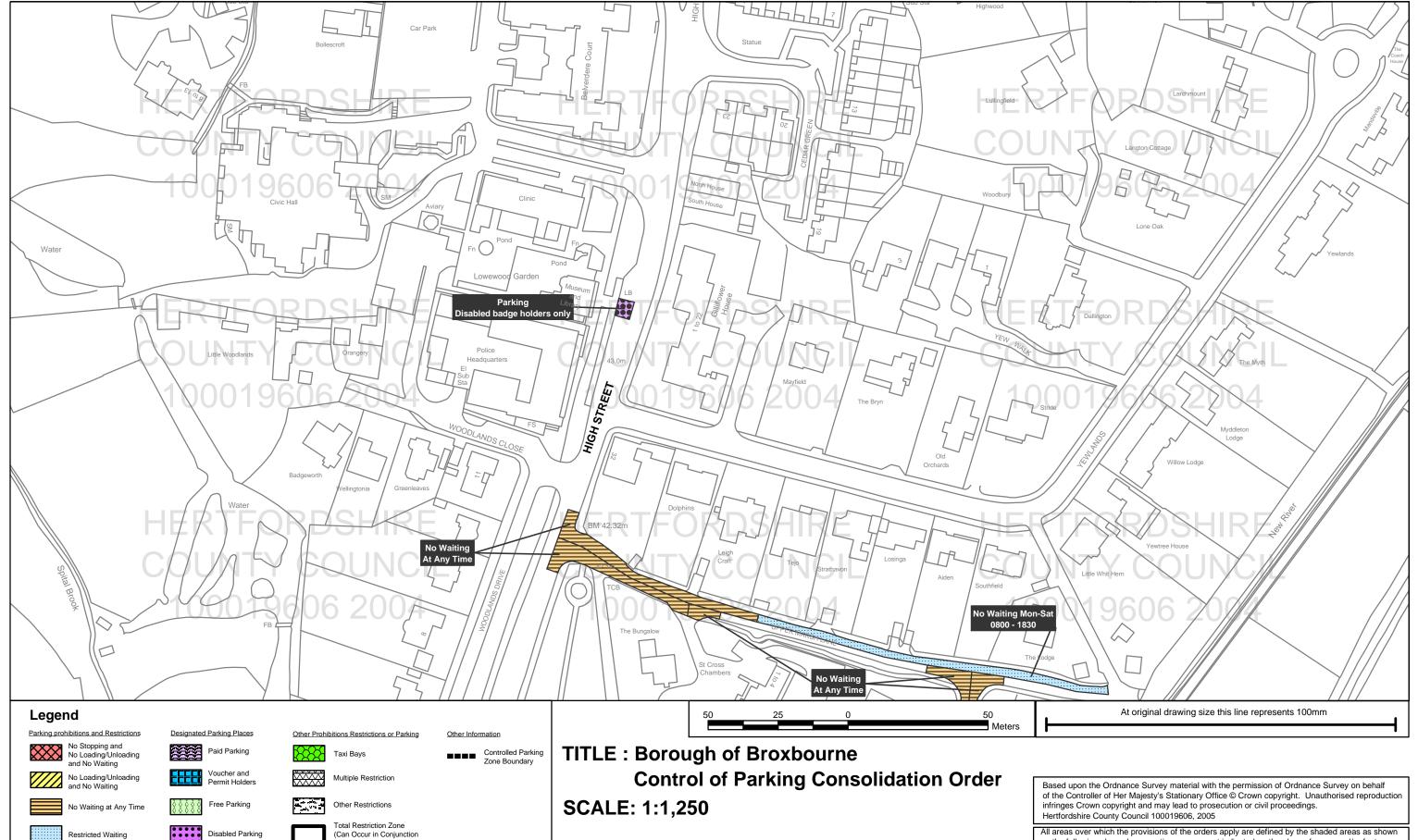
Hertfordshire County Council, County Hall, Pegs Lane, Hertford SG13 8DQ

Loading Unloading



Borough Of Broxbourne, Borough Offices, Bishops' College Churchgate Cheshunt Hertfordshire EN8 9XB

Sheet Revision Number:1 Sheet Active From: 09/05/2005



All areas over which the provisions of the orders apply are defined by the shaded areas as shown on the following plans plus a contiguous area not indicated on the plans of verge and/or footway between the carriageway edge and the highway boundary. At all times current legislation applies to all areas. The plans in this schedule are basedupon grid references of the Ordnance Survey

Plan No: BRX0102 Hoddesdon



Hertfordshire County Council, County Hall, Pegs Lane, Hertford SG13 8DQ

Disabled Parking

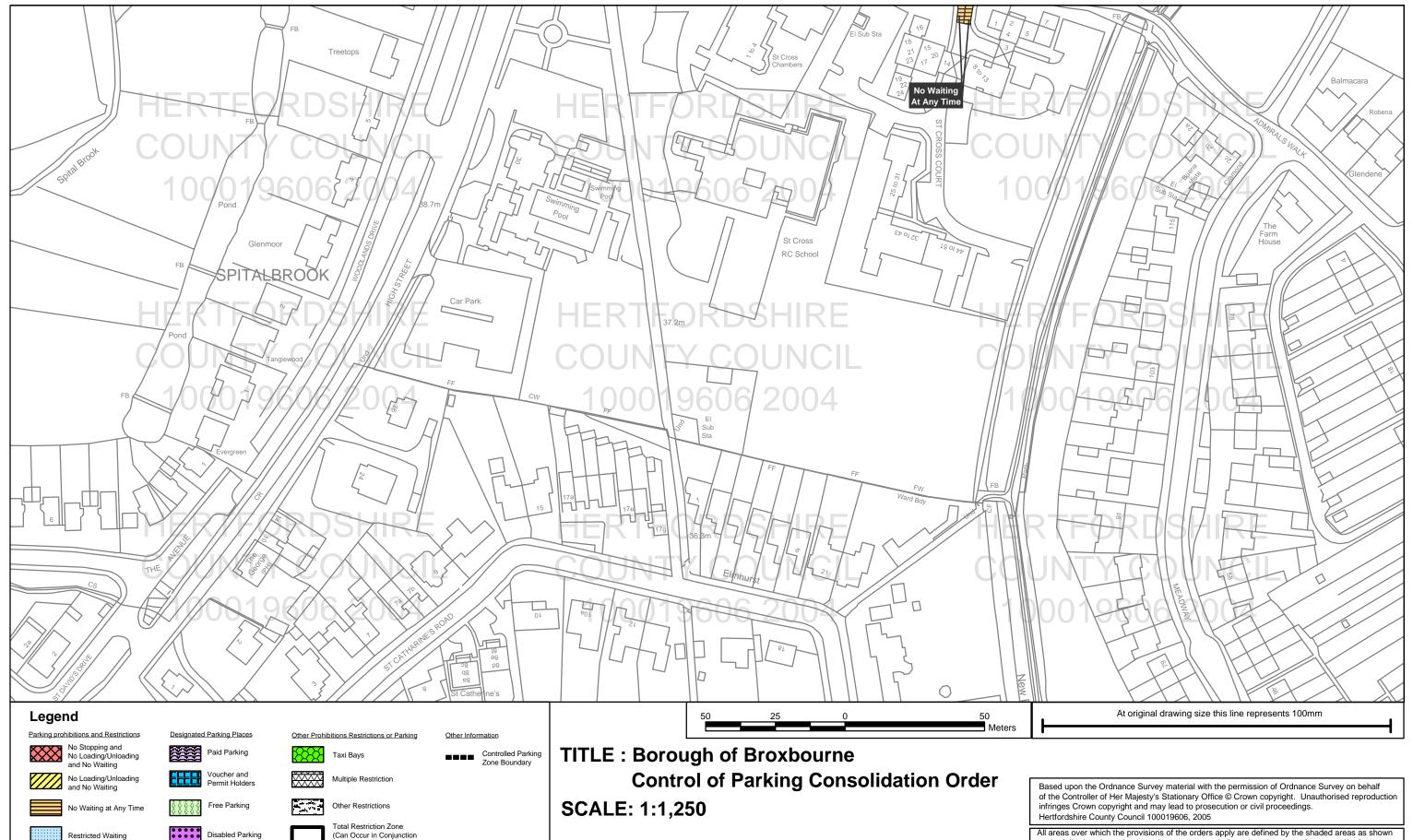
Loading Unloading

Restricted Waiting

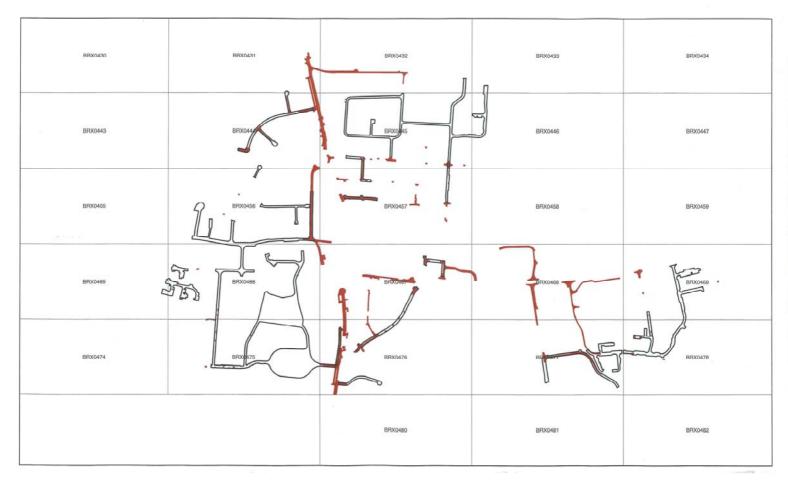


Borough Of Broxbourne, **Borough Offices, Bishops' College Churchgate Cheshunt** Hertfordshire EN8 9XB

Sheet Revision Number:1 Sheet Active From: 09/05/2005



Waltham Cross



Plan No: BRX0431 Waltham Cross agh Of Broxbourne,



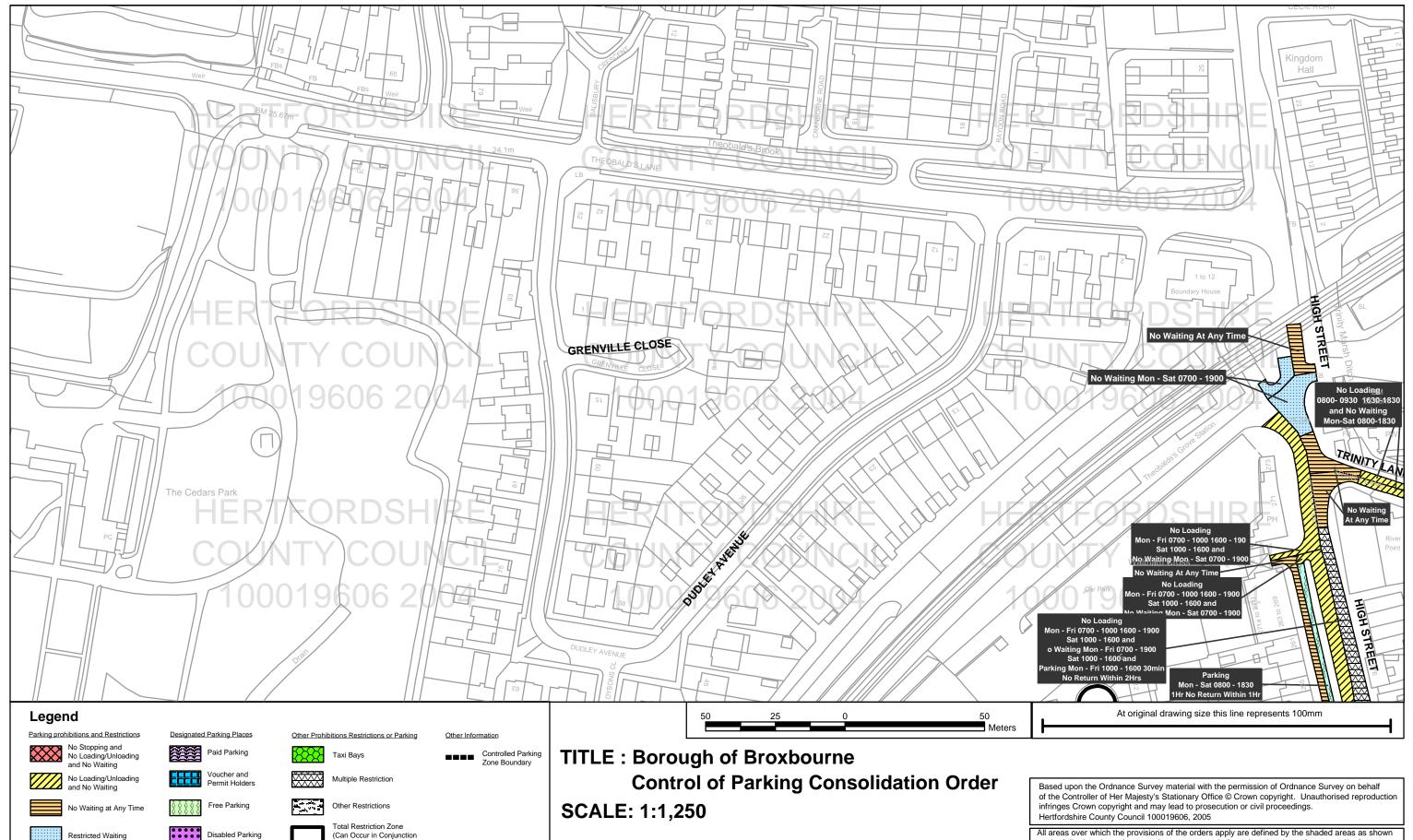
Hertfordshire County Council, County Hall, Pegs Lane, Hertford SG13 8DQ

Loading Unloading



Borough Offices, Bishops' College Churchgate Cheshunt Hertfordshire EN8 9XB

Sheet Revision Number:1 Sheet Active From: 09/05/2005



All areas over which the provisions of the orders apply are defined by the shaded areas as shown

on the following plans plus a contiguous area not indicated on the plans of verge and/or footway between the carriageway edge and the highway boundary. At all times current legislation applies to all areas. The plans in this schedule are basedupon grid references of the Ordnance Survey National Grid defined by the OSGB36 triangulation.

Plan No: BRX0432 Waltham Cross agh Of Broxbourne,

Hertfordshire

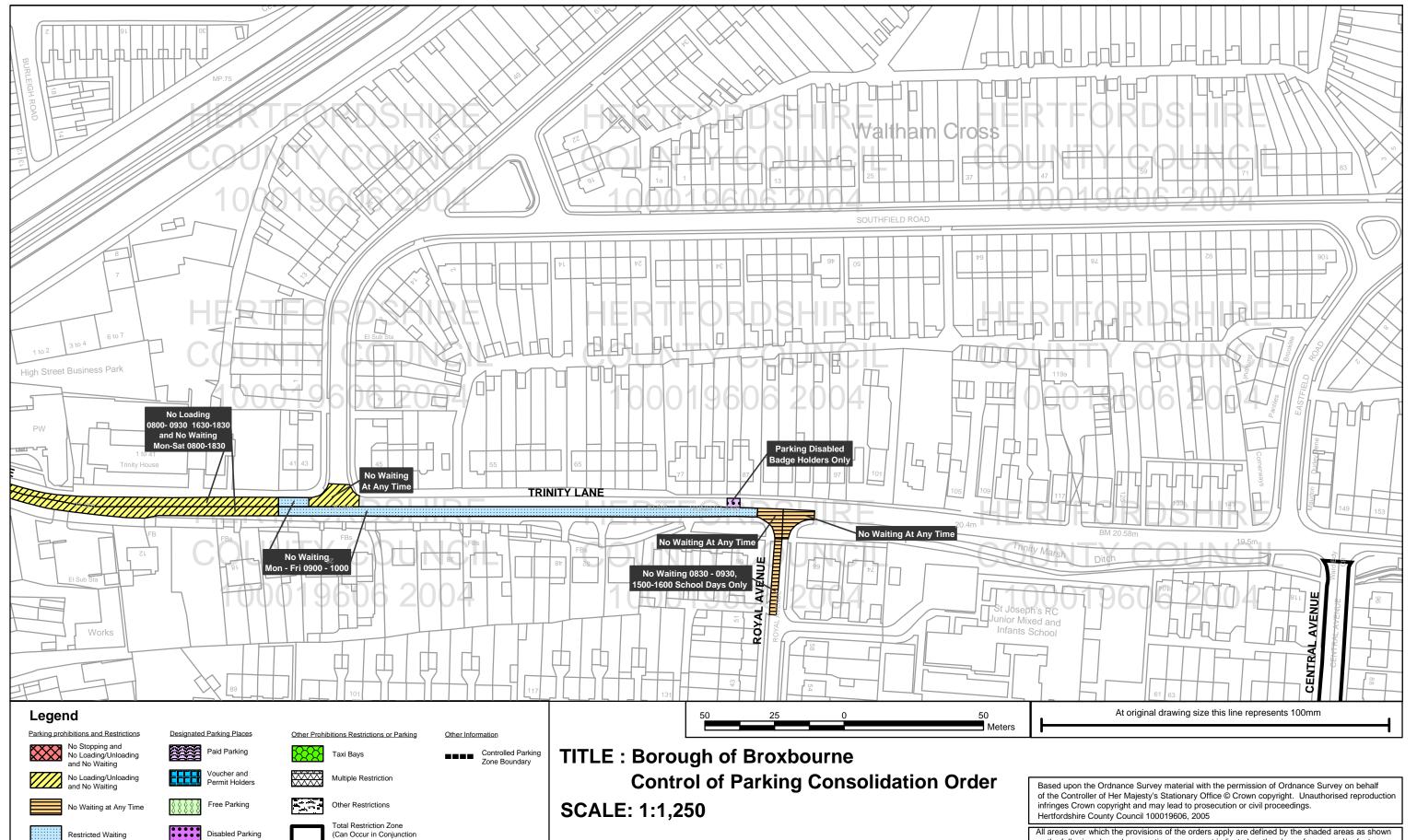
Hertfordshire County Council, County Hall, Pegs Lane, Hertford SG13 8DQ

Loading Unloading



Borough Offices, Bishops' College Churchgate Cheshunt Hertfordshire EN8 9XB

Sheet Revision Number:1 Sheet Active From: 09/05/2005



Plan No: BRX0433 Waltham Cross agh Of Broxbourne,

Hertfordshire

Hertfordshire County Council, County Hall, Pegs Lane, Hertford SG13 8DQ

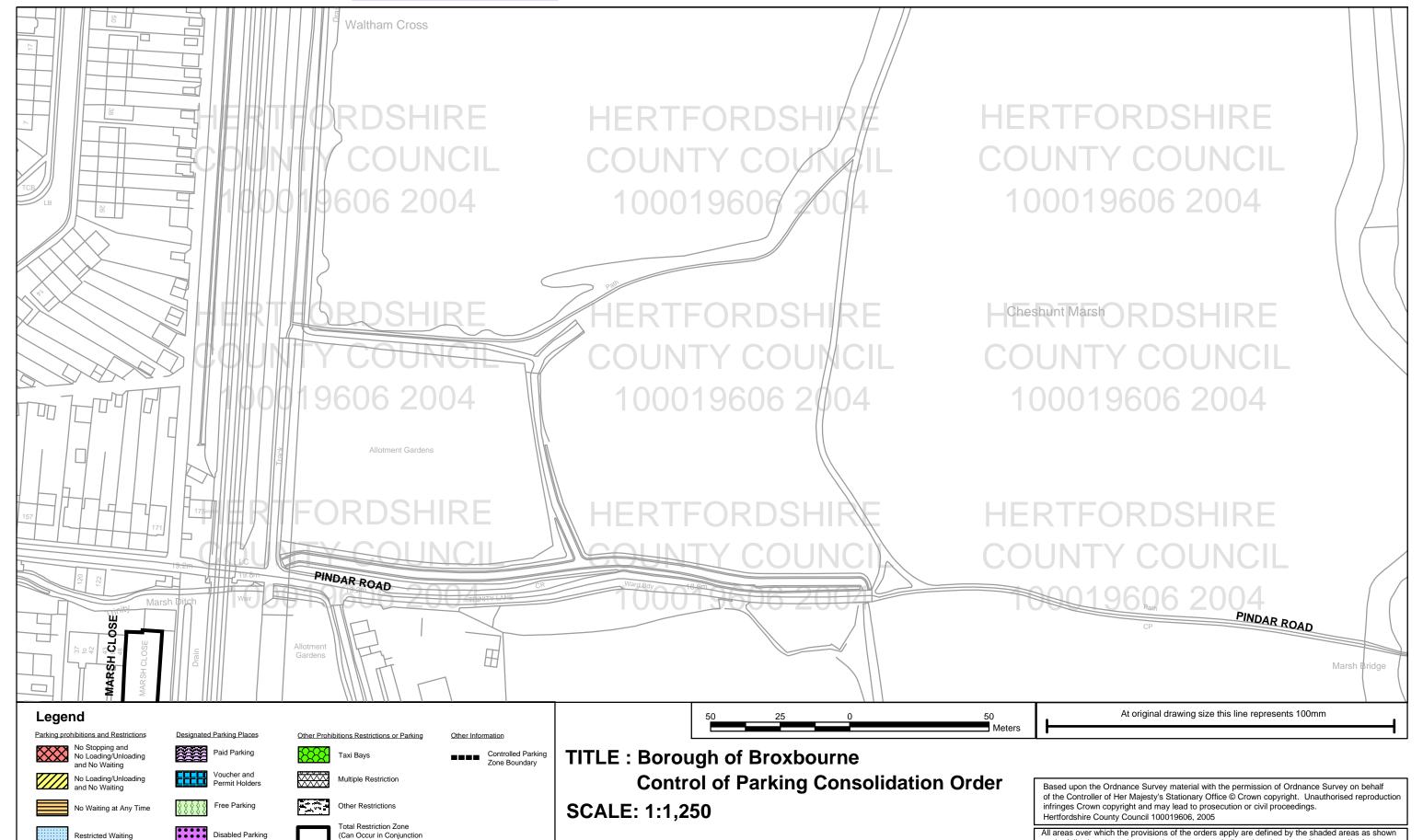
Loading Unloading



Borough Offices, Bishops' College Churchgate Cheshunt Hertfordshire EN8 9XB **Sheet Revision Number:1 Sheet Active From: 09/05/2005**

on the following plans plus a contiguous area not indicated on the plans of verge and/or footway between the carriageway edge and the highway boundary. At all times current legislation applies to

all areas. The plans in this schedule are basedupon grid references of the Ordnance Survey



Plan No: BRX0444 Waltham Cross agh Of Broxbourne,

Hertfordshire

Hertfordshire County Council, County Hall, Pegs Lane, Hertford SG13 8DQ

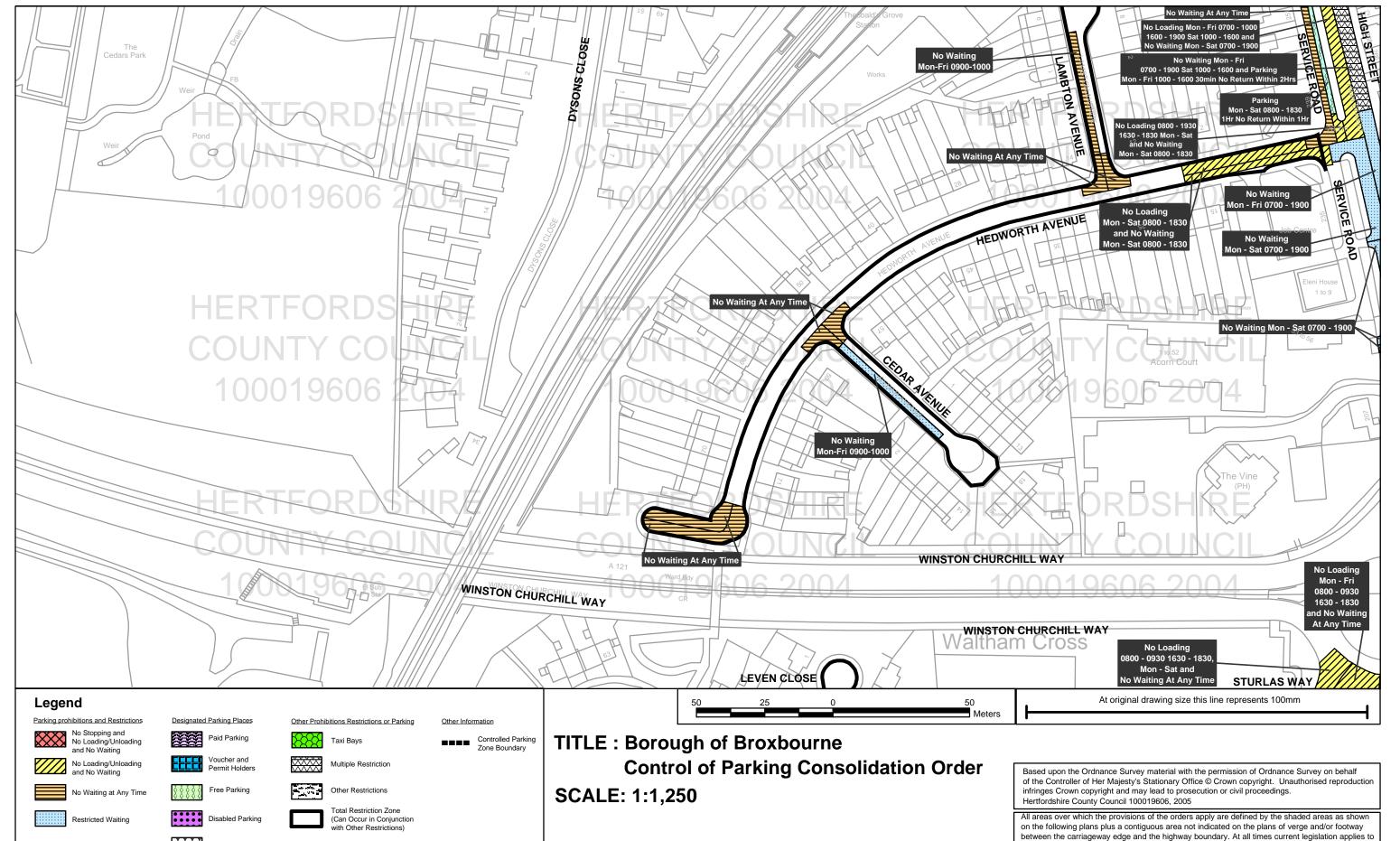
Loading Unloading



Borough Offices, Bishops' College Churchgate Cheshunt Hertfordshire EN8 9XB

Sheet Revision Number:1 Sheet Active From: 09/05/2005

all areas. The plans in this schedule are basedupon grid references of the Ordnance Survey



Plan No: BRX0445 Waltham Cross agh Of Broxbourne,

Hertfordshire

Hertfordshire County Council, County Hall, Pegs Lane, Hertford SG13 8DQ

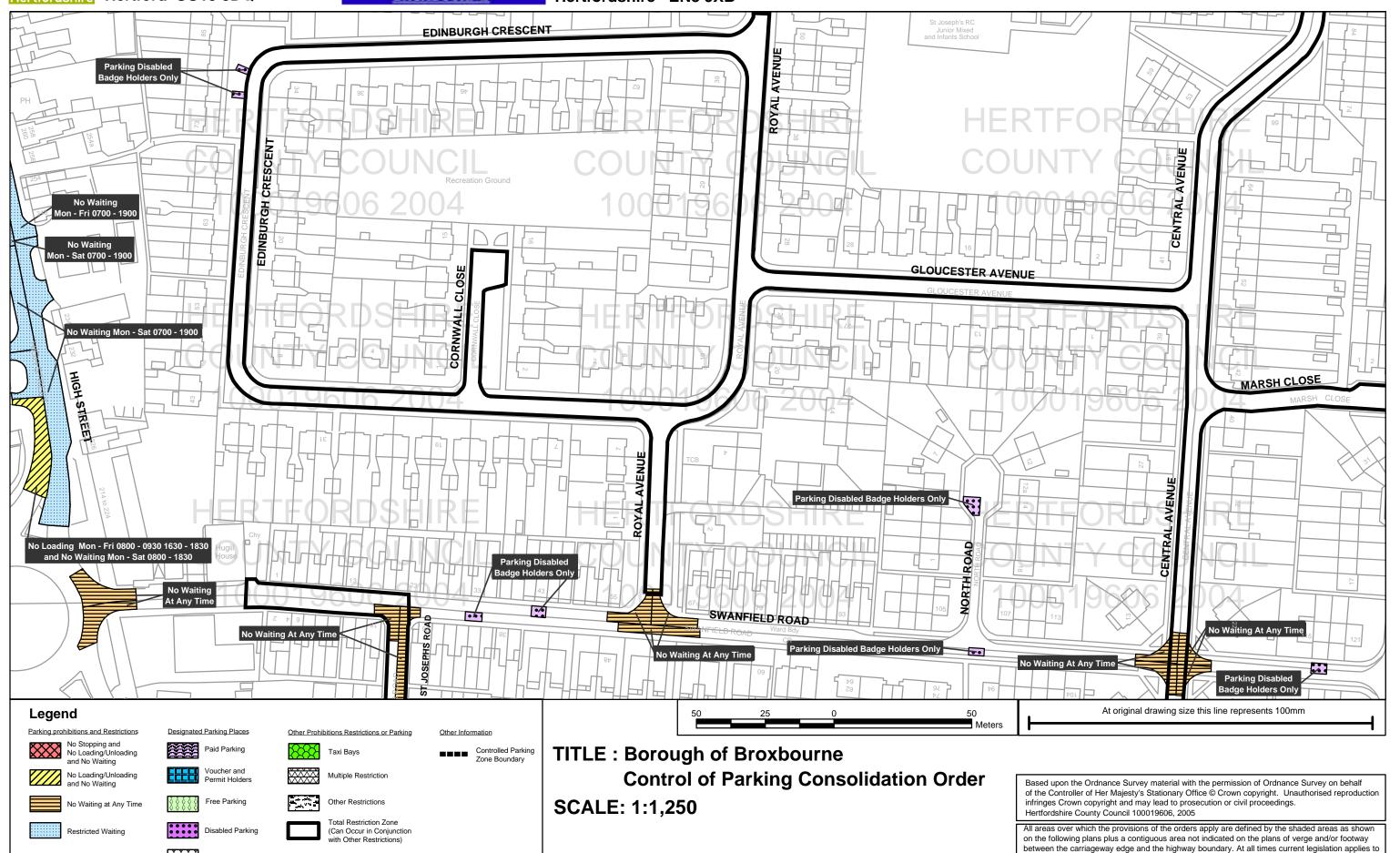
Loading Unloading



Borough Offices, Bishops' College Churchgate Cheshunt Hertfordshire EN8 9XB

Sheet Revision Number:1 Sheet Active From: 09/05/2005

all areas. The plans in this schedule are basedupon grid references of the Ordnance Survey



Plan No: BRX0446 Waltham Cross of Broxbourne,
Hertfordshire County Council,
Borough Offices, Bishops' College

Hertfordshire

Hertfordshire County Council, County Hall, Pegs Lane, Hertford SG13 8DQ

Free Parking

Disabled Parking

Loading Unloading

No Waiting at Any Time

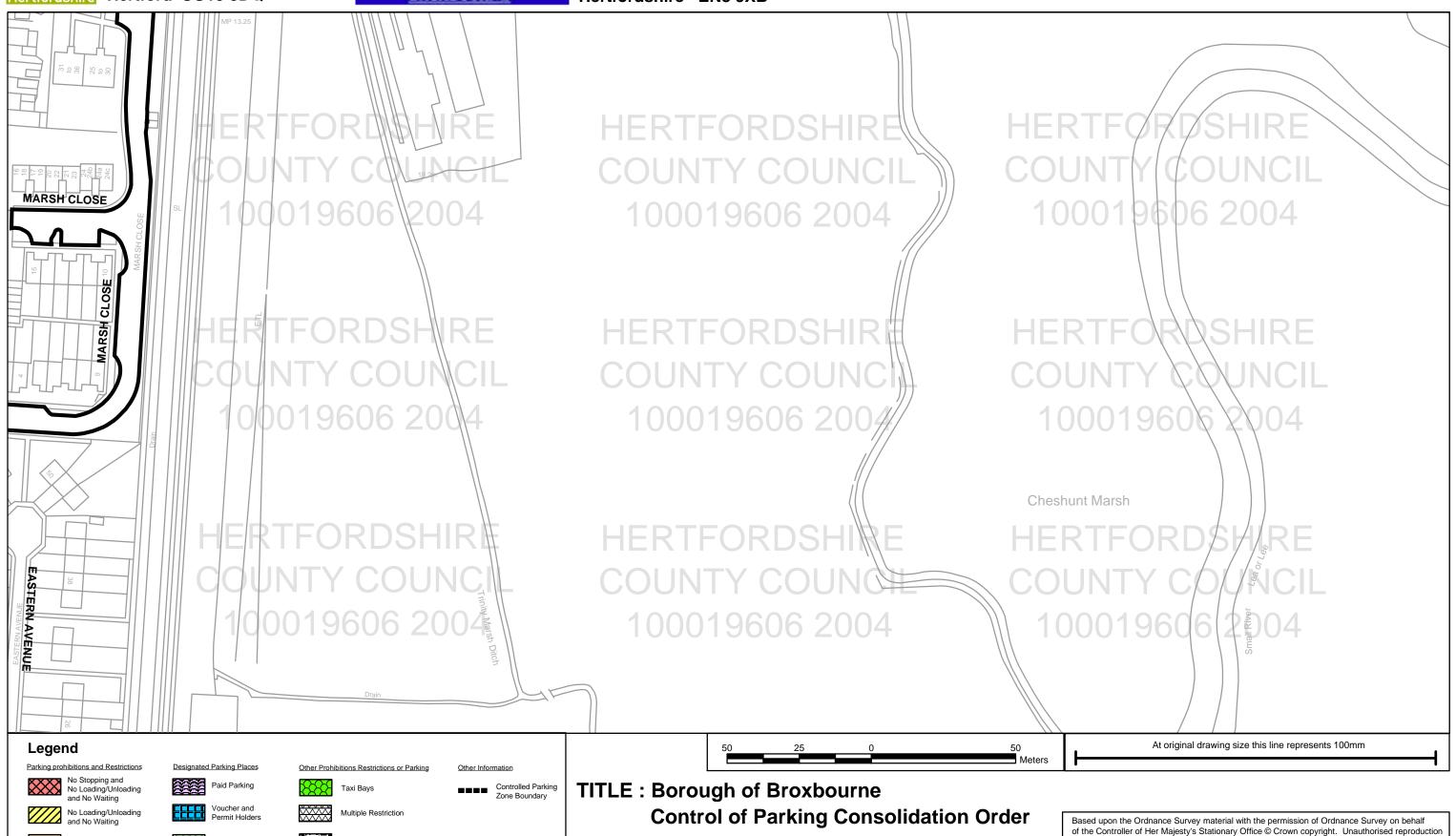
Restricted Waiting

Other Restrictions

Total Restriction Zone (Can Occur in Conjunction



Borough Offices, Bishops' College Churchgate Cheshunt Hertfordshire EN8 9XB **Sheet Revision Number:1 Sheet Active From: 09/05/2005**



SCALE: 1:1,250

All areas over which the provisions of the orders apply are defined by the shaded areas as shown on the following plans plus a contiguous area not indicated on the plans of verge and/or footway between the carriageway edge and the highway boundary. At all times current legislation applies to all areas. The plans in this schedule are basedupon grid references of the Ordnance Survey National Grid defined by the OSGB36 triangulation.

infringes Crown copyright and may lead to prosecution or civil proceedings

Hertfordshire County Council 100019606, 2005

Plan No: BRX0456 Waltham Cross agh Of Broxbourne,

Hertfordshire

Hertfordshire County Council, County Hall, Pegs Lane, Hertford SG13 8DQ

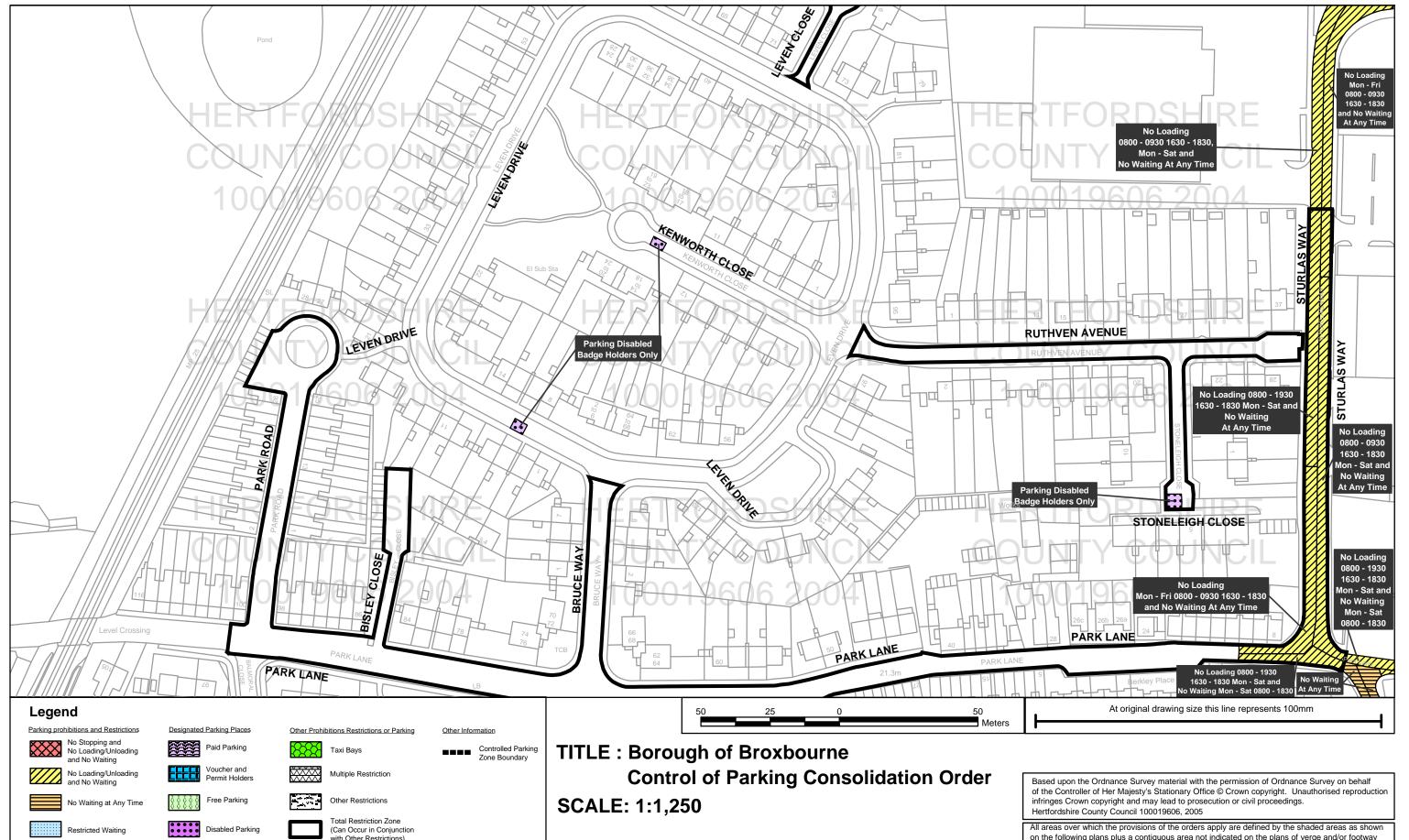
Loading Unloading



Borough Offices, Bishops' College Churchgate Cheshunt Hertfordshire EN8 9XB **Sheet Revision Number:1 Sheet Active From: 09/05/2005**

between the carriageway edge and the highway boundary. At all times current legislation applies to

all areas. The plans in this schedule are basedupon grid references of the Ordnance Survey



Plan No: BRX0457 Waltham Cross of Broxbourne,
Hertfordshire County Council,
Borough Offices, Bishops' Co

Hertfordshire

Hertfordshire County Council, County Hall, Pegs Lane, Hertford SG13 8DQ

Loading Unloading

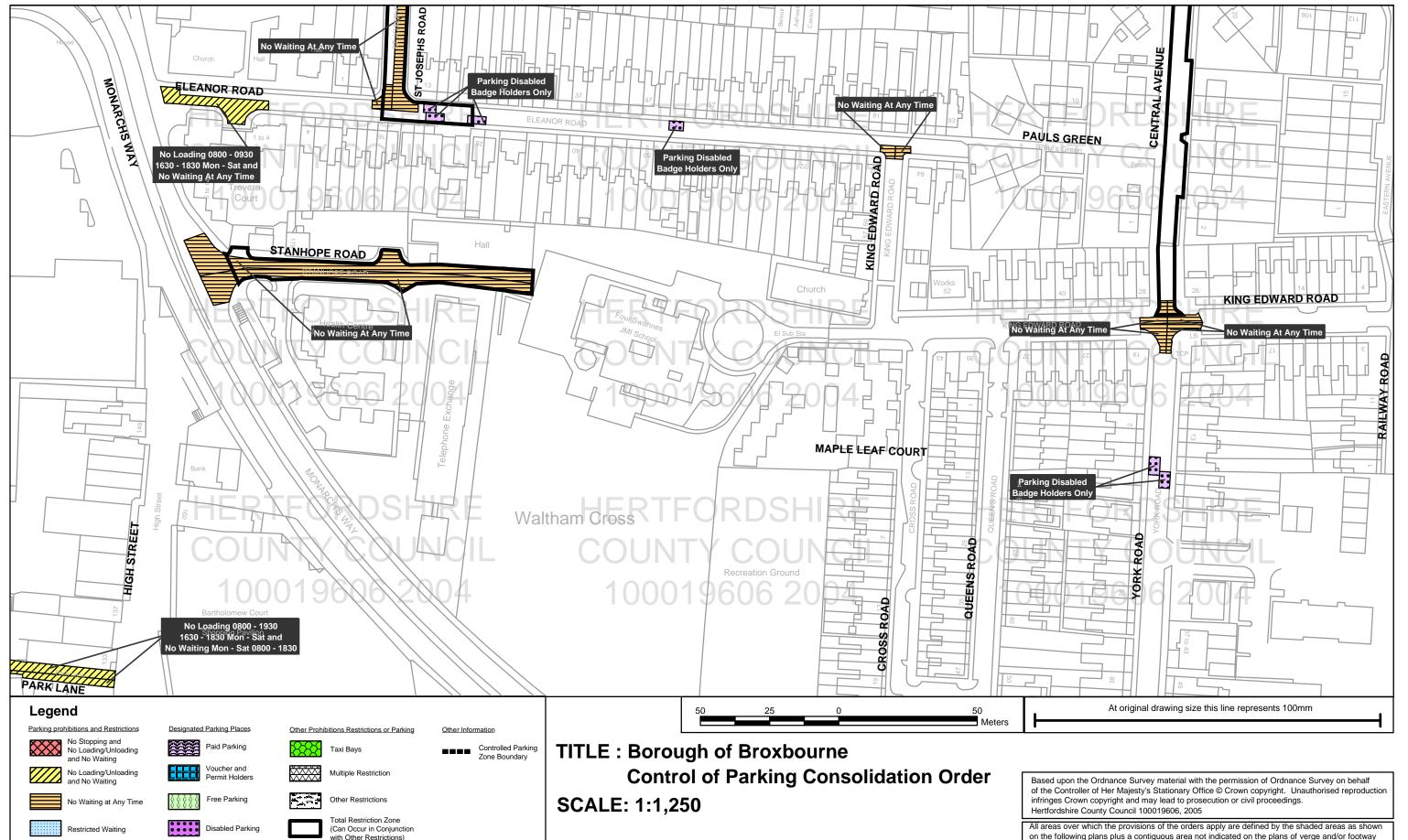


Borough Offices, Bishops' College Churchgate Cheshunt Hertfordshire EN8 9XB

Sheet Revision Number:1 Sheet Active From: 09/05/2005

between the carriageway edge and the highway boundary. At all times current legislation applies to

all areas. The plans in this schedule are basedupon grid references of the Ordnance Survey



Plan No: BRX0465 Waltham Cross agh of Broxbourne,

Hertfordshire

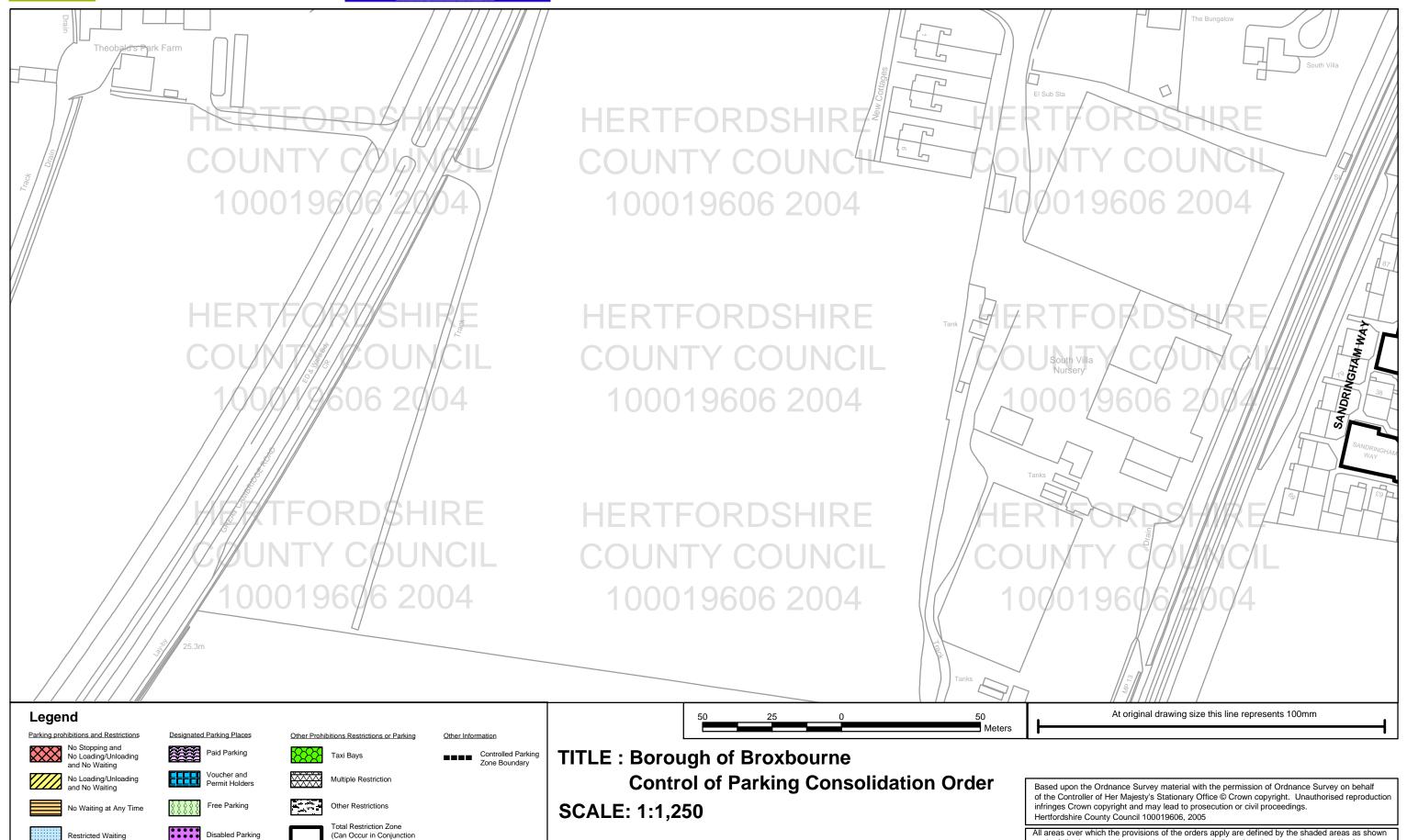
Hertfordshire County Council, County Hall, Pegs Lane, Hertford SG13 8DQ

Loading Unloading



Borough Offices, Bishops' College Churchgate Cheshunt Hertfordshire EN8 9XB

Sheet Revision Number:1 Sheet Active From: 09/05/2005



Plan No: BRX0466 Waltham Cross agh Of Broxbourne,

Restricted Waiting

Disabled Parking

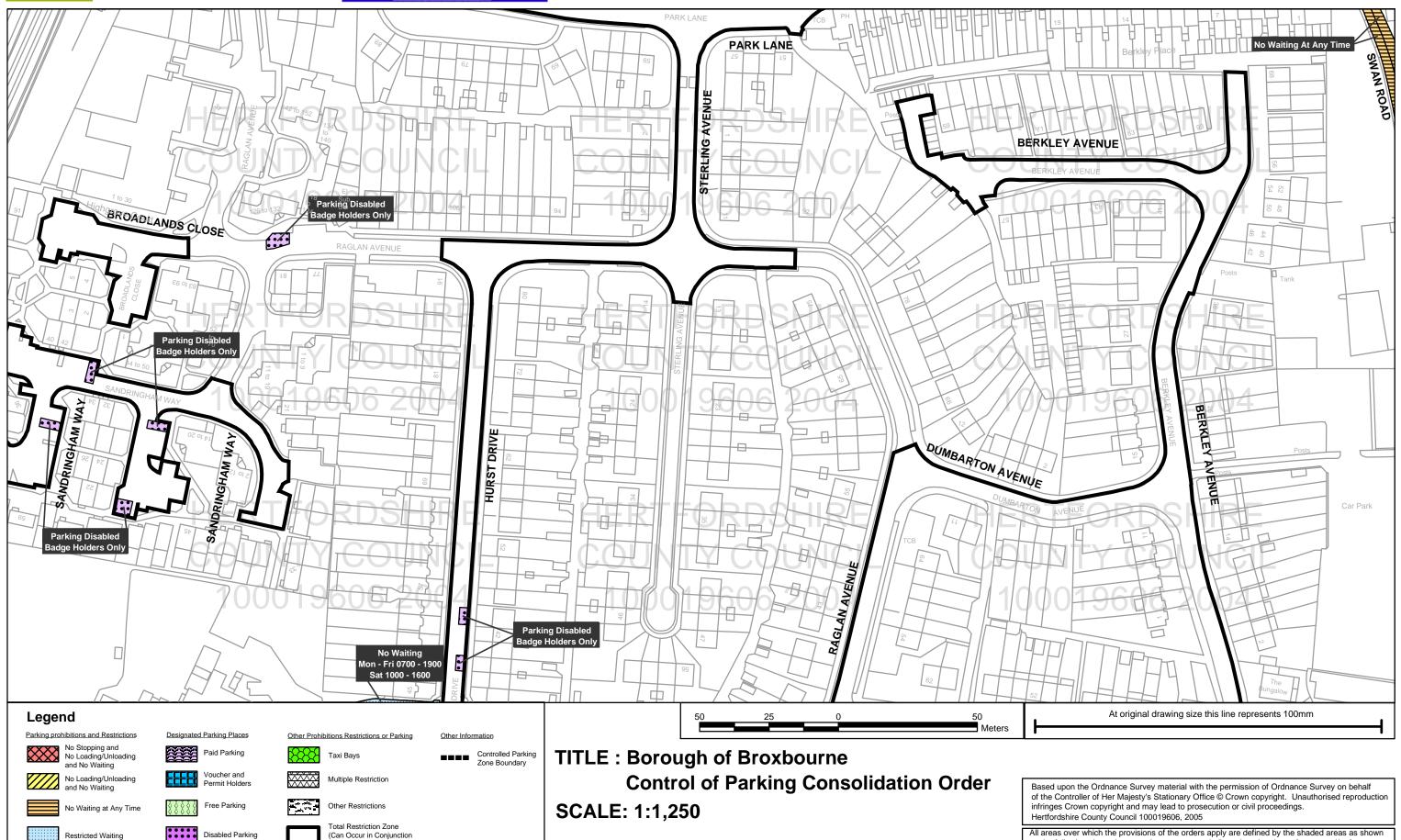
Loading Unloading

Hertfordshire County Council, County Hall, Pegs Lane, Hertford SG13 8DQ



Borough Offices, Bishops' College Churchgate Cheshunt Hertfordshire EN8 9XB

Sheet Revision Number:1 Sheet Active From: 09/05/2005



All areas over which the provisions of the orders apply are defined by the shaded areas as shown on the following plans plus a contiguous area not indicated on the plans of verge and/or footway

between the carriageway edge and the highway boundary. At all times current legislation applies to all areas. The plans in this schedule are basedupon grid references of the Ordnance Survey National Grid defined by the OSGB36 triangulation.

Plan No: BRX0467 Waltham Cross agh Of Broxbourne,

Hertford SG13 8DQ Hertfordshire

Hertfordshire County Council, County Hall, Pegs Lane,

Loading Unloading

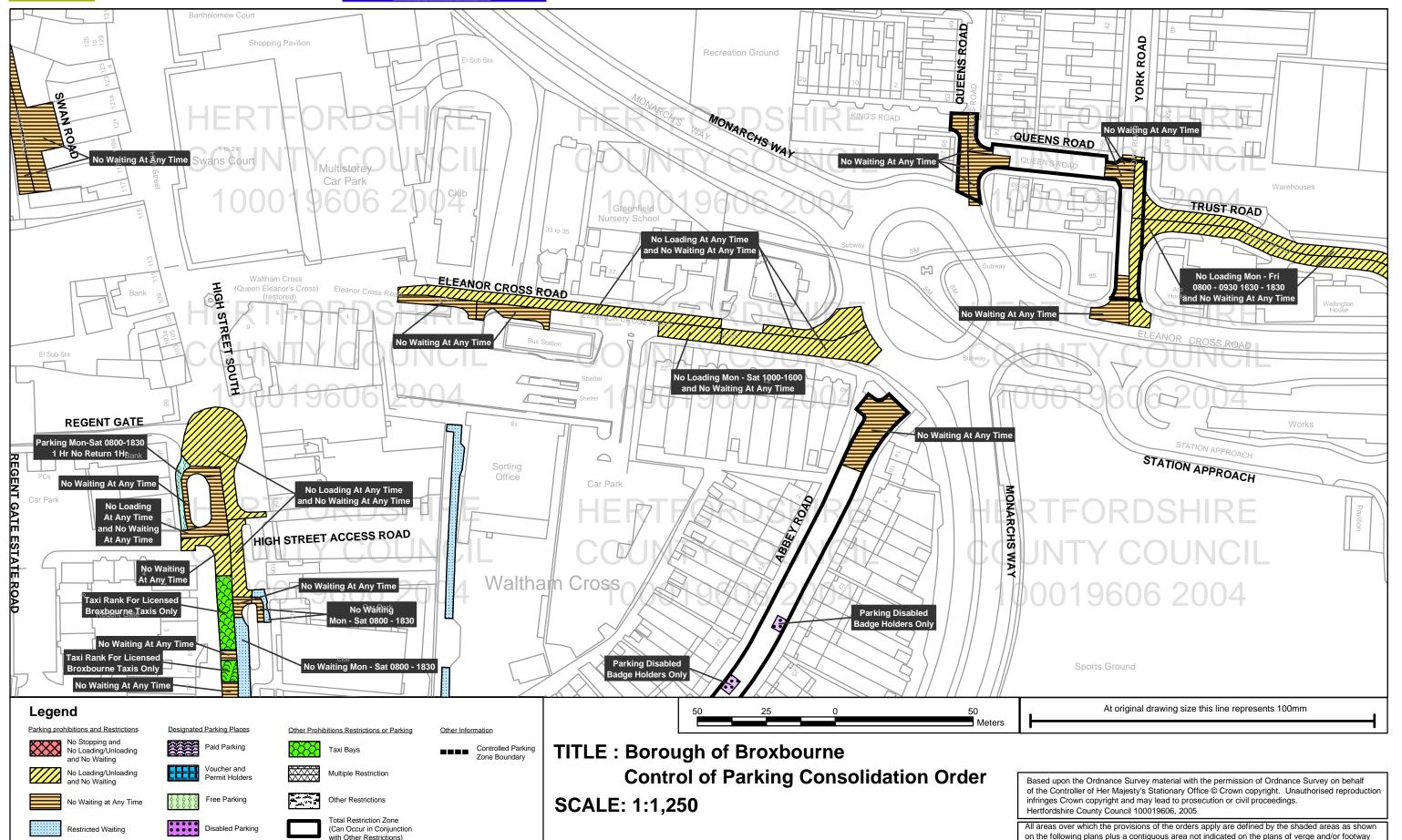


Borough Offices, Bishops' College Churchgate Cheshunt Hertfordshire EN8 9XB

Sheet Revision Number:1 Sheet Active From: 09/05/2005

between the carriageway edge and the highway boundary. At all times current legislation applies to

all areas. The plans in this schedule are basedupon grid references of the Ordnance Survey



Plan No: BRX0468 Waltham Cross agh Of Broxbourne,

Hertfordshire

Hertfordshire County Council, County Hall, Pegs Lane, Hertford SG13 8DQ

Loading Unloading

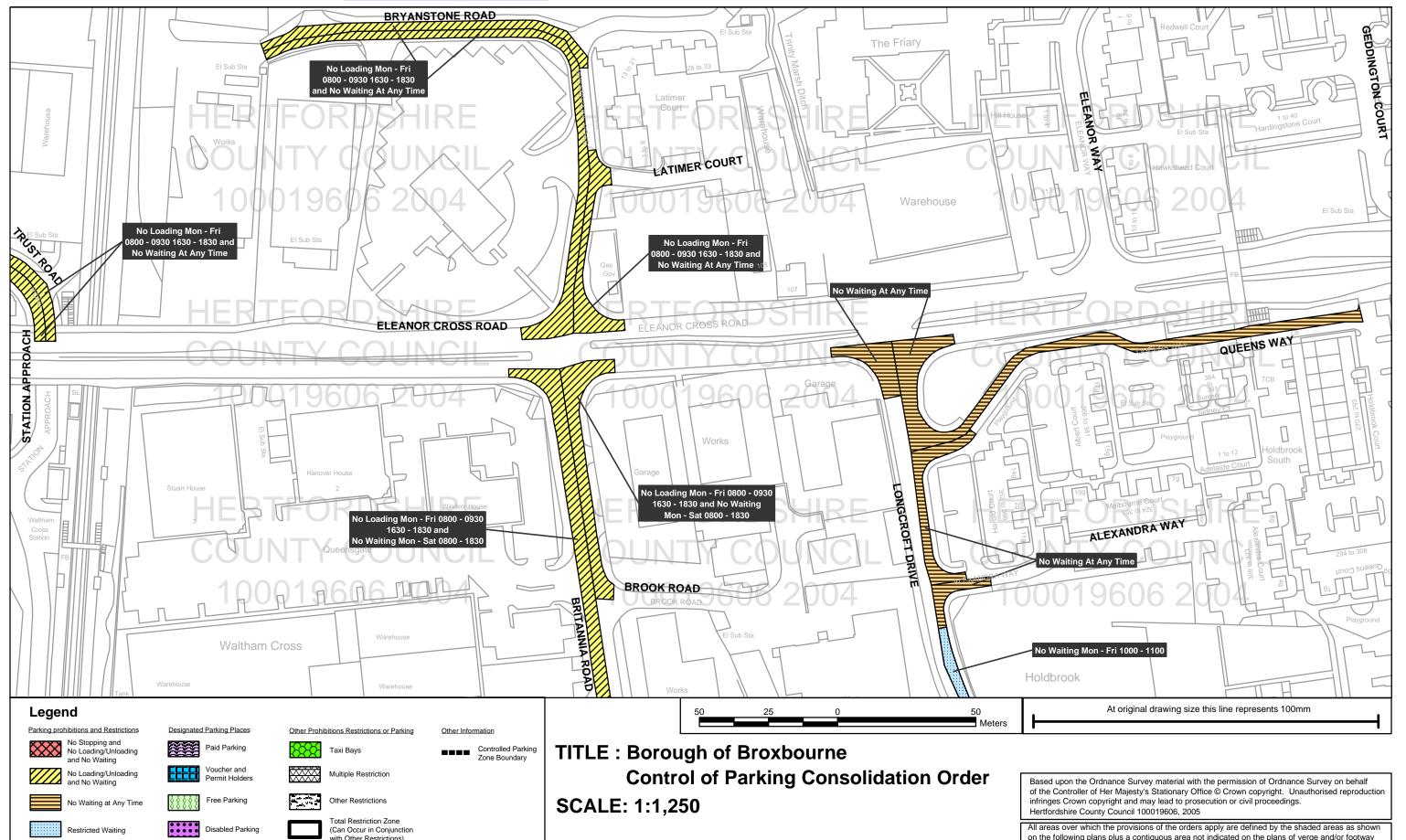


Borough Offices, Bishops' College Churchgate Cheshunt Hertfordshire EN8 9XB

Sheet Revision Number:1 Sheet Active From: 09/05/2005

between the carriageway edge and the highway boundary. At all times current legislation applies to

all areas. The plans in this schedule are basedupon grid references of the Ordnance Survey



Plan No: BRX0469 Waltham Cross agh Of Broxbourne,

Hertfordshire

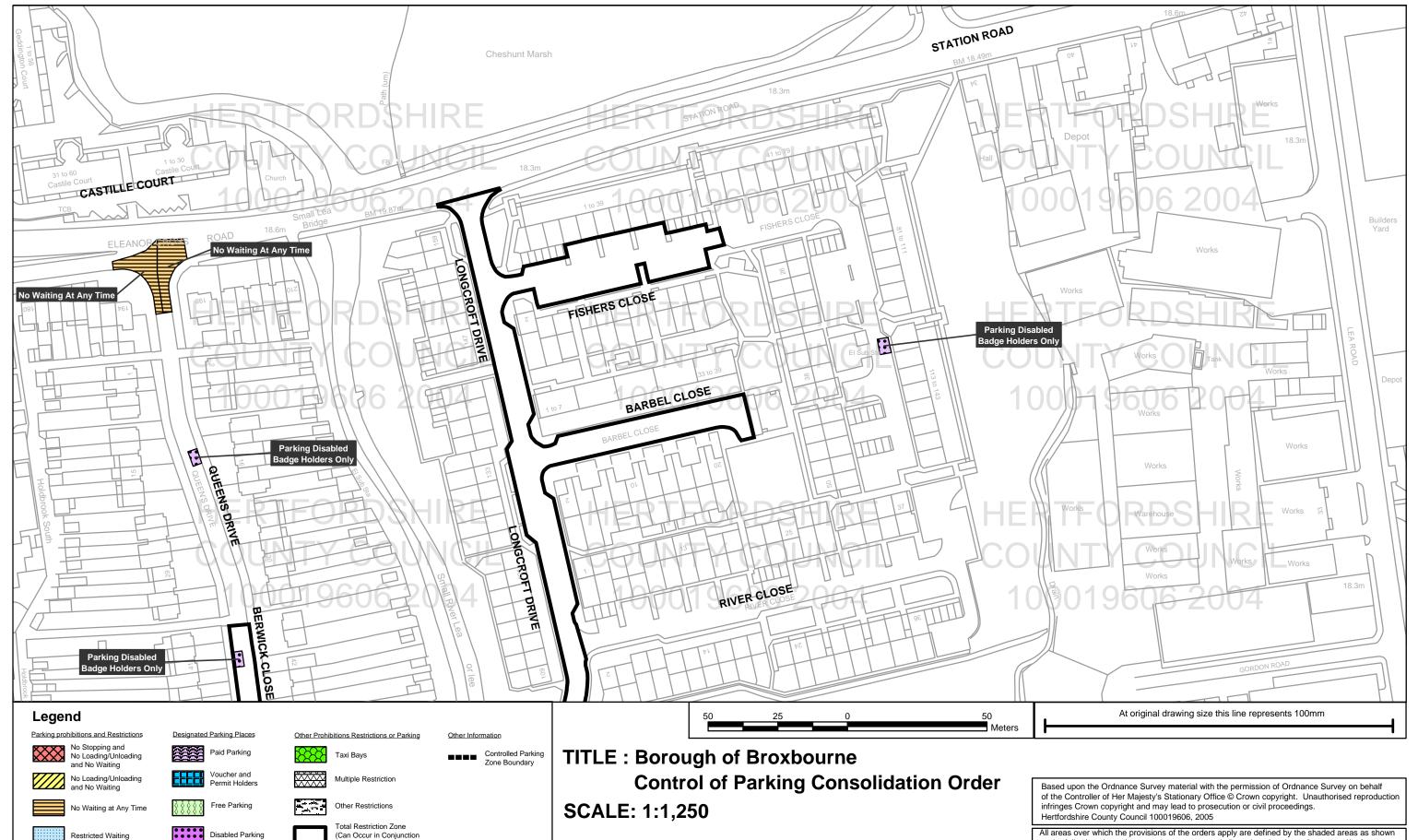
Hertfordshire County Council, County Hall, Pegs Lane, Hertford SG13 8DQ

Loading Unloading



Borough Offices, Bishops' College Churchgate Cheshunt Hertfordshire EN8 9XB

Sheet Revision Number:1 Sheet Active From: 09/05/2005



Plan No: BRX0475 Waltham Cross and Of Broxbourne,

Hertfordshire

Hertfordshire County Council, County Hall, Pegs Lane, Hertford SG13 8DQ

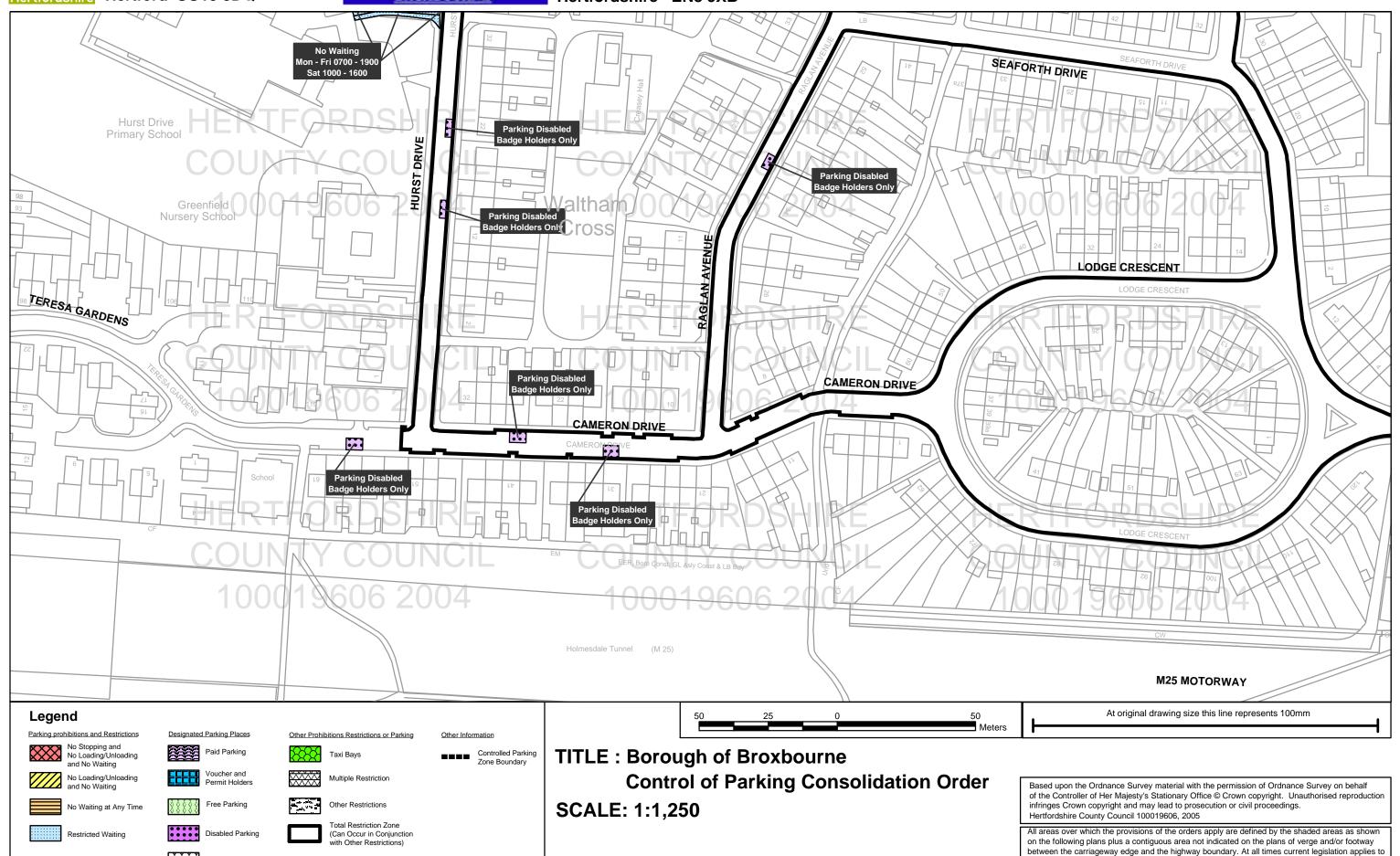
Loading Unloading



Borough Offices, Bishops' College Churchgate Cheshunt Hertfordshire EN8 9XB

Sheet Revision Number:1 Sheet Active From: 09/05/2005

all areas. The plans in this schedule are basedupon grid references of the Ordnance Survey

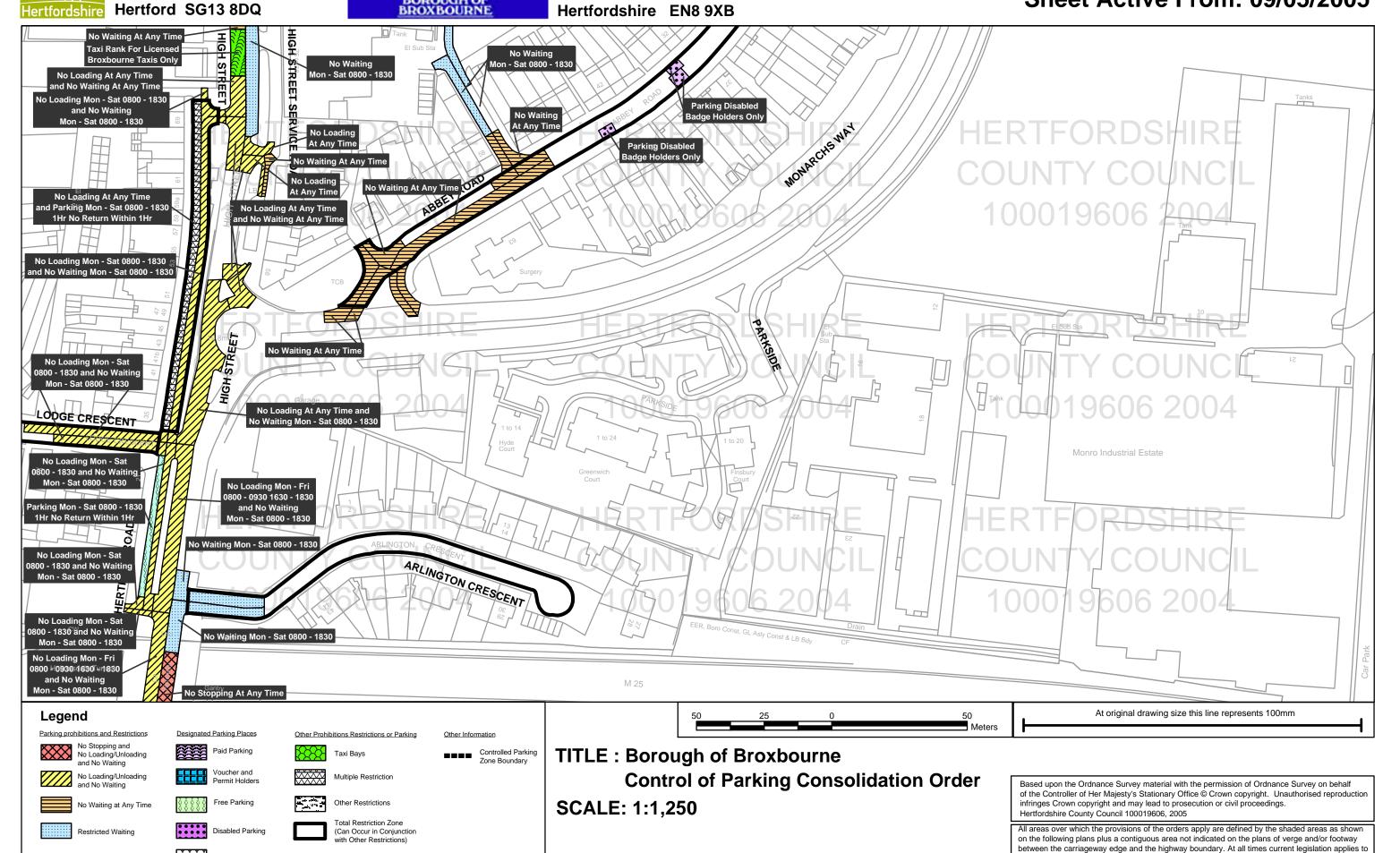


Plan No: BRX0476 Waltham Crosson Of Broxbourne,
Hertfordshire County Council,
County Hall, Pegs Lane,
Borough Offices, Bishops' College
Churchgate Cheshunt

Loading Unloading

Sheet Revision Number:1 Sheet Active From: 09/05/2005

all areas. The plans in this schedule are basedupon grid references of the Ordnance Survey



Plan No: BRX0477 Waltham Cross agh Of Broxbourne,

Hertfordshire

Hertfordshire County Council, County Hall, Pegs Lane, Hertford SG13 8DQ

Loading Unloading

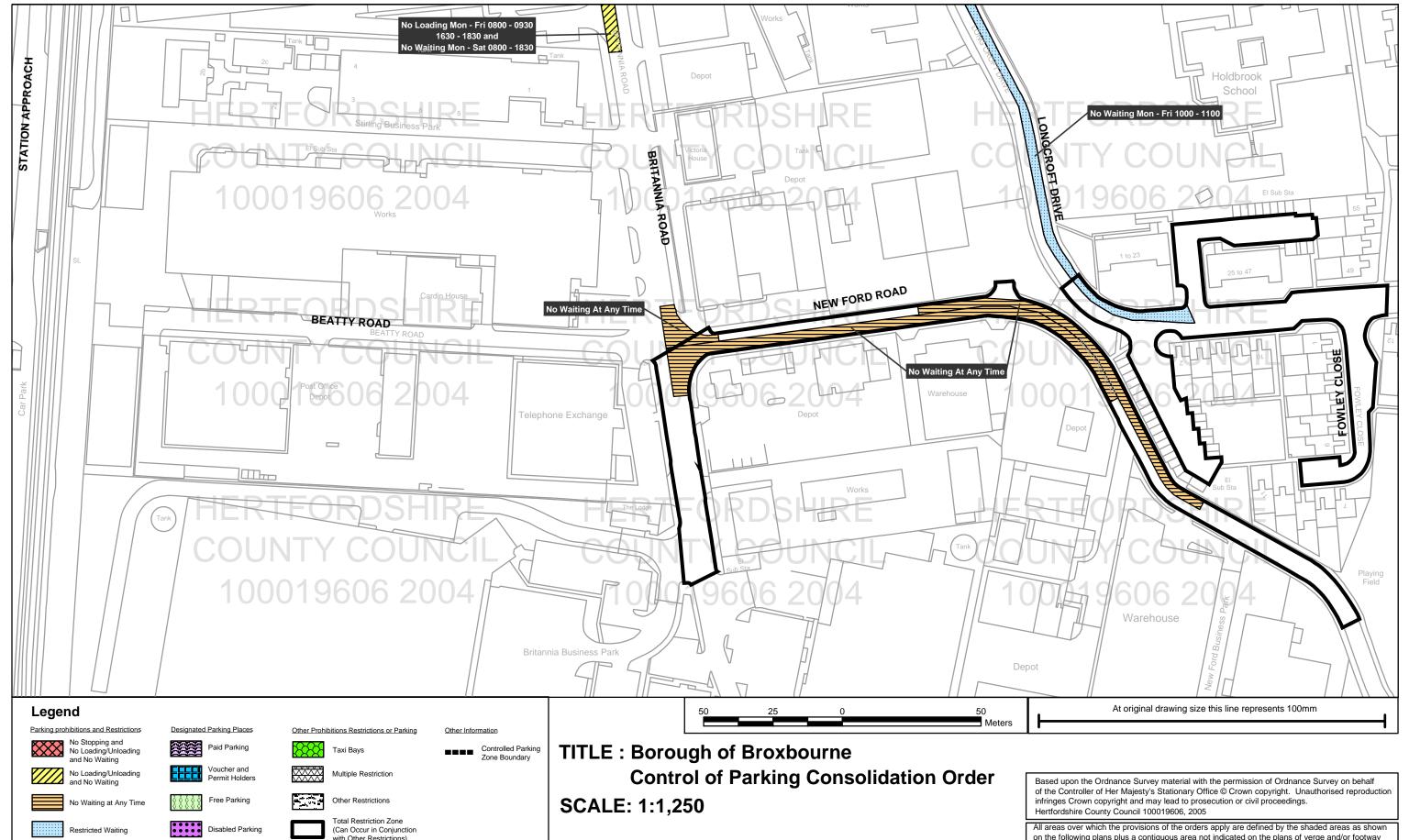


Borough Offices, Bishops' College Churchgate Cheshunt Hertfordshire EN8 9XB

Sheet Revision Number:1 Sheet Active From: 09/05/2005

between the carriageway edge and the highway boundary. At all times current legislation applies to

all areas. The plans in this schedule are basedupon grid references of the Ordnance Survey



Plan No: BRX0478 Waltham Cross agh Of Broxbourne,



Hertfordshire County Council, County Hall, Pegs Lane, Hertford SG13 8DQ

Loading Unloading

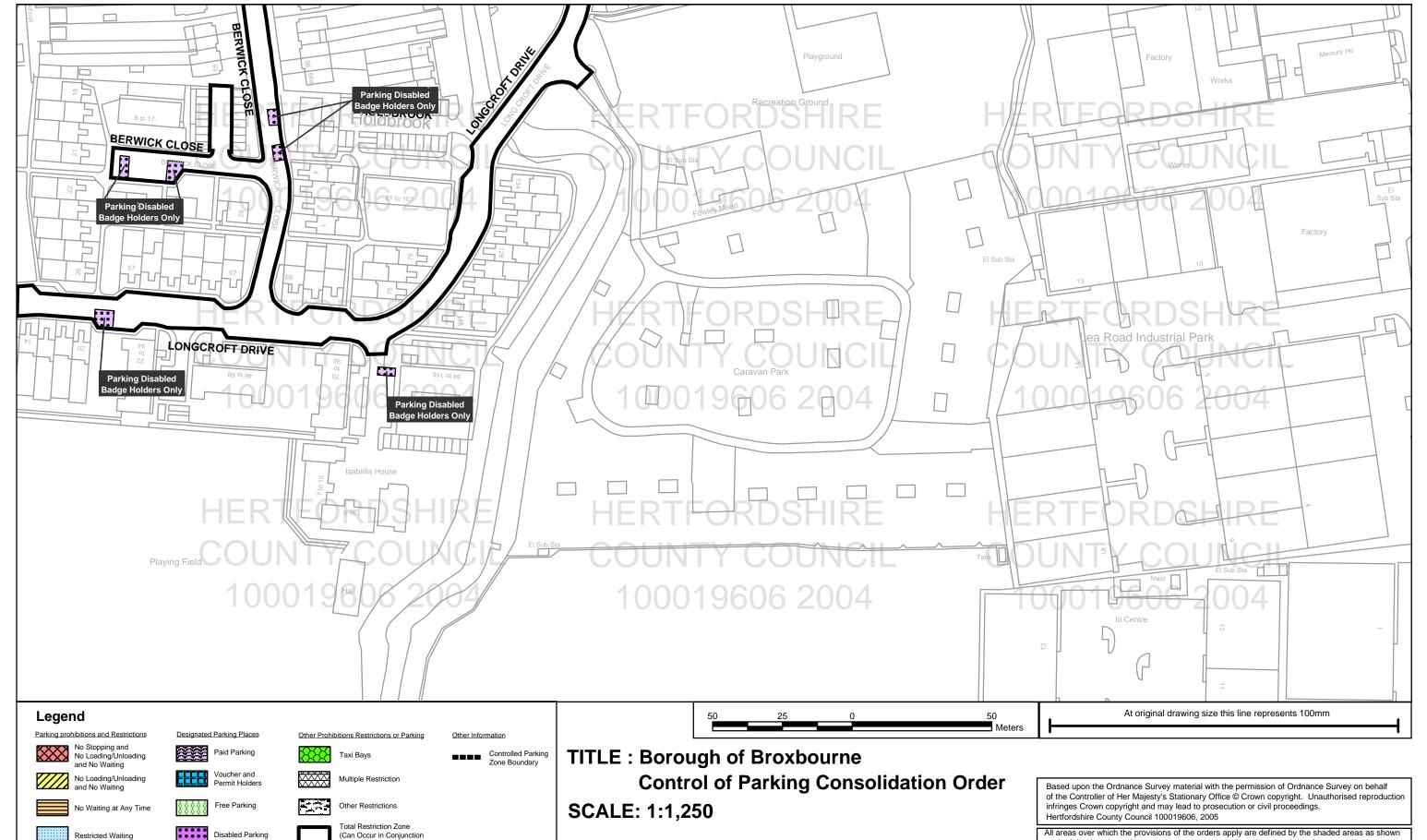


Borough Offices, Bishops' College Churchgate Cheshunt Hertfordshire EN8 9XB

Sheet Revision Number:1 Sheet Active From: 09/05/2005

on the following plans plus a contiguous area not indicated on the plans of verge and/or footway between the carriageway edge and the highway boundary. At all times current legislation applies to

all areas. The plans in this schedule are basedupon grid references of the Ordnance Survey



Wormley and Turnford

BRX0156	BRX0157	BRX0158
BRX0167	BRX0168	BRX0169
BRX0180	BRX0181	BRX0182
BRX0193	BRX0194	BRX0195
BRX0207	BRX0208	BRX0209
BRX0221	BRX0222	BRX0223
BRX0235	BRX0236	BRX0237
BRX02	1 1 1 1 1 1 1 1 1 1 1 1 1 1 1 1 1 1 1	BRX0252
BRX0265	BRX0266	BRX0267

Plan No: BRX0157 Wormely and Turnford

Hertfordshire

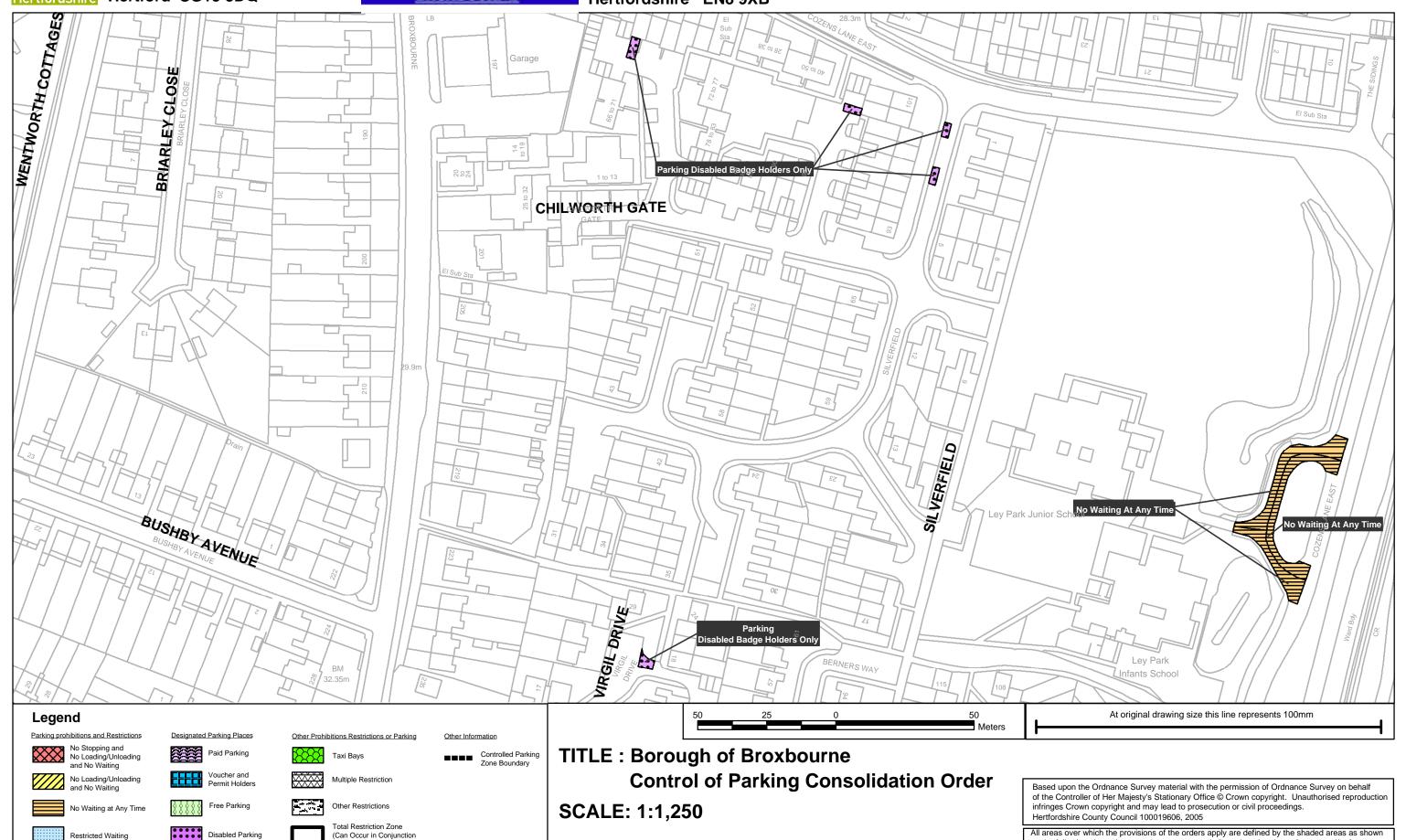
Hertfordshire County Council, County Hall, Pegs Lane, Hertford SG13 8DQ

Loading Unloading



Borough Of Broxbourne,
Borough Offices, Bishops' College
Churchgate Cheshunt
Hertfordshire EN8 9XB

Sheet Revision Number:1 Sheet Active From: 09/05/2005



Plan No: BRX0168 Wormely and Turnford

Hertfordshire

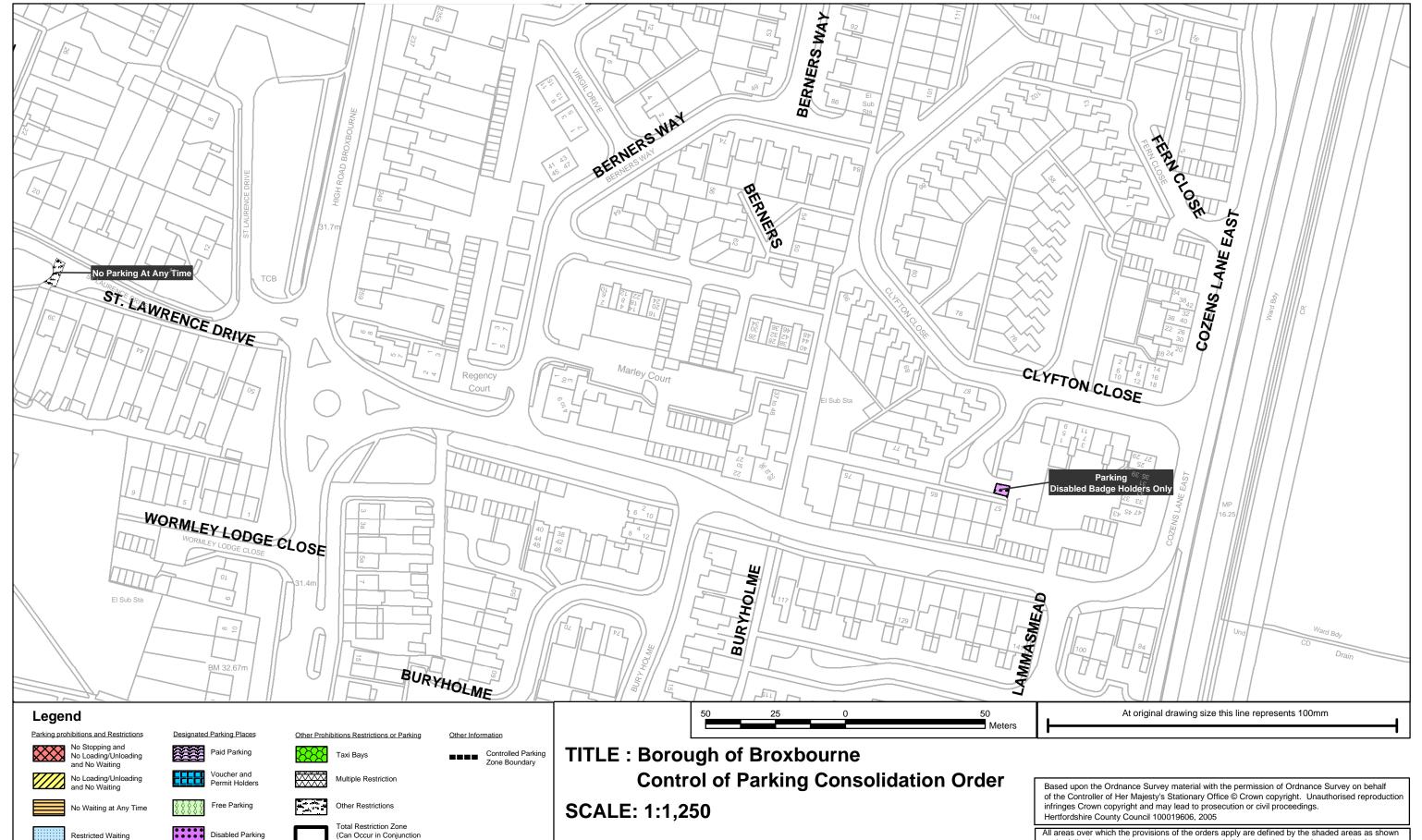
Hertfordshire County Council, County Hall, Pegs Lane, Hertford SG13 8DQ

Loading Unloading



Borough Of Broxbourne,
Borough Offices, Bishops' College
Churchgate Cheshunt
Hertfordshire EN8 9XB

Sheet Revision Number:1 Sheet Active From: 09/05/2005



Plan No: BRX0180 Wormely and Turnford

Total Restriction Zone (Can Occur in Conjunction

Disabled Parking

Loading Unloading

Restricted Waiting

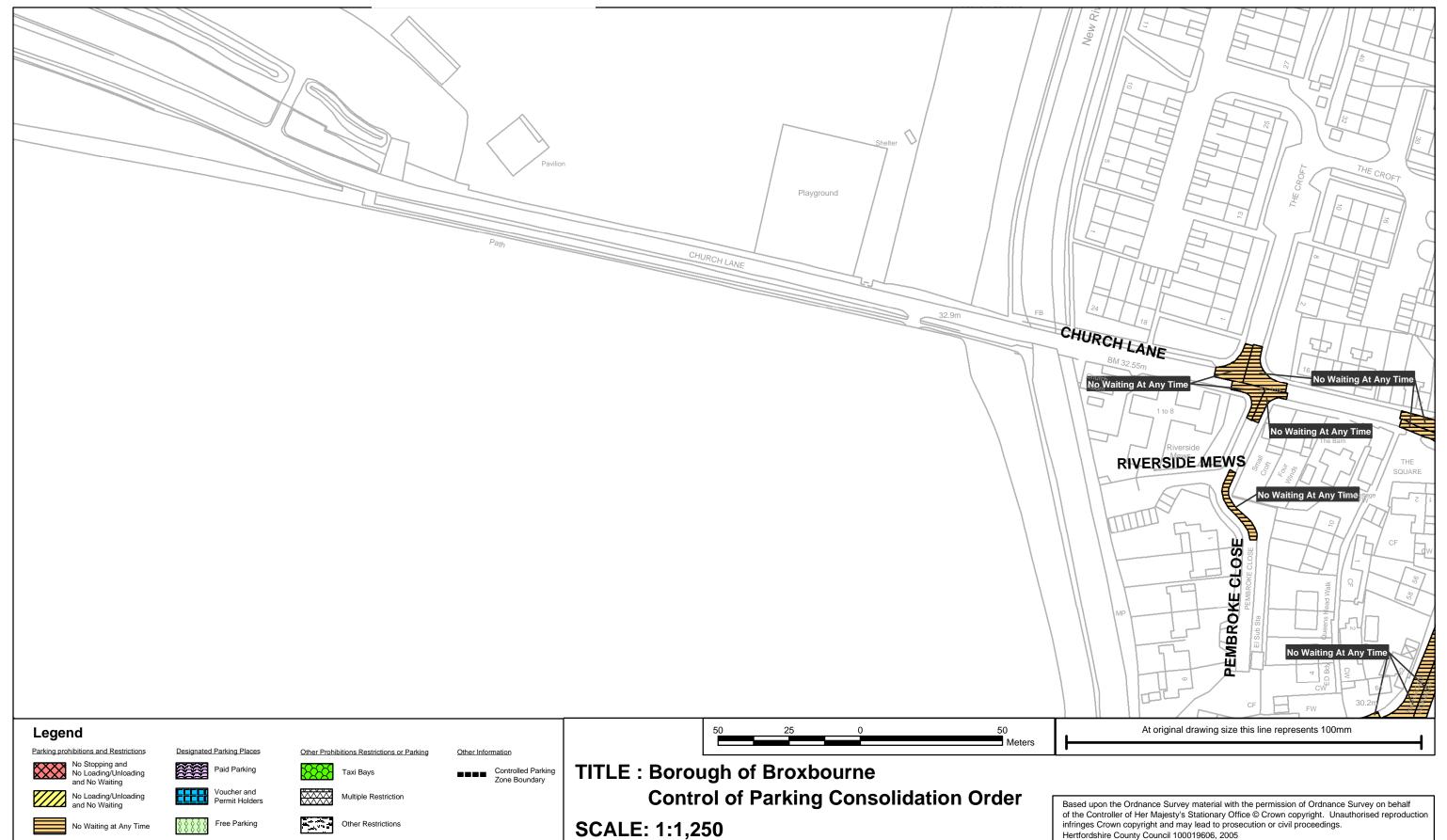
Hertfordshire

Hertfordshire County Council, County Hall, Pegs Lane, Hertford SG13 8DQ



Borough Of Broxbourne,
Borough Offices, Bishops' College
Churchgate Cheshunt
Hertfordshire EN8 9XB

Sheet Revision Number:1 Sheet Active From: 09/05/2005



Plan No: BRX0181 Wormely and Turnford

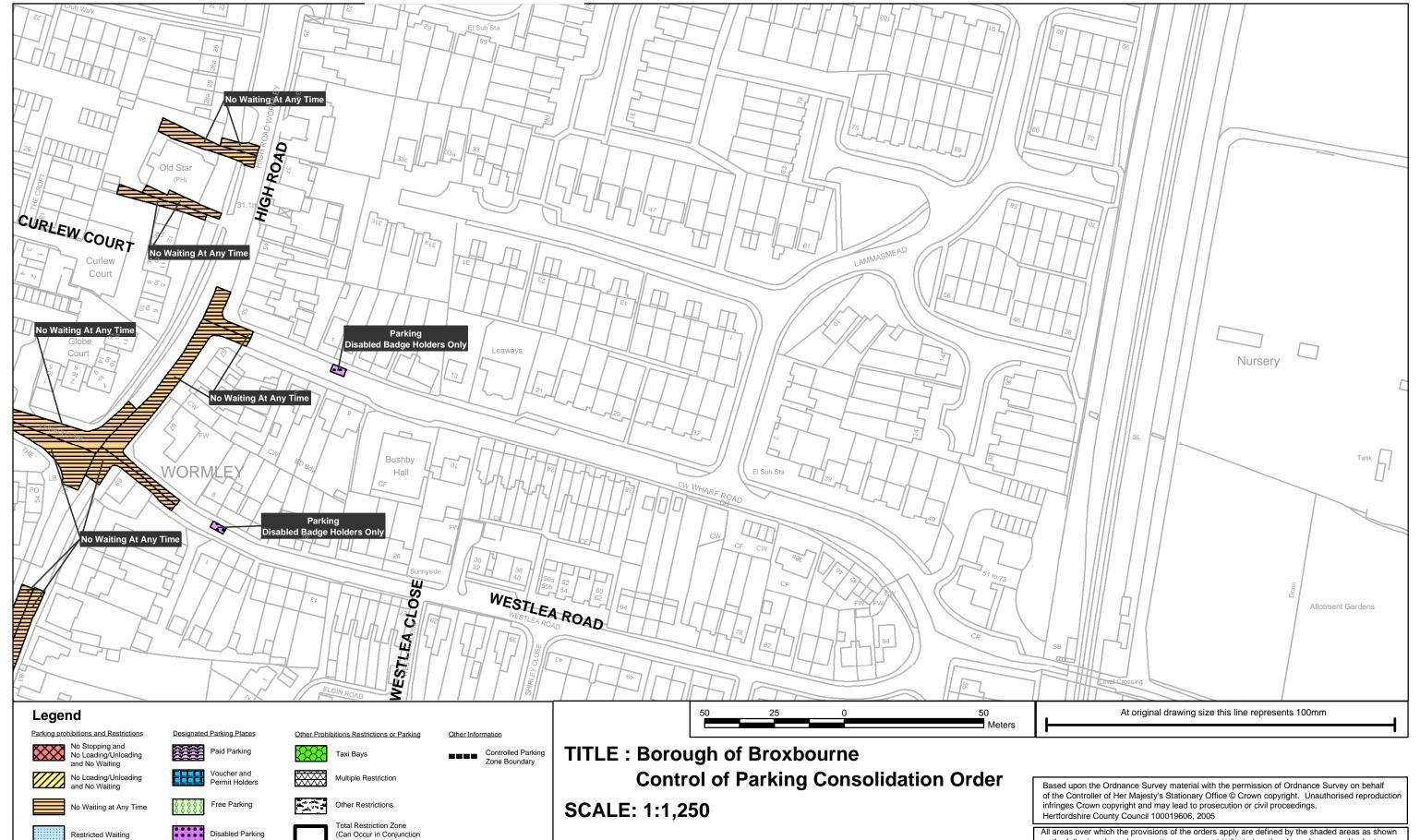
Hertfordshire County Council, County Hall, Pegs Lane, Hertford SG13 8DQ

Loading Unloading



Borough Offices, Bishops' College Churchgate Cheshunt Hertfordshire EN8 9XB

Sheet Revision Number:1 Sheet Active From: 09/05/2005



on the following plans plus a contiguous area not indicated on the plans of verge and/or footway between the carriageway edge and the highway boundary. At all times current legislation applies to all areas. The plans in this schedule are basedupon grid references of the Ordnance Survey

Plan No: BRX0193 Wormely and Turnford



Hertfordshire County Council, County Hall, Pegs Lane, Hertford SG13 8DQ

Free Parking

Disabled Parking

Loading Unloading

No Waiting at Any Time

Restricted Waiting

Other Restrictions

Total Restriction Zone (Can Occur in Conjunction



Borough Of Broxbourne,
Borough Offices, Bishops' College
Churchgate Cheshunt
Hertfordshire EN8 9XB

Sheet Revision Number:1 Sheet Active From: 09/05/2005

of the Controller of Her Majesty's Stationary Office © Crown copyright. Unauthorised reproduction

All areas over which the provisions of the orders apply are defined by the shaded areas as shown

on the following plans plus a contiguous area not indicated on the plans of verge and/or footway between the carriageway edge and the highway boundary. At all times current legislation applies to

all areas. The plans in this schedule are basedupon grid references of the Ordnance Survey

infringes Crown copyright and may lead to prosecution or civil proceedings.

Hertfordshire County Council 100019606, 2005

National Grid defined by the OSGB36 triangulation.



SCALE: 1:1,250

Plan No: BRX0194 Wormely and Turnford



Hertfordshire County Council, County Hall, Pegs Lane, Hertford SG13 8DQ

Loading Unloading

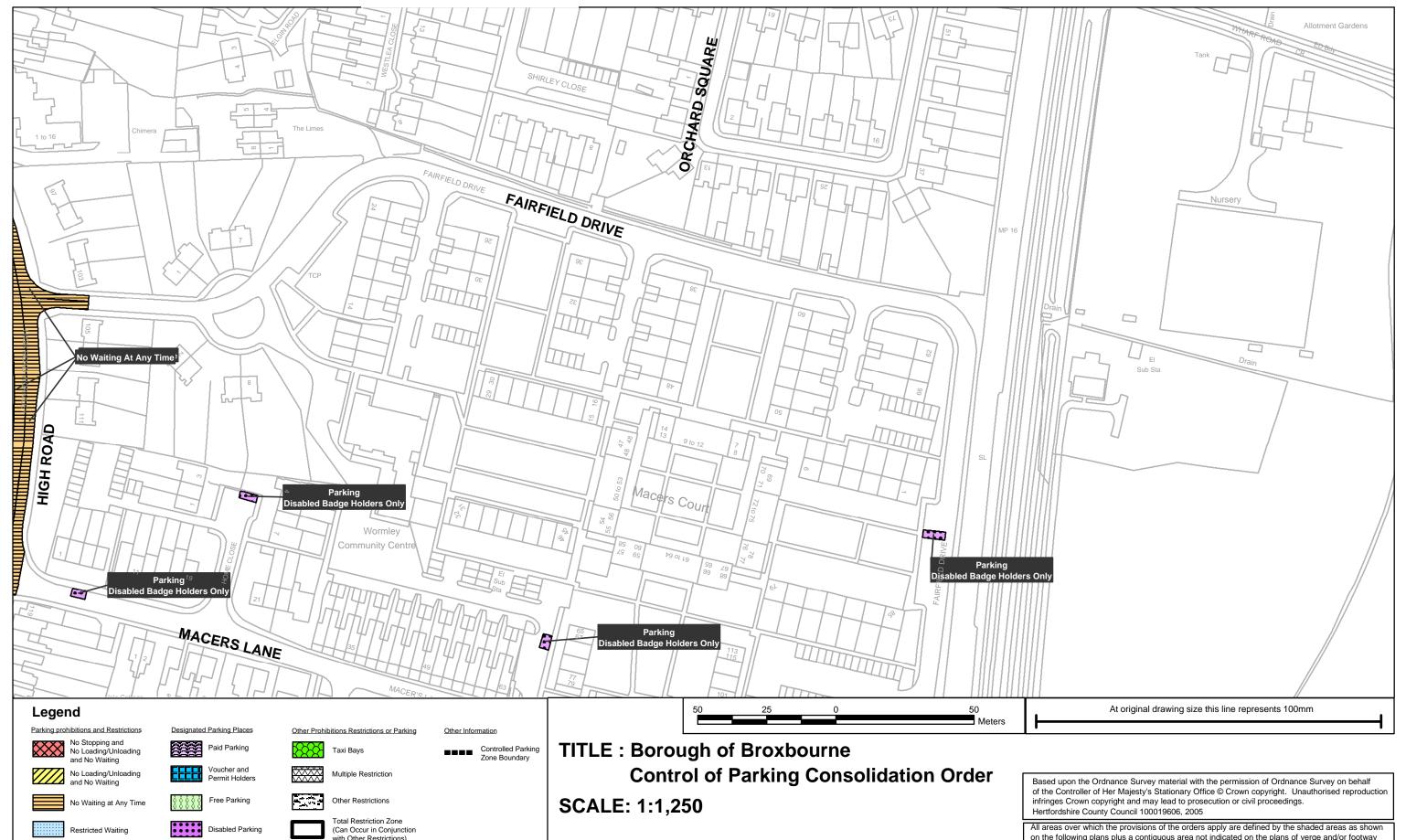


Borough Of Broxbourne,
Borough Offices, Bishops' College
Churchgate Cheshunt
Hertfordshire EN8 9XB

Sheet Revision Number:1 Sheet Active From: 09/05/2005

between the carriageway edge and the highway boundary. At all times current legislation applies to

all areas. The plans in this schedule are basedupon grid references of the Ordnance Survey



Plan No: BRX0207 Wormely and Turnford

Hertfordshire

Hertfordshire County Council, County Hall, Pegs Lane, Hertford SG13 8DQ

Free Parking

Disabled Parking

Loading Unloading

No Waiting at Any Time

Restricted Waiting

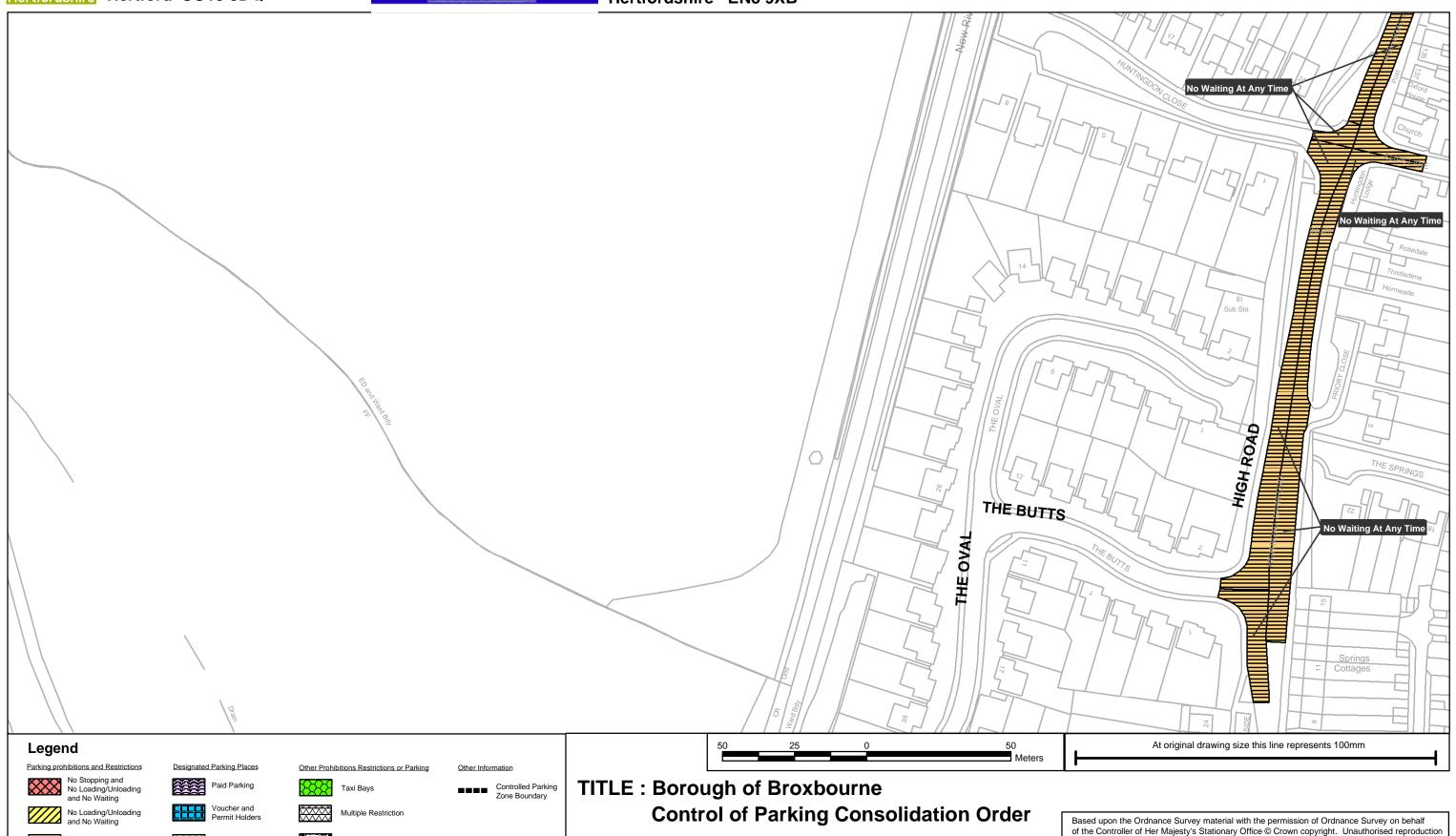
Other Restrictions

Total Restriction Zone (Can Occur in Conjunction



Borough Of Broxbourne,
Borough Offices, Bishops' College
Churchgate Cheshunt
Hertfordshire EN8 9XB

Sheet Revision Number:1 Sheet Active From: 09/05/2005



SCALE: 1:1,250

All areas over which the provisions of the orders apply are defined by the shaded areas as shown on the following plans plus a contiguous area not indicated on the plans of verge and/or footway between the carriageway edge and the highway boundary. At all times current legislation applies to all areas. The plans in this schedule are basedupon grid references of the Ordnance Survey National Grid defined by the OSGB36 triangulation.

infringes Crown copyright and may lead to prosecution or civil proceedings

Hertfordshire County Council 100019606, 2005

Plan No: BRX0208 Wormely and Turnford

Hertfordshire

Hertfordshire County Council, County Hall, Pegs Lane, Hertford SG13 8DQ

Loading Unloading

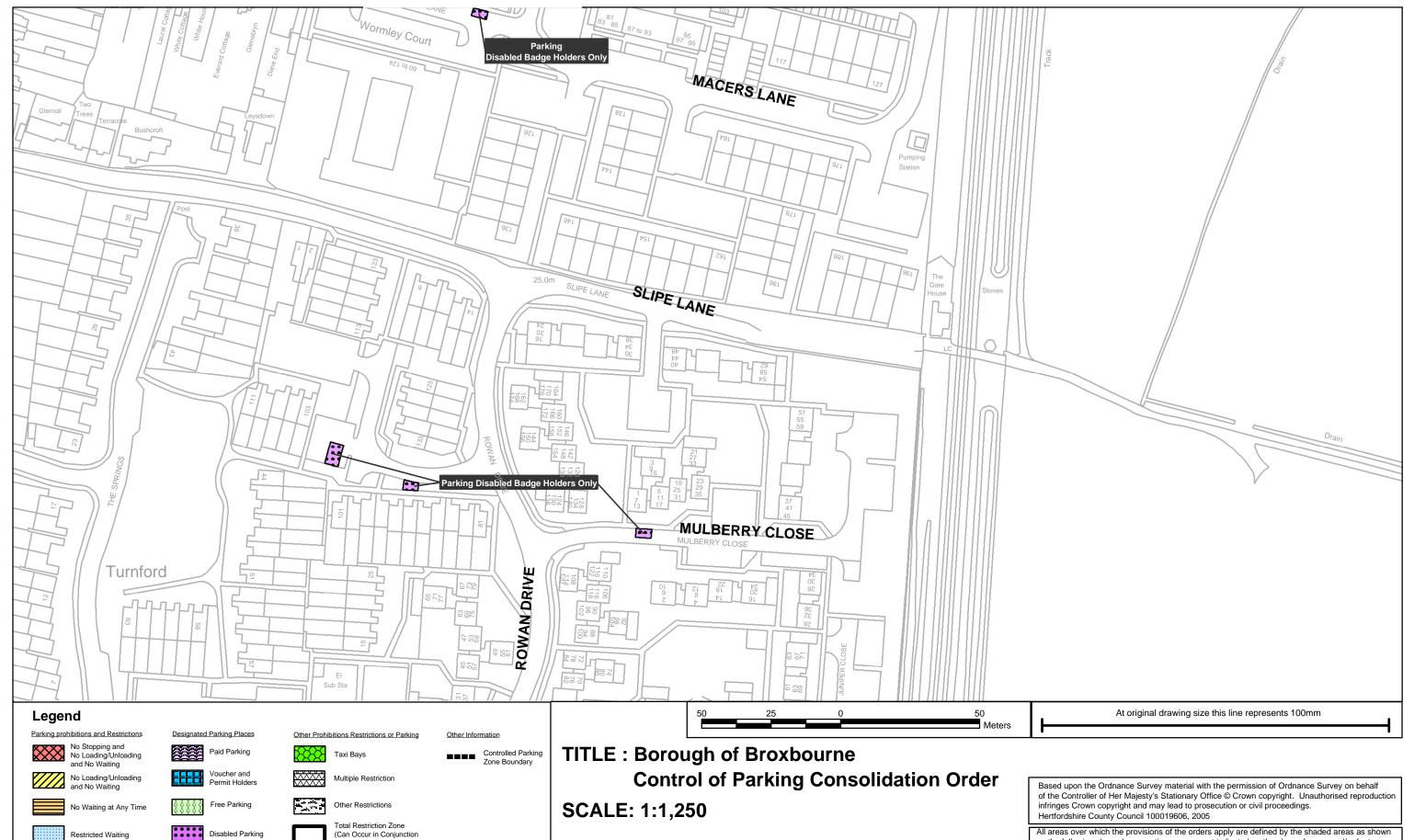


Borough Of Broxbourne,
Borough Offices, Bishops' College
Churchgate Cheshunt
Hertfordshire EN8 9XB

Sheet Revision Number:1 Sheet Active From: 09/05/2005

on the following plans plus a contiguous area not indicated on the plans of verge and/or footway between the carriageway edge and the highway boundary. At all times current legislation applies to

all areas. The plans in this schedule are basedupon grid references of the Ordnance Survey



Plan No: BRX0221 Wormely and Turnford

Hertfordshire

Restricted Waiting

Disabled Parking

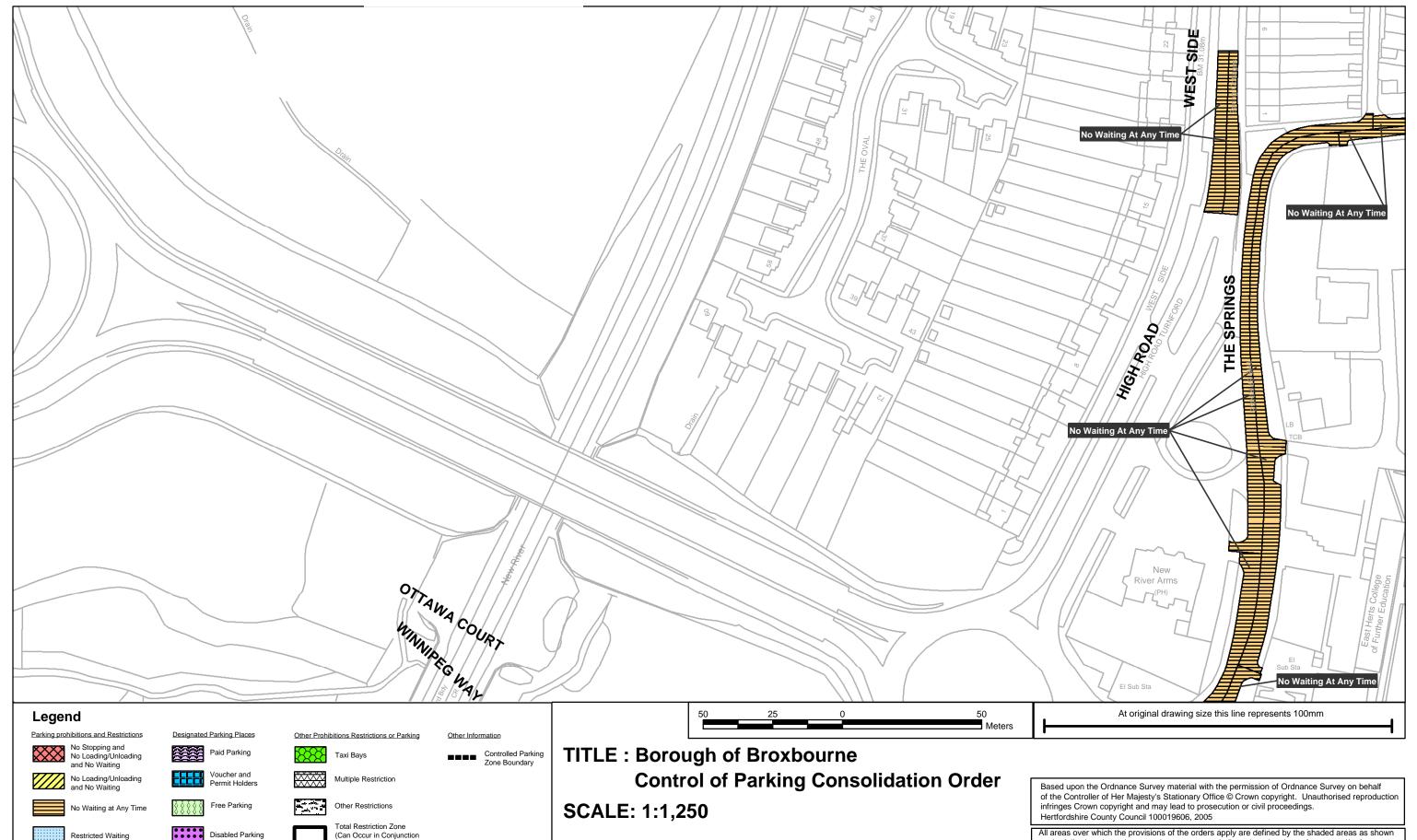
Loading Unloading

Hertfordshire County Council, County Hall, Pegs Lane, Hertford SG13 8DQ



Borough Offices, Bishops' College Churchgate Cheshunt Hertfordshire EN8 9XB

Sheet Revision Number:1 Sheet Active From: 09/05/2005



Plan No: BRX0222 Wormely and Turnford

Hertfordshire

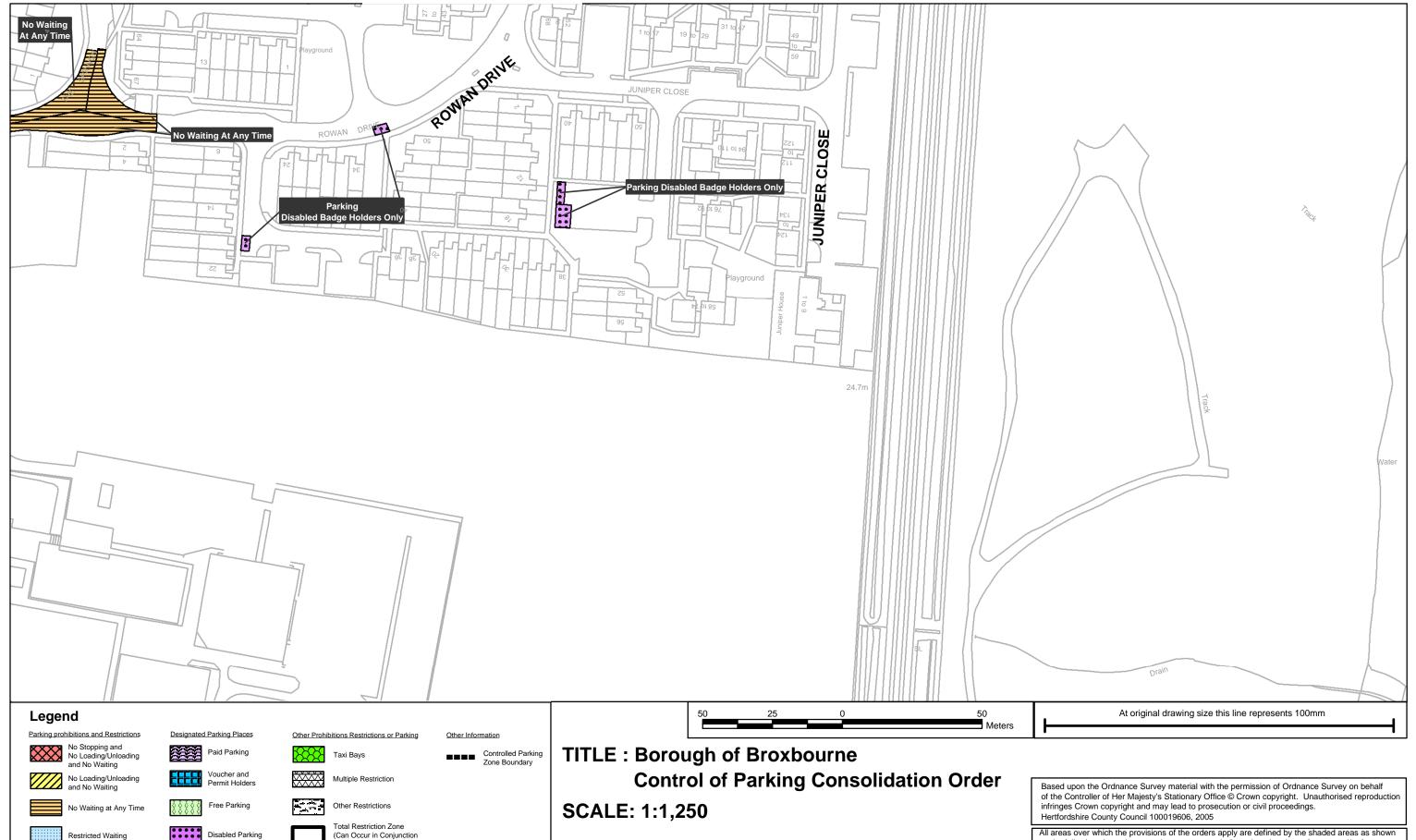
Hertfordshire County Council, County Hall, Pegs Lane, Hertford SG13 8DQ

Loading Unloading



Borough Of Broxbourne,
Borough Offices, Bishops' College
Churchgate Cheshunt
Hertfordshire EN8 9XB

Sheet Revision Number:1 Sheet Active From: 09/05/2005



Plan No: BRX0235 Wormely and Turnford

Hertfordshire

Hertfordshire County Council, County Hall, Pegs Lane, Hertford SG13 8DQ

Loading Unloading

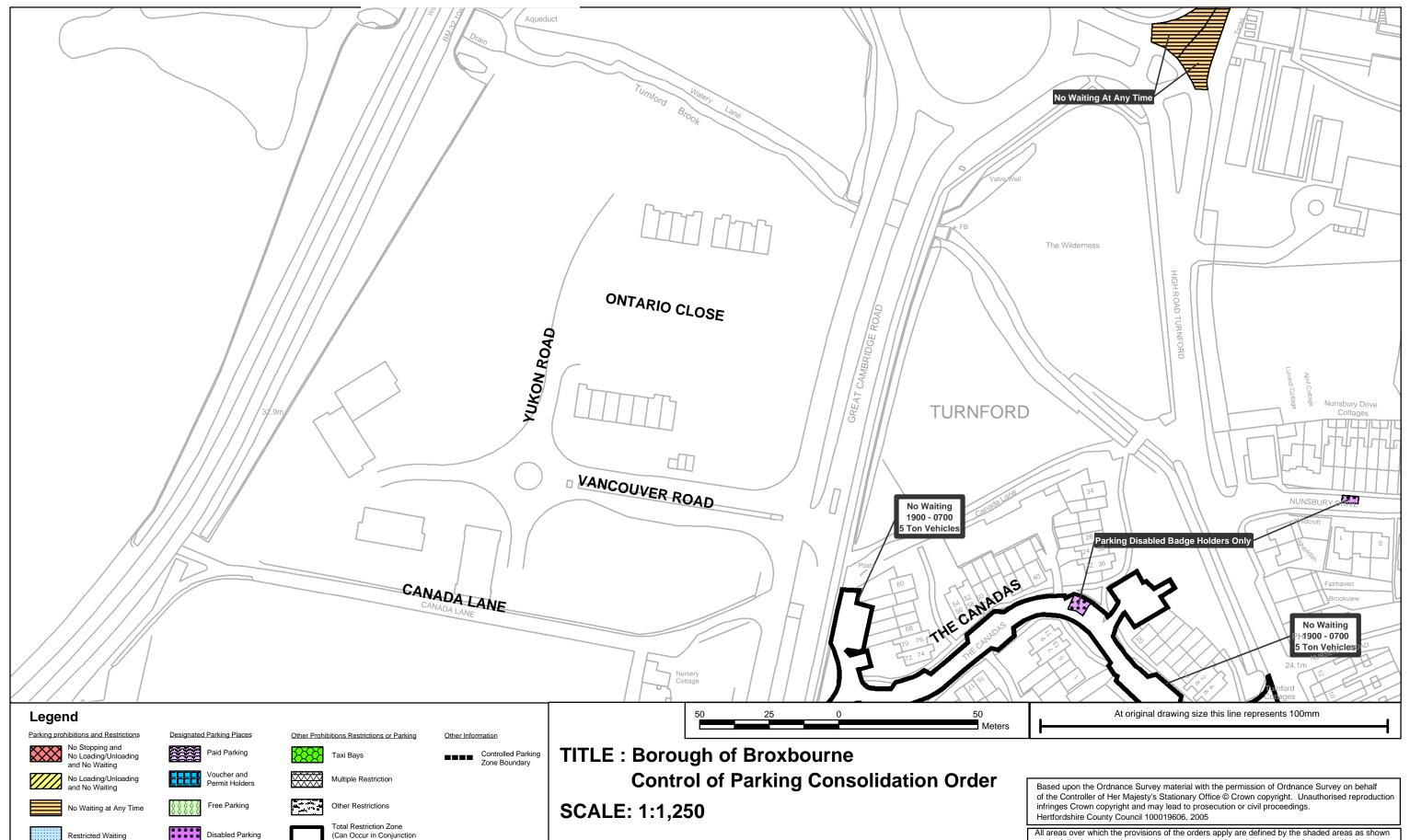


Borough Of Broxbourne,
Borough Offices, Bishops' College
Churchgate Cheshunt
Hertfordshire EN8 9XB

Sheet Revision Number:1 Sheet Active From: 09/05/2005

on the following plans plus a contiguous area not indicated on the plans of verge and/or footway between the carriageway edge and the highway boundary. At all times current legislation applies to

all areas. The plans in this schedule are basedupon grid references of the Ordnance Survey



Plan No: BRX0236 Wormely and Turnford

Hertfordshire

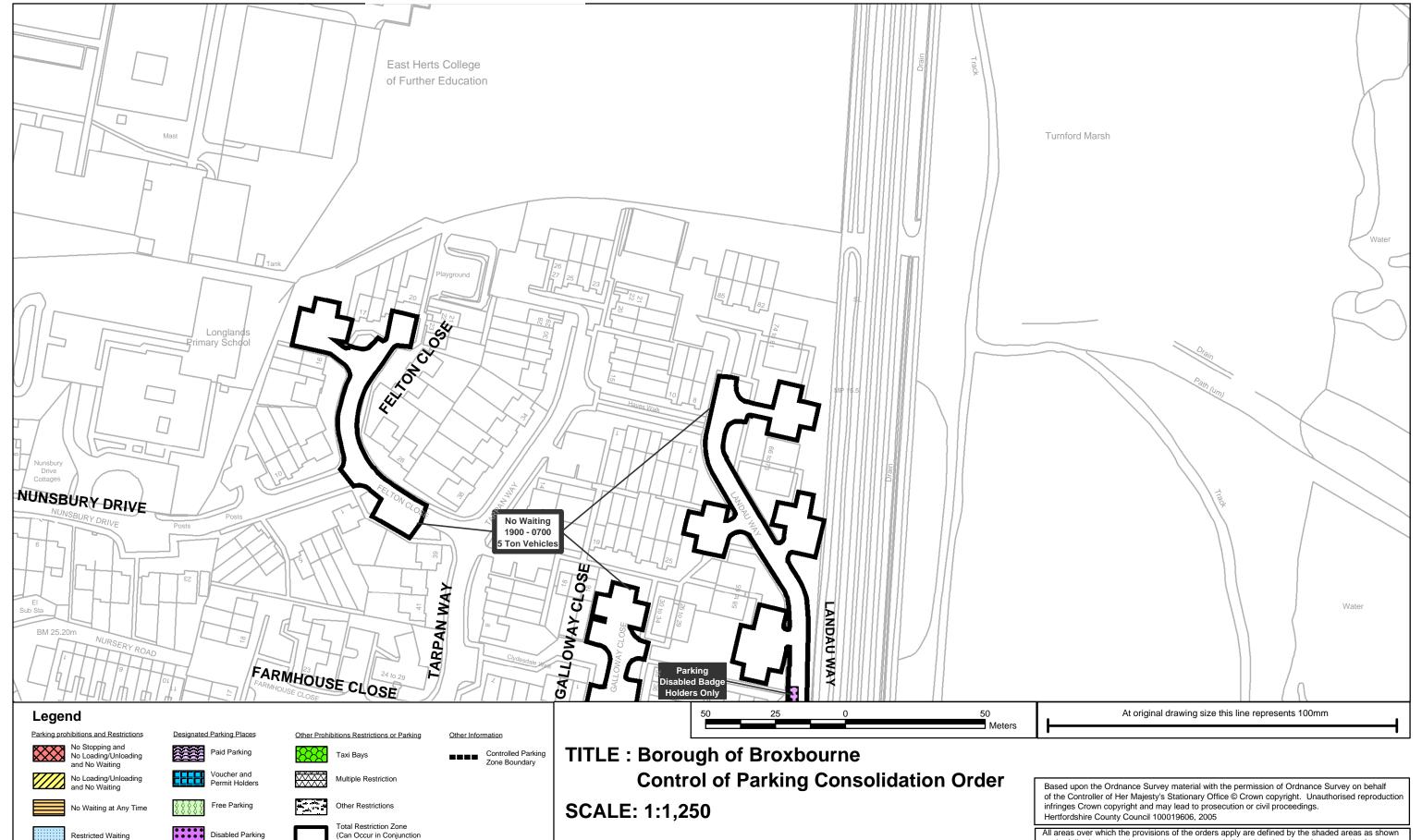
Hertfordshire County Council, County Hall, Pegs Lane, Hertford SG13 8DQ

Loading Unloading



Borough Of Broxbourne,
Borough Offices, Bishops' College
Churchgate Cheshunt
Hertfordshire EN8 9XB

Sheet Revision Number:1 Sheet Active From: 09/05/2005



Plan No: BRX0250 Wormely and Turnford

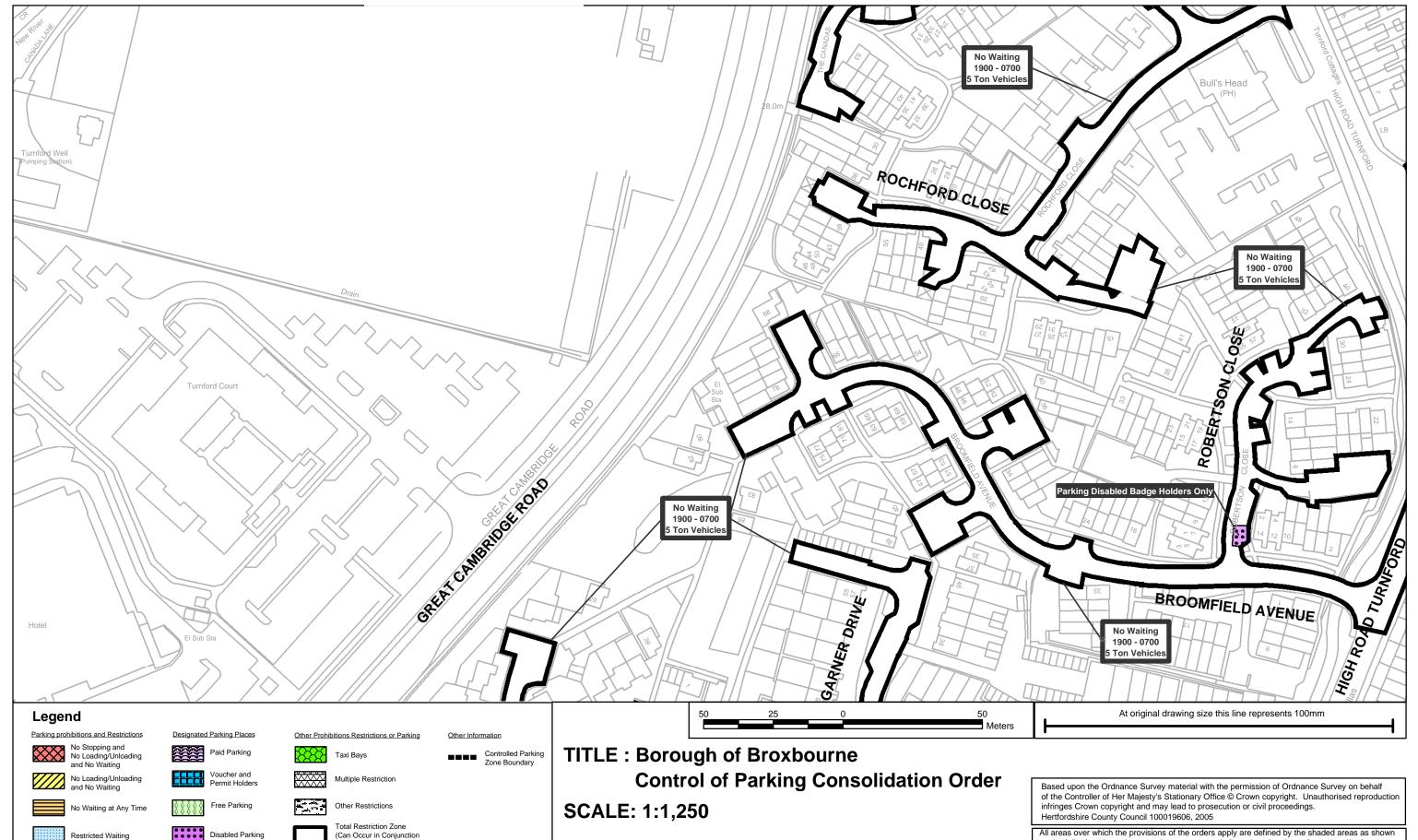
Hertfordshire County Council, County Hall, Pegs Lane, Hertford SG13 8DQ

Loading Unloading



Borough Offices, Bishops' College Churchgate Cheshunt Hertfordshire EN8 9XB

Sheet Revision Number:1 Sheet Active From: 09/05/2005



All areas over which the provisions of the orders apply are defined by the shaded areas as shown

on the following plans plus a contiguous area not indicated on the plans of verge and/or footway between the carriageway edge and the highway boundary. At all times current legislation applies to all areas. The plans in this schedule are basedupon grid references of the Ordnance Survey National Grid defined by the OSGB36 triangulation.

Plan No: BRX0251 Wormely and Turnford

Hertfordshire

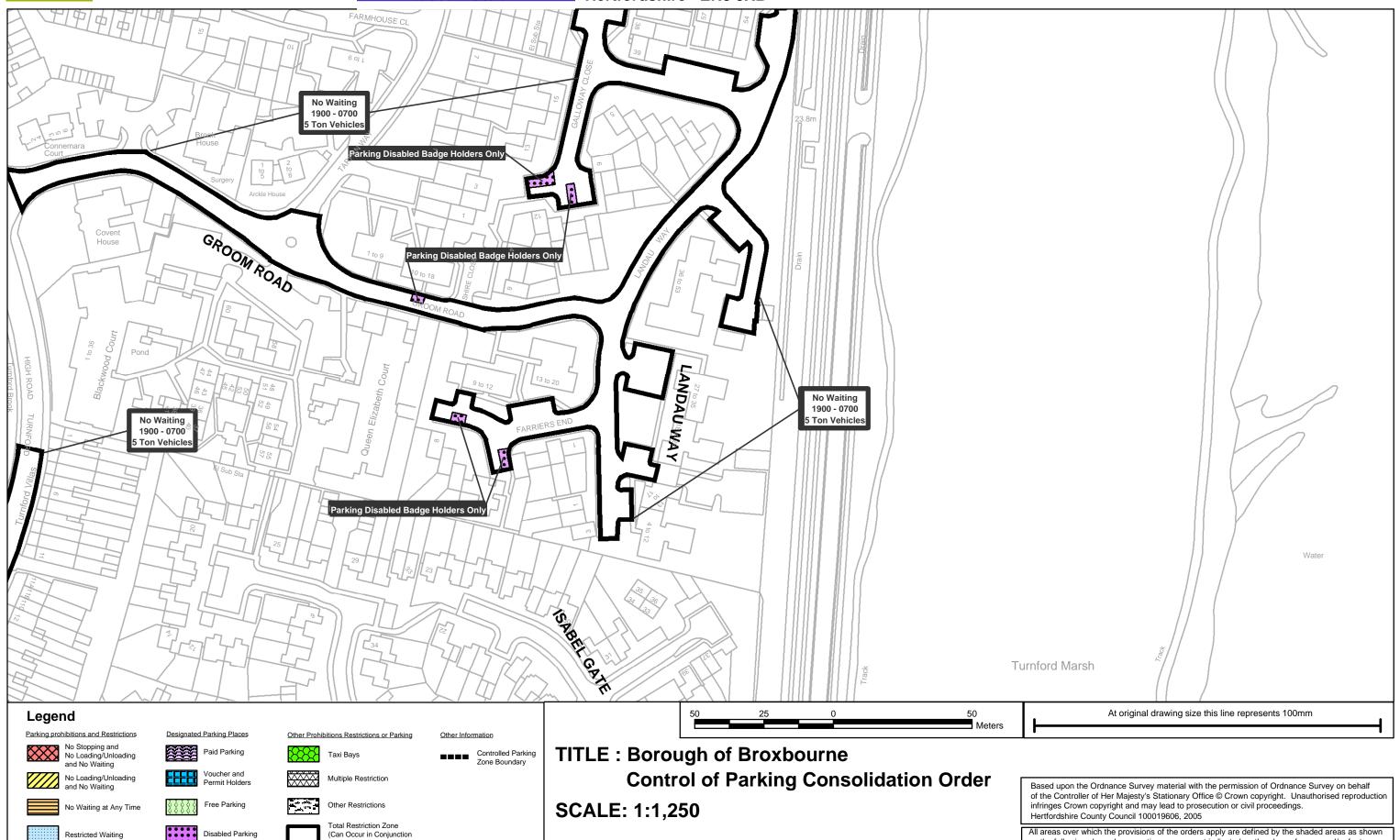
Hertfordshire County Council, County Hall, Pegs Lane, Hertford SG13 8DQ

Loading Unloading



Borough Offices, Bishops' College Churchgate Cheshunt Hertfordshire EN8 9XB

Sheet Revision Number:1 Sheet Active From: 09/05/2005



All areas over which the provisions of the orders apply are defined by the shaded areas as shown on the following plans plus a contiguous area not indicated on the plans of verge and/or footway between the carriageway edge and the highway boundary. At all times current legislation applies to all areas. The plans in this schedule are basedupon grid references of the Ordnance Survey

Plan No: BRX0265 Wormely and Turnford

Restricted Waiting

Loading Unloading

Hertfordshire County Council, County Hall, Pegs Lane, Hertford SG13 8DQ



Borough Offices, Bishops' College Churchgate Cheshunt Hertfordshire EN8 9XB

Sheet Revision Number:1 Sheet Active From: 09/05/2005

